

Environmental Impact Statement for the Proposed Fluorine Extraction Process and Depleted Uranium Deconversion Plant in Lea County, New Mexico

**Draft Report for Comment** 

Office of Federal and State Materials and Environmental Management Programs

AVAILABILITY OF REFERENCE MATERIALS IN NRC PUBLICATIONS			
NRC Reference Material	Non-NRC Reference Material		
As of November 1999, you may electronically access NUREG-series publications and other NRC records at NRC's Public Electronic Reading Room at http://www.nrc.gov/reading-rm.html. Publicly released records include, to name a few, NUREG-series publications; <i>Federal Register</i> notices; applicant, licensee, and vendor documents and correspondence; NRC correspondence and internal memoranda; bulletins and information notices; inspection and investigative reports; licensee event reports; and Commission papers and their attachments. NRC publications in the NUREG series, NRC regulations, and <i>Title 10, Energy</i> , in the Code of <i>Federal Regulations</i> may also be purchased from one of these two sources. 1. The Superintendent of Documents U.S. Government Printing Office Mail Stop SSOP Washington, DC 20402-0001 Internet: bookstore.gpo.gov Telephone: 202-512-1800	Documents available from public and special technical libraries include all open literature items, such as books, journal articles, and transactions, <i>Federal</i> <i>Register</i> notices, Federal and State legislation, and congressional reports. Such documents as theses, dissertations, foreign reports and translations, and non-NRC conference proceedings may be purchased from their sponsoring organization. Copies of industry codes and standards used in a substantive manner in the NRC regulatory process are maintained at— The NRC Technical Library Two White Flint North 11545 Rockville Pike Rockville, MD 20852-2738 These standards are available in the library for reference use by the public. Codes and standards are usually copyrighted and may be purchased from the originating organization or, if they are American		
<ul> <li>Fax: 202-512-2250</li> <li>2. The National Technical Information Service Springfield, VA 22161–0002 www.ntis.gov 1–800–553–6847 or, locally, 703–605–6000</li> <li>A single copy of each NRC draft report for comment is</li> </ul>	National Standards, from— American National Standards Institute 11 West 42 <sup>nd</sup> Street New York, NY 10036-8002 www.ansi.org 212-642-4900		
available free, to the extent of supply, upon written request as follows: Address: U.S. Nuclear Regulatory Commission Office of Administration Publications Branch Washington, DC 20555-0001 E-mail: <u>DISTRIBUTION.SERVICES@NRC.GOV</u> Facsimile: 301-415-2289	Legally binding regulatory requirements are stated only in laws; NRC regulations; licenses, including technical specifications; or orders, not in NUREG-series publications. The views expressed in contractor-prepared publications in this series are not necessarily those of the NRC.		
Some publications in the NUREG series that are posted at NRC's Web site address <u>http://www.nrc.gov/reading-rm/doc-collections/nuregs</u> are updated periodically and may differ from the last printed version. Although references to material found on a Web site bear the date the material was accessed, the material available on the date cited may subsequently be removed from the site.	The NUREG series comprises (1) technical and administrative reports and books prepared by the staff (NUREG-XXXX) or agency contractors (NUREG/CR-XXXX), (2) proceedings of conferences (NUREG/CP-XXXX), (3) reports resulting from international agreements (NUREG/IA-XXXX), (4) brochures (NUREG/BR-XXXX), and (5) compilations of legal decisions and orders of the Commission and Atomic and Safety Licensing Boards and of Directors' decisions under Section 2.206 of NRC's regulations (NUREG-0750).		

NUREG-2113



Protecting People and the Environment

# Environmental Impact Statement for the Proposed Fluorine Extraction Process and Depleted Uranium Deconversion Plant in Lea County, New Mexico

**Draft Report for Comment** 

Manuscript Completed: November 2011 Date Published: December 2011

Office of Federal and State Materials and Environmental Management Programs

#### **Comments on Draft Report**

Any interested party may submit comments on this report for consideration by the NRC staff. Comments may be accompanied by additional relevant information or supporting data. Please specify the report number NUREG-2113, draft, in your comments, and send them by February 27, 2012, to the following address:

Chief, Rules, Announcements and Directives Branch Division of Administrative Services U.S. Nuclear Regulatory Commission Mail Stop TWB-05-B01M Washington, D.C. 20555-0001

Electronic comments may be submitted to the NRC by email to INIS\_EIS.Resource@nrc.gov

For any questions about the material in this report please contact:

Asimios Malliakos U.S. Nuclear Regulatory Commission Mail Stop T-8D30 Washington, DC 20555-0001 Telephone (301) 415-6458 Email: asimios.malliakos@nrc.gov

NUREG-2113 has been reproduced from the best available copy

## ABSTRACT

- 2 International Isotopes Fluorine Products, Inc. (IIFP), a wholly-owned subsidiary of International
- 3 Isotopes, Inc., has submitted a license application to the U.S. Nuclear Regulatory Commission
- 4 (NRC) to construct, operate, and decommission Phase 1 of a fluorine extraction and depleted
- 5 uranium deconversion facility in Lea County. New Mexico. The proposed facility would provide
- 6 services to the uranium enrichment industry, which makes fuel for nuclear power reactors. The 7
- IIFP facility would deconvert depleted uranium hexafluoride ( $DUF_6$ ) into fluoride products for
- 8 commercial resale, and depleted uranium oxides for disposal. The license application for
- 9 Phase 1 requests NRC to license the possession of up to 750,000 kilograms (827 tons) of
- 10 depleted uranium under Title 10 "Energy" of the U.S. Code of Federal Regulations (10 CFR)
- 11 Part 40, "Domestic Licensing of Source Material" in accordance with the Atomic Energy Act of 12 1954.
- 13 This draft Environmental Impact Statement (EIS) was prepared in compliance with the National
- 14 Environmental Policy Act (NEPA) and the NRC regulations for implementing NEPA
- 15 (10 CFR 51). This draft EIS evaluates the potential environmental impacts of the proposed
- 16 action, which is to construct, operate, and decommission Phase 1 of the fluorine extraction and
- 17 depleted uranium deconversion facility, and its reasonable alternatives, and describes IIFP's
- 18 monitoring program and proposed mitigation measures.

#### 19 Paperwork Reduction Act Statement

- 20 This NUREG contains and references information collection requirements that are subject to the
- 21 Paperwork Reduction Act of 1995 (44 U.S.C. 3501 et seq.). These information collection
- 22 requirements were approved by the Office of Management and Budget, approval numbers
- 23 3150-0014, 3150-0026, 3150-0021, 3150-0135, 3150-0009, 3150-0008, 3150-0002, and 3150-
- 24 0123.

1

#### 25 **Public Protection Notification**

- 26 The NRC may not conduct or sponsor, and a person is not required to respond to, a request for
- 27 information or an information collection requirement unless the requesting document displays a
- 28 currently valid OMB control number.

## TABLE OF CONTENTS

#### 1 **Section** Page 2 ABSTRACT ..... 3 iii 4 LIST OF TABLES..... xii 5 LIST OF FIGURES ..... xvi EXECUTIVE SUMMARY ..... 6 xvii ACRONYMS AND ABBREVIATIONS ..... 7 XXV 8 INTRODUCTION..... 1.0 1-1 9 Background ..... 1.1 1-1 Proposed Action ..... 10 1.2 1-2 Purpose and Need for the Proposed Action..... 11 1.3 1-3 1-4 12 Scope of this Environmental Analysis ..... 1.4 Scoping Process and Public Participation Activities..... 13 1.4.1 1-5 14 1.4.2 Issues Studied in Detail 1-6 15 1.4.3 Issues Beyond the Scope of the EIS ..... 1-7 Applicable Statutory and Regulatory Requirements ..... 16 1.5 1-7 17 State of New Mexico Laws and Regulations ..... 1.5.1 1-7 1.5.2 Lea County and Local Laws and Regulations ..... 1-11 18 19 1.5.3 Permit and Approval Status..... 1-12 20 1.5.3.1 Permits, Licenses, Authorizations, Approvals, and Consultations Required for Preconstruction and Construction. 21 1-12 22 1.5.3.2 Permits, Authorizations, Approvals and Consultations Required for Operations 23 1-12 Cooperating Agencies 24 1.6 1-12 25 1.7 National Historic Preservation Act of 1966 and the Endangered Species Act 26 of 1973 Consultations 1-12 27 1.7.1 National Historic Preservation Act of 1966 Section 106 Consultation ..... 1-12 Endangered Species Act of 1973 Section 7 Consultation ..... 28 1.7.2 1-18 References..... 29 1.8 1 - 1930 31 2.0 ALTERNATIVES 2-1 32 Proposed Action ..... 2.1 2-1 Site Location and Description..... 33 2.1.1 2-234 2.1.2 IIFP Deconversion Process ..... 2-2 Deconversion of DUF<sub>6</sub> to DUF<sub>4</sub>..... 35 2.1.2.1 2-2 36 2.1.2.2 SiF<sub>4</sub> Production ..... 2-6 37 2.1.2.3 BF<sub>3</sub> Production ..... 2-6 Description of the Proposed Facility ..... 38 2.1.3 2-6 39 2.1.4 Preconstruction and Construction ..... 2-11 40 2.1.5 Utilities and Other Services ..... 2-12

41

42

43

44

2.1.5.1

2.1.5.2

2.1.5.3

2.1.5.4

Electrical Power.....

Water.....

Natural Gas .....

Internal Utilities.....

2-13

2 - 13

2-13

2-13

1	<u>Section</u>	<u>on</u>			<u>Page</u>
2		2.1.6	Facility C	Dperations	2-14
3			2.1.6.1	Workforce	2-14
4			2.1.6.2	Feedstocks	2-14
5			2.1.6.3	Products	2-14
6			2.1.6.4	Waste Streams	2-14
7			2.1.6.5	Product and Byproduct Packaging and Shipping	2-22
8		2.1.7	Decomm	issioning	2-23
9		2.1.8		I Uranium Disposition Options	2-24
10	2.2	Alternat	tives to the	Proposed Action	2-25
11		2.2.1		n Alternative	2-25
12		2.2.2	Alternativ	ves Considered But Eliminated	2-30
13			2.2.2.1	Alternative Sites	2-30
14			2.2.2.2	Alternative Technologies	2-33
15			2.2.2.3	Overseas Shipment of DUF <sub>6</sub> for Deconversion	2-35
16			2.2.2.4	Indefinite Storage of DUF <sub>6</sub>	2-36
17			2.2.2.5	Commercial Enrichment Plant Deconversion of DUF <sub>6</sub> at	
18				Uranium Enrichment Facilities	2-36
19	2.3			edicted Environmental Impacts	2-36
20	2.4			ation Regarding the Proposed Action	2-37
21	2.5	Referer	nces		2-37
22 23	3.0	AFFEC	TED ENVI	RONMENT	3-1
					J-1
24	31				
24 25	3.1	Site Lo	cation		3-1
25	3.2	Site Loc Land U	cation se		3-1 3-1
25 26	-	Site Loo Land U Historic	cation se and Cultu	ral Resources	3-1 3-1 3-4
25 26 27	3.2	Site Loo Land U Historic 3.3.1	cation se and Cultu Prehistor	ral Resources	3-1 3-1 3-4 3-5
25 26 27 28	3.2	Site Loo Land U Historic 3.3.1 3.3.2	cation se and Cultur Prehistor Historic I	ral Resources ic Occupation ndian Tribes	3-1 3-1 3-4 3-5 3-5
25 26 27 28 29	3.2	Site Loo Land U Historic 3.3.1 3.3.2 3.3.3	cation se and Cultur Prehistor Historic I Historic I	ral Resources ic Occupation ndian Tribes Euro-American Exploration and Settlement	3-1 3-1 3-4 3-5 3-5 3-5 3-6
25 26 27 28 29 30	3.2 3.3	Site Loc Land U Historic 3.3.1 3.3.2 3.3.3 3.3.4	cation se and Cultur Prehistor Historic I Historic E Archaeol	ral Resources ic Occupation ndian Tribes Euro-American Exploration and Settlement logical and Historic Resources at the Proposed IIFP Site	3-1 3-1 3-4 3-5 3-5 3-6 3-7
25 26 27 28 29 30 31	3.2 3.3 3.4	Site Loo Land U Historic 3.3.1 3.3.2 3.3.3 3.3.4 Visual F	cation se Prehistor Historic I Historic E Archaeol Resources	ral Resources ic Occupation ndian Tribes Euro-American Exploration and Settlement logical and Historic Resources at the Proposed IIFP Site	3-1 3-4 3-5 3-5 3-6 3-7 3-8
25 26 27 28 29 30 31 32	3.2 3.3	Site Loo Land U Historic 3.3.1 3.3.2 3.3.3 3.3.4 Visual F Climato	cation se Prehistor Historic I Historic E Archaeol Resources logy, Mete	ral Resources ic Occupation ndian Tribes Euro-American Exploration and Settlement logical and Historic Resources at the Proposed IIFP Site orology, and Air Quality	3-1 3-4 3-5 3-5 3-6 3-7 3-8 3-9
25 26 27 28 29 30 31 32 33	3.2 3.3 3.4	Site Loo Land U Historic 3.3.1 3.3.2 3.3.3 3.3.4 Visual F Climato 3.5.1	cation se Prehistor Historic I Historic E Archaeol Resources logy, Mete Climatolo	ral Resources ic Occupation ndian Tribes Euro-American Exploration and Settlement logical and Historic Resources at the Proposed IIFP Site orology, and Air Quality	3-1 3-4 3-5 3-5 3-5 3-6 3-7 3-8 3-9 3-9
25 26 27 28 29 30 31 32 33 33	3.2 3.3 3.4	Site Loo Land U Historic 3.3.1 3.3.2 3.3.3 3.3.4 Visual F Climato	cation se Prehistor Historic I Historic E Archaeol Resources logy, Mete Climatolo Greenho	ral Resources ic Occupation ndian Tribes Euro-American Exploration and Settlement ogical and Historic Resources at the Proposed IIFP Site orology, and Air Quality ogy use Gases	3-1 3-4 3-5 3-5 3-6 3-7 3-8 3-9 3-9 3-9 3-10
25 26 27 28 29 30 31 32 33 34 35	3.2 3.3 3.4	Site Loo Land U Historic 3.3.1 3.3.2 3.3.3 3.3.4 Visual F Climato 3.5.1	cation se Prehistor Historic I Historic E Archaeol Resources logy, Mete Climatolo Greenho 3.5.2.1	ral Resources ric Occupation ndian Tribes Euro-American Exploration and Settlement logical and Historic Resources at the Proposed IIFP Site orology, and Air Quality ogy use Gases Greenhouse Gas Emissions and Sinks in the United States	3-1 3-4 3-5 3-5 3-6 3-7 3-8 3-9 3-9 3-10 3-11
25 26 27 28 29 30 31 32 33 34 35 36	3.2 3.3 3.4	Site Loo Land U Historic 3.3.1 3.3.2 3.3.3 3.3.4 Visual F Climato 3.5.1	cation se Prehistor Historic I Historic E Archaeol Resources logy, Mete Climatolo Greenho 3.5.2.1 3.5.2.2	ral Resources ic Occupation ndian Tribes Euro-American Exploration and Settlement ogical and Historic Resources at the Proposed IIFP Site orology, and Air Quality ogy use Gases Greenhouse Gas Emissions and Sinks in the United States Greenhouse Gas Emissions and Sinks in New Mexico	3-1 3-4 3-5 3-5 3-6 3-7 3-8 3-9 3-9 3-9 3-10
25 26 27 28 29 30 31 32 33 34 35 36 37	3.2 3.3 3.4	Site Loo Land U Historic 3.3.1 3.3.2 3.3.3 3.3.4 Visual F Climato 3.5.1	cation se Prehistor Historic I Historic E Archaeol Resources logy, Mete Climatolo Greenho 3.5.2.1	ral Resources ic Occupation ndian Tribes Euro-American Exploration and Settlement ogical and Historic Resources at the Proposed IIFP Site orology, and Air Quality orology. and Air Quality gy use Gases Greenhouse Gas Emissions and Sinks in the United States Greenhouse Gas Emissions and Sinks in New Mexico Projected Impacts from Construction and Operation of the	3-1 3-4 3-5 3-5 3-6 3-7 3-8 3-9 3-9 3-10 3-11
25 26 27 28 29 30 31 32 33 34 35 36 37 38	3.2 3.3 3.4	Site Loo Land U Historic 3.3.1 3.3.2 3.3.3 3.3.4 Visual F Climato 3.5.1	cation se Prehistor Historic I Historic E Archaeol Resources logy, Mete Climatolo Greenho 3.5.2.1 3.5.2.2	ral Resources ic Occupation ndian Tribes Euro-American Exploration and Settlement ogical and Historic Resources at the Proposed IIFP Site orology, and Air Quality gy use Gases Greenhouse Gas Emissions and Sinks in the United States Greenhouse Gas Emissions and Sinks in New Mexico Projected Impacts from Construction and Operation of the Proposed IIFP Facility on Carbon Dioxide and Other	3-1 3-4 3-5 3-5 3-6 3-7 3-8 3-9 3-9 3-10 3-11 3-12
25 26 27 28 29 30 31 32 33 34 35 36 37 38 39	3.2 3.3 3.4	Site Loo Land U Historic 3.3.1 3.3.2 3.3.3 3.3.4 Visual F Climato 3.5.1	cation se Prehistor Historic I Historic E Archaeol Resources logy, Mete Climatolo 3.5.2.1 3.5.2.2 3.5.2.3	ral Resources ric Occupation ndian Tribes Euro-American Exploration and Settlement ogical and Historic Resources at the Proposed IIFP Site orology, and Air Quality ogy use Gases Greenhouse Gas Emissions and Sinks in the United States Greenhouse Gas Emissions and Sinks in New Mexico Projected Impacts from Construction and Operation of the Proposed IIFP Facility on Carbon Dioxide and Other Greenhouse Gases	3-1 3-4 3-5 3-5 3-6 3-7 3-8 3-9 3-9 3-10 3-11
25 26 27 28 29 30 31 32 33 34 35 36 37 38	3.2 3.3 3.4	Site Loc Land U Historic 3.3.1 3.3.2 3.3.3 3.3.4 Visual F Climato 3.5.1 3.5.2	cation se Prehistor Historic I Historic E Archaeol Resources logy, Mete Climatolo Greenho 3.5.2.1 3.5.2.2 3.5.2.3 Meteorol	ral Resources ic Occupation ndian Tribes Euro-American Exploration and Settlement ogical and Historic Resources at the Proposed IIFP Site orology, and Air Quality ogy use Gases Greenhouse Gas Emissions and Sinks in the United States Greenhouse Gas Emissions and Sinks in New Mexico Projected Impacts from Construction and Operation of the Proposed IIFP Facility on Carbon Dioxide and Other Greenhouse Gases	3-1 3-4 3-5 3-5 3-6 3-7 3-8 3-9 3-9 3-10 3-11 3-12 3-14
25 26 27 28 29 30 31 32 33 34 35 36 37 38 39 40	3.2 3.3 3.4	Site Loo Land U Historic 3.3.1 3.3.2 3.3.3 3.3.4 Visual F Climato 3.5.1 3.5.2	cation se Prehistor Historic I Historic E Archaeol Resources logy, Mete Climatolo Greenho 3.5.2.1 3.5.2.2 3.5.2.3 Meteorol	ral Resources ric Occupation ndian Tribes Euro-American Exploration and Settlement ogical and Historic Resources at the Proposed IIFP Site orology, and Air Quality ogy use Gases Greenhouse Gas Emissions and Sinks in the United States Greenhouse Gas Emissions and Sinks in New Mexico Projected Impacts from Construction and Operation of the Proposed IIFP Facility on Carbon Dioxide and Other Greenhouse Gases	3-1 3-4 3-5 3-5 3-5 3-6 3-7 3-8 3-9 3-9 3-10 3-11 3-12 3-14 3-14

1	<u>Secti</u>	<u>on</u>			<u>Page</u>
2	3.6	Geology	, Minerals	s, and Soil	3-22
3		3.6.1	Regiona	I and Site Near-surface Geology	3-22
4		3.6.2	Seismici	ty and Volcanism	3-23
5		3.6.3	Minerals		3-23
6		3.6.4	Soil		3-27
7	3.7	Water R	esources		3-31
8		3.7.1	Groundv	vater	3-31
9			3.7.1.1	Regional Groundwater	3-31
10			3.7.1.2	Local Groundwater	3-32
11			3.7.1.3	Groundwater Use	3-43
12			3.7.1.4	Groundwater Quality	3-43
13		3.7.2	Surface	Water	3-44
14	3.8	Ecologic		rces	3-49
15		3.8.1	Ecosyste	ems in the Proposed Facility	3-49
16			3.8.1.1	Western Great Plains Shortgrass Prairie	3-49
17			3.8.1.2	Apacherian-Chihuahuan Mesquite Upland Scrub	3-49
18			3.8.1.3	Wetland and Riparian Habitat	3-51
19		3.8.2	Vegetati	on of the Proposed Facility	3-51
20		3.8.3		hat Could Occur on the Site and Proposed Facility	3-51
21		3.8.4	Wildlife -	Travel Corridors for Resident and Migratory Species	3-55
22			3.8.4.1	Migratory Species	3-55
23			3.8.4.2	Resident Species	3-55
24		3.8.5	Critical H	labitats	3-55
25		3.8.6	Wildlife \$	Sanctuaries, Wildlife Management Areas, Refuges,	
26			and Pres	serves	3-55
27			3.8.6.1	Green Meadow Lake	3-55
28			3.8.6.2	Prairie Chicken Wildlife Area	3-56
29			3.8.6.3	Lesser Prairie-Chicken Habitat Preservation Area of Critical	
30				Environmental Concern and Proposed Lesser	
31				Prairie-Chicken Expansion Corridor	3-56
32		3.8.7	Special-	Status Species	3-56
33			3.8.7.1	Federally Endangered Species	3-59
34			3.8.7.2	Federally Proposed Endangered Species	3-59
35			3.8.7.3	Federal Candidate Species	3-60
36			3.8.7.4	Federal Species of Concern	3-60
37			3.8.7.5	New Mexico Threatened Species	3-61
38	3.9	Socioec	onomics a	and Environmental Justice	3-61
39		3.9.1	Demogra	aphy	3-62
40			3.9.1.1	Populations within the Socioeconomic ROI	3-62
41			3.9.1.2	Environmental Justice: Minority and Low Income Populations	3-66
42		3.9.2	Employr	nent and Income	3-73
43			3.9.2.1	Employment	3-73
44			3.9.2.2	Income	3-73

1	<u>Section</u>	<u>on</u>		<u>Page</u>
2		3.9.3	Taxes	3-73
3			3.9.3.1 Income Taxes	3-73
4			3.9.3.2 Sales Tax/Gross Receipts Tax	3-76
5			3.9.3.3 Property Taxes	3-77
6		3.9.4	Housing	3-78
7		3.9.5	Public Utilities	3-79
8			3.9.5.1 Major Public Water Suppliers	3-79
9			3.9.5.2 Major Public Wastewater Treatment Facilities	3-79
10		3.9.6	Community Services	3-80
11			3.9.6.1 Education	3-80
12			3.9.6.2 Fire Protection	3-80
13			3.9.6.3 Law Enforcement	3-81
14			3.9.6.4 Hospitals and Physicians	3-81
15	3.10		and Transportation	3-82
16		3.10.1	Roadways	3-82
17		3.10.2	Railroads	3-82
18	~ · · ·	3.10.3	Airports	3-84
19	3.11			3-84
20		3.11.1	Noise Level Standards	3-84
21		3.11.2	Noise Receptors in the Vicinity of the Proposed Facility	3-85
22	o 40	3.11.3	Noise in the Vicinity of the Proposed Facility	3-85
23	3.12		and Occupational Health	3-85
24		3.12.1	Background Radiological Exposure	3-85
25	0.40	3.12.2	Background Chemical Characteristics	3-86
26 27	3.13	Referen	ices	3-87
28	4.0	ENVIRC	ONMENTAL IMPACTS	4-1
29	4.1		ed Action	4-1
30		4.1.1	Environmental Impacts of Construction	4-1
31			4.1.1.1 Land Use	4-1
32			4.1.1.2 Historic and Cultural Resources	4-2
33			4.1.1.3 Visual Resources	4-3
34			4.1.1.4 Climatology, Meteorology, and Air Quality	4-3
35			4.1.1.5 Geology, Minerals, and Soil	4-9
36			4.1.1.6 Water Resources	4-9
37			4.1.1.7 Ecological Resources	4-12
38			4.1.1.8 Socioeconomic Resources and Environmental Justice	4-13
39			4.1.1.9 Traffic and Transportation	4-20
40			4.1.1.10 Noise	4-21
41			4.1.1.11 Public and Occupational Health Impacts	4-21
42			4.1.1.12 Waste Management	4-22

1	<u>Secti</u>	on			Page
2		4.1.2	Environm	nental Impacts of Operation	4-24
3			4.1.2.1	Land Use	4-24
4			4.1.2.2	Historic and Cultural Resources	4-25
5			4.1.2.3	Visual Resources	
6			4.1.2.4	Climate, Meteorology and Air Quality	4-25
7			4.1.2.5	Geology, Minerals, and Soil	4-30
8			4.1.2.6	Water Resources	4-31
9			4.1.2.7	Ecological Resources	4-34
10			4.1.2.8	Socioeconomic Resources and Environmental Justice	4-34
11			4.1.2.9	Traffic and Transportation	4-40
12			4.1.2.10	Noise Impacts	4-44
13			4.1.2.11	Public and Occupational Health Impacts	4-44
14			4.1.2.12	Waste Management Impacts	
15			4.1.2.13	Impacts of Postulated Accidents	4-57
16		4.1.3	Decomm	issioning Impacts	4-63
17	4.2	Cumula		ts	
18		4.2.1	Past, Pre	esent, and Reasonably Foreseeable Future Actions	4-68
19			4.2.1.1	Proposed IIFP Facility Preconstruction Activities	4-68
20			4.2.1.2	Proposed Phase 2 of the IIFP Facility	4-69
21			4.2.1.3	URENCO USA/LES Uranium Enrichment Facility	4-70
22			4.2.1.4	DOE Waste Isolation Pilot Plant (WIPP)	4-71
23			4.2.1.5	Regional Energy Production Facilities	
24		4.2.2	Cumulati	ve Impacts to Environmental Resources	
25			4.2.2.1	Land Use	
26			4.2.2.2	Historic and Cultural Resources	4-72
27			4.2.2.3	Visual Resources	4-72
28			4.2.2.4	Climatology/Meteorology/Air Quality	4-72
29			4.2.2.5	Geology, Minerals, and Soil	
30			4.2.2.6	Water Resources	
31			4.2.2.7	Ecological Resources	
32			4.2.2.8	Socioeconomic Resources	
33			4.2.2.9	Traffic and Transportation	4-78
34			4.2.2.10	Noise	
35			4.2.2.11	Public and Occupational Health	
36			4.2.2.12	Waste Management	4-81
37	4.3	No-Acti		ive	4-86
38	4.4				4-88
39		-			-
40	5.0	MITIGA	TION MEA	ASURES AND COMMITMENTS	5-1
41	5.1	Referer	nces		5-10
42					

1	<u>Section</u> P				
2	6.0	ENVIRONMENTAL MEASUREMENTS AND MONITORING PROGRAMS	6-1		
3	6.1	Radiological Monitoring Program	6-1		
4		6.1.1 Effluent Monitoring Program	6-1		
5			6-3		
6		0	6-4		
7			6-4		
8		6.1.2.1 Sampling Program	6-4		
9		6.1.2.2 Procedures	6-6		
10		6.1.2.3 Reporting	6-7		
11	6.2		6-7		
12		6.2.1 Introduction	6-7		
13		6.2.2 Evaluation and Analysis of Samples	6-8		
14		6.2.3 Quality Assurance	6-9		
15			6-9		
16			6-9		
17			6-10		
18		6.2.7 Environmental Monitoring	5-11		
19			5-12		
20	6.3	Ecological Monitoring	5-12		
21			6-12		
22		6.3.2 Monitoring Program Elements	5-13		
23		6.3.3 Observations and Sampling Design	5-13		
24		6.3.3.1 Vegetation 6	5-13		
25		6.3.3.2 Birds 6	5-14		
26		6.3.3.3 Mammals 6	5-14		
27		6.3.3.4 Reptiles and Amphibians 6	6-14		
28	6.4	References6	6-15		
29 30	7.0	COST-BENEFIT ANALYSIS SUMMARY	7-1		
31	7.1		7-1		
32	7.2	1	7-2		
33			7-2		
34		7.2.1.1 Internal Costs	7-2		
35		7.2.1.2 External Costs	7-3		
36		7.2.2 Operations Costs	7-4		
37		7.2.2.1 Internal Costs	7-4		
38	7.0		7-6		
39	7.3	I I I I I I I I I I I I I I I I I I I	7-7		
40			7-7		
41	7 4		7-8		
42	7.4		7-9		
43	7.5	References7	7-10		

1	<u>Section</u>	<u>Section</u> Pa		
2	8.0	SUMMARY OF ENVIRONMENTAL CONSEQUENCES	8-1	
3 4 5	8.1 8.2 8.3	Unavoidable Adverse Environmental Impacts Irreversible and Irretrievable Commitments of Resources Relationship between Local Short-Term Uses of the Environment and the	8-2 8-3	
6 7 8	8.4	Maintenance and Enhancement of Long-Term Productivity References	8-4 8-5	
9	9.0	LIST OF PREPARERS	9-1	
10 11 12	9.1 9.2	U.S. Nuclear Regulatory Commission Contributors Straughan Environmental and Tetra Tech Contributors	9-1 9-2	
13	10.0	GLOSSARY	10-1	
14 15 16 17 18 19 20	APPE	NDICESAPPENDIX ASCOPING SUMMARYAPPENDIX BCONSULTATION/CORRESPONDENCEAPPENDIX CAIR EMISSIONSAPPENDIX DSOCIOECONOMIC INFORMATIONAPPENDIX ETRANSPORTATION OF RADIOACTIVE MATERIALS	A-1 B-1 C-1 D-1 E-1	

## LIST OF TABLES

1	<u>Table</u>		<u>Page</u>
2	1-1	Applicable State of New Mexico Laws, Regulations, and Agreements.	1-8
3 4	1-2	Legal/Regulatory Requirements and Authorizations for Site Preparation and Construction of the Proposed IIFP Facility	1-13
5	1-3	Legal/Regulatory Requirements and Authorizations for Operation of	
6 7	2-1	the Proposed IIFP Facility Facility Design Basis Inventories	1-15 2-15
8	2-1	Projected Annual Gaseous Emissions to the Atmosphere from Phase 1	2-15
9	2-2	Facility Operations	2-15
10	2-3	Phase 1 Estimated Annual Solid Waste Generation - Operations	2-13
11	2-4	Comparison of Impacts between Proposed Action and No-Action	
12		Alternatives	2-26
13	2-5	IIFP's Evaluation Criteria for Fine Screening	2-30
14	3-1	New Mexico GHG Emissions, by Sector	3-13
15 16	3-2	Comparison of New Mexico vs. U.S GHG Emissions (Percent) by Sector	3-14
17	3-3	Monthly Temperature in Hobbs, New Mexico, 1912 to 2010	3-14
18	3-4	Monthly Precipitation in Hobbs, New Mexico, from 1912 to 2010	3-16
19	3-5	Weather Stations Located Near the Proposed IIFP Site	3-17
20	3-6	Federal and New Mexico Ambient Air Quality Standards	3-19
21	3-7	Allowable Prevention of Significant Deterioration Increments	3-20
22	3-8	Ambient Levels of Criteria Pollutants in Nearby Counties	3-21
23	3-9	Lea County Criteria Pollutant Emissions in 2002	3-22
24	3-10	Summary of Active Mines, Mills, Pits and Quarries in Lea County	3-27
25	3-11	Oil and Gas Wells within 1.6 km (1 mi) of the Site	3-29
26	3-12	Site Soil Characteristics	3-29
27	3-13	Summary of Potential Deep-Aquifer Groundwater Sources for	
28		Lea County	3-38
29	3-14	Summary of Supply Wells within 1.6 km (1 mi) of the Site	3-40
30	3-15	Summary of Groundwater Use in Lea County, 2005	3-43
31	3-16	Summary of City of Hobbs Municipal Water System Groundwater	
32		Water Quality, 2005 – 2009	3-45
33	3-17	Mammal, Bird, Amphibian, and Reptile Species Likely to be Present	
34		at the Proposed Site and Vicinity	3-52
35	3-18	Rare, Threatened or Endangered Species Listed for Lea County,	
36		New Mexico.	3-58
37	3-19	Select Population Characteristics of Counties within the ROI and the	
38		State of New Mexico	3-64
39	3-20	Population Estimates of ROI Counties and Incorporated	0.05
40	0.04	Municipalities, 2009	3-65
41	3-21	Historic Population in the ROI, 1990 to 2009	3-65
42	3-22	Projected Population in the ROI, 2005 to 2035	3-65
43	3-23	Block Groups within 80 km (50 mi) of the Proposed IIFP Site with	
44 45		Significant Minority or Low-Income Populations (Meeting 50 Percent	
45 46		Criteria or Exceeding Respective County or State Percentages by 20 Percent)	3-71
40 47	3-24	20 Percent) Employment in ROI, by Industry, 2001 to 2008	3-71
47 48	3-24 3-25	Labor Statistics, ROI and New Mexico, 2001 to 2010	3-74
10	5 20		0,0

## LIST OF TABLES (CONTINUED)

1	<u>Table</u>		<u>Page</u>
2	3-26	Income Statistics, ROI Counties and Population Centers, and	
3		New Mexico, 2008	3-76
4	3-27	Gross Receipts Tax Rates in the ROI, as of July, 2010	3-77
5	3-28	IIFP Annual Property Tax Information	3-78
6	3-29	Housing Characteristics in ROI Counties and Population Centers, 2008	3-78
7	3-30	Major Public Water Suppliers in ROI, 2007 – 2009	3-79
8	3-31	Major Wastewater Treatment Facilities in ROI	3-79
9	3-32	Public School Districts in the ROI, 2008	3-80
10	3-33	Fire Protection in the ROI, 2010	3-80
11	3-34	Law Enforcement in ROI Counties and Incorporated Places, 2009	3-81
12	3-35	AADT Volumes for Roadways that Access the Proposed IIFP Site	3-82
13	4-1	CO <sub>2</sub> Emissions from Construction Equipment	4-4
14	4-2	Emissions from Workforce Commuting and Delivery Activities During	
15		Construction	4-4
16	4-3	Construction Equipment and Hours of Operation by Type and Month	4-6
17	4-4	Estimated Maximum Annual Emissions from Construction of the	
18		IIFP Facility	4-7
19	4-5	Comparison of Maximum Annual Emissions from Construction of	
20		the IIFP Facility to Lea County Baseline Conditions	4-8
21	4-6	Comparison of Predicted Maximum Downwind Concentrations Due	
22		to Construction Activities to NAAQS	4-8
23	4-7	Assumptions for Workforce Characterization during Peak	
24		Construction Period	4-15
25	4-8	Direct and Indirect Employment	4-15
26	4-9	Nonfatal/Fatal Occupational Injuries Projected for IIFP Facility	
27		Construction	4-21
28	4-10	Solid Waste Generation - Construction	4-23
29	4-11	Hazardous Waste Generation - Construction	4-23
30	4-12	Low Level Radioactive Waste Generation - Construction	4-23
31	4-13	Annual Transportation-Related CO <sub>2</sub> Emissions During IIFP Facility	
32		Operations	4-26
33	4-14	Estimated Maximum Annual Criteria Pollutant Emissions from	
34		Phase 1 Operation of the IIFP Facility	4-28
35	4-15	Estimated Maximum Annual Criteria Pollutant Emissions from	
36		Highway Vehicles during Phase 1 Operation of the IIFP Facility	4-28
37	4-16	Comparison of Maximum Annual Emissions from Phase 1	
38		Operations to Lea County Baseline Conditions	4-28
39	4-17	Predicted Property Boundary Concentrations Due to Phase 1	
40		Operations, NAAQS and Allowable Class II PSD Increments	4-29
41	4-18	Annual Nonradioactive Gaseous Emissions from the Operation of the	
42		Proposed IIFP Facility	4-30
43	4-19	Assumptions for Workforce Characterization During Phase 1	
44		Operation	4-35
45	4-20	Direct and Indirect Employment during IIFP Phase 1 Operation	4-36
46	4-21	Estimated Gross Receipts and Income Tax Payments to New Mexico	
47		and Lea County for the Phase 1 Operation Period, 2009 Dollars	4-37

## LIST OF TABLES (CONTINUED)

1	<u>Table</u>		<u>Page</u>
2	4-22	Annual Collective Doses to Various Receptors from Radiological	
3		Transportation	4-43
4 5	4-23 4-24	Estimated and Bounding Radiological Releases from the Stacks Annual and Committed Dose Equivalents for Exposures to the	4-45
6		MEI from Gaseous Effluents	4-47
7	4-25	Annual and Committed Dose Equivalents for Exposure to the Nearest	
8		Resident from Gaseous Effluents	4-47
9	4-26	Collective Dose Equivalents to All Ages Population (person-Sv)	
10	4.07	(gas release pathways)	4-49
11	4-27	Collective Dose Equivalents to All Ages Population (person-rem)	4 50
12	4-28	(gas release pathways).	4-50
13 14	4-28 4-29	Estimated Annual Nonradiological Gaseous Fluoride Emissions Annual Nonfatal and Fatal Occupational Injuries Projected for	4-52
15	4-29	Operation of the IIFP Facility	4-53
16	4-30	Solid Waste Generation – Operations	4-55
17	4-31	Hazardous Waste Generation – Operations	4-55
18	4-32	Low Level Radioactive Waste Generation – Operations	4-55
19	4-33	Accident Consequence Categories	4-59
20	4-34	Chemical Consequence Exposure Thresholds	4-59
21	4-35	Summary of Accident Analysis Results	4-60
22	4-36	Summary of Annual Radiological Transportation Shipments	4-62
23	4-37	Annual Accident Dose-Risk and LCF-Risk from Radiological	
24		Transportation	4-62
25	4-38	Phase 2 Construction Solid Waste Generation	4-82
26	4-39	Phase 2 Construction Hazardous Waste Generation	4-82
27	4-40	Phase 2 Construction Radioactive Waste Generation	4-82
28	4-41	Cumulative Solid Waste Generation – Phase 1 and 2 IIFP Facility	4-84
29	4-42	Cumulative Hazardous Waste Generation Phase 1 and 2	
30		IIFP Facility	4-85
31	4-43	Cumulative Radioactive Waste Generation – Phase 1 and 2	4.05
32	<b>F</b> A	IIFP Facility	4-85
33	5-1	Summary of Potential Mitigation Measures Proposed by IIFP for	5.0
34 25	5-2	Construction (including preconstruction activities)	5-2
35 36	5-2	Summary of Potential Mitigation Measures Proposed by IIFP for Operations	5-6
30 37	6-1	Guidance Documents Applicable to Radiological Monitoring Program.	6-2
38	6-2	Gaseous Effluent Sampling Program	6-3
39	6-3	Radiological Sampling and Analysis Program	6-5
40	6-4	Baseline Radiological Soil and Vegetation Samples	6-6
41	6-5	Physicochemical Sampling	6-8
42	6-6	Required Minimum Detectable Concentrations for Environmental	
43		Sample Analyses	6-9
44	6-7	Stormwater Monitoring Program	6-10
45	6-8	Baseline Physicochemical Soil Sample Results	6-11
46	6-9	Baseline Physicochemical Vegetation Sample Results	6-12
47	7-1	Construction Capital and Labor Costs for the IIFP Facility	
48		(millions of 2009 dollars)	7-2

## LIST OF TABLES (CONTINUED)

1	<u>Table</u>		<u>Page</u>
2	7-2	Estimated Annual Waste Disposal Costs (millions of 2009 dollars)	7-5
3	7-3	Estimated Replacement Capital Expenditures (millions of 2009 dollars)	7-6
4	7-4	Total Annual Internal Operations Costs (millions of 2009 dollars)	7-6

## **LIST OF FIGURES**

1	<b>Figure</b>		<u>Page</u>
2	2-1	General Site Location Map	2-3
3	2-2	Proposed IIFP Facility Boundary.	2-4
4	2-3	Plant Throughput for the DUF <sub>6</sub> Deconversion Process	2-5
5	2-4	Process Flow Chart for Deconversion of DUF <sub>6</sub> to DUF <sub>4</sub>	2-7
6	2-5	Process Flow Chart for SiF <sub>4</sub> Production.	2-8
7	2-6	Process Flow Chart for BF <sub>3</sub> Production	2-9
8	2-7	Plant KOH Scrubbing System Process Flow	2-17
9	2-8	EPP HF Neutralization and KOH Regeneration Processes.	2-20
10	3-1	80-km (50-mi) Radius Map	3-2
11	3-2	10-km (6-mi) Radius Map	3-3
12	3-3	Wind Roses For Midland-Odessa, Roswell, Hobbs, and	
13		Eunice for 1993	3-18
14	3-4	Physiography of New Mexico	3-24
15	3-5	PGA 10% for New Mexico	3-25
16	3-6	Mineral Resource Map	3-26
17	3-7	Oil and Gas Well Map	3-28
18	3-8	Section 27 Soils Map	3-30
19	3-9	Underground Water Basins of NM	3-33
20	3-10	Geologic Cross-section Showing the Deep Aquifers of Lea County	3-34
21	3-11	Groundwater Flow Map	3-35
22	3-12	Depth to Groundwater Map	3-36
23	3-13	Critical Management Areas Lea County Basin	3-39
24	3-14	1-Mile Radius Groundwater Well Map	3-41
25	3-15	6-Mile Radius Groundwater Well Map	3-42
26	3-16	Ephemeral Stream Map	3-46
27	3-17	Water Distances Map	3-47
28	3-18	FEMA Мар	3-48
29	3-19	Vegetation Communities Map	3-50
30	3-20	Proposed Lesser Prairie-Chicken Corridor Map	3-57
31	3-21	Region of Influence Map	3-63
32	3-22	African American Map	3-68
33	3-23	Some Other Race Map	3-69
34	3-24	Hispanic Ethnicity Map	3-70
35	3-25	Low-Income Household Map	3-72
36	3-26	AADT Location Map	3-83
37	3-27	Major Sources and Levels in the Vicinity of the Proposed FEP/DUP	
38		Background Radiation Exposure	3-87
39	4-1	50-Mile Sectors	4-48
40			

## **EXECUTIVE SUMMARY**

### 2 Background

1

3 Under the provisions of the Atomic Energy Act and pursuant to Title 10 of the U.S. Code of Federal Regulations Part 40 (10 CFR 40), the U.S. Nuclear Regulatory Commission (NRC) is 4 5 considering whether to issue a license that would allow International Isotopes Fluorine Products. Incorporated (IIFP) to possess, use, transfer, or deliver source and byproduct materials at a 6 proposed fluorine extraction and depleted uranium deconversion facility near Hobbs in Lea 7 8 County, New Mexico. The scope of activities to be conducted under the license would include 9 the construction, operation, and decommissioning of the proposed IIFP facility. The facility would deconvert commercially generated depleted uranium hexafluoride (DUF<sub>6</sub>) into depleted 10 uranium dioxide (DUO<sub>2</sub>) for long-term stable disposal, and into fluorine products for resale. 11  $DUF_6$  is the by-product of uranium enrichment. The application for the license was filed with the 12 NRC by IIFP, on December 30, 2009. To support its licensing decision on IIFP's proposed 13 facility, the NRC determined that the NRC's implementing regulations in 10 CFR 51 for the 14 National Environmental Policy Act require the preparation of an Environmental Impact 15 Statement (EIS). The EIS is used to examine the potential environmental impacts of the 16 proposed IIFP facility and reasonable alternatives. Based on the EIS and other information, the 17 NRC will determine whether to issue a license to IIFP for the construction, operation, and 18 19 decommissioning of the proposed IIFP facility.

### 20 The Proposed Action

21 The proposed action considered in this draft EIS is for NRC to grant IIFP a license to construct, operate, and decommission a fluorine extraction and depleted uranium deconversion facility. 22 23 The IIFP facility would include a commercial plant to produce specialty fluoride gas products for sale and DUO<sub>2</sub> for disposal. IIFP would own the facility and be responsible for its operation and 24 performance. The proposed facility, if licensed, would be 22.5 kilometers (km) (14 miles [mi]) 25 26 west of Hobbs, New Mexico. The proposed tract of land (IIFP site) occupies 259 ha (640 ac), 27 and the proposed facility would occupy an estimated 16 ha (40 ac) of the tract, not including roadways and other infrastructure improvements. 28

If the license is approved, facility construction activities would begin in the second quarter of
2012 and operations would begin in the fourth quarter of 2013. The proposed facility is
designed to be capable of deconverting up to 3.4 million kilograms (kg) (7.5 million pounds, or
3,750 tons) per year of DUF<sub>6</sub>. The annual capacity of approximately 3.4 million kg (3,750 tons)
per year equates to about 9,300 kg/day (10.3 tons/day) on average. Following operations the
facility is expected to be decommissioned following termination of the license.

### 35 **Preconstruction Activities**

36 The applicant's license application states that IIFP anticipates commencement of certain

37 preconstruction activities on the proposed IIFP site prior to the NRC's decision on whether to

issue a license for the construction, operation, and decommissioning of the proposed facility.

39 The preconstruction activities would be considered by the NRC as a cumulative effect and not a

40 part of the proposed action. Preconstruction could include the following activities and facilities:

41 land clearing; site grading (excavating and/or blasting); erosion control and stormwater control

42 measures installation; access road and parking facilities construction; and others.

#### 1 Purpose and Need for the Proposed Action

Detailed information on the purpose and need for action is described in Chapter 1 of this draft 2 EIS. The proposed action is intended to satisfy the need for a facility that would deconvert 3 4  $DUF_{6}$  into  $DUO_{2}$  for disposal. An added goal of IIFP would be to produce fluoride products for commercial resale. Without a facility such as the proposed IIFP facility, DUF<sub>6</sub> would continue to 5 6 be stored, typically in 12.7-metric ton (14-ton) cylinders, at commercial uranium enrichment facilities in the United States. Although DUF<sub>6</sub> could be transferred to the U.S. Department of 7 Energy (DOE) for a fee, DOE's existing inventory of DUF<sub>6</sub> is not projected to be deconverted for 8 9 approximately 25 years. Further, long-term storage of  $DUF_6$  represents a potential chemical hazard if the material is not properly managed, and deconversion to  $DUO_2$  is preferable. The 10 fluoride products are potentially valuable for applications in the electronic, solar panel, and 11 12 semi-conductor markets, among others. In addition, anhydrous hydrogen fluoride (AHF) is a byproduct of the deconversion process and is an important chemical in various industrial 13 14 applications.

#### 15 Alternatives

16 A detailed analysis of alternatives is included in Chapter 2 of this draft EIS. The no-action alternative is considered in this draft EIS as a baseline for comparison. Under the no-action 17 alternative, NRC would not grant a license to IIFP to construct, operate, and decommission the 18 proposed facility near Hobbs, New Mexico, to receive and process source material, and to ship 19 products and low-level radioactive waste (LLW). However, impacts from preconstruction 20 21 activities could occur under the no-action alternative. The proposed site would remain in its current or preconstruction condition. The regional economy would not be changed either 22 positively or negatively, except by preconstruction. LLW would not be shipped to licensed 23 24 disposal facilities for disposal. Fluoride products would not be manufactured and sold to end users. Planned or existing commercial enrichment facilities would not be able to send their 25 DUF<sub>6</sub> to the IIFP facility for deconversion. 26

27 Four options would be open to these commercial facilities, in the event of the no-action alternative: (1) ship the DUF<sub>6</sub> to DOE facilities, (2) ship the DUF<sub>6</sub> to facilities overseas, 28 (3) indefinitely store the  $DUF_{6}$ , or (4) construct their own deconversion facilities. DOE has 29 constructed two facilities to deconvert DUF<sub>6</sub> to uranium oxides (different compounds than that 30 which would be produced by IIFP's proposed facility) and hydrofluoric acid: one in Paducah, 31 Kentucky and one in Piketon (Portsmouth), Ohio. Therefore, shipment to these DOE facilities is 32 a viable option under the no-action alternative. Given that DOE has a backlog of 700,000 metric 33 34 tons (771,618 tons) of DUF<sub>6</sub> (stored in approximately 57,000 cylinders) to deconvert, it may take DOE approximately 25 years to complete its mission before beginning to deconvert privately 35 generated  $DUF_{6}$ . The DOE process does not produce the fluoride products, and it produces a 36 hydrofluoric acid solution rather than the anhydrous hydrogen fluoride, which is an important 37 38 chemical in various industrial applications.

IIFP conducted a site selection process to determine the best location, by IIFP criteria, for the
 proposed site. The NRC staff reviewed the IIFP site selection process and determined that the
 process was rational and objective. Accordingly, no alternate sites are evaluated in the draft
 EIS.

The NRC staff evaluated several alternative technologies, including: (1) a direct deconversion
process; (2) the DOE deconversion process that is used at Paducah, Kentucky, and Piketon
(Portsmouth), Ohio; and (3) a foreign (European) process. The direct deconversion, DOE

1 deconversion, and foreign conversion alternative processes were eliminated from analysis in the

2 draft EIS because (1) the applicant owns and has expertise in a competing technology, (2) the

3 impacts of implementing these technologies would be sufficiently similar to the proposed action,

and (3) none of these processes would satisfy the goal to produce marketable fluoride by-

5 products.

6 The NRC staff also considered an alternative that would ship the U.S.-generated DUF<sub>6</sub> to

7 overseas facilities for deconversion. However, because of prohibitive cost of such shipments,

8 this alternative was eliminated from consideration in the draft EIS. An alternative that would

9 indefinitely store the DUF<sub>6</sub> was also eliminated from consideration because long-term storage of

10 DUF<sub>6</sub> represents a potential chemical hazard if not properly managed, and such an alternative

11 would not meet the underlying need for deconversion of the DUF<sub>6</sub>. Lastly, the NRC staff

considered an alternative in which the four U.S.-based enrichment companies could construct
 and operate their own deconversion facilities. However, because none of these firms has

expressed an interest in constructing such a facility, NRC staff concluded that this alternative

14 expressed an interest in constructing such a facility, NRC start conclud

should be eliminated from consideration in this draft EIS.

### 16 **Potential Environmental Impacts of the Proposed Action**

17 In this draft EIS, NRC staff evaluates the existing Determining the Significance of **Potential Environmental Impacts** 18 conditions (Chapter 3) and potential environmental impacts of the proposed action (Chapter 4). A 19 NRC has established a standard of standard of significance, (see text box), has been 20 significance for assessing environmental 21 established for assessing environmental impacts. impacts. Each impact is assigned one of The NRC staff has assigned each impact one of 22 the following three significance levels: 23 the three significance levels described in the 24 textbox. The environmental impacts from the • **SMALL:** The environmental effects are proposed action are SMALL or MODERATE and 25 not detectable or are so minor that they 26 could be mitigated by the methods described in would neither destabilize nor noticeably 27 Chapter 5. Environmental monitoring methods are alter any important attribute of the 28 described in Chapter 6. resource. • MODERATE: The environmental 29 Summarized below are the potential environmental effects are sufficient to noticeably alter 30 impacts of the proposed action on each of the but not destabilize important attributes of resource areas considered in this draft EIS. Each 31 the resource. 32 summary is preceded by the impact significance level for the respective resource areas. 33 • LARGE: The environmental effects are clearly noticeable and are sufficient to 34 Land Use destabilize important attributes of the

- 35 SMALL. Construction activities would occur on
- about 16 ha (40 ac) within the 259-ha (640-ac) site.
- 37 Construction of the proposed facility would alter the current land use of the entire IIFP site, a

resource.

tract known as Section 27 of Township 18 South, Range 36 East, which is primarily used for

39 cattle grazing. The transfer and conversion of the land for the facility would not conflict with any

existing Federal, State, local, or Tribal Nation land use plans, or restrict current or planned
 mineral resource exploitation. The operation of the proposed facility would be consistent with

42 the existing land use of the neighboring tracts, which support industrial facilities, natural gas and

43 oil extraction and transmission infrastructure, and agriculture and open land.

#### 1 Historical and Cultural Resources

SMALL. An archaeological survey of the entire 259-ha (640-ac) site failed to identify any 2 archeological resources other than several isolated artifacts that were not considered to be 3 eligible for the National Register of Historic Places. Consultation with Federally recognized 4 Tribal Nations and the New Mexico State Historic Preservation Division (which serves as the 5 6 State Historic Preservation Officer) did not identify any additional information on historically or culturally significant resources within the area potentially affected by the proposed facility. The 7 preconstruction, construction, and operation of the proposed facility would not adversely affect 8 9 historic resources or other cultural resources (e.g., significant archaeology sites).

#### 10 Visual and Scenic Resources

<u>SMALL.</u> The proposed 259-ha (640-ac) site is flat and sparsely developed with a few
 irregularly-spaced structures for natural gas and oil extraction, and overhead transmission lines.
 The proposed IIFP facility would be approximately 22.5 km (14 mi) west of the nearest

14 population center, Hobbs, New Mexico and would not be visible from Hobbs. The proposed site

received the lowest scenic-quality rating using the U.S. Bureau of Land Management visual

16 resource inventory process.

### 17 *Climatology, Meteorology, and Air Quality*

SMALL to MODERATE. Air concentrations of (1) criteria pollutants predicted for vehicle 18 emissions and (2) emissions of particulate matter of less than 10 microns ( $PM_{10}$ ) from fugitive 19 20 dust during construction would be below the National Ambient Air Quality Standards (NAAQS) for carbon monoxide (CO) and sulfur dioxide (SO<sub>2</sub>) emissions, and above NAAQS for nitrogen 21 dioxide (NO<sub>2</sub>), and particulate matter ( $PM_{2.5}$  and  $PM_{10}$ ) emissions. Fugitive dust emissions 22 would be temporary and localized. During construction of the IIFP facility, carbon dioxide (CO<sub>2</sub>) 23 emissions are projected to be 2,110 metric tons (2,326 tons) or 0.003 percent of New Mexico's 24 statewide output and 0.00003 percent of the projected nationwide CO<sub>2</sub> emissions for the same 25 period. A National Emissions Standards for Hazardous Air Pollutants Title V permit would not 26 be required for operations due to the low levels of estimated emissions. All stack emissions 27 28 would be monitored. During any typical year of IIFP facility operation, CO<sub>2</sub> emissions are projected to be 5,774 metric tons (6,373 tons), approximately 0.009 percent of the New Mexico 29

30 statewide output or 0.0009 percent of the nationwide emissions for calendar year 2000.

#### 31 Geology, Minerals, and Soils

32 SMALL. Construction-related impacts on the geology, minerals, and soils would occur within the 16 ha (40 ac) of the 259-ha (640-ac) site on which the proposed facility would be built, and 33 for the construction of the access road, which would extend roughly 1 kilometer (1/2 mi) from 34 35 Arkansas Junction Road (NM 483) to the entrance of the proposed facility. The site has no prime farmland, as defined by the U.S. Department of Agriculture. The site has been explored 36 for oil and gas and mined for caliche and, thus, it has very limited leasable, locatable, or 37 marketable mineral resources. Therefore, the proposed facility construction activities would not 38 result in loss of mineral resources. No impact to the underlying bedrock, mineral resources, or 39 soils is expected during the facility operations. The site is in an area of limited seismic activity 40 41 and operation of the IIFP facility is not expected to cause seismic or fault-related impacts. Any 42 seismic risk would be mitigated by incorporation of seismic criteria in the facility design.

#### 1 Water Resources

SMALL. The site has no permanent surface water and no jurisdictional wetlands. The closest 2 source of a named ephemeral stream is more than 5 km (3 mi) from the property, and the 3 nearest permanent surface water is more than 32 km (20 mi) from the site. The site, which 4 overlies the Lea County Underground Water Basin, would utilize water from the Ogallala Aquifer 5 6 to support construction and operation. Groundwater demand on the Ogallala Aquifer during construction would be relatively low, mainly for dust suppression. During operations. 7 groundwater use for potable water and process water needs is estimated to be less than 38,000 8 9 liters (10,000 gallons [gal]) per day peak, averaging an estimated 13,000 liters (3,000 gal) per day. The proposed facility would use approximately 0.5 percent of the estimated additional 10 annual 40-year planning period groundwater demand for Lea County and only 0.15 percent of 11 12 the unappropriated water rights that have been assigned to Lea County.

### 13 Ecological Resources

14 <u>SMALL.</u> Approximately 16 ha (40 ac) of land would be disturbed, which represents

- approximately 6 percent of the site's 259 ha (640 ac). There are no wetlands or unique
- 16 habitats, and no threatened or endangered species on the proposed site. Fencing around the
- 17 proposed IIFP facility would restrict wildlife access to the facility. Mitigation measures proposed
- by the New Mexico Department of Game and Fish (Appendix B Consultation/Correspondence)
- 19 would be considered to lessen impacts.

### 20 Socioeconomics

SMALL. Construction of the IIFP facility would employ approximately 140 people. Eighty 21 percent of this staff is expected to be current residents in the socioeconomic region of influence 22 (ROI): Lea and Eddy Counties, New Mexico. It is expected that the other 20 percent 23 (28 workers) would migrate into the socioeconomic ROI. Including family members, the total 24 increase in residents to the ROI is expected to be 72 people, which would result in a 25 0.06 percent increase in the ROI population. During operation, the proposed IIFP facility would 26 employ approximately 140 people, and 20 percent (28 individuals with their families) are 27 28 expected to in-migrate, increasing the population in the socioeconomic ROI by 90 people, or less than 0.1 percent of the 2009 population. The impacts on the local unemployment rate, 29 30 housing vacancies, schools, and public services and utilities would be minimal during operations 31 and construction.

### 32 Environmental Justice

SMALL. The environmental justice analysis focused on census blocks and block groups in an 33 area within 80 kilometers (50 miles) of the proposed IIFP site. The largest minority population 34 35 within 80 kilometers (50 miles) of the proposed site is the Hispanic/Latino population. The nearest minority or low-income population as defined by NRC criteria is 22.5 km (14 mi) from 36 the proposed site. The impacts of IIFP construction and operation on resources would be 37 SMALL and, in most cases, localized. Therefore, because all impacts would be SMALL, and 38 the identified minority and low-income populations are not in close proximity to the proposed 39 site, impacts would not be disproportionately high and adverse for any populations in the region, 40 41 including minority or low-income populations.

#### Noise 1

SMALL. Noise would come predominantly from construction equipment and traffic. 2

Construction activities would be temporary and limited to daytime working hours. The nearest 3

residence is approximately 2.6 km (1.6 mi) northwest of the site and there are no recreational 4

areas within 8.0 km (5.0 mi) of the proposed site. Noise levels during operations would be 5

6 within the U.S. Department of Housing and Urban Development guidelines.

#### 7 Traffic and Transportation

8 SMALL. The potential maximum increase from construction workforce traffic would be 280 round trips per weekday, and the potential maximum increase to traffic due to construction 9 deliveries and waste removal would be 40 round trips per weekday. The majority of the 10 11 construction worker trips would use US 62/180 to access NM 483. These trips would increase 12 traffic on NM 483 by 33.5 percent daily, but the design capacities of NM 483 and US 62/180 13 would not be exceeded. Statistically, the risk of an accident with injuries (risk of less than 0.8 injury crashes per year) or fatality (risk of less than 0.03 fatal crashes per year) to the 14 15 construction workforce is unlikely.

16 The operational workforce could increase the traffic on NM 483 by 29 percent and on US 62/180

17 by 8 percent daily. With the predicted increased traffic volumes, the design capacities of

18 NM 483 and US 62/180 would not be exceeded. Statistically the risk of an accident with injuries

19 (risk of less than 0.7 injury crashes per year) or a fatality (risk of less than 0.02 fatal crashes per

20 year) for the operations traffic is unlikely.

21 Operation of the IIFP facility would require shipment of full DUF<sub>6</sub> cylinders from commercial

enrichment facilities, empty DUF<sub>6</sub> cylinders back to the commercial enrichment facilities, DUO to 22

waste disposal facilities, and other miscellaneous process and LLW to waste disposal facilities. 23

Approximately 730 radiological shipments would occur annually. The collective doses from 24

shipments and accidents involving shipments would be comparatively low, versus natural 25 26

sources of radiation (Appendix E - Transportation of Radioactive Materials).

#### 27 Public and Occupational Health and Safety

SMALL. During construction, a fatality would be unlikely (the probability of fatality is less than 28

29 one per year). During normal operations, based on statistical probabilities, there could be six

30 industrial injuries per year and no fatalities. Worker radiological doses were conservatively

estimated to be about 0.75 mSv/yr (75 millirem/yr) for those workers involved in the 31

deconversion processing operations within the proposed facility. The average individual dose 32

33 for workers at the cylinders yards was estimated to range from a low of 4.3 mSv/yr

(430 millirem/yr) to a high of 6.9 mSv/yr (690 millirem/yr). All public radiological exposures 34

35 would be significantly below the 10 CFR 20 regulatory limit of 1 mSv (100 millirem) per year.

The maximally exposed member of the public would receive approximately 0.21 mSv/yr 36 (21 millirem/yr) from the proposed facility operations. For comparison purposes, the average 37

annual dose to a member of the public due to background radiation is estimated to be about 38

3.1 mSv/yr (310 millirem/yr) (see details in the body of the draft EIS [Section 3.12]). 39

40 The most significant possible accident consequences would be those associated with the

rupture of a cylinder containing liquefied  $DUF_6$ . However, the facility emergency plan addresses 41

42 this type of event, and all other high- and intermediate-consequence events. The facility design

and procedures would reduce the likelihood of this type of event by requiring a robust cylinder 43

1 design that maintains its integrity during credible drops, shocks, collisions, and thermal events.

2 In addition, facility design features, which prevent release of liquid DUF<sub>6</sub> or rupture of cylinders

during processing cycles, would be implemented. Procedures would be instituted which would

minimize the possibility of an accident scenario occurring, and would provide steps to take
 should an accident occur. The NRC staff concludes that through the combination of facilities

6 design, engineered controls, and administrative controls, including procedures, accidents at the

facility would pose a small risk to workers, the environment, and the public.

### 8 Waste Management

9 <u>SMALL.</u> Nonhazardous waste generated from the proposed construction activities would result

10 in a negligible increase (less than 0.0007 percent) in the waste that the Lea County landfill

11 receives annually from all sources. Less than 0.9 metric ton/yr (1 ton/yr) of hazardous wastes

12 would be expected from construction of the proposed IIFP facility. This would represent less

13 than 0.00009 percent of the overall hazardous waste generated in the State.

14 During operations, industrial waste generated from the proposed facility would result in an

15 increase of approximately 0.06 percent in the waste that the Lea County landfill receives

16 annually from all sources. Hazardous waste generated during operations would also be small,

17 resulting in an increase of less than 0.02 percent in the hazardous waste generated in the State

of New Mexico. Up to 3,170 tons per year of LLW could be sent for disposal annually. There is

19 enough existing national disposal capacity to accept the LLW that would be generated at the

20 proposed facility.

## 21 Summary of the Costs and Benefits of the Proposed Action

22 The costs of construction activities is estimated to be between \$100 million and \$140 million (in

23 2009 dollars), excluding escalation, contingencies, and interest. Construction-related activities,

24 purchases, and workforce expenditures would incur several types of taxes, including individual

income taxes, gross receipts taxes, and property taxes. Approximately \$554,400 of fee in lieu

of property tax would be paid to the Hobbs Municipal School District and the New Mexico Junior

27 College during the construction period.

During operations, about \$56 million to \$71 million (in 2009 dollars) in wages (wages account

for \$7.9 million to \$9.1 million), benefits, goods and services would be spent annually.

30 Construction and operation of the facility would have additional indirect economic impacts by

31 creating additional employment and economic activity within the region of influence. Over the

32 lifetime of operations, the low estimate of corporate income taxes and gross receipts taxes paid

is \$144,200,000 to the State of New Mexico. Over the lifetime of operations, the low estimate of

34 gross receipts taxes is \$6,500,000 (in 2009 dollars) to Lea County.

## 35 **Comparison of Alternatives**

36 Under the no-action alternative, NRC would not grant a license to IIFP to construct the proposed

facility near Hobbs, New Mexico, to receive and process source material, and to ship products

and LLW. The four planned or existing commercial enrichment facilities would not be able to

39 send their  $DUF_6$  to the IIFP facility for deconversion. DOE has constructed two deconversion

40 facilities to convert  $DUF_6$  to  $U_3O_8$  and hydrofluoric acid: one in Paducah, Kentucky and one in 44 Dilater (Dertemouth) Obio Therefore, abiament to these DOF (acidities is evidently of the second second

Piketon (Portsmouth), Ohio. Therefore, shipment to these DOE facilities is a viable option under
 the no-action alternative, but the timeframe for deconversion would be much greater than what

42 the proposed IIFP facility would provide, and goals to create commercial fluorine products would

- 1 not be realized. Under the no-action alternative, the proposed site would be impacted by
- 2 preconstruction, but would not be impacted by operation of the proposed facility. The no-action
- 3 alternative would have cumulative impacts due to preconstruction on current land use;
- 4 visual/scenic and cultural resources; air; water; ecological resources; geology, minerals and
- 5 soils; socioeconomics; environmental justice; traffic and transportation; public and occupational
- 6 health; and waste management. These impacts would be SMALL for all resources except for
- 7 air quality, for which they would be SMALL to MODERATE.
- 8 In comparison to the no-action alternative, the proposed action would have SMALL impacts on
- 9 land use; air; water; ecological resources; geology, minerals and soils; noise; traffic and
- 10 transportation; public and occupational health; socioeconomics (these impacts would be SMALL
- and positive); environmental justice; and waste management.

## ACRONYMS AND ABBREVIATIONS

1

<sup>0</sup> C	degrees Celsius
°F	degrees Fahrenheit
AADT	annual average daily traffic
ac	acre(s)
ACEC	area of critical environmental concern
ACHP	Advisory Council on Historic Preservation
AEGL	acute exposure guideline levels
AHF	anhydrous hydrogen fluoride
ALARA	as low as reasonably achievable
APE	area of potential effect
API	American Petroleum Institute
AQCR	Air Quality Control Region
$B_2O_3$	boron oxide
BEA	Bureau of Economic Analysis
BF <sub>3</sub>	boron trifluoride
bgs	below ground surface
BLM	Bureau of Land Management
BMP	best management practice
Bq/L	becquerel per liter
CaCO <sub>3</sub>	calcium carbonate
CaF <sub>2</sub>	calcium fluoride
Ca(OH <sub>2</sub> )	calcium hydroxide
CCS	Center for Climatic Strategies
CEDE	committed effective dose equivalent
CEQ	Council on Environmental Quality
CERCLA	Comprehensive Environmental Response Compensation and Liability Act
CFR	Code of Federal Regulations
CH <sub>4</sub>	methane
Ci	curie
cm	centimeter
СМА	critical management areas
	<ul> <li>F</li> <li>AADT</li> <li>ACEC</li> <li>ACEC</li> <li>ACHP</li> <li>AEGL</li> <li>AHF</li> <li>ALARA</li> <li>APE</li> <li>API</li> <li>AQCR</li> <li>B203</li> <li>BEA</li> <li>BF3</li> <li>bgs</li> <li>BLM</li> <li>BMP</li> <li>Bq/L</li> <li>CaCO3</li> <li>CaF2</li> <li>Ca(OH2)</li> <li>CCS</li> <li>CEDE</li> <li>CEQ</li> <li>CERCLA</li> <li>CFR</li> <li>CH4</li> <li>Ci</li> <li>Cm</li> </ul>

xxv

1		ACRONYMS AND ABBREVIATIONS
2		(continued)
3	СО	carbon monoxide
4	CO <sub>2</sub>	carbon dioxide
5	CWA	Clean Water Act
6	dB	decibel (sound pressure level)
7	dB(A)	decibel, A-weighted (humanly audible frequency)
8	DNFSB	Defense Nuclear Facilities Safety Board
9	DOE	U.S. Department of Energy
10	DOT	U.S. Department of Transportation
11	DU	depleted uranium
12	DUF <sub>4</sub>	depleted uranium tetrafluoride
13	DUF <sub>6</sub>	depleted uranium hexafluoride
14	DUO <sub>2</sub>	depleted uranium dioxide
15	DUO	depleted uranium oxides (general term; not a compound that exists)
16	$DUO_2F_2$	depleted uranyl dioxyfluoride
17	DWB	Drinking Water Bureau
18	EDE	effective dose equivalent
19	EPP	environmental protection process
20	EIS	environmental impact statement
21	EPA	U.S. Environmental Protection Agency
22	Eq	equivalents
23	ER	environmental report
24	ERPG	Emergency Response Planning Guideline

25 ESA Endangered Species Act
26 FD&C Federal Food, Drug and Cosmetic Act

27 FEMA Federal Emergency Management Agency

28 FEP/DUP Fluorine Extraction Process/Depleted Uranium Deconversion Plant

29 ft foot or feet

30 FR Federal Register

31 g gravity

32 gal gallon(s)

33 GHG greenhouse gases

34 gpd gallons per day

# 1ACRONYMS AND ABBREVIATIONS2(continued)

3	gpm	gallons per minute
4	GPS	global positioning system
5	GWP	global warming potential
6	H <sub>2</sub>	hydrogen
7	ha	hectare(s)
8	HAP	hazardous air pollutant
9	HF	hydrofluoric acid or hydrogen fluoride
10	HFC	hydrofluorcarbon
11	HPD	[New Mexico] Historic Preservation Division
12	HS&E	health, safety and environmental
13	HUD	U.S. Department of Housing and Urban Development
14	IIFP	International Isotopes Fluorine Products, Inc
15	in	inch
16	IPCC	Intergovernmental Panel on Climate Change
17	IRB	industrial revenue bond
18	ISA	integrated safety analysis
19	kBq	kilobecquerel
20	KF	potassium fluoride
21	kg	kilogram
22	КОН	potassium hydroxide
23	km	kilometer(s)
24	km/hr	kilometers per hour
25	km <sup>2</sup>	square kilometer
26	kV	kilovolt
27	L	liter
28	lb	pound
29	LCF	latent cancer fatality
30	LLD	lower limit of detection
31	LES	Louisiana Energy Services
32	LLRW	low-level radioactive waste
33	LLW	low-level (radioactive) waste
34	L/min	liters per minute

## ACRONYMS AND ABBREVIATIONS (continued)

1

2

3	m	meter(s)
4	MCL	maximum contaminant levels
5	MDC	minimum detection concentrations
6	MEI	maximally exposed individual
7	mg	milligram
8	MGD	million gallons per day
9	mg/kg	micrograms per kilogram
10	mg/L	milligrams per liter
11	mg/m <sup>3</sup>	milligrams per cubic meter
12	mi	mile(s)
13	mi <sup>2</sup>	square mile
14	MM	modified Mercalli
15	mpg	miles per gallon
16	mph	miles per hour
17	mrem	millirem
18	mSv	millisievert
19	MW	megawatt
20	N <sub>2</sub> O	nitrous oxides
21	NAAQS	National Ambient Air Quality Standards
22	NAGPRA	Native American Graves Protection and Repatriation Act
23	NCRP	National Council on Radiation Protection
24	NEPA	National Environmental Policy Act
25	NESHAP	National Emissions Standards for Hazardous Air Pollutants
26	NHPA	National Historic Preservation Act
27	NH <sub>3</sub>	ammonia
28	NM	New Mexico
29	NMAAQS	New Mexico Ambient Air Quality Standards
30	NMAC	New Mexico Administrative Code
31	NMDOT	New Mexico Department of Transportation
32	NMED	New Mexico Environment Department
33	NMEDAQB	New Mexico Environmental Department Air Quality Bureau
34	NMEDHWB	New Mexico Environmental Department Hazardous Waste Bureau

# ACRONYMS AND ABBREVIATIONS (continued)

1

2

3	NMEDRCB	New Mexico Environmental Department Radiation Control Board
4	NMEDWQB	New Mexico Environmental Department Water Quality Bureau
5	NMGF	New Mexico Department of Game and Fish
6	NMOSE	New Mexico Office of the State Engineer
7 8	NMRL/CID	New Mexico Regulations and Licensing/Construction Industries Division
9	NMRPR	New Mexico Radiation Protection Regulations
10	NMRPTC	New Mexico Rare Plant Technical Council
11	NMSA	New Mexico Statutes Annotated
12	NM SHPO	New Mexico State Historic Preservation Office
13	NMSLO	New Mexico State Land Office
14	NMSS	Nuclear Materials Safety and Safeguards
15	NMVOC	non-methane volatile organic compound
16	NO <sub>2</sub>	nitrogen dioxide
17	NO <sub>x</sub>	oxides of nitrogen
18	NRC	U.S. Nuclear Regulatory Commission
19	NRHP	National Register of Historic Places
20	O&M	operating and maintenance
21	OSHA	Occupational Safety and Health Administration
22	pCi/L	picocurie per liter (1 X 10 <sup>-12</sup> curie/liter)
23	PFC	perfluorocarbon
24	PGA	peak [horizontal] ground acceleration
25	PILT	payment in lieu of taxes
26	PM <sub>2.5</sub>	particulate matter with a diameter less than 2.5 microns
27	PM <sub>10</sub>	particulate matter with a diameter less than 10 microns
28	PPE	personal protective equipment
29	ppm	parts per million
30	PSD	prevention of significant deterioration
31	psig	pounds per square inch
32	PSTB	Petroleum Storage Tank Bureau
33	QA	quality assurance
34	RAI	Requests for Additional Information

1 2		ACRONYMS AND ABBREVIATIONS (continued)
3	RCRA	Resource Conservation and Recovery Act
4	REMP	Radiological Environmental Monitoring Program
5	ROD	record of decision
6	ROI	region of influence
7	RMP	resource management plan
8	RMPA	resource management plan amendment
9	SARA	Superfund Amendment and Reauthorization Act
10	SF <sub>6</sub>	sulfur hexafluoride
11	SiF <sub>4</sub>	silicon tetrafluoride
12	SiO <sub>2</sub>	silicon dioxide
13	SPCC	Spill Prevention Control and Countermeasures
14	SO <sub>2</sub>	sulfur dioxide
15	SRP	site redress plan
16	S.U.	standard units
17	SVOC	semivolatile organic compound
18	SWPP	Stormwater Pollution Prevention Plan
19	SWU	separative work unit
20	TDS	total dissolved solids
21	TEDE	total effective dose equivalent
22	Тд	teragram [1 x 10 <sup>12</sup> gram]
23	TLD	thermo luminescent dosimeters
24	TSD	treatment, storage, disposal
25	TSP	total suspended particulate
26	U-234	a uranium isotope
27	U-235	a uranium isotope
28	U-236	a uranium isotope
29 30	$U_3O_8$	variously known as uranium oxide, triuranium octoxide, or "yellowcake"
31	UF <sub>4</sub>	uranium tetrafluoride
32	UF <sub>6</sub>	uranium hexafluoride
33	µCi/g	microcuries per gram

micrograms per liter 34 µg/L

# 1ACRONYMS AND ABBREVIATIONS2(continued)

3	µg/m³	microgram per cubic meter
4	UNFCCC	United Nations Framework Convention on Climate Change
5	UO <sub>2</sub>	uranium oxide or uranium dioxide
6	$UO_2F_2$	uranyl oxyfluoride
7	USACE	U. S. Army Corps of Engineers
8	USCB	U.S. Census Bureau
9	USEC	U.S. Enrichment Corporation
10	USFWS	U.S. Fish and Wildlife Service
11	USGS	U.S. Geological Survey
12	UWB	underground water basin
13	VA	volt-ampere
14	VOC	volatile organic compound
15	WCS	Waste Control Specialists
16	WIPP	Waste Isolation Pilot Plant
17		

## 1.0 INTRODUCTION

### 2 1.1 Background

1

3 Nuclear reactor fuel requires uranium with a higher proportion of the uranium-235 (U-235) 4 isotope than is found in naturally occurring uranium (approximately 0.7 percent by weight). To 5 increase the portion of U-235 isotopes in the fuel, an enrichment process is used. Uranium in 6 the form of uranium hexafluoride (UF<sub>6</sub>) is the feed for the enrichment process, and depleted 7 uranium hexafluoride ( $DUF_6$ ) is a byproduct of the process. During enrichment, the U-235 is 8 extracted from a portion of the natural uranium in order to concentrate the U-235 into nuclear 9 fuel. This lowers the concentration of U-235 in the remainder of the material so that its 10 proportion is lower than the 0.7 percent by weight found in natural uranium (DOE, 2004). The 11  $UF_6$  with an increased concentration of U-235 is known as "enriched uranium". The UF<sub>6</sub> with a 12 reduced concentration of U-235 is referred to as DUF<sub>6</sub>, which is primarily stored at the 13 enrichment facilities. DUF<sub>6</sub> is considered source material. Source material licensees are regulated under Title 10. Part 40, of the Code of Federal Regulations (10 CFR 40), in 14 15 accordance with the Atomic Energy Act of 1954, as amended.

16 Forecasts of operating nuclear-generating capacity suggest a continuing demand for uranium 17 enrichment services both in the United States and abroad. Four new commercial enrichment 18 plants in the U.S. are either in planning, construction, or start-up-phases, and the amounts of DUF<sub>6</sub> are projected to increase. Although there are potential beneficial uses for depleted 19 uranium (DU), the current need for DU is low compared to the existing inventory, and the 20 21 potential for significant commercial demand is considered to be low. The Defense Nuclear 22 Facilities Safety Board (DNFSB) has reported that long-term storage of DU in the UF<sub>6</sub> form 23 represents a potential chemical hazard if not properly managed, and conversion to more-stable 24 DU oxides is preferable to continued long-term storage (NRC, 2005). Because significantly 25 increased use of DU is not expected, this material will likely require disposal. DU can be 26 disposed of as low level (radioactive) waste (LLW).

In 1998, Congress directed the U.S. Department of Energy (DOE) to construct DU deconversion
 facilities next to the existing gaseous diffusion uranium enrichment plants in Piketon

29 (Portsmouth), Ohio and Paducah, Kentucky. The Portsmouth, Ohio facility began operating in

30 October, 2010. The Kentucky plant is expected to be operational in 2011. When both are fully

31 operational, these plants will deconvert more than 700,000 metric tons (771,000 tons) of DUF<sub>6</sub>

32 currently stored by DOE. This inventory is projected to require 25 years to deconvert, once the

33 facilities become operational. DOE plans to dispose of the 551,000 metric tons (607,200 tons)

of deconverted DU as LLW (DOE, 2004).

35 International Isotopes Fluorine Products, Inc. (IIFP) proposes to construct, operate, and

36 decommission a facility for deconversion of  $DUF_6$  (IIFP, 2009a). The deconversion process is

37 used to convert DU to more chemically stable uranium oxide compounds, such as triuranium

- 38 octoxide (U<sub>3</sub>O<sub>8</sub>) or uranium dioxide (UO<sub>2</sub>), that are similar to the chemical form of natural
- 39 uranium (DOE, 2004) and are generally suitable for disposal as LLW.
- 40 High-purity silicon tetrafluoride (SiF<sub>4</sub>) and boron trifluoride (BF<sub>3</sub>) would be manufactured in the
- 41 IIFP facility from the fluorine derived from the deconversion of DUF<sub>6</sub>. The fluoride gas products
- 42 are valuable for applications in the electronic, solar panel, and semi-conductor markets.
- 43 Anhydrous hydrogen fluoride (AHF), which is not produced by the DOE facilities described

- above, is another by-product of the deconversion process, which is used for various industrial
- 2 applications (IIFP, 2009a).
- 3 The U.S. Nuclear Regulatory Commission (NRC) staff has prepared this Draft Environmental
- 4 Impact Statement (EIS) in response to an application submitted by IIFP for a license that would
- 5 allow the construction, operation, and decommissioning of a commercial facility for
- 6 deconversion of DUF<sub>6</sub> in Lea County, New Mexico.
- 7 The NRC's Office of Federal and State Materials and Environmental Management Programs
- 8 has prepared this draft EIS as required by 10 CFR 51, "Environmental Protection Regulations
- for Domestic Licensing and Related Regulatory Functions." The NRC's regulations under
   10 CFR 51 implement the requirements of the National Environmental Policy Act of 1969, as
- 10 10 CFR 51 implement the requirements of the *National Environmental Policy Act of 1969*, as 11 amended (NEPA) (Public Law 91-190). NEPA requires Federal agencies to prepare an EIS for
- 12 every major federal action significantly affecting the quality of the human environment.
- 13 Source material licenses, such as the one requested for the IIFP facility, are regulated under
- 14 10 CFR 40. This licensing action is considered a major federal action because it may
- 15 significantly affect the quality of the human environment consistent with 10 CFR 51, and must
- 16 therefore meet the requirements of the NEPA for an EIS. The NRC staff has prepared this draft
- 17 EIS to evaluate the potential environmental impacts
- 18 of the proposed IIFP facility and reasonable
- 19 alternatives to the proposed action.

### 20 1.2 Proposed Action

- 21 The proposed action is for the NRC to grant IIFP a 22 license (under 10 CFR 40, "Domestic Licensing of 23 Source Material") to construct, operate, and 24 decommission a facility to deconvert commercially generated DUF<sub>6</sub> to depleted uranium dioxide 25 (DUO<sub>2</sub>) and other deconversion products. IIFP 26 27 would own the facility and be responsible for its 28 operation and performance. If the NRC issues a 29 license to IIFP under the provisions of the Atomic 30 Energy Act of 1954, as amended, the license would 31 authorize IIFP to possess and use special nuclear
- 32 material, source material, and byproduct material at
- 33 the proposed IIFP facility for a period of 40 years in
- 34 accordance with the NRC's regulations in
- 35 10 CFR 40. The scope of activities to be conducted
- 36 under the license would include the construction,
- 37 operation, and decommissioning of the proposed
- 38 IIFP facility.
- 39 If issued a license by NRC, IIFP has proposed that
- 40 the IIFP facility, comprising 16 hectares (ha)
- 41 (40 acres [ac]) would be located within a 259-ha
- 42 (640-ac) section in Lea County, near Hobbs, New
- 43 Mexico. This parcel of land which was previously
- 44 publicly-owned and comprises open range land
- 45 used for grazing as well as overhead transmission

#### Potential Beneficial Uses of DU

- Further enrichment DU can be used as feedstock for uranium enrichment. The low cost of uranium ore and postponed deployment of advanced enrichment technology have indefinitely delayed this application.
- Nuclear reactor fuel DU can be mixed with plutonium oxide from decommissioned nuclear weapons to make mixed oxide fuel (typically about 6 percent plutonium oxide and 94 percent depleted uranium oxide) for commercial power reactors.
- Down-blending highly-enriched uranium

   Nuclear disarmament treaties allow the down-blending of some weaponsgrade highly enriched uranium with DU to make commercial reactor fuel.
- Munitions DU metal can be used for tank armor and armor-piercing projectiles.
- Biological shielding DU metal has a high density, which makes it suitable for shielding from x-rays or gamma rays for radiation protection.
- Counterweights Because of its high density, DU has been used to make small but heavy counterweights.

Source: NRC, 2005

1 lines and underground petroleum pipelines, has been conveyed from the State of New Mexico

2 to Lea County and, ultimately, to IIFP for construction and operation of the proposed facility.

3 The IIFP initial (Phase 1) plant would include two main chemical processes that, when

- 4 integrated, will comprise the Fluorine Extraction Process and Depleted Uranium Deconversion
- 5 Plant (FEP/DUP). The potential future Phase 2 facility expansion would provide additional 6 deconversion capability.

7 Construction of the IIFP facility is expected to begin in 2012 and operations would begin in late

8 2013. The construction for the Phase 2 expansion, which is not part of the current license

9 application but is anticipated, is expected to begin in 2015 and full operations would begin in

10 late 2016. At the end of its useful life, the IIFP FEP/DUP plant would be decommissioned 11 consistent with the plan developed and submitted to NRC in the IIFP License Application.

12 IIFP expects to capture beneficial byproducts as result of the deconversion process, including

- 13 SiF<sub>4</sub>, BF<sub>3</sub>, and AHF. IIFP's license application states that IIFP also intends to convert  $DUF_6$  to
- 14 chemically stable compounds discussed in Section 1.1 above, for disposal. Additional details,
- 15 including volumes of nuclear material, are discussed in Section 1.3.

#### 16 **1.3 Purpose and Need for the Proposed Action**

17 The proposed action under consideration by the 18 NRC is a license application to construct, operate, 19 and decommission a facility to deconvert DUF<sub>6</sub> into 20 depleted uranium oxides for disposal. Additionally 21 the process will recover fluoride products for 22 commercial sale. With the existing inventory of 23 stockpiled depleted uranium and four new 24 commercial enrichment plants in the United States 25 expected to be operating within the next few years, 26 there is a need to deconvert the quantity of  $DUF_6$ 27 that exists and would be produced at these 28 enrichment facilities. Without a deconversion facility, 29 DUF<sub>6</sub> would continue to be stored, primarily at 30 commercial uranium enrichment facilities in the 31 United States, typically in 12.7-metric ton (14-ton) 32 cylinders. Although DUF<sub>6</sub> could be transferred to 33 DOE for deconversion for a fee, DOE's existing 34 inventory of DUF<sub>6</sub> is not projected to be deconverted 35 for 25 years. The proposed IIFP facility should be 36 capable of deconverting up to 3.4 million kilograms 37 (kg) (7.5 million pounds, or 3,750 tons) per year of  $DUF_{6}$ , (NRC, 2010a) which would be approximately 38 39 one-tenth of the DUF<sub>6</sub> that is projected to be 40 produced annually in the United States by commercial enrichment facilities. The annual 41 42 capacity of 3.4 million kg (3,750 tons) per year 43 equates to about 9,340 kg/day (10.3 tons/day) on 44 average.

#### The NRC Environmental and Safety Reviews

The focus of an EIS is a presentation of the potential environmental impacts of the proposed action and reasonable alternatives. In addition to meeting its responsibilities under NEPA, the NRC prepares a Safety Evaluation Report (SER) to analyze the safety of the proposed action and assess its compliance with applicable NRC regulations.

The safety and environmental reviews are conducted in parallel. Although there is some overlap between the content of an SER and that of an EIS, the intent of the documents is different. To aid in the decision process, the EIS provides a summary of the more detailed analyses included in the SER. For example, the EIS does not address how accidents are prevented: rather, it addresses the environmental impacts that could result should an accident occur. Much of the information describing the affected environment in the EIS also is applicable to the SER (e.g., demographics, geology, and meteorology).

Source: NRC, 2005

- 1 IIFP is proposing to perform the following activities:
- Construct, operate, maintain, and decommission the proposed facility.
- Receive full and return empty DUF<sub>6</sub> cylinders from various commercial enrichment facilities.
- Transport marketable deconversion byproducts to end users.
- Transport depleted UO<sub>2</sub> for LLW disposal or other potential disposition.
- 7 IIFP is planning, but has not formally submitted an application for, an expansion of the facility.
  8 Expansion and operation of the expanded facility (Phase 2) would be a reasonably foreseeable
  9 action and is evaluated as a cumulative impact in this draft EIS.

10 Activities that do not constitute construction under 10 CFR 40 and 51 are those that do not have

- 10 Activities that do not constitute construction under 10 CFR 40 and 51 are those that do not have 11 a reasonable nexus to radiological health and safety or the common defense and security, and
- 12 could include clearing of the facility area, grading, installation of drainage and erosion control
- 13 and other environmental mitigation measures, and construction of access roads. These
- 14 "preconstruction" activities are evaluated in this draft EIS as cumulative impacts because they
- 15 are expected to occur independently of the proposed licensing action by NRC.

#### 16 **1.4 Scope of this Environmental Analysis**

17 On December 30, 2009, IIFP submitted an application to the NRC (IIFP, 2009b), seeking a

- 18 license to construct, operate, and decommission a facility for deconversion of DUF<sub>6</sub>. As part of 19 that license application, IIFP submitted an Environmental Report (ER) (IIFP, 2009a) for the
- 20 proposed facility.
- 21 On February 24, 2010, the NRC accepted the IIFP
- 22 application for formal review (NRC, 2010b). A safety
- 23 review team and an environmental review team are
- 24 conducting both safety and environmental reviews of
- 25 the license application. To fulfill its responsibilities
- 26 under NEPA, the NRC staff has prepared this draft
- 27 EIS to analyze the potential environmental impacts of
- the proposed IIFP facility, and of reasonable
- 29 alternatives to the proposed action. The scope of this
- 30 draft EIS includes consideration of both radiological
- and nonradiological (including chemical) impacts
- 32 associated with the proposed action and the
- 33 reasonable alternatives. The draft EIS also addresses
- 34 the potential environmental impacts of transportation.
- 35 It addresses cumulative impacts to physical,
- 36 biological, and socioeconomic resources. In addition,
- 37 it identifies monitoring and mitigation activities. This

#### Scoping

Scoping is an early and open part of the NEPA process designed to help determine the range of actions, alternatives, and potential impacts to be considered in the EIS, and to identify significant issues related to the proposed action. In addition to the public scoping process, the NRC solicits input from State, local, and other Federal agencies, and potentially affected Native American Tribes in order to focus on issues of genuine concern.

- 38 draft EIS is the result of the NRC staff's review of the IIFP facility license application, the ER,
- 39 information obtained from the NRC staff's independent research, and IIFP's responses to
- 40 Requests for Additional Information (RAIs). This review has been closely coordinated with the
- 41 NRC staff's development of the Safety Evaluation Report (SER).

#### 1 **1.4.1** Scoping Process and Public Participation Activities

The NRC regulations in 10 CFR 51 contain requirements for defining the scope of an EIS and identifying issues that should be addressed in depth. The scoping process was used to solicit public and agency input to identify those issues to be discussed in the EIS in detail, and to identify those issues that are either beyond the scope of this draft EIS or are not directly relevant to the assessment of potential impacts from the proposed action.

As part of the NRC staff's environmental review and in compliance with 10 CFR 51.26 and 10 CFR 51.27, the scoping process was initiated on July 15, 2010, with the publication in the Federal Register (FR) of a Notice of Intent (NOI) to prepare an EIS (NRC, 2010a). The NOI summarized the NRC's plans to prepare an EIS and presented background information on the proposed IIFP facility. The NOI also invited comments on the appropriate scope of issues to be considered and announced NRC's plan to hold a public scoping meeting. The public scoping comment period ended on August 30, 2010.

14 On July 29, 2010, the NRC staff held a public scoping meeting in Hobbs, New Mexico, to 15 receive oral and written comments from interested parties. The public scoping meeting began 16 with the NRC staff providing a description of the NRC's roles, responsibilities, and mission. A 17 brief overview of the licensing process was followed by a description of the environmental 18 review process and a discussion of how the public can effectively participate. Most of the 19 meeting was reserved for attendees to ask questions and make comments on the scope of the 20 environmental review. Prior to the public scoping meeting, the NRC staff hosted an informal 21 "open house" for those who wished to attend. The open house provided members of the public 22 with an opportunity to speak informally with individual NRC staffers.

Scoping meeting attendees submitted oral and written comments. Additional comments were
 received during the scoping period via electronic and postal mail. As a result of the scoping
 process, the following public comments were received:

- Expressions of general support for the IIFP facility.
- Opposition to locating the IIFP facility, or any facility that deals with nuclear byproducts, over an aquifer and in an area with a history of earthquakes.
- Expressions of support for the project, specifically for the jobs that would be created by construction and operation of the facility and the positive economic impact it would have on the region.
- Support for the project as a way to use depleted uranium that will be generated at the nearby URENCO USA uranium enrichment plant, which would otherwise have to be stored or disposed of as DUF<sub>6</sub> waste.
- Concern that a disposal path for waste from the IIFP facility to the Andrews County,
   Texas, nuclear waste disposal facility is an unsafe disposal path.
- A statement that the EIS should include the aquifer map that has been prepared by
   Mesa Water Company.
- A statement that the EIS should address the seismic hazards that have been indicated for Lea County by the U.S. Geological Survey.

- 1 Appendix A (Scoping Summary) of this draft EIS includes the scoping summary report that
- 2 summarizes the comments received during the scoping process as required in
- 3 10 CFR 51.29(b).

4 The NRC staff has requested information regarding the scope of its environmental review from

- 5 the New Mexico State Historic Preservation Officer (NM SHPO) and Native American Tribes
- 6 identified by the NM SHPO. The NRC staff has also asked for comment from the U.S. Fish and
- 7 Wildlife Service (USFWS) and the New Mexico Department of Game and Fish (NMGF)
- regarding threatened and endangered species. The NRC staff also sought information from the
   New Mexico Energy, Minerals, and Natural Resources Department. The NRC staff has not
- 10 identified any cooperating agencies for the preparation of this draft EIS.
- 11 Information received from these agencies and potentially affected Native American Tribes was
- 12 important in assessing impacts to cultural and ecological resources and determining if there
- 13 were environmental justice concerns. Correspondence with the NM SHPO and potentially
- 14 affected Native American Tribes (Apache Tribe of Oklahoma, Comanche Tribe of Oklahoma,
- 15 Kiowa Tribe of Oklahoma, Mescalero Apache Tribe, Ysleta del Sur Pueblo, and Shawnee Tribe)
- 16 is included in Appendix B (Consultation/Correspondence) of this draft EIS. Correspondence
- 17 with the USFWS and the NMGF is also included in Appendix B of this draft EIS.

#### 18 1.4.2 Issues Studied in Detail

In the (July 15, 2010) NOI, the NRC staff tentatively identified issues to be studied in detail as
 they relate to implementation of the proposed action. These issues were:

- Land Use: plans, policies, and controls.
- Historic and Cultural Resources: archaeological sites (historic and prehistoric archaeological artifacts/features and information), architectural historic resources (structures and districts), and historic properties of traditional religious significance to the Native American Tribes.
- Visual Resources: the visual setting on and near the proposed site.
- Transportation: transportation modes, routes, quantities, and risk estimates.
- Geology and Soils: physical geography, topography, geology, and soil characteristics.
- Water Resources: surface water and groundwater hydrology, water use and quality, and the potential for degradation.
- Ecology: wetlands; aquatic, and terrestrial economically or recreationally important
   species; and threatened and endangered species.
- Air Quality: meteorological conditions, ambient air quality, pollutant sources, and the
   potential for degradation.
- Socioeconomics: demography, economic base, labor pool, housing, transportation, utilities, public services and facilities, and education.
- Environmental Justice: potential disproportionately high and adverse impacts to minority or low-income populations.
- Noise: noise receptors and potential noise impacts in the vicinity of the proposed facility.

- Public and Occupational Health: potential public and occupational consequences from
   construction, routine operation, transportation, and credible accident scenarios (including
   natural events).
- Waste Management: types of wastes expected to be generated, handled, and stored.
- Cumulative Effects: impacts from past, present and reasonably foreseeable future
   actions at and near the site.

7 After completion of the scoping process, the NRC staff determined that these issues are still 8 appropriate for detailed study in the EIS, for the following reasons: (1) the fact that the 9 resources identified for study are present and have the potential to be impacted by the action; and (2) the fact that participants in the scoping process raised many of the same issues. 10 11 including perceived beneficial impacts, that were identified in the NOI. Therefore, the initial 12 issues identified in the July 5, 2010, NOI for consideration were carried forward for further 13 analysis. In addition, the NRC staff identified no new issues that require detailed study in the 14 EIS.

#### 15 **1.4.3** Issues Beyond the Scope of the EIS

16 The purpose of an EIS is to assess the potential environmental impacts of a proposed federal 17 action in order to assist in an agency's decision-making process. In this case, the NRC's 18 decision is whether to grant the license. Some issues and concerns raised during the scoping 19 process are not relevant to the EIS because they are not directly related to the environmental 20 impact analysis or to the NRC's decision. The lack of an in-depth discussion in the EIS, 21 however, does not mean that an issue or concern lacks value. Issues beyond the scope of the 22 EIS either may not yet be at the point where they can be resolved, or are more appropriately 23 discussed and decided in other venues. Appendix A includes a discussion of issues identified 24 during scoping that are beyond the scope of the EIS. Some of the issues raised during the public scoping process for the proposed facility are outside 25

Some of the issues raised during the public scoping process for the proposed facility are outside the scope of the EIS, but are analyzed in the SER. For example, health and safety issues are considered in detail in the SER prepared by the NRC staff for the proposed action and are summarized in the EIS. The EIS and the SER may cover some of the same topics and may contain similar information, but the analysis in the EIS is focused on the assessment of potential environmental impacts. In contrast, the SER deals primarily with safety evaluations and procedural requirements or license conditions to ensure the health and safety of workers and the general public.

#### 33 **1.5** Applicable Statutory and Regulatory Requirements

34 This section summarizes compliance with legal/regulatory requirements, including permits,

35 licenses, and other authorizations, and approvals at the Federal, State, and local level, which

would be necessary for the proposed IIFP facility's construction, operation, and

37 decommissioning, should NRC grant the license.

#### 38 **1.5.1 State of New Mexico Laws and Regulations**

39 Certain Federal environmental requirements, including some discussed earlier, have been

40 delegated by the Federal agencies to State authorities for implementation, enforcement, or

41 oversight. In addition, the State of New Mexico has its own state laws, and Lea County has its

42 own local laws. Table 1-1 provides a list of applicable New Mexico laws, regulations, and

Law, Regulation, or Agreement	Citation	Requirements
New Mexico Wildlife Conservation Act	NMSA, Chapter 17, Game and Fish and Outdoor Recreation, Article 2, Hunting and Fishing Regulations, and Part 3, Wildlife Conservation Act	Requires a permit and coordination if a project may disturb habitat or otherwise affect threatened or endangered species. There are no known, or anticipated (other than transient), threatened or endangered species on the proposed site.
New Mexico Raptor Protection Act	NMSA, Chapter 17, Game and Fish and Outdoor Recreation, Article 2 Part 14, Hawks, Vultures, and Owls; taking, possessing, trapping, destroying, maiming, or selling prohibited except by permit; penalties	The act makes it unlawful to take, attempt to take, possess, trap, ensnare, injure, maim, or destroy individuals of any species of hawk, owl, or vulture.
New Mexico Cultural Properties Act	NMSA, Chapter 18, Libraries and Museums, Article 6, Cultural Properties	The act defines the NM SHPO role and responsibilities, and establishes requirements to prepare an archaeological and historic survey and consult with NM SHPO. A cultural resources inventory was completed for the project. The survey for cultural resources consisted of a file search, field inventory, and inventory report. A negative declaration was prepared by the applicant and the NM SHPO concurred. NRC staff has not yet completed its consultation with the NM SHPO.
New Mexico Occupational Safety and Health	NMSA, Chapter 50, Employment Law NMAC Title 11, Labor Workers Compensation, Chapter 5, Occupational Safety and Health	The act and implementing regulations establish State requirements for assuring safe and healthful working conditions for every employee. These State regulations are being followed to ensure any additional requirements beyond the Federal Occupational Safety and Health Administration (OSHA) regulations are adequately addressed.
New Mexico Air Quality Control Act	NMSA, Chapter 74, Environmental Improvement, Article 2, Air Pollution NMAC Title 20, Environmental Protection, Chapter 2, Air Quality	The act and implementing regulations establish air quality standards and permit requirements that must be met prior to construction or modification of an emissions source. These regulations also define requirements for an operating permit for major producers of air pollutants and impose emission standards for hazardous air pollutants.

1 Table 1-1. Applicable State of New Mexico Laws, Regulations, and Agreements

Law, Regulation, or Agreement	Citation	Requirements			
New Mexico Radiation Protection Act	NMSA, Chapter 74, Environmental Improvement, Article 3, Radiation Control	The act and implementing regulations establish State requirements for worker protection from radiation sources. Because the facilities would be privately owned, the State will			
	NMAC, Title 20, Environmental Protection, Chapter 3, Radiation Protection	require registration of security X-ray machines.			
<i>New Mexico Hazardous Waste Act (see note below)</i>	NMSA, Chapter 74, Environmental Improvement, Article 4, Hazardous Waste NMAC Title 20, Environmental	The act and implementing regulations establish State standards for the management of hazardous wastes. The New Mexico Environmental Development (NMED) regulations			
	Protection, Chapter 4, Hazardous Waste	imposed on a generator or on a treatment, storage, or disposal (TSD) facility, vary according to the type and quality of material or waste generated, treated, stored, or disposed. The method of treatment, storage, or disposal also impacts the extent and complexity of the requirements.			
		The IIFP plant may generate hazardous waste during construction and operation. These hazardous wastes will be temporarily stored and shipped off site for treatment and disposal in accordance with applicable NMAC and Resource Conservation and Recovery Act (RCRA) requirements.			
Note: Source, special nuclear, or by-product, material as defined by the <i>Atomic Energy Act of 1954</i> is specifically excluded from the definition of a solid waste and therefore is not a hazardous waste regulated under RCRA or NMSA, Chapter 74, Article 9, Solid Waste Act and implementing regulations at NMAC Title 20, Chapter 9, Solid Waste. The IIFP facilities would not store (other tha temporarily) or dispose of hazardous waste on site. IIFP may need a permit for operation of its Environmental Protection Process under the authority of RCRA or the New Mexico Hazardous Waste Act.					
New Mexico Radioactive and Hazardous Materials Act	NMSA, Chapter 74 Environmental Improvement,, Article 4, Article 4A, Radioactive and Hazardous Materials	The act establishes a system of assuring public health and safety with regard to safe treatment, disposal, and transportation of radioactive and hazardous materials and coordinates efficient and timely emergency response to accidents and natural disasters with a centralized and coordinated source of information.			

 Table 1-1.
 Applicable State of New Mexico Laws, Regulations, and Agreements (Continued)

(Continued)		
Law, Regulation, or Agreement	Citation	Requirements
New Mexico Hazardous Chemicals Information Act	NMSA, Chapter 74 Environmental Improvement,, Article 4E-1, Hazardous Chemicals Information Act	The act implements the hazardous chemicals information and toxic release reporting requirements of the <i>Emergency Planning and Community</i> <i>Right-to-Know Act of 1986 (Superfund</i> <i>Amendment and Reauthorization Act</i> [SARA] Title III) for facilities such as the proposed IIFP plant.
New Mexico Water Quality Act	NMSA, Chapter 74, Environmental Improvement, Article 6, Water Quality NMAC Title 20, Environmental Protection, Chapter 6, Ground and Surface Water Protection	The act and implementing regulations establish water quality standards and apply to permitting prior to construction, during operation, and decommissioning, if necessary. Generally, a permit is required for discharges that could affect surface or groundwater. Any impoundments for sewage treatment facilities, cooling water or other discharges that exceed the standards listed in 20.6.2.3103 NMAC or contain toxic constituents require a permit. No site-specific issues have been identified which would preclude permitting of needed water control and treatment facilities at the IIFP Site.
New Mexico Groundwater Protection Act	NMSA, Chapter 74,Environmental Improvement, Article 6B, Groundwater Protection NMAC Title 20, Environmental Protection, Chapter 5, Petroleum Storage Tanks	The act and implementing regulations establish State standards for protection of groundwater from leaking underground and above-ground storage tanks.
New Mexico Night Sky Protection Act	NMSA Chapter 74, Environmental Improvement, Article 12, Night Sky Protection	The act establishes requirements to preserve and enhance the State's dark sky while promoting safety, conserving energy and preserving the environment for astronomy. These requirements will be addressed during detailed design of the IIFP facility.
Exchanges of State Trust Lands	NMAC Title 19, Natural Resources and Wildlife, Chapter 2 State Trust Lands, Part 21, Land Exchanges	The act establishes State standards and procedures for exchanges of lands held in trust, including consideration of cultural resources, natural resources, and wildlife.

Table 1-1.Applicable State of New Mexico Laws, Regulations, and Agreements<br/>(Continued)

Law, Regulation, or Agreement	Citation	Requirements
New Mexico Endangered Plant Species Act	NMAC Title 19, Natural Resources and Wildlife, Chapter 21, Endangered Plants	The act establishes an endangered plant species list and rules for collection. There are no threatened or endangered plant species on the proposed IIFP site.
Registration of Tanks	NMAC, Title 20, Environmental Protection, Chapter 5, Petroleum Storage Tanks, Part 2, Registration of Tanks	The regulations establish the State standards for the regulation of petroleum storage tanks. If needed at the IIFP facility, storage tanks would be designed in accordance with State requirements and registration application made.
Drinking Water Regulations	NMSA, Chapter 74, Environmental Improvement, Article 1, General Provisions, Sections 1-8 and 1-13.1, and Article 6 Water Quality NMAC Title 20, Environmental Protection, Chapter 7, Wastewater and Water Supply Facilities, Part 10 Drinking Water	The acts require the establishment of drinking water standards for New Mexico. These standards are found at 20.7.10 NMAC. The proposed facility would use an on-site groundwater supply for all domestic water needs. Under the New Mexico drinking water regulations, the facility would be classified as a non-transient, non- community water supply system because it would regularly serve more than 25 people.
Transportation and Highway	NMAC Title 18, Transportation and Highways, Chapter 31, Classification and Design Standards, Part 6, State Highway Access Management Requirements	The regulations establish State highway access management requirements that will protect the functional integrity of and investment in, the State highway system.
Threatened and Endangered Species of New Mexico	NMAC, Title 19, Natural Resources and Wildlife, Chapter 33, Endangered and Protected Species	The regulations establish the State of New Mexico's list of threatened and endangered wildlife species. There are no threatened or endangered species on the proposed plant site.

Table 1-1.Applicable State of New Mexico Laws, Regulations, and Agreements<br/>(Continued)

Source: IIFP, 2009a

1

2 agreements, whereas Table 1-2, includes anticipated requirements of those agency laws,

3 regulations, and policies where federal agencies have delegated authority to the state, and

4 those laws, regulations and policies administered under autonomous state legal authority. New

5 Mexico Statutes Annotated (NMSA) and implementing regulations in New Mexico Administrative

6 Code (NMAC) are listed numerically by citation (primarily by NMSA statutory Chapter, Article,

7 and Section; or secondarily by NMAC regulation Title, Chapter, and Part).

#### 8 **1.5.2** Lea County and Local Laws and Regulations

9 Lea County requires county permits for most major construction activity, but these permits are 10 issued in accordance with subdivision ordinances at the time when parcel subdivision is 1 approved; thus most other parcels where subdivision is not requested are not restricted by local

2 subdivision ordinances and do not require county permits for construction activity. In other

- 3 words, building permits for foundations, structures, electrical/mechanical systems, roadways, or
- 4 temporary construction-related structures are not required by local ordinance, except where 5 subdivision regulations apply. Because subdivision is not necessary for the IIFP facility. Article
- 8 of Lea County's subdivision regulations (or other local regulations) do not apply.

### 7 **1.5.3** Permit and Approval Status

8 IIFP would prepare and submit several construction and operating permit applications, and
9 regulatory approval and/or permits would be received prior to preconstruction, construction, or
10 facility operation. It is IIFP's responsibility to adhere to necessary permit application schedules
11 and permit requirements prior to preconstruction, construction, or operation, as applicable.
12 Tables 1-2 and 1-3 list the required Federal and State construction and operation permits and
13 their status.

# 14**1.5.3.1**Permits, Licenses, Authorizations, Approvals, and Consultations Required for15Preconstruction and Construction

16 Table 1-2 identifies the anticipated legal/regulatory requirements for site preparation and

17 construction of the proposed IIFP facility. These include any permits, licenses, authorizations,

approvals, or other regulatory entitlements required for constructing the proposed facility.

19 Table 1-2 also identifies the status of these possible requirements.

# 20 **1.5.3.2** Permits, Authorizations, Approvals and Consultations Required for Operations

Table 1-3 identifies the anticipated legal/regulatory requirements for operation of the proposed
 IIFP facility. Table 1-3 also identifies the status of these possible requirements.

## 23 **1.6 Cooperating Agencies**

No Federal, State, or local agencies or Native American Tribes have requested to be considered as cooperating agencies in the preparation of this draft EIS.

# 261.7National Historic Preservation Act of 1966 and the Endangered Species Act of271973 Consultations

- 28 The consultation requirements of the National Historic Preservation Act (NHPA) and
- 29 Endangered Species Act (ESA) apply to the NRC with regard to the proposed IIFP facility
- 30 licensing action. Consultation correspondence is provided in Appendix B
- 31 (Consultation/Correspondence).

## 32 **1.7.1** National Historic Preservation Act of 1966 Section 106 Consultation

33 NRC staff initiated the NHPA Section 106 consultation process by letter dated July 2, 2010.

34 NRC staff contacted the NM SHPO regarding information about historic sites and cultural

35 resources that could potentially be affected by the proposed IIFP facility. In the letter, the NRC

36 staff identified the Area of Potential Effect (APE) for the proposed project and requested

37 information from the NM SHPO related to the proposed action's potential to affect cultural

- resources. Also in the letter, the NRC staff stated its intent to use the NEPA process to comply
- 39 with Section 106 of the NHPA as allowed in 36 CFR 800.8. The NM SHPO replied on July 15,

IIFP Facility					
Agency	Legal/Regulatory Authority	Activity Covered	Status	Permits, Licenses, Authorizations, Approvals, and Consultations Identification	Permit Dates
Federal – NRC	10 CFR 40	Domestic licensing of source material	IIFP's application accepted February 24, 2010; pending NRC review ongoing	License Application (LA- IFP-001, IFP-002, & ER-IFP-001)	pending
Federal – EPA Region 6 and State – NMED	CWA 33 USC 1251	Construction Stormwater General Permit and NOI	2nd Qtr. 2011; Stormwater Pollution Prevention Plan and NOI (IIFP)	pending	pending
Federal – USACE	CWA 33 USC 1251	Fill of wetlands	Applicability of depressions onsite determined by consultation (IIFP)	Jurrisdictional Determination complete (no wetlands present; no permit necessary)	No permit needed; no jurisdictional wetlands or waters of the U.S. are present.
State – NMDOT District 2	NMAC Title 18, Chapter 31, Part 6, State Highway Access Management Requirements	Highway Access Management Permit for NM 483 and/or US 62/180 driveway entry and/or second (emergency) access point	2nd Qtr. 2011 (IIFP or Lea County). The District 2 permit, if issued, would stipulate any required highway safety enhancements.	pending	pending

Legal/Regulatory Requirements and Authorizations for Site Preparation and Construction of the Proposed Table 1-2.

- Title 20 Chapter 2 Part 72 Clean Air Act Title V & NESHAP & NESHAP - NMRL/CID NMAC Title 14	Status	Authorizations, Authorizations, Approvals, and Consultations Identification	Permit Dates
- Clean Air Act Title V & NESHAP - NMRL/CID NMAC Title 14	Projected for 3rd Qtr. Projected for 3rd Qtr. 2011(IIFP). A "Request for a No Permit Required Determination" for pre-licensing construction activities would be submitted.	pending	pending
- NMRL/CID NMAC Title 14	Projected for 3 <sup>rd</sup> Qtr. 2011(IIFP), if needed	pending	pending
	Projected for 3 <sup>rd</sup> Qtr. 2011(IIFP), if needed	pending	pending
State – PS IB Above Ground Fetroleum storage Storage Tank tanks (size, design Registration specifications, and fuel type)	Projected for 4 <sup>th</sup> Qtr. 2012 (IIFP)	pending	pending

Legal/Regulatory Requirements and Authorizations for Site Preparation and Construction of the Proposed Table 1-2.

~ ∩

ility	Permit Dates	pending	pending	pending	pending	pending	pending	pending
e Proposed IIFP Fac	Permits, Licenses, Authorizations, Approvals, and Consultations Identification	License Application (LA-IFP-001, LA-IFP-002, & ER-IFP-001)	License Application (LA-IFP-001, IFP-002, & ER-IFP-001)	License Application (LA-IFP-001, IFP-002, & ER-IFP-001)	pending Multi-sector Industrial General Permit (IIFP)	pending (if necessary)	Small Quantity Generator pending	pending
s for Operation of th	Status	Accepted February 24, 2010 (IIFP); pending review	IIFP's application accepted February 24, 2010; pending NRC review	IIFP's application accepted February 24, 2010; pending NRC review	Projected for 2nd Qtr. 2011 (IIFP)	If necessary, IIFP would submit 4th Qtr. 2011 (IIFP)	2nd Qtr. 2012 (IIFP)	Projected for 3rd Qtr. 2011 (IIFP); A Title V operating permit is not likely necessary based on emissions being below Federal and State regulatory standards.
nents and Authorizations for Operation of the Proposed IIFP Facility	Activity Covered	Domestic licensing of source material	Domestic licensing of physical protection and material control / accountability	Standards for Protection Against Radiation	Multi-sector Industrial Stormwater General Permit	EPA Operation	EPA Waste Activity, EPA ID Number, for storage and use of hazardous chemicals	Air Operation Permit (if needed; pending consultation with State)
Legal/Regulatory Requirem	Authority	10 CFR 40	10 CFR 73 and 74	10 CFR 20	CWA 33 USC 1251	RCRA Operations Permit	RCRA	Clean Air Act Title V
Table 1-3. Legal/	Agency	Federal – NRC	Federal – NRC	Federal – NRC	Federal – EPA Region 6 and NMED	Federal – EPA Region 6 (and possibly HWB)	Federal – EPA and HWB	State – NMED AQB

Authority     Activity Covered     Status       Authorizations,     Approvals, and       Consultations     Permit Dates	anding Projected for 3rd Qtr. pending pending with State) 2011 (IIFP) if needed. Anticipated emissions are below regulatory limits.	/aste Projected for 3rd Qtr. pending pending 2011 (IIFP)	Activity Notification Form pending pending 8700-12 projected for 3rd Qtr. 2011 (IIFP)	duced May be required for pending pending (X-Ray security contractor (not IIFP)	er System Projected for 2nd Qtr pending 2012 (IIFP)	Projected for 3rd Qtr. pending pending 2011 (IIFP) Maste	strial Submit if required by poording
Activity Covered Stat	(if needed; pending Projected fo consultation with State) 2011 (IIFP) needed. An emissions a regulatory lii	Hazardous Waste Projected fo Permit 2011 (IIFP)	EPA Waste Activity Notification EPA ID Number 3rd Qtr. 201	Machine-Produced May be requestion (not IIFP) (not IIFP)	Drinking Water System Projected fo Permit 2012 (IIFP)	Groundwater Projected fo Discharge Plan and 2011 (IIFP) Permit; Liquid Waste Permit	NPDES Industrial Submit if rec
Authority	NESHAP (if	Hazardous Ha Chemicals Pe	Title 20, Chapter 4, EF Hazardous Waste EF	NMSA, Chapter 74, M. Article 3, Radiation Ra Control and Title 20, In Chapter 3	Safe Drinking Water Dr Act (40 CFR 141, Pe 142, 143; 07/01/2009) and 20-7.10 NMAC (10/15/2008)	Title 20 Chapter 6, Gi Groundwater Pe	NPDES
Agency	State – NMED AQB	State – HWB	State – HWB	State – RCB	State – DWB	State – WQB	State – WOB

Table 1-3. Autho	Authorizations Legal/Regul	latory Requirements for Operation of the Proposed IIFP Facility (Continued)	r Operation of the Pro	posed IIFP Facility (	(Continued)
Agency	Authority	Activity Covered	Status	Permits, Licenses, Authorizations, Approvals, and Consultations Identification	Permit Dates
State – RCB	OSHA Regulations, 29 CFR 1910; Federal FD&C Act; New Mexico Radiation Control Act	Required for x-ray security inspection machines	Identify permit-holder by 1st Qtr. 2011 (IIFP); submit list of source equipment 2nd Qtr. 2012 (IIFP)	Machine-produced radiation registration (X-Ray inspection)	pending (possibly a separate contractor)
State – Utah	Low-Level Radioactive Waste Policy Act (Northwest Interstate Compact, Utah Code Title 19 Chapter 3)	LLW disposal at Nuclear Solutions (if chosen)	To be determined		
State – Washington	Low-Level Radioactive Waste Policy Act (Northwest Interstate Compact, Compact for the State of Washington)	LLW disposal at Hanford (Richland) (if chosen)	To be determined		
State – Texas	Low-Level Radioactive Waste Policy Act and Texas Radiation Control Act (Texas LLW Interstate Compact with Vermont)	LLW disposal at Waste Control Specialists (if chosen)	Would require approval from Rocky Mountain Compact		
Source: IIFP, 2009a CWA – Clean Water Act; F Control Bureau; WQB – W Administration.	-D&C – Federal Food, Drug. 'ater Quality Bureau; NPDES	Source: IIFP, 2009a CWA – Clean Water Act; FD&C – Federal Food, Drug, and Cosmetic Act; DWB – Drinking Water Bureau; HWB – Hazardous Waste Bureau; RCB – Radiation Control Bureau; WQB – Water Quality Bureau; NPDES – National Pollutant Discharge Elimination System; OSHA – Occupational Safety and Health Administration.	rinking Water Bureau; HWB ge Elimination System; OSH	– Hazardous Waste Bure 1A – Occupational Safety (	au; RCB – Radiation and Health

<del>、</del>

0 0 <del>4</del> 0 0

- 1 2010, that the SHPO had no record of any cultural resources surveys having been conducted
- 2 and outlined the process for completing a survey, undertaking tribal consultation, and
- 3 completing the Section 106 consultation process. IIFP conducted an archeological
- 4 reconnaissance survey of the proposed site (as explained in later chapters of this document)
- 5 according to New Mexico's Cultural Properties and Historic Preservation. Standards for Survey
- and Inventory (NMHPD, 2005). By letter dated October 14, 2010, the New Mexico 6
- 7 Commissioner of Public Lands, following his review of IIFP's cultural resources survey
- 8 document, recommended "a finding of no effect/no cultural properties/no historic
- 9 properties....There are no documented cultural properties within the APE when considering
- direct effects. Similarly, there are no registered cultural properties within the assumed, five-mile 10
- APE when considering indirect effects." The NM SHPO concurred with the New Mexico 11
- 12 Commissioner of Public Lands determination on October 25, 2010.
- 13 Consultation under NHPA with Native American Tribes (listed below) was undertaken using a 14 list maintained by the NM SHPO. The list is based partially on U.S. Indian Claims Commission 15 data and also on an NM SHPO Historic Preservation Division (HPD) ethnographic study, the National Park Service's Native American Consultation Database, and Tribes that have notified 16 17 NM SHPO directly that they wish to be consulted. Based on tribal information provided for Lea County, in July 2010, the NRC staff contacted the Tribes listed below and requested information 18 on historically or culturally significant resources within the APE of the proposed facility. The 19 20 NRC staff also contacted the NM SHPO tribal liaison (Appendix B). Correspondence between NRC staff and the responding tribes is provided in Appendix B. 21
- 22 • Apache Tribe of Oklahoma
- 23 • Comanche Tribe of Oklahoma
- 24 Kiowa Tribe of Oklahoma •
- 25 Mescalero Apache Tribe •
- 26 • Ysleta del Sur Pueblo
- 27 • Shawnee Tribe
- 28 NRC staff will consider comments received from tribes concerning this draft EIS. Otherwise, the coordination that has been conducted in accordance with the NHPA is complete. 29

#### 30 1.7.2 Endangered Species Act of 1973 Section 7 Consultation

31 The NRC staff consulted with the USFWS to comply with the requirements of Section 7 of the 32 Endangered Species Act (ESA). On July 2, 2010, the NRC staff sent a letter to the USFWS (New Mexico Ecological Field Office) describing the proposed action and requesting a list of 33 threatened and endangered species and critical habitats that could potentially be affected by the 34 proposed action. The USFWS, in a letter dated August 10, 2010, provided general information 35 about species of concern and critical habitat in New Mexico and Lea County, but made no site-36 specific comments. In response to a verbal inquiry from the NRC staff, the NMGF responded in 37 38 a letter dated June 21, 2011, with further information about wildlife habitat on the proposed IIFP 39 site, recommendations for avoiding impacts to wildlife, and other best management practices 40 (Appendix B). No federally threatened or endangered species or critical habitat have been identified on the proposed IIFP site to date; therefore formal Section 7 ESA consultation is not 41

42 required for the NRC action (licensing) to occur.

#### 1 **1.8 References**

2 (DOE, 2004) U.S. Department of Energy. 2004. Final Environmental Impact Statement for
 3 Construction and Operation of a Depleted Uranium Hexafluoride Conversion Facility at the

Paducah, Kentucky, Site, DOE/EIS-0359. June 2004. ADAMS Accession No. ML 050380331.

(IIFP, 2009a) International Isotopes Fluorine Products, Inc. 2009. Fluorine Extraction Process
 and Depleted Uranium De-conversion Plant (FEP/DUP) Environmental Report, Revision A, ER IFP-001. December 27, 2009. ADAMS Accession No. ML100120758.

- 8 (IIFP, 2009b) International Isotopes Fluorine Products. Inc. 2009. Fluorine Extraction Process
  9 and Depleted Uranium De-conversion Plant (FEP/DUP) License Application, Revision A, ER10 IFP-001. December 23, 2009. ADAMS Accession No. ML100630503.
- 11 (NMHPD, 2005) New Mexico Historic Preservation Division, Department of Cultural Affairs.

12 2005. New Mexico Register, Volume XVI, Number 15, Title 4, Cultural Properties and Historic

- 13 Preservation; Chapter 10, Cultural Properties and Historic Preservation; Part 15, Standards for
- 14 Survey and Inventory. Santa Fe, NM. August 15, 2005. ADAMS Accession No. ML112710497.
- 15 (NRC, 2005) U.S. Nuclear Regulatory Commission. 2005. Environmental Impact Statement for
- 16 the Proposed National Enrichment Facility in Lea County, New Mexico, NUREG-1790, Vol. 1.
- 17 Washington, D.C. June 2005. ADAMS Accession No. ML051730238.
- 18 (NRC, 2010a) U.S. Nuclear Regulatory Commission. 2010. Notice of Intent to Prepare an
- Environmental Impact Statement for the Proposed International Isotopes Uranium Processing
   Facility. July 8, 2010. ADAMS Accession No. ML101330539.
- 21 (NRC, 2010b) U.S. Nuclear Regulatory Commission. 2010. Letter from Matt Bartlett (NRC) to

22 John J. Miller (IIFP), "License Application for International Isotopes Fluorine Products, Inc.

- 23 Facility Acceptance Review (TAC No's L32739 and L32740), February 23, 2010. ADAMS
- 24 Accession No. ML100480302.

25

# 2.0 ALTERNATIVES

2 This chapter describes and compares the proposed action and its alternatives. As discussed in 3 Section 2.1, the proposed action is for IIFP to construct, operate, and decommission a  $DUF_{6}$ deconversion facility near Hobbs in Lea County, New Mexico. In this draft EIS; the NRC staff 4 5 evaluates a reasonable range of alternatives to the proposed action, including alternative sites 6 for the IIFP facility, alternative deconversion technologies, other DUF<sub>6</sub> management options, and the no-action alternative. Under the no-action alternative, IIFP would not construct, 7 operate, or decommission the proposed facility. Therefore, the no-action alternative provides a 8 basis against which the potential environmental impacts of the proposed action are evaluated 9 10 and compared.

Section 2.1 presents detailed technical descriptions of the proposed action and related actions, including descriptions of the proposed site, preconstruction and construction activities, chemical process operations within the proposed plant, and decommissioning. Disposition of DUO<sub>2</sub> is

also discussed in Section 2.1. Section 2.2 describes alternatives to the proposed action,

15 including the no-action alternative. The chapter concludes with a comparison of predicted

16 potential environmental impacts of the proposed action and no-action alternative (Section 2.3)

and a preliminary recommendation from the NRC staff regarding the proposed action

18 (Section 2.4).

1

#### 19**2.1Proposed Action**

20 The proposed action evaluated in this draft EIS is for NRC to grant IIFP a license to construct,

operate, and decommission a facility (the proposed IIFP facility) in Lea County, New Mexico, for

the deconversion of commercially generated  $DUF_6$  inventories into  $DUO_2$  and other

23 deconversion products. The NRC would grant IIFP a license under 10 CFR 40 (Domestic

Licensing of Source Material) to possess and use special nuclear material, source material, and

25 byproduct material at the proposed IIFP facility.

- 26 If the NRC issues a license to IIFP, the license would authorize IIFP to:
- construct, operate, and decommission the proposed DUF<sub>6</sub> conversion facility.
- receive DUF<sub>6</sub> cylinders from various commercial uranium enrichment facilities.
- transport marketable deconversion byproducts to end users.
- transport DUO<sub>2</sub> for disposal as LLW or other potential disposition.

IIFP anticipates that the proposed project would be implemented in two phases, but the current license application is for the first phase only (Phase 1), and only the potential impacts of the first phase are evaluated in this draft EIS. Phase 2 would be an expansion of the facility that would use a direct conversion technology described in Section 2.2.2.2.1. Because Phase 2 is a "reasonably foreseeable future action" (as defined in 40 CFR 1508.7), impacts associated with Phase 2 are considered cumulative impacts under NEPA. Cumulative impacts are discussed in Section 4.2.2 of this draft EIS.

Phase 1 and 2 milestones are shown below. Phase 2 milestones are presented for informationonly.

IIFP submitted license application to NRC	December 30, 2009
IIFP begins construction (Phase 1)	2Q 2012
IIFP begins Phase 1 operations	4Q 2013
IIFP submits license application for plant expansion (Phase 2)	2Q 2013
IIFP begins construction of plant expansion (Phase 2)	2Q 2015
IIFP begins Phase 2 operations	late 2016

1 The proposed action is described in detail in Sections 2.1.1 through 2.1.8. Unless otherwise

2 indicated, the information presented in Section 2.1 is from the IIFP's environmental report (IIFP,

3 2009) and responses to NRC staff requests for additional information (IIFP, 2011a).

#### 4 2.1.1 Site Location and Description

5 The proposed IIFP site is 22.5 km (14 mi) west of Hobbs, in Section 27 of Township 18S, Range 6 36E, in Lea County, New Mexico. Figure 2-1 depicts the general site location in southeast New 7 Mexico. Approximately 16 ha (40 ac) of the 259-ha (640-ac) Section would be dedicated to the 8 deconversion facility. The remaining 243 ha (600 ac) would remain undeveloped. Figure 2-2 9 locates the 16-ha (40-ac) facility within the Section. The Section now consists of mostly 10 undeveloped land that has been used in the past for cattle grazing and gas and oil production.

#### 11 **2.1.2 IIFP Deconversion Process**

At the proposed IIFP facility, the FEP/DUP would employ three basic processes, as described in 12 detail in the sections that follow. In summary, the DUF<sub>6</sub> would first be deconverted from DUF<sub>6</sub> 13 to depleted uranium tetrafluoride (DUF<sub>4</sub>), with marketable AHF produced as a byproduct. Then, 14  $DUF_4$  would be processed to produce two marketable deconversion byproducts: high-purity 15 SiF<sub>4</sub>, and BF<sub>3</sub>, as needed. Plant throughputs are provided in Figure 2-3. The amount of silicon 16 17 and boron byproducts produced would likely outpace the demand for these byproducts if all the potentially available DUF<sub>6</sub> were converted using this process. Therefore, Phase 2 of the project 18 would support a process that allows the direct conversion of DUF<sub>6</sub> to uranium oxide, without 19 producing the silicon and boron compounds. 20

#### 21 2.1.2.1 Deconversion of DUF<sub>6</sub> to DUF<sub>4</sub>

As described in Chapter 1,  $DUF_6$  results from the enrichment of natural uranium during the manufacture of nuclear reactor fuel. It is stored and transported as a solid in cylinders specifically designed for these purposes.  $DUF_6$  is a solid at temperatures below 52°C (125°F). After receipt at the proposed IIFP facility, as the first step in the deconversion process, the cylinders would be placed in an autoclave enclosed in containment to vaporize the contents. The  $DUF_6$  vapor would be captured in a reaction vessel where it would react with hydrogen to produce  $DUF_4$  powder and AHF. The chemical equation for this process is as follows:

29  $DUF_6$  (gaseous) + H<sub>2</sub> (gas)  $\rightarrow$  DUF<sub>4</sub> (solid) + 2HF (anhydrous)

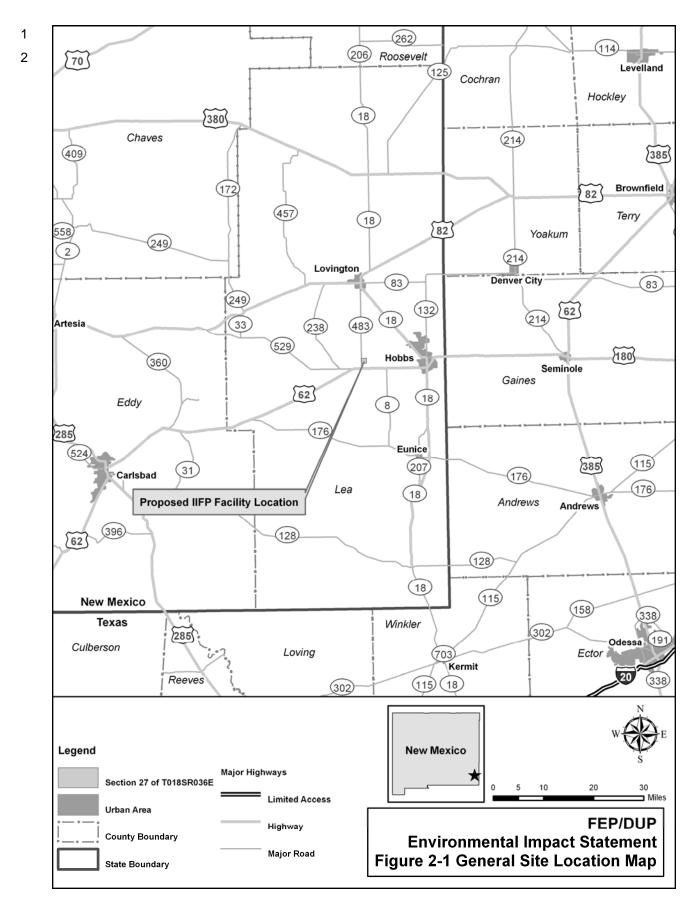
30 The DUF<sub>4</sub> powder would be continuously withdrawn from the bottom of the vessel and fed to the

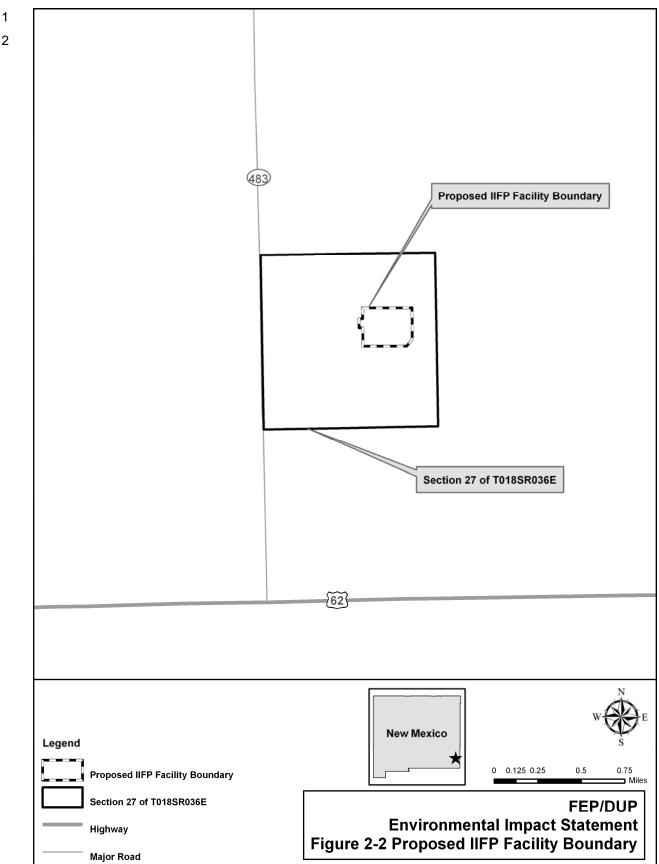
31 FEP for further deconversion in either the silicon separation process or the boron separation

process (Sections 2.1.2.2 and 2.1.2.3, respectively). Also, hydrogen fluoride (HF) can be

anhydrous (meaning pure hydrogen fluoride without water) or not. In chemical equations,

34 hydrogen fluoride is depicted as HF, but the parenthetic expression (anhydrous) is added when





2

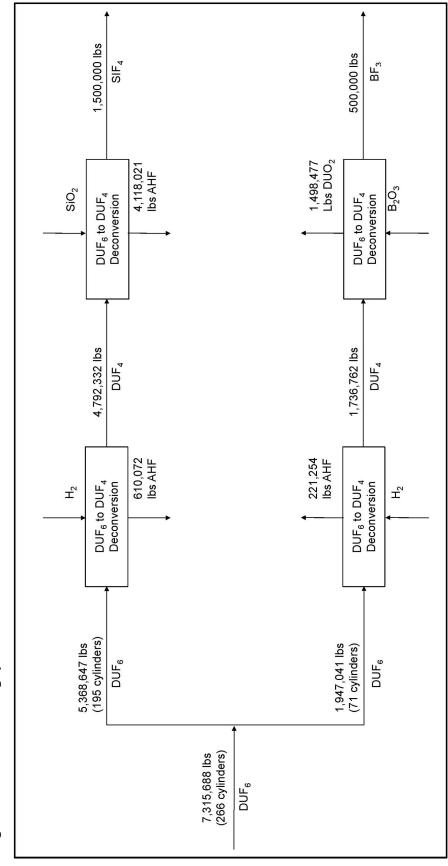


Figure 2-3. Plant Throughput for the DUF $_{\rm 6}$  Deconversion Process

appropriate. Hydrofluoric acid is another term for hydrogen fluoride combined with water. HF offgases would be filtered, and any residual  $DUF_6$  would be trapped on carbon filters. The AHF would then be condensed to liquid form, and any entrained hydrogen burned. Offgas treatment is described in Section 2.1.6.4.1. AHF would be collected in 3,630-kg (8,000-lb) storage vessels to limit inventory should a leak occur. AHF storage vessels would be located in a building designed to contain a leak. The AHF would be loaded from this building into tanker trucks and shipped to customers. Figure 2-4 shows the process flow chart for this process.

### 8 2.1.2.2 SiF<sub>4</sub> Production

To produce SiF<sub>4</sub>, the powdered DUF<sub>4</sub> would be mixed with powdered silicon dioxide (SiO<sub>2</sub>) in a

rotary calciner, and heated to react to form gaseous  $SiF_4$  and solid  $UO_2$  ( $U_3O_8$ ) triuranium octoxide, sometimes referred to simply as uranium oxide or "yellowcake." The chemical

12 equation for this process is as follows:

13 
$$SiO_2$$
 (solid) +  $DUF_4$  (solid)  $\rightarrow$   $SiF_4$  (gas) +  $DUO_2$  (solid)

The gaseous  $SiF_4$  would be collected from the calciner, filtered to remove any particulate contamination, and cooled to condense any hydrofluoric acid or other trace gases. The purified, gaseous  $SiF_4$  then would be collected in cold traps. The cold traps would be warmed to vaporize the  $SiF_4$ , and the gaseous  $SiF_4$  would be stored in a vessel for subsequent packaging and shipment to customers. Offgas treatment is described in Section 2.1.6.4.1. Figure 2-5 shows the process flow chart for this process.

#### 20 2.1.2.3 BF<sub>3</sub> Production

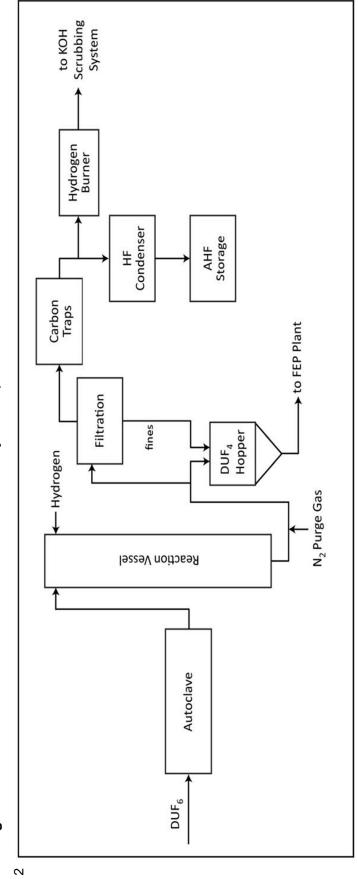
The BF<sub>3</sub> production process would be very similar to that for SiF<sub>4</sub>, except that there would be a pretreatment step in which a feed mixture of boron oxide ( $B_2O_3$ ) and DUF<sub>4</sub> would be heated prior to mixing in the rotary calciner (Figure 2-6). The preheating would remove moisture by reacting the water with the DUF<sub>4</sub>, releasing gaseous (anhydrous) HF. The gaseous (anhydrous) HF would be filtered and scrubbed in the offgas system. The remainder of the process would be very nearly the same as for SiF<sub>4</sub> production. The chemical equation for this process is as follows:

28

 $2B_2O_3$  (solid) +  $3DUF_4$  (solid)  $\rightarrow 4BF_3$  (gas) +  $3DUO_2$  (solid)

#### 29 **2.1.3 Description of the Proposed Facility**

The proposed facility would be typical of specialty industrial chemical facilities. The proposed 30 31 16-ha (40-ac) facility would be enclosed with a security fence with a surveillance road just inside 32 the fence. Pole-mounted security lighting would be installed around the entire perimeter. Entry into the proposed facility would be from the west via a paved road accessed from New Mexico 33 34 Highway (NM) 483 which bounds the proposed site on the west (Figure 2-2). Structures within the security fence would include process, administration, and laboratory buildings; a 35 maintenance shop; security facilities; utilities; cylinder storage pads; and warehouses. The 36 parking lot would be outside the security fence. The tallest building is expected to be 37 approximately 21 meters (m) (70 feet [ft]) high, and the tallest structure a 40 m (131 ft) 38 meteorological tower. 39





~

2-7

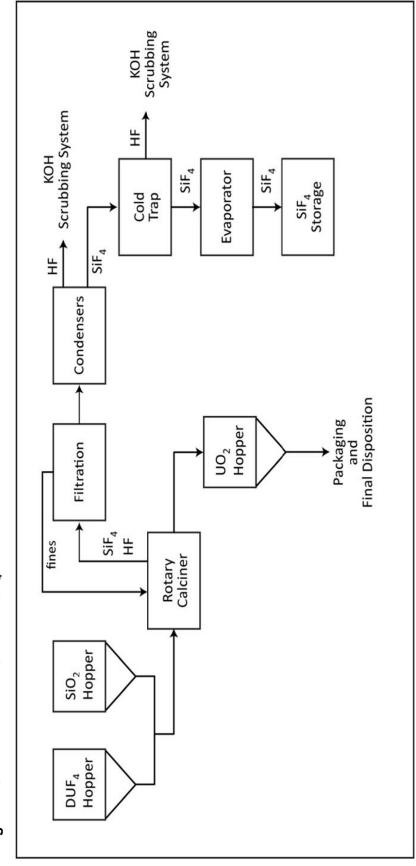
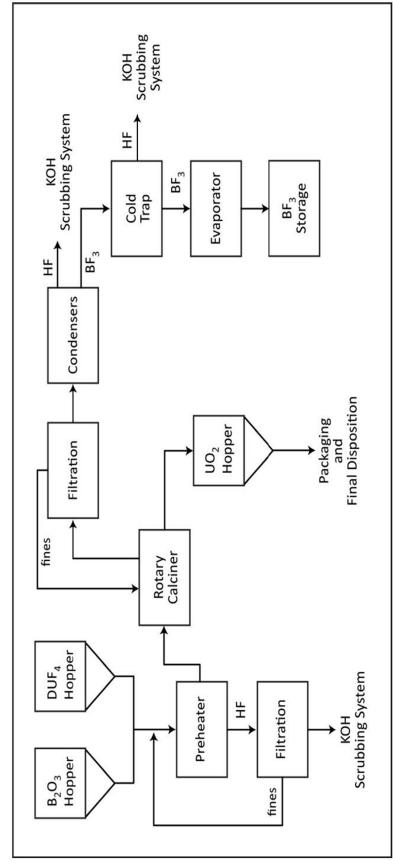


Figure 2-5. Process Flow Chart for SiF<sub>4</sub> Production





The proposed IIFP facility would have a Full  $DUF_6$  Cylinder Storage Pad with bollards to protect the cylinders from vehicles. The Pad is designed to be 53.3 m wide by 61 m long (175 ft wide by 200 ft long) and is sized to store up to 60 full cylinders. The Pad would be curbed for

4 stormwater collection and provided with underground drains to a stormwater retention basin

south of the Pad. There would also be a 32 m by 56.3 m (105 ft by 185 ft) Empty  $DUF_6$  Cylinder

6 Storage Pad, with capacity for 40 empty cylinders. It would be the staging area for the shipment

- 7 of empty cylinders.
- 8 The main process buildings, listed below, would be on the proposed 16-ha (40-ac) facility.
- 9 DUF<sub>6</sub> Autoclave Building
- 10 DUF<sub>4</sub> Process Building
- 11 DUF<sub>4</sub> Container Staging Building
- 12 Decontamination Building
- 13 FEP Process Building
- 14 FEP Oxide Staging Building
- 15 DUF<sub>4</sub> Container Storage Building
- 16 FEP Product Storage and Packaging Building
- 17 AHF Staging Containment Building
- 18 Fluoride Products Trailer Loading Building
- 19 SiO<sub>2</sub> Storage Silo
- 20 Potassium Hydroxide (KOH) Storage Tank
- FEP and  $DUF_4$  Scrubbers and Scrubber Containment Pads

Hydrogen used as a reactant in the deconversion processes would be generated onsite from natural gas using a vendor-supplied steam reforming system. The system would provide approximately 6 to 9 pounds per hour of hydrogen at 24.7 to 29.7 pounds per square inch absolute. The natural gas requirement is approximately 18.7 pounds per hour (420 standard cubic feet per hour). Other than a small surge tank, the site would not store hydrogen gas.

All the building area aprons and areas surrounding outside equipment would have concrete 27 28 curbing dikes designed to contain the largest possible spill of liquid chemicals, based on the volume of chemicals expected to be stored in each building/area. Pads for the storage of 29 hazardous or corrosive chemicals would be coated to prevent leaks penetrating through the 30 31 pads. The dikes would be equipped with pumps to transfer any spills to the Environmental 32 Protection Process (EPP) equipment (Section 2.1.6.4.2). Radiological hand and foot monitors would be installed at exits of buildings where uranium would be handled. Fluoride and 33 radiological detection systems, local alarms, and alarms in the control rooms would alert 34 35 workers to potentially hazardous conditions.

- 36 Auxiliary buildings would generally house:
- materials
- 38 maintenance shops

- 1 laboratories
- 2 steam boilers and supporting utilities
- 3 electrical utility equipment
- sanitary water treatment equipment
- equipment for process water treatment and recycling
- personnel offices, break rooms, changing rooms, and restrooms

#### 7 2.1.4 Preconstruction and Construction

Preconstruction activities include activities that would occur prior to issuance of the license and
are discussed in cumulative impacts (Section 4.2.2). Preconstruction activities include site
preparation activities and would not include the construction of process buildings or any safetyrelated structures. Preconstruction activities would include:

- 12 clearing land
- grading the site and installing erosion controls
- building the main entrance roadbed and drainage
- 15 setting up construction trailers
- preparing preliminary site roadways and gravel parking area
- (potentially) drilling water wells
- 18 constructing an electrical substation
- 19 stubbing in gas line to meter
- constructing the administrative building shell
- constructing the maintenance and storage building
- constructing the material warehouse building shell
- installing temporary fencing
- constructing facility roadbeds and gravel parking areas
- installing a geothermal heat pump loop
- installing a firewater tank
- installing a truck washing station

28 During preconstruction, the 16-ha (40-ac) IIFP facility site would be graded to provide an approximately level grade at elevation 1,157 meters (3,797 ft) above mean sea level. 29 Approximately 11-ha (26-ac) on the northeast would be cut approximately 0.3 meters (1 foot) in 30 31 depth, resulting in a cut of an estimated 32,400 cubic meters (42,400 cubic yards). This excavated material would be used as fill in the northwest and southwest areas of the proposed 32 33 facility location, including two isolated depressions on the west side of the site (approximately 7.3-ha [18-ac]). The amount of fill required would be approximately 32,600 cubic meters 34 (42,600 cubic yards), resulting in a deficit of 150 cubic meters (200 cubic yards) of fill needed 35 36 that would be obtained onsite.

Heavy equipment that would be required for preconstruction (and construction) would include
tractor/backhoes, graders, excavators, dozers, dump trucks, cranes, fuel trucks, water trucks,
forklifts, and flatbeds. Additional equipment could include air compressors, concrete pumps,
generators, and welding machines. During "construction," which refers to all construction
activities that occur after the license is issued, the remainder of the facility, including the process
buildings, would be constructed. The following activities would occur during construction:

- 7 connecting utilities
- completing the access road and parking lot
- completing the construction of multiple structures including 13 process buildings, an
   administration building, laboratories, a maintenance shop, security facilities, cylinder
   storage pads, and warehouses
- 12 construction of a meteorological tower
- installation of process equipment and other interior infrastructure
- construction of the wastewater management system
- 15 Construction of Phase 1 of the facility is expected to require 140 workers.
- 16 During construction, a 0.6-m (2-ft) depth of topsoil (approximately 2,400 cubic meters
- 17 [3,100 cubic yards]), would be removed in the areas of buildings and adjacent pads to provide
- 18 adequate bearing for concrete floors and pads. Additionally, an estimated 3,000 cubic meters
- 19 (4,000 cubic yards) would be removed at an approximate 0.6-m (2-ft) depth in the areas for the
- 20 (full and empty)  $DUF_4$  cylinder pads. The material used to fill back to the foundation level would
- 21 have soil compacting specifications suitable for the load bearing requirements that would be
- 22 determined during the detailed engineering of the project.
- Foundations and footings for buildings, tanks and equipment, and for evaporation basins and the storm and sanitary sewer systems, would require excavation of an equivalent 3,170 cubic
- 25 meters (4,150 cubic vards), encompassing excavation less backfill.
- 26 The roadbed for the access road from NM 483 to the 16-ha (40-ac) site would require
- approximately 6,700 cubic meters (8,800 cubic yards) of fill. This fill would use most of the
- 8,600 cubic meters (11,250 cubic yards) of material from the excavations described above. Any
- 29 excess (or unsuitable fill material) would be spread approximately 0.15-m (6 inches [in]) deep
- and compacted over an estimated 0.4 to 0.8-ha (1 to 2-ac) area of the 258-ha (640-ac) Section.
- The grading and temporary preparation of a construction access road would be included in the
- 32 preconstruction activities, but final construction would occur during Phase 1 activities.

# 33 2.1.5 Utilities and Other Services

The FEP/DUP plant would require the installation of electrical and natural gas service lines from existing utilities that cross the proposed site and are outside the facility boundary. It is expected that these utility connections would be installed during preconstruction. Steam and compressed air would be generated on site (Section 2.1.5.4). Nitrogen would be internally generated on site or procured from a vendor. Hydrogen would be generated on site. Water would be obtained from on-site groundwater wells.

#### 1 2.1.5.1 Electrical Power

Most of the electrical power required by the proposed facility would be to operate four reaction 2 vessels (calciners) in the FEP process building, and the refrigeration system and reaction vessel 3 4 in the DUP process building. A new electrical substation and distribution line are proposed for providing electrical service to the facility. Currently 115- and 230-kilovolt transmission lines run 5 6 along NM 483 and across Section 27. The local electric utility would install a 4.9 kilovoltampere substation and distribution lines to the facility. The substation would be within the 7 facility fence. For some lighter loads, solar electric panels, both ground- and roof-mounted, 8 9 would supplement the offsite power.

#### 10 2.1.5.2 Water

The proposed facility would require relatively low volumes of process water because it would recycle process water and re-circulate cooling water. IIFP estimates that the total water supply requirement is less than 38,000 liters (L) (10,000 gallons [gal]) per day. Sanitary water requirements for showers, lavatories, drinking, toilets, and the laboratory would be 11,000 L to 17,000 L (3,000 to 4,500 gal) per day of the total. Treated sanitary waste water would be used for landscape watering. Boiler blow-down would be sent to the EPP (Section 2.1.6.4.2) for treatment, if needed, and evaporation.

No municipal water line runs near the proposed site. Therefore, it is anticipated that there would be at least one but no more than two groundwater wells to supply water for the facility. Lea County will install and provide one groundwater well as part of the land transfer to IIFP; IIFP would install another, if necessary, to obtain the desired yield for operations (of both the Phase 1 and Phase 2 facilities operations). A package treatment plant would render the groundwater acceptable for potable water use.

#### 24 2.1.5.3 Natural Gas

25 The proposed facility would require natural gas for two gas-fired boilers that would support

26 process steam production, the autoclave feed system, and the hydrogen production plant.

27 Several natural gas pipelines cross Section 27. Gas would be conveyed to the facility from one 28 of these existing pipelines via a smaller-diameter distribution pipeline.

#### 29 2.1.5.4 Internal Utilities

#### 30 2.1.5.4.1 Steam

Steam would be the primary heat source for vaporizing  $DUF_6$  in the autoclave, heating some process and warehouse buildings, and warming pipes as necessary to prevent solidification of temperature-sensitive substances. Steam requirements for the facility are estimated to be 2,500 to 3,500 pounds per hour. Steam would be generated on-site at 150 pounds per square inch (psig) using package boilers of about 10,000 pounds per hour capacity.

36 2.1.5.4.2 Compressed Air

Compressed air would be needed for operation of some instrumentation, control valves, dust
 collector blow-back, hopper vibrators, and miscellaneous uses. Ambient air would be filtered,
 compressed, and dried to deliver approximately 100 psig.

#### 1 2.1.5.4.3 Nitrogen

2 Gaseous nitrogen would be required for purge gas and for cooling pre-condensers in the FEP process building. Liquid nitrogen would be used for the cold traps. The cold nitrogen vapor 3 exiting the product cold traps would be used for the pre-condenser cooling. Gaseous nitrogen 4 5 leaving the condensers would be collected and compressed to supply gaseous nitrogen to the 6 parts of the facility that require a dry inert gas. The main application would be for purge and seal systems, such as the rotary calciner inlet and discharge seals. IIFP plans to conduct a 7 cost-benefit analysis during detailed design to determine whether to make or buy the liquid 8 9 nitrogen or to use another cryogenic system, such as gaseous helium. It is assumed for this draft EIS that liquid nitrogen would be procured from a vendor. 10

#### 11 2.1.6 Facility Operations

#### 12 **2.1.6.1 Workforce**

During Phase 1 operations, the continuous, fulltime workforce is expected to be approximately140 workers.

#### 15 **2.1.6.2 Feedstocks**

- 16 The primary raw materials used in the facility would be  $DUF_6$ ,  $SiO_2$ , and  $B_2O_3$ . Annual
- throughputs of these materials are provided in Figure 2-3. Other materials needed would be
- 18 hydrogen, nitrogen, potassium hydroxide (KOH), and lime.

#### 19 **2.1.6.3 Products**

- 20 The finished products are fluoride products, namely AHF, SiF<sub>4</sub>, and BF<sub>3</sub>. The byproduct of the
- facility is a chemically stable DUO<sub>2</sub> suitable for permanent offsite disposal, if desired
- 22 (Section 2.1.8). The expected annual production of these materials is provided in Figure 2-3.
- 23 The design-basis inventories are provided in Table 2-1.

#### 24 2.1.6.4 Waste Streams

- 25 The wastes from the FEP/DUP plant include gaseous emissions, process wastewaters, sanitary
- wastes, and solid wastes. These waste streams and their treatment methods are described
   below. Gaseous emissions rates are provided in Table 2-2.

#### 28 2.1.6.4.1 Process Offgas Treatment and Stacks

- 29 The plant would have three stacks to vent treated process offgases and particulates to the
- 30 atmosphere: the KOH Scrubbing System Stack, the DUF<sub>4</sub> Dust Collector System Stack, and
- the FEP Dust Collector System Stack. Prior to venting, the particulate and gas process streams
- 32 would be filtered and/or scrubbed using multi-stage equipment. Additionally, one boiler vent
- 33 stack would release natural gas combustion products to the atmosphere.

#### 34 Offgas Treatment

- Final off-gas streams from the  $DUF_6$  to  $DUF_4$ , SiF<sub>4</sub>, and BF<sub>3</sub> processes (comprised mostly of
- nitrogen, air, and trace fluorides) would enter the Plant KOH Scrubbing System, a three-stage

Material	Maximum Limit Agreement with New Mexico	Projected Average Phase 1
Total depleted uranium	2,200,000 kg	See Note 2
(DUF <sub>6</sub> , DUO <sub>2</sub> and DUF <sub>4</sub> )	(4,851,000 lb)	
DUF <sub>6</sub>	See Note 1	15-20 full cylinders
		165,000-220,000 kg
		(363,000-484,000 lb)
DUF <sub>6</sub> in process	See Note 1	19,500-30,000 kg
		(43,000-66,000 lb)
DUF <sub>4</sub>	See Note 1	63,500-136,100 kg
		(140,000-300,000 lb)
Uranium oxides as DUO <sub>2</sub>	See Note 1	154,200-213,200 kg
		(340,000-470,000 lb)
HF (aqueous)	23,300 kg	4,500-6,800 kg
	(51,400 lb)	(10,000-15,000 lb)
AHF	45,000 kg	14,000-15,900 kg
	(99,200 lb)	(31,000-35,000 lb)
SiF <sub>4</sub> (packaged +	64,700 kg	21,800-31,800 kg
in-process)	(142,700 lb)	(48,000-70,000 lb)
BF <sub>3</sub> (packaged +	22,400 kg	7,800-15,000 kg
in-process)	(49,400 lb)	(17,000-33,000 lb)
КОН	8,100 kg	6,800-7,700 kg
	(17,900 lb)	(15,000-17,000 lb)
CaF <sub>2</sub> (calcium fluoride)	36,500 kg	20,400-22,700 kg
	(80,500 lb)	(45,000-50,000 lb)

#### 1 Table 2-1. Facility Design Basis Inventories

Source: IIFP, 2009

lb = pound; kg = kilogram

Note 1: The "Maximum Limit" applies to the total depleted uranium as either  $DUF_6$  (both in cylinders and in process),  $DUO_2$  or  $DUF_4$ .

Note 2: The "Projected Average" is provided as individual breakdowns for  $DUF_6$  in cylinders and in process,  $DUO_2$ , and  $DUF_4$ .

2

# Table 2-2. Projected Annual Gaseous Emissions to the Atmosphere from Phase 1 Facility Operations

Pollutant	Emissions	Units
CO	1,200	kg/yr
	(1.3)	(tons/yr)
NO <sub>2</sub>	290	kg/yr
	(0.32)	(tons/yr)
PM <sub>2.5</sub>	100	kg/yr
	(0.11)	(tons/yr)
PM <sub>10</sub>	100	kg/yr
	(0.11)	(tons/yr)
SO <sub>2</sub>	18	kg/yr
	(0.02)	(tons/yr)

5

#### 1 Table 2-2. Projected Annual Gaseous Emissions to the Atmosphere from Phase 1

2 Facility Operations (Continued)

Pollutant	Emissions	Units
SiF <sub>4</sub>	3.7	kg/yr
	(8.2)	(lbs/yr)
$BF_3$	64	kg/yr
	(141)	(lbs/yr)
HF	53	kg/yr
	(117)	(lbs/yr)
CaF <sub>2</sub>	3.5	kg/yr
	(7.8)	(lbs/yr)
CaCO <sub>3</sub>	61	kg/yr
	(134)	(lbs/yr)
$B_2O_3$	4.9	kg/yr
	(10.8)	(lbs/yr)
U-234	5.2 x 10⁵	becquerels (Bq)/yr
	(1.4 x 10 <sup>-5</sup> )	curies (Ci)/yr
U-235	4.8 x 10 <sup>4</sup>	Bq/yr
	(1.3 x 10 <sup>-6</sup> )	(Ci/yr)
U-238	4.4 x 10 <sup>7</sup>	Bq/yr
	(1.2 x 10 <sup>-3</sup> )	(Ci/yr)
Source: IIFP, 2011a		

3 4

CO = carbon monoxide; NO<sub>2</sub>= nitrogen dioxide; PM<sub>2.5</sub>=particulate matter less than 2.5 microns in diameter;

5  $PM_{10}$ =particulate matter less than 10 microns in diameter; CaF<sub>2</sub>=calcium fluoride; CaCO<sub>3</sub> = calcium carbonate;

6 U-234, U-235 and U-238= isotopes of uranium.

7

#### 8 scrubber system, to remove fluoride from the offgases prior to releasing them to the 9 atmosphere.

10 Two parallel systems would provide operating flexibility. The first stage of each scrubber system would consist of a primary wet venturi scrubber. The second stage would consist of a 11 12 countercurrent-flow, gas-liquid packed tower scrubber. The third-stage scrubber would route gas exiting the secondary packed tower scrubber though a bed of sized coke (a cellular, 13 14 carbonaceous material derived from the destructive distillation of coal or petroleum products). 15 The coke would be wetted by an aqueous KOH solution that serves as the scrubber liquor. The 16 aqueous KOH solution would be recycled within each of the scrubbers until the concentration of KOH needs replenishment (i.e., until the KOH no longer effectively captures the fluoride 17 18 residuals, referred to as being "spent"). The KOH solution concentration in the scrubber

19 equipment would be maintained to ensure it effectively reacts with (scrubs) the fluoride

20 components in the gas stream.

When the KOH scrubbing liquor concentration needs replenishment, some of the spent scrubbing solution, containing potassium fluoride (KF), water, and some excess KOH, would be

pumped from the scrubber recycle tanks to the EPP (described in Section 2.1.6.4.2). The Plant

24 KOH Scrubbing System process flow is depicted in Figure 2-7 and consists of a KOH storage

tank, KOH pump tank, regenerated KOH tank, two or three (installed spare) venturi scrubbers,

two packed towers, and two coke boxes.

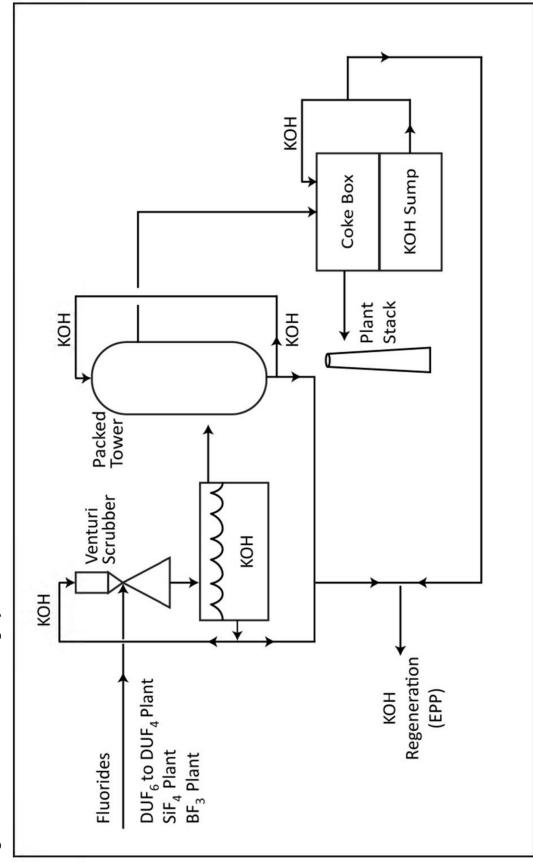


Figure 2-7. Plant KOH Scrubbing System Process Flow

- 1 The three-stage KOH scrubbing system would be designed to remove fluoride-bearing
- 2 components in the gas streams at approximate efficiencies of greater than 80 percent,
- 3 95 percent, and 99 percent for the first, second, and third stages, respectively. The overall
- 4 system removal efficiency would be designed at greater than approximately 99.9 percent. The
- 5 plant KOH scrubbing system stack would be continuously sampled to measure for traces of
- 6 fluorides or uranium in the vent gas.

#### 7 **Process Dust Collection**

8 Dust capture and collection systems would be installed in areas where depleted uranium

9 particulates, such as DUF<sub>4</sub> or DUO<sub>2</sub>, would be handled or processed. The dust collection

10 systems would be filter-type baghouses that would remove the depleted uranium particulates

prior to discharging the process gas to the outside environment through the DUF<sub>4</sub> Dust Collector

12 Vent Stack.

13 Equipment where depleted uranium-bearing powders would be handled or stored, such as

- 14 storage hoppers and enclosed drum packaging stations, would be connected to the dust
- 15 collection intakes. Uranium particulates captured by the dust collection systems either would be

16 recycled back to the respective process operations or packaged and sent to an approved

17 off-site disposal facility. The design efficiency of baghouse dust collectors would be greater

18 than 99.5 percent for each collector. At least two components would be used in series to

ensure an overall system efficiency of greater than 99.9 percent in the collection and removal of

20 particulate uranium from the vented process gas.

21 Sampling and analysis for uranium would be performed routinely on each baghouse dust

collector. If an unacceptable level of uranium carryover was detected on any given dust

collector, it would be removed from service for maintenance. Additionally, each baghouse

would be continuously monitored for differential pressure across the filter bag sections to ensurebag design integrity was maintained.

26 2.1.6.4.2 Environmental Protection Process

27 The EPP would treat KF solutions to regenerate KOH, and neutralize weak aqueous HF. Both

of these waste streams originate from offgas scrubbing systems designed to prevent air emissions, as described in Section 2.1.6.4.1.

- A KF solution would be generated when KOH was used as a scrubbing medium. In the KOH regeneration process of the EPP, the KF solution, water, and excess KOH spent solution from the plant KOH scrubbing system would react with a lime slurry, producing calcium fluoride (CaF<sub>2</sub>) and regenerated KOH solution. The regenerated KOH would be recycled and reused in the plant scrubbing process. The CaF<sub>2</sub> would be filtered, dried, and packaged for shipment to an approved disposal facility, to an HF producer, or to another potential user.
- The other stream treated in the EPP would consist of a weak aqueous HF solution, water, or KOH solution that may contain a low concentration of fluorides. Also, small spills that could occur in spill control containment areas and require clean up and that could contain weak fluoride concentrations would be treated in the EPP like the weak HF solution. In these cases, the fluoride-bearing liquids could have too much water to send to the KOH regeneration system.

41 The HF neutralization process would use lime slurry to react with weak HF to produce  $CaF_2$  and

42 water.

1 Figure 2-8 depicts the EPP HF Neutralization and KOH Regeneration processes. These

2 processes are discussed below.

# 3 KOH Regeneration

4 Lime would be fed to an agitated mix tank and mixed with water. The lime/water slurry would be approximately 30 percent solids. Spent KOH solution (KOH solution with a weak concentration 5 6 of KOH) would be transferred from a storage tank to an agitated reaction vessel that has a volume of about 22,712 L (6,000 gal). The lime slurry would be transferred from the mix tank to 7 8 the reaction vessel. The solutions would remain in the reaction vessel tank for one hour or 9 more to ensure the reaction was complete. Then the contents of the reaction vessel would be transferred to a thickening tank for settling. CaF<sub>2</sub> from the chemical reaction and excess lime 10 would be transferred by a slurry pump from the bottom of the thickening tank to a rotary drum 11 12 vacuum filter. Solids would be discharged from the filter to a dryer to remove excess water. Liquors would be transferred from the filter to a clarifier to allow trace solids to settle. 13 Regenerated KOH solution would be decanted from the top of the clarifier and passed through a 14 15 set of filters to the regenerated KOH storage tank. The regenerated KOH solution would be recycled to the Plant KOH Scrubbing System, as needed, for reuse by the scrubbers. Solids 16 from the clarifier would be transferred via a slurry pump from the bottom of the clarifier to the 17 rotary drum vacuum filter and subsequently transferred to the dryer. The dried material would 18 19 be packaged and stored for sale or sent to an approved disposal facility. The primary chemical reaction is: 20

21

2KF + Ca(OH)<sub>2</sub> (calcium hydroxide)  $\rightarrow$  CaF<sub>2</sub> +2KOH

### 22 HF Neutralization

23 The HF Neutralization process would operate intermittently, as needed. A lime silo would hold an inventory of hydrated lime. The silo would include a dust collector. Lime would be fed to a 24 mix tank and mixed with water. The slurry would be approximately 30 percent solids. Dilute HF 25 solution would be transferred from the weak HF solution tank to an agitated acid reaction vessel 26 with a volume of about 22,712 L (6,000 gal). The lime slurry would be transferred from the mix 27 28 tank to the acid reaction vessel. The solutions would remain in the acid reaction vessel for one hour or more to ensure the reaction was complete. Then the solution from the acid reaction 29 30 vessel would be transferred to a thickening tank for settling. After thickening, CaF<sub>2</sub> and excess 31 lime would be transferred by a slurry pump from the bottom of the thickening tank to a rotary drum vacuum filter. Solids would be discharged from the filter to a dryer to remove excess 32 water. Liquors from the filter would be recycled to the weak HF solution tank for recycling. After 33 34 drying, the CaF<sub>2</sub> would be packaged for sale or disposal at an approved disposal facility. The primary chemical reaction is: 35

36

$$2HF + Ca(OH)_2 \rightarrow CaF_2 + 2H_2O$$
 (water)

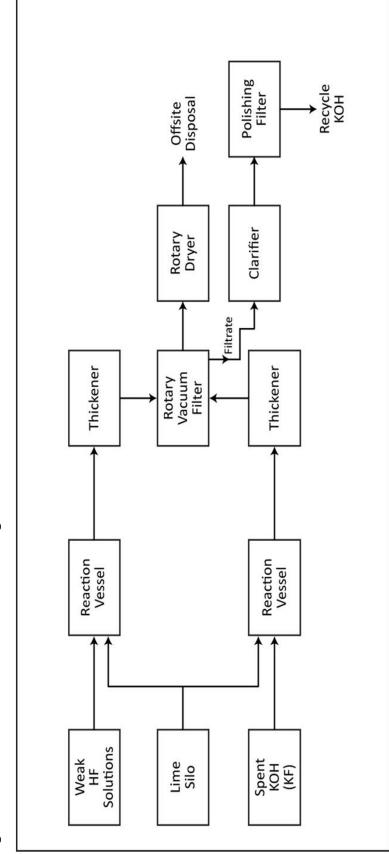
37 2.1.6.4.3 Sewer Systems

# 38 Storm Sewers and Stormwater Collection Basins

39 The facility storm sewer system design assumes a 100-year storm for the Hobbs, New Mexico,

area of 8.9 to 10.2 centimeters (cm) (3.5 to 4 in) of rain falling in one hour. IIFP performed

- 41 preliminary engineering of the drainage system size and layout to estimate costs, determine
- requirements, and provide information for later detailed design. The preliminary design includes





1 the locations of the process buildings, auxiliary buildings, pads, roads, parking lot, and water

2 treatment plant and electrical substation. All of the storm sewer systems would be inside the

3 fenced area and would collect rainwater runoff from an estimated 8- to 10-ha (20- to 25-ac)

4 area, including roadways, building roofs, and pads.

5 Two collection basins are planned to handle storm water drainage surges. One basin would 6 serve the Full DUF<sub>6</sub> Cylinder Storage Pad. The other would be the main holding basin for the site storm sewer drainage system. Preliminary engineering calculations performed by IIFP 7 estimate the main basin needs to be approximately 2,800,000 L (100,000 cubic ft) in volume, 8 9 assuming a 20 percent freeboard above the maximum design water level. The basin would be double-lined with impervious synthetic materials typically used in these applications. IIFP's 10 current plans are to use a sand base with a layer of geo-synthetic liner and a second layer of 11 high density polyethylene. Detail engineering and specifications would be refined after civil 12 engineering data are obtained from the site surveys and after discussions with the New Mexico 13 14 Environment Department regarding permits.

### 15 Sanitary Sewer

16 Preliminary design of the sanitary sewer system provides for capability to handle hydraulic

17 loading of about 11,356 to 17,034 L (3,000 to 4,500 gal) per day. Sanitary sewer discharge

18 would be treated in primary and secondary package systems for digestion and activation.

19 Tertiary treatment with disinfection, probably using ultraviolet radiation, would follow. Biomass

20 generated by the treatment would be removed from the site by a licensed disposal contractor.

The triple-treated water would be re-used as process water in the facility or for landscape irrigation.

# 23 Process Sewer

24 Process water and solutions, and KOH liquors would be pumped, when contaminant

concentrations dictate, from process systems or the air emissions scrubbing units, respectively,

to the EPP via above-ground piping. Pipes would be double-walled to prevent leakage of

27 hazardous solutions out of the piping system if the piping cannot be routed through areas with

28 adequate spill containment.

# 29 2.1.6.4.4 Solid Wastes

IIFP would use solid waste management systems including facilities, administrative procedures, and practices for the collection, temporary storage, and disposal of categorized solid waste. No solid waste processing is planned. The facility would generate industrial (nonhazardous), radioactive, hazardous, and mixed wastes. Radioactive and mixed waste would be segregated according to the volume of liquid that could not be readily separated from the solids. Solid radioactive wastes would be low-level (radioactive) waste (LLW) as defined in 10 CFR 61,

radioactive wastes would be low-level (radioactive) waste (LLW) as defined in 10 CFR 61,
 "Licensing Requirements for Land Disposal of Radioactive Waste." Table 2-3 provides the

37 estimated annual quantities of solid waste.

Industrial waste, including sanitary waste, miscellaneous trash, vehicle air filters, empty cutting

oil cans, miscellaneous scrap metal, and paper would be shipped off site for minimization, if

40 appropriate, and then disposed in an appropriate licensed landfill.

Material	Estimated Annual Amount		
Low-Level Waste	1,309,000 – 2,875,000 kg		
	(2,885,650 – 6,337,300 lbs)		
Hazardous Waste <sup>a</sup>	92,000 – 140,000 kg		
	(203,200 – 308,400 lbs)		
Other Solid Waste	27,510 – 41,400 kg		
	(60,650 – 91,300 lbs)		

1 Table 2-3. Phase 1 Estimated Annual Solid Waste Generation - Operations

Source: IIFP, 2011a

<sup>a</sup> Includes calcium fluoride which would not be hazardous waste if it is sold as a byproduct.

2

3

4 5

6

7

8 9

The DUO<sub>2</sub> waste from the deconversion process could be shipped to an offsite LLW disposal facility licensed to accept DUO<sub>2</sub> (Section 2.1.6.5.3 and Section 2.1.8). Other LLW, including dust collector bags, ion exchange resin, crushed contaminated drums, contaminated trash, contaminated coke, and carbon trap material would be collected in labeled containers in each radiological Restricted Area and transferred to the Radioactive Waste Storage Area for inspection. Waste would be volume-reduced, if appropriate, and disposed at a licensed LLW disposal facility.

10 Hazardous wastes and some mixed wastes would be collected at the point of generation,

11 transferred to the Waste Storage Area, inspected, and classified. Any mixed waste that could

be processed to meet land disposal requirements would be treated in its original collection

13 container and shipped as LLW for disposal at a licensed LLW disposal facility. Hazardous

14 wastes would be collected and packaged in approved containers and shipped by a licensed transporter to a licensed bezordaua waste diaposal facility. There would be no on site diaposal

transporter to a licensed hazardous waste disposal facility. There would be no on-site disposal

16 of any solid waste at the IIFP facility.

# 17 **2.1.6.5 Product and Byproduct Packaging and Shipping**

Three types of products/byproducts would be shipped: AHF, FEP products (SiF<sub>4</sub> and BF<sub>3</sub>), and 18 depleted uranium oxides (e.g., DUO<sub>2</sub>). Given the hazards of fluoride products, especially AHF, 19 the AHF Staging Containment Building and the FEP Products Trailer Loading Building would be 20 21 equipped with an array of water-fog nozzles that would automatically activate in the event of a leak of AHF or fluoride product chemicals. Fluoride detectors would be deployed throughout the 22 two buildings to ensure effective coverage. The detection and control system would be 23 24 designed for automatically closing isolation valves at the storage tanks and at the tank trailer fill lines. The detection system would also provide automatic and manual controls for initiating the 25 water deluge system in event of chemical leaks in either building. 26

# 27 2.1.6.5.1 AHF

28 The AHF Staging Containment Building and equipment would provide temporary storage of

AHF received from the  $DUF_6$  to  $DUF_4$  process AHF condensers. AHF would be stored in the

AHF Staging Containment Building in approximately 3,630-kg (8,000-lb) capacity tanks. Dikes

around each storage tank would be sized to hold the contents of the storage tank, with a margin

of safety to minimize the surface area (and evaporation rate of the AHF) in the unlikely event the

tank breached and spilled liquid AHF.

1 When AHF inventories reach a volume suitable for shipment, the AHF would be loaded into an approved tank trailer staged in the Fluoride Products Trailer Loading Building, which would be 2 3 connected to the AHF Staging and Containment Building. The transporter-owned or customer-4 owned tank trailer would be approved by the U.S. Department of Transportation (DOT) and of 5 the design and type routinely used for shipping AHF nationwide (typically type DOT-412 trailer, loaded to about 13,608 to 18,144 kg [30,000 to 40,000 lb] of product). The Fluoride Products 6 7 Trailer Loading Building would have a truck entrance door that remained closed, sealed, and 8 controlled except for short periods when the tank trailer would be moved in and out. A transfer 9 line from the storage tanks in the AHF Staging Containment Building would enter the tank trailer side of the Fluoride Products Trailer Loading Building. Safety precautions, controls, and 10 barriers would prevent the tank trailer from inadvertently being moved or from contacting the fill 11 12 line.

## 13 2.1.6.5.2 FEP Products

The SiF<sub>4</sub> and BF<sub>3</sub> products awaiting shipment to customers would be stored in the FEP Product Storage and Packaging Building until packaged within the Building into customer-owned, DOTapproved shipping cylinders (typically type 3A or 3AA). The SiF<sub>4</sub> or BF<sub>3</sub> product could be packaged into DOT-approved shipping tube trailers, and in this case the product would be transferred from the storage vessels to a tube trailer parked in the Fluoride Products Trailer Loading Building.

## 20 2.1.6.5.3 Depleted Uranium Oxides

DUO<sub>2</sub> and all other LLW materials generated at the facility would be transported by truck in
208-(wet) or 242-(dry) L (55-gal) drums in accordance with NRC and DOT packaging and
shipping regulations (10 CFR 71 and 49 CFR 171-173). Trucks would carry 20 to 25 drums per
shipment. The drums would be disposed of at a licensed off-site LLW disposal facility. For
purpose of analysis in this draft EIS, the expected disposal site is considered to be the
Energy *Solutions* facility at Clive, Utah. See Section 2.1.8 for a discussion of depleted uranium
oxide disposal options.

### 28 2.1.7 Decommissioning

The proposed IIFP facility would be licensed to operate for 40 years. At the end of this period, unless IIFP files a timely application for license renewal, the proposed facility would be

decontaminated and decommissioned in accordance with applicable NRC license termination

requirements. The FEP/DUP facility would be decommissioned such that the site and

remaining facilities could be released for unrestricted use as defined in 10 CFR 20.1402.

34 Decontamination and decommissioning would occur over three years, after the NRC operating

license expires and if no application to renew the license is submitted. Decommissioning would

36 employ 40 workers for the three-year period (IIFP, 2009).

37 Two possibilities exist for the facility structures and paved areas. One is to leave the structures

and most (non-uranium-processing) support equipment in place after it is decontaminated to

39 free release levels, in accordance with 10 CFR 20, for ultimate use by another industrial tenant

40 or owner. The second scenario is to raze the structures and remove the pavement, restoring

the site for use as open range land (e.g., grazing and wildlife habitat). IIFP's analytical

assumption is that decommissioning would involve the removal of the internal equipment (both
 Phase 1 and Phase 2 expansion, if built), utilities, and products from the building(s); however,

Phase 1 and Phase 2 expansion, if built), utilities, and products from the building(s); however the physical structures, associated foundations, access roads, and utility lines would likely remain intact, (i.e., the first scenario). Decommissioning of the proposed IIFP facility would
include decontamination and removal of uranium-processing equipment and other materials that
would be shipped offsite for licensed disposal. Radioactively contaminated equipment and
materials would be sent to a licensed treatment and/or disposal facility in a manner authorized
by the NRC (IIFP, 2009). Prior to the expiration of the license or cessation of facilities
operation, whichever comes first, IIFP would submit a detailed decommissioning plan, which
would undergo additional NEPA review.

## 8 2.1.8 Depleted Uranium Disposition Options

9 On average, the facility would produce approximately 0.32 to 0.36 kg (0.7 to 0.8 lb) of DUO<sub>2</sub> for every pound of  $DUF_6$  processed, yielding approximately 2.5 million kg (5.6 million lb) of  $DUO_2$ 10 annually (Figure 2-3). The DUO<sub>2</sub> could either be disposed as LLW or recycled. Potential 11 12 reuses of depleted uranium are as aircraft and ship ballast, as ingredients in pigments and glazes, as shielding material, as forklift counterweights, in armor-piercing projectiles, in high 13 14 density concrete, as material to downblend highly enriched uranium, as a component of fuel in 15 fast breeder reactors (including the proposed variant, the traveling wave reactor), as an ingredient in mixed-oxide fuel for thermal reactors, and as shielding/absorber in waste 16 repositories. Some of these uses are conceptual and have never been employed. Others are 17 in little demand or use only small quantities of depleted uranium, making them unfavorable for 18 19 disposition of large volumes of depleted uranium. The uranium fuel cycle as currently configured in the U.S. does not have the capacity to accept significant quantities of depleted 20 uranium (DOE, 1999). 21

22 Depleted uranium is different from most LLW in that it consists mostly of long-lived isotopes of 23 uranium, with small quantities of thorium-234 and protactinium-234. The Commission affirmed 24 that depleted uranium is properly considered a form of LLW in Louisiana Energy Services, L.P. (National Enrichment Facility), CLI-05-5, 61 NRC 22 (January 18, 2005; NRC, 2005a). This 25 means that depleted uranium could be disposed of in a licensed LLW facility if the licensing 26 requirements for land disposal of radioactive waste in 10 CFR 61 are met. However, a specific 27 28 site may place additional limits on concentration, volume, or waste form. Disposal options, including waste form, would be determined after licensing and may change 29

over the operating life of the facility; however, licensed LLW disposal facilities, including the U.S. 30 Ecology site in Richland, Washington, Energy Solutions site in Clive, Utah, DOE's site in Area 5 31 of the Nevada National Security Site (formerly the Nevada Test Site), and the Waste Control 32 Specialists (WCS) facility in Andrews, Texas are potential options, provided regulatory and 33 contractual conditions can be satisfied. The U.S. Ecology facility is in the Pacific Northwest 34 35 Compact which has an agreement with the Rocky Mountain Compact (of which New Mexico is a member) to dispose of waste, but the U.S. Ecology facility's license would need a revision in the 36 allowable total uranium inventory. Energy Solutions accepts shipments from all states and is 37 38 currently developing a performance assessment to establish inventory limits, if needed. Shipment to the Nevada National Security Site would require DOE to accept possession of the 39 LLW (consistent with Section 13 of the USEC Privatization Act of 1996). 40

The WCS facility is 42 km (26 mi) southeast of the proposed site but is currently limited to waste from the Texas Compact and therefore, would have to establish approval mechanisms for outof-compact waste to be disposed. Furthermore, the Rocky Mountain Compact would have to approve shipment outside the compact. The analysis in the draft EIS is not intended to support selection of the LLW disposal facility for the DLIO

### 1 2.2 Alternatives to the Proposed Action

The range of alternatives to the proposed action was determined by considering the underlying purpose and need for the proposed action and consideration of the no-action alternative. In addition, DUF<sub>6</sub> management options from the DOE's programmatic EIS on long-term DUF<sub>6</sub> management (DOE, 1999) were considered. From this evaluation, the NRC staff developed a set of reasonable alternatives. These alternatives include:

- a no-action alternative under which the proposed FEP/DUP facility would not be constructed
- 9 deconversion of DUF<sub>6</sub> at DOE facilities
- 10 alternative sites for the proposed facility
- 11 alternative technologies available for DUF<sub>6</sub> deconversion
- overseas deconversion of DUF<sub>6</sub>
- indefinite storage of DUF<sub>6</sub> at the uranium enrichment facilities
- deconversion of DUF<sub>6</sub> at the uranium enrichment facilities

### 15 2.2.1 No-Action Alternative

Under the no-action alternative, NRC would not grant a license to IIFP to construct, operate,
and decommission the proposed IIFP facility near Hobbs, New Mexico. The proposed site
would remain undeveloped except for preconstruction activities performed by IIFP. The regional
economy would not be changed either positively or negatively. LLW would not be shipped to
disposal facilities. Fluoride products would not be manufactured, sold, and shipped to end
users.

The comparison of impacts between the proposed action and no-action alternative is provided in Table 2-4. Environmental impacts of the no-action will be less than the proposed action.

However, the no-action alternative does not serve the purpose and need. Presently, there are

four existing or planned domestic commercial enrichment facilities: URENCO USA (formerly

26 Louisiana Energy Services) National Enrichment Facility, Eunice, New Mexico; AREVA Eagle

27 Rock, Idaho Falls, Idaho; American Centrifuge Plant, Piketon, Ohio; and GE Global Laser

Enrichment, Wilmington, North Carolina. Under the no-action alternative, the four planned or existing domestic, commercial uranium enrichment facilities would not send their  $DUF_6$  to the

existing domestic, commercial uranium enrichment facilities would not send their  $DUF_6$  to the IIFP facility for deconversion. Four other options would be open to them: (1) ship the  $DUF_6$  to a

31 DOE deconversion facility; (2) ship the  $DUF_6$  to one of the deconversion facilities overseas;

(3) indefinitely store the DUF<sub>6</sub>; or (4) construct their own deconversion facilities. As explained in

the subsequent paragraphs of this Section and in Section 2.2.2, all of these options but the first

34 are identified in Section 2.2.2 as alternatives considered but eliminated from further

- 35 consideration in this draft EIS.
- 36 DOE has constructed two deconversion plants to convert  $DUF_6$  to  $U_3O_8$  and hydrofluoric acid;

one in Piketon (Portsmouth), Ohio and one in Paducah, Kentucky (DOE, 2004a; DOE, 2004b).

The Ohio facility began operating in October 2010, and the Kentucky facility is slated to begin

39 operating in 2011. Therefore, shipment to these DOE facilities is a viable option under the no-

40 action alternative. Such shipment is allowed under the provisions of the United States

41 Enrichment Corporation (USEC) Privatization Act of 1996.

1 The option to ship DUF<sub>6</sub> to the DOE deconversion facilities was considered in the National

- 2 Enrichment Facility EIS (NUREG-1790; NRC, 2005b). This facility, near Eunice, New Mexico, is
- a now known as the URENCO USA facility. As quoted in its Commission Order CLI-05-05 (NRC,
- 4 2005a), NRC stated (in CLI-04-3 regarding the LES facility) that, "an approach by LES to
- transfer to DOE for disposal by DOE of LES['s] depleted tails pursuant to Section 3113 of the
   USEC Privatization Act constitutes a 'plausible strategy' for dispositioning the LES depleted
- tails" if the tails could be considered LLW under 10 CFR 61.<sup>1</sup> Commission Order CLI-05-05
- further stated that  $DUF_6$  tails are a form of LLW. Accordingly, deconversion by DOE is retained
- 9 as part of the no-action alternative for this draft EIS.

Given that DOE has a backlog of 700,000 metric tons (771,618 tons) of  $DUF_6$  (DOE, undated)

- 11 (in approximately 57,000 cylinders) to deconvert, it is expected to take DOE approximately
- 12 25 years to complete its mission (DOE, undated) and have the facility capacity to begin
- 13 deconverting privately generated  $DUF_6$ . The DOE process does not produce the FEP products,
- and it produces hydrofluoric acid solution rather than the more useful AHF.

# Table 2-4. Comparison of Impacts between Proposed Action and No-Action Alternatives

Affected	Proposed Action	No-Action Alternative		
Environment	IIFP would construct, operate, and	IIFP would perform preconstruction		
	decommission the proposed IIFP	activities, but would not construct,		
	facility in Lea County, New Mexico.	operate, and decommission the proposed IIFP facility.		
Land Use	The NRC staff has determined that land use impacts resulting from construction of the facility and restricting the current land use would be SMALL due to the abundance of other nearby undeveloped land.	IIFP would obtain the proposed site, complete preconstruction of the IIFP facility, and institute restrictions on grazing and agriculture. The 16-ha (40-ac) site would be cleared and potentially reseeded. Grazing could resume on the entire 259-ha (640-ac) site. Impacts would be SMALL.		
Historic and	The NRC staff has determined that	IIFP would obtain the proposed site		
Cultural	impacts of the construction and	and complete preconstruction of the		
Resources	operations of the facility to historic resources or other cultural resources	IIFP facility. The site would be		
	would be SMALL.	cleared and graded. Impacts to historic and cultural resources would		
	Would be SMALL.	be SMALL.		
Visual	The NRC staff has determined that	IIFP would obtain the proposed site		
Resources	the proposed facility would not affect	and complete preconstruction of the		
	visual resources.	IIFP facility which would not		
		adversely affect visual resources.		

17

<sup>&</sup>lt;sup>1</sup> See Louisiana Energy Services, L.P. (National Enrichment Facility), CLI-04-3, 59 NRC 10, 22 (2004), reprinted in 69 FR 5873, 5877 (Feb. 6, 2004).

Alternatives (Co		No. Action Altomatics
Affected Environment	Proposed Action IIFP would construct, operate, and decommission the proposed IIFP facility in Lea County, New Mexico.	<b>No-Action Alternative</b> <i>IIFP would perform preconstruction</i> <i>activities, but would not construct,</i> <i>operate, and decommission the</i> <i>proposed IIFP facility.</i>
Climatology, Meteorology, and Air Quality	Small amounts of nonradioactive emissions and small quantities of uranium isotopes would be released to the atmosphere. The NRC staff concludes that impacts to air quality during construction and operation of the IIFP would be SMALL to MODERATE.	IIFP would obtain the proposed site and complete preconstruction of the IIFP facility. Smaller amounts of nonradioactive air emissions would be released than by the proposed action. Impacts would be SMALL.
Geology, Minerals, and Soil	The NRC staff has concluded that construction impacts and operation of the proposed IIFP facility to geology, minerals, seismicity, and soil would be SMALL, if proper best management practices are instituted as mitigation. Note that seismicity was a key consideration in IIFP's site evaluation process, and the proposed site is not in Seismic Zone 4 or within 48 km (30 mi) of a quaternary active fault.	IIFP would obtain the proposed site and complete preconstruction of the IIFP facility. Impacts would be SMALL.
Water Resources	The NRC staff has concluded that no impacts would occur to surface waters, and groundwater use impacts during construction and operations are expected to be SMALL.	IIFP would obtain the proposed site and complete preconstruction of the IIFP facility. Additional groundwater use may or may not occur, depending on future uses of the site. Impacts would be SMALL.
Ecological Resources	The NRC staff has concluded that direct and indirect adverse impacts to ecological resources during construction and operation of the proposed facility would be SMALL.	IIFP would obtain the proposed site and complete preconstruction of the IIFP facility. The 16-ha (40-ac) site would be cleared and potentially reseeded. Impacts would be SMALL.
Noise	The NRC staff has determined that the proposed facility would not affect ambient noise levels.	IIFP would obtain the proposed site and complete preconstruction of the IIFP facility which would not adversely affect ambient noise levels.
Traffic and Transportation	The NRC staff has concluded that impacts to traffic due to the IIPF construction and operation would be SMALL on NM 483 and US 62/180.	IIFP would obtain the proposed site and complete preconstruction of the IIFP facility. Impacts would be SMALL.
Public and Occupational	Regulated gaseous effluents would be below regulatory limits as	IIFP would obtain the proposed site and complete preconstruction of the

Table 2-4.Comparison of Impacts between Proposed Action and No-ActionAlternatives (Continued)

Table 2-4.	Comparison of Impacts between Proposed Action and No-Action
Alternatives	(Continued)

Affected	Proposed Action	No-Action Alternative
Environment	IIFP would construct, operate, and decommission the proposed IIFP facility in Lea County, New Mexico.	IIFP would perform preconstruction activities, but would not construct, operate, and decommission the proposed IIFP facility.
Health	specified by the New Mexico Air Quality Bureau. Radiological impacts to off-site receptors from routine combined effluent releases and direct radiation are anticipated to be SMALL. Doses to public receptors at other sites of interest are also anticipated to be SMALL. The radiation exposure of involved workers is estimated to be well within public health standards and impacts would be SMALL. The impacts to human health from occupational injuries during operation would be SMALL.	IIFP facility. Impacts would be SMALL.
Waste Management	Waste DUO <sub>2</sub> and LLW materials would be disposed of at a licensed LLW disposal facility. There would be no onsite disposal of any solid waste at the IIFP facility. Hazardous wastes would be shipped to a <i>Resource Conservation and</i> <i>Recovery Act</i> (RCRA) disposal facility. The quantity of construction and operations hazardous and nonhazardous waste material would result in SMALL impacts that could be managed effectively.	IIFP would obtain the proposed site and complete preconstruction of the IIFP facility. Impacts would be SMALL.
Socioeconomics and Environmental Justice	The NRC staff has determined that impacts of the IIFP facility on tax revenues, housing, and community services for the two-county Region of Interest (ROI), consisting of Lea and Eddy Counties, where most in- migrating construction and operations workers are likely to live, and where the majority of economic impacts	IIFP would obtain the proposed site and complete preconstruction of the IIFP facility. Impacts would be SMALL.
Socioeconomics and Environmental Justice (Continued)	would occur would be SMALL and positive; and where not positive, would still be SMALL. Decommissioning would provide short-term employment, and	IIFP would obtain the proposed site and complete preconstruction of the IIFP facility. Impacts would be SMALL.

Alternatives (Continued)							
Affected Environment	<b>Proposed Action</b> <i>IIFP would construct, operate, and decommission the proposed IIFP facility in Lea County, New Mexico.</i>	<b>No-Action Alternative</b> <i>IIFP would perform preconstruction</i> <i>activities, but would not construct,</i> <i>operate, and decommission the</i> <i>proposed IIFP facility.</i>					
	depending upon the option chosen, the facility could be used for other industry and/or the site for agriculture. All resource impacts are SMALL and the identified minority and low- income populations are not in close proximity to the proposed site, so impacts would not be considered disproportionately high and adverse for any populations in the region, including minority or low-income populations.						
Accidents	NRC regulations and IIFP's operating procedures for the proposed facility would ensure that the high and intermediate probability accident scenarios would be unlikely. Items which mitigate or prevent emergency conditions, and the implementation of emergency procedures and protective actions in accordance with the facility emergency plan, would limit the consequences and reduce the likelihood of accidents that could otherwise extend beyond the proposed facility site and property boundaries. IIFP would be required by NRC and DOT regulations to package and manage the transported waste to minimize the probability of accidental release of radioactive material. IIFP facility design, passive and active engineered controls, and administrative controls would reduce the likelihood of accidents. Therefore, the NRC staff has concluded that accident impacts would be SMALL.	IIFP would obtain the proposed site and complete preconstruction of the IIFP facility. Impacts would be SMALL.					

Table 2-4.Comparison of Impacts between Proposed Action and No-ActionAlternatives (Continued)

1

2

### 1 2.2.2 Alternatives Considered But Eliminated

### 2 2.2.2.1 Alternative Sites

IIFP conducted a site selection process (IIFP, 2009) to determine a suitable location for the
 proposed facility. The NRC staff reviewed the IIFP process to determine whether an obviously
 superior site was identified. This section discusses IIFP's site-selection process, identifies the
 candidate sites for the proposed FEP/DUP facility, and discusses NRC staff's review of the
 process, screening criteria, and results used by IIFP for selecting the preferred site.

8 The IIFP site selection process involved (1) a solicitation of community interest to find potential 9 sites; (2) coarse screening to identify the viable sites among those suggested; (3) fine screening 10 to further narrow to the candidate sites based on the criteria listed in Table 2-5; and (4) final site 11 selection based on quantitative criteria.

### 12 Table 2-5. IIFP's Evaluation Criteria for Fine Screening

Evaluation Criteria	Project Objective	Impact Value
Local community residents must accept and support facility siting	Required	Pass/Fail
Local and state governments must support Regulatory Activities	Required	Pass/Fail
Site cannot be in Seismic Zone 4	Required	Pass/Fail
Site cannot be within 50 km of a quaternary active fault	Required	Pass/Fail
Presence of nearby activities or structures that could be exposed to a hazard by the facility (NUREG-1513)	Regulatory	0.8
Presence of nearby activities or structures that could pose a hazard to the facility (NUREG-1513)	Regulatory	0.8
Commitment of natural resources for site offered including the destruction or diminution of wildlife habitats, flora, woodlands, and marshlands	Regulatory	0.8
Presence of endangered or threatened species, or critical habitat in Endangered Species Act	Regulatory	0.8
Environmental Justice Requirements (minority and low-income populations: multiple effects to be considered)	Regulatory	0.8
Will action cause a violation of Federal, State, local, tribal laws or requirements for protection of environment (Air Quality, Water Quality, other)	Regulatory	0.8
Location of adjacent hazards or hazardous operations leading to cumulative impacts	Regulatory	0.8
State and local government financial incentives	Cost	0.4
Property tax incentive	Cost	0.8
State Income taxes	Cost	0.8
State Sales and use taxes	Cost	0.8
Transportation routes (impacts) for incoming feed material, considering distances & routes	Cost	0.8
Transportation cost to uranium oxide waste disposal site	Cost	0.8
Transportation cost to primary anhydrous HF buyers	Cost	0.8
Schedule time required to license and construct	Schedule	0.4

Evaluation Criteria	Project Objective	Impact Value
Existence of chemical or radiological contamination	Regulatory	0.4
Adequate water supply and cost	Cost	0.4
Presence of special interest groups (interveners)	Regulatory	0.4
Acreage Offered (min 640-acres) and cost	Cost	0.4
Waste types generated during construction, operation and demolition, RCRA, etc.	Regulatory	0.4
Cost of construction and operation	Cost	0.4
Electrical supply and cost	Cost	0.4
Gas supply and cost	Cost	0.4
Impact on water quality or water supply (reduction)	Regulatory	0.4
Site characteristics: Geology, topography, seismic	Regulatory	0.2
Decommissioning Requirements	Regulatory	0.2
Site characteristics: depth to frost line	Regulatory	0.2
Infrastructure incentive	Cost	0.2
Contaminants	Regulatory	0.2
Training, accessibility, availability of emergency response personnel / facilities	Regulatory	0.2
Existing environmental data	Regulatory	0.2
Ambient noise levels	Regulatory	0.1
Site characteristics: climatology and meteorology	Regulatory	0.1
Sanitary wastewater treatment availability	Cost	0.1
Availability of road, rail, and airport	Cost	0.1
Buildings offered and terms	Cost	0.1
Condition of land	Cost	0.05
Unemployment insurance tax	Cost	0.05

Table 2-5. **IIFP's Evaluation Criteria for Fine Screening (Continued)** 

1 2

Potential environmental impacts can be avoided or significantly reduced through proper site 3 selection. IFFP used an approach to select a preferred site based on technical, environmental, 4 safety, and economic considerations (IIFP, 2009). The NRC staff reviewed the site selection 5 process used by IIFP and determined that the process is comprehensive because it takes into 6 account all applicable criteria, structured because it follows from coarse to more fine screening 7 process, and appropriate for identifying and evaluating the proposed site and alternative 8

9 candidates.

### 10 2.2.2.1.1 Solicitation of Interest

11 IIFP determined that desirable locations for the plant would be proximate to existing, private,

DUF<sub>6</sub> sources and near LLW disposal facilities that could accept DUO<sub>2</sub> for disposal. This 12

resulted in IIFP soliciting site proposals from communities in the states of Texas, Idaho, and 13

New Mexico (IIFP, 2011b). The IIFP inquiry package requested information about the 14

- 1 community and any interest or proposal for attracting and accepting a DUF<sub>6</sub> deconversion
- facility. As a result, six potential sites were identified: one in Texas, two in Idaho, and three in
   New Mexico.
- 4 2.2.2.1.2 First-Phase Screening
- 5 IIFP used the following criteria to evaluate the six potential sites:
- acceptance of the proposed facility by community
- acceptance of the proposed facility by state and local governments
- appropriate seismic qualifications (not to be in seismic zone 4)
- 9 no environmental legacy potential liabilities
- 10 location in proximity to customers and waste disposal sites
- availability of utilities infrastructure

The NRC staff reviewed the IIFP's first-phase screening process, elimination criteria, and results and determined that they are reasonable and appropriate because the elimination criteria consists of considerations relevant to the evaluation of potential impacts to environmental resource areas discussed in this draft EIS. Further, the NRC staff agrees that these elimination criteria allow IIFP to exclude from further consideration certain sites due to their potential environmental impacts.

Sites were excluded from further consideration based on the outcomes of these screening 18 criteria when applied to each potential site: two of the six potential sites were eliminated from 19 consideration. One New Mexico site was eliminated because it was distant from utilities and 20 21 population centers, and it had no characterization data. One of the Idaho sites was eliminated because it was located on a previous radioactive materials processing site and, thus, had 22 legacy issues that IIFP chose to avoid. As a result, one Texas site, one Idaho site, and two 23 New Mexico sites moved on to IFFP's fine screening. The NRC staff agreed it was appropriate 24 to eliminate the two sites, based on the first-phase screening criteria. 25

### 26 2.2.2.1.3 Second-Phase Screening

The second-phase screening occurred in two rounds in which IIFP evaluated the remaining four sites using used various categories of evaluation criteria. The first round evaluated the four sites on qualitative site-specific criteria and quantitative cost-benefit criteria. The qualitative criteria included public and state support, seismic characteristics, land/soil issues, land/mineral rights, aesthetics, and licensing and permits. The cost-benefit criteria included incentives, infrastructure cost, operating costs, state and local taxes, and transportation costs.

During this screening, two sites (one in New Mexico and one in Idaho) were eliminated because of site-specific features and excessive land and/or infrastructure costs. Subsequently, the

- communities that had offered the eliminated sites were asked to nominate a second
- 36 (replacement) site, resulting in a second iteration of first-phase screening. The New Mexico
- 37 replacement site was rejected in a reiteration of first-phase screening because of numerous oil
- 38 wells on the site and the complexity of acquiring the land. The Idaho replacement site survived
- this screening (IIFP, 2011b). This left three sites to undergo the second round of IIFP's second-
- 40 phase screening: one in Texas, one in Idaho, and one in New Mexico (the Hobbs site).
- Table 2-5 identifies the screening criteria used by IIFP in their siting selection process and the criterion's relative importance.

1 The NRC staff reviewed the IIFP's second-phase screening process and determined that it is reasonable and appropriate as it consists of criteria allowing the applicant to consider potential 2 3 environmental impacts as a result of the site selection process. Further, appropriate 4 consideration was given to seismic potential, threatened and endangered species and critical 5 habitat, economic considerations, emergency preparedness and response, air quality, climatology and meteorology, water quality and water supply, waste management, acreage, 6 7 noise, nearby hazards or hazardous operations, and environmental justice. The NRC staff finds 8 that consideration of these criteria is appropriate and comprehensive because it takes into 9 consideration environmental resources such as wildlife habitats, potential for exposure to hazards to the facility, proximity to quaternary active faults, and applicable Federal State, local, 10 and Tribal laws for protecting the environment. The application of the criteria allow for the 11 12 identification and selection of a site that would be expected to result in reduced potential environmental impacts. 13

### 14 2.2.2.1.4 Final Site Selection

15 In the final site selection, the sites were evaluated by IIFP using the criteria listed in Table 2-5, assigning an impact value and an evaluation value to each criterion in Table 2-5 (IIFP, 2009). 16 For each potential site the impact value of each criterion listed in Table 2-5 was multiplied by an 17 evaluation number assigned for each potential site. The evaluation number for each criterion 18 19 ranged from 1 for most favorable to 10 for least favorable potential site. The summation of the product of these multiplications produced the total score for each site. The lower the evaluation 20 score the more favorable the site. The Hobbs, New Mexico site was ultimately selected 21 22 because it has the lowest (best) score.

IIFP determined that the Hobbs site offers overall the most beneficial combination of technical,
safety, economic, and environmental factors (IIFP, 2009). IIFP selected the Hobbs, New
Mexico, site for the proposed facility in part because it is not near an active fault, there is no
legacy chemical or radiological contamination, there are no air quality non-attainment areas in
the vicinity, the site is sparsely populated, the availability of water, electricity and natural gas,
and public and state, and local support. Consideration was also given to threatened and
endangered species, critical habitats, and historic and cultural properties.

The NRC staff reviewed the IIFP process and determined that the process used by IIFP is reasonable and appropriate because the list of criteria is comprehensive and considers elements relevant to the evaluation of potential environmental impacts. It also includes regulatory requirements, and considers costs, scheduling impacts, and community support. The results concluding that the Hobbs site offers overall the most beneficial combination of environmental, technical, safety, and economic factors are reasonable. The NRC staff further concludes that none of the candidate sites is obviously superior to the IIFP preferred site.

### 37 2.2.2.2 Alternative Technologies

### 38 2.2.2.2.1 Direct Deconversion (IIFP Facility Phase 2)

In Section 2.1.2, a direct conversion process is mentioned as a possible, future Phase 2 licensing action. This technology is very similar to that of the proposed action, but it does not yield the marketable FEP products, SiF<sub>4</sub> and BF<sub>3</sub>. In direct conversion, all the fluorides in the DUF<sub>6</sub> would be converted to AHF. As an alternative, IIFP could seek a license for the Phase 2 process without obtaining a license for Phase 1. The process, which directly converts DUF<sub>6</sub> to uranium oxide, mainly as U<sub>3</sub>O<sub>8</sub>, is described in more detail below.

- 1 In the direct conversion to oxide process, the DUF<sub>6</sub> feed would be vaporized in the same type of
- autoclave as in the proposed  $DUF_6$  to  $DUF_4$  process. The  $DUF_6$  vapor would be fed to a
- 3 first-stage reaction vessel where it would react with a feed of a vaporized mixture of HF and
- 4 steam that has been recycled from the back end (distillation system) of the process. The
- 5 reaction results in the formation of uranyl oxyfluoride  $(UO_2F_2)$  and HF.
- 6 The  $UO_2F_2$  powder would be withdrawn from the bottom of the reaction vessel and sent to a 7 second-stage reaction vessel where it would undergo a reaction with steam to form  $U_3O_8$  and 8 HF. A more concentrated HF vapor mixture and water would exit the tops of the first and 9 second stage reaction vessels and be condensed using heat exchanger equipment. The 10 condensed and concentrated HF would then be distilled to produce commercial grade AHF. 11 The resulting distillation bottom material of less concentrated HF would be recycled, vaporized, 12 and returned as feed to the first-stage reaction vessel.
- 13  $U_3O_8$  formed in the second-stage reaction vessel would be transferred to storage hoppers. A
- 14 two-stage dust collector system would control and recycle  $U_3O_8$  dust generated by air or gas
- flows associated with the solids handling equipment. The  $U_3O_8$  in the storage hoppers would be
- 16 packaged into DOT-approved shipping containers and transported to an off-site, licensed LLW
- 17 disposal facility.
- 18 The potential environmental impacts of the proposed action and the alternative technology of
- direct conversion would be nearly the same, because the throughput of DUF<sub>6</sub> would be the
- same, both processes produce large volumes of AHF (the alternative technology somewhat
- 21 larger), both produce the same quantity of chemically stabilized uranium (although in slightly
- different chemical forms), and the basic chemical processes are very similar. Because (1) direct
- conversion is analyzed as a cumulative impact in this draft EIS and (2) there is so little
- difference in the expected environmental impacts between the proposed action and the direct conversion alternative, this alternative is eliminated from consideration in this draft EIS as a
- conversion alternative, this alternative is eliminated from consideration in this draft EIS as a separate alternative.
- 20 Separate alternative.

# 27 2.2.2.2.2 DOE Deconversion Technology

- 28 DOE has constructed two deconversion facilities, one at the site of the former Paducah
- 29 Gaseous Diffusion Plant in Paducah, Kentucky and the other at the site of the former
- 30 Portsmouth Gaseous Diffusion Plant near Piketon, Ohio. These plants were constructed to
- deconvert the approximately 700,000 metric tons (771,618 tons) of  $DUF_6$  stored at the Paducah
- 32 plant, the Portsmouth plant, and the East Tennessee Technology Park (formerly the K-25
- Gaseous Diffusion Plant) at the Oak Ridge Reservation, Tennessee. Shipment of full  $DUF_6$
- 34 cylinders to these plants is allowed as described in Section 2.2.1 (the no-action alternative).
- As an alternative technology to the technology proposed in this draft EIS, IIFP could construct a
- plant that uses the technology of the DOE plants. The DOE deconversion process reacts  $DUF_6$ with water (steam) and hydrogen to produce  $U_3O_8$  and aqueous HF. The  $DUF_6$  is directly
- $_{30}$  converted to U<sub>3</sub>O<sub>8</sub> in a one-stage reaction vessel. HF and water vapor exit the reaction vessel
- and are collected as aqueous HF. The  $U_3O_8$  solids exit the reaction vessel, and are stored
- 40 temporarily until they are shipped to a waste disposal site. DOE plans to market the aqueous
- 41 HF, but any HF that is not sold may have to be treated as a waste liquid. This liquid waste
- 42 would likely be reacted with lime to form  $CaF_2$  and stored in retention basins or sold. (DOE,
- 43 2004a; DOE, 2004b). Assuming the  $CaF_2$  can be sold, it could be used to produce AHF at an 44 industrial AHF production plant.
  - 2-34

- 1 This alternative is eliminated from consideration in this draft EIS because:
- The DOE process has already been analyzed in two DOE-prepared NEPA documents (DOE, 2004a; DOE, 2004b), and the impacts of implementing the DOE technology would be sufficiently similar to the proposed action. For this reason no value would be gained by further analyzing this technology as an alternative to the proposed action.
   The throughput of DUF<sub>6</sub> would be the same, both processes would produce the same quantity of chemically stabilized depleted uranium (although in slightly different chemical forms), and the basic chemical processes are very similar.
- The DOE alternative has greater uncertainty regarding the disposition of the aqueous
   HF, and could result in higher environmental consequences should the conversion of HF
   to CaF<sub>2</sub> and then AHF, be required.
- 12 2.2.2.2.3 European Deconversion Technology

Three processes can convert  $DUF_6$  to uranium oxide; the IIFP process, the DOE process, and the European process. The European process involves reacting  $DUF_6$  directly with steam in a first-stage reaction vessel, producing aqueous HF and depleted uranyl dioxyfluoride ( $DUO_2F_2$ ). The  $DUO_2F_2$  is processed further in a second-stage reaction vessel to form aqueous HF and depleted uranium oxide for disposal. The HF is collected in an aqueous form that can be sold or treated (IIFP, 2009).

- 19 As with the DOE technology, this alternative is eliminated for the following reasons:
- The impacts of implementing the European technology would be sufficiently similar to
   the proposed action such that no value would be gained by further analyzing this
   technology as an alternative to the proposed action. The throughput of DUF<sub>6</sub> would be
   the same, both processes would produce the same quantity of chemically stabilized
   uranium (although in slightly different chemical forms), and the basic chemical processes
   are very similar (IIFP, 2009).
- The European alternative has greater uncertainty regarding the disposition of the aqueous HF, and could result in higher environmental consequences should the conversion of HF to  $CaF_2$  and then AHF, be required.

# 29 2.2.2.3 Overseas Shipment of DUF<sub>6</sub> for Deconversion

30 URENCO and AREVA are foreign companies that operate or are planning to operate

enrichment plants in the U.S. These firms own and operate deconversion facilities overseas

and could choose to ship their U.S.-generated  $DUF_6$  to those facilities for deconversion. Also,

Russia has recently commissioned a deconversion facility and is planning another. Under this

alternative, any of the four U.S.-based commercial enrichment companies could ship their  $DUF_6$ 

overseas for deconversion. However, this would involve shipping DUF<sub>6</sub> long distances
 overseas and the uranium oxides would have to be shipped back to United States for licensed

disposal (IIFP, 2009). The cost of such shipments would likely be significant.

In its EIS for the National Enrichment Facility (now URENCO USA), the NRC staff (NRC, 2005b)

examined three foreign disposition alternatives for  $DUF_{6}$ : Russian re-enrichment, French

40 deconversion or re-enrichment, and Kazakhstan deconversion. The NRC staff concluded, "Due

to the costs for disposition in Russia, France, or Kazakhstan, the NRC staff does not consider

42 these alternatives to be viable" (NRC, 2005b).

- 1 For reasons discussed above, the NRC staff concludes that overseas shipment of DUF<sub>6</sub> for
- 2 deconversion is not a reasonable alternative. Thus, this alternative has been eliminated from
- 3 further analysis.

### 4 2.2.2.4 Indefinite Storage of DUF<sub>6</sub>

5 Commercial enrichment facilities in the U.S. could store their DUF<sub>6</sub> at their enrichment facilities,

- 6 much like DOE has done for decades. As described in Section 2.2.1, No-Action Alternative, the
- 7 DOE deconversion facilities could eventually (approximately 25 years in the future) take this
- $\mathsf{B}$  DUF<sub>6</sub>, making this alternative evolve over time to the no-action alternative.
- 9 The DNFSB has reported that long-term storage of  $DUF_6$  represents a potential chemical 10 hazard (DNFSB, 1995). DOE policy (DOE, 2000) is that alternatives for the long-term 11 management of  $DUF_6$  include its deconversion to a more stable uranium oxide. DOE evaluated 12 long-term storage in its Programmatic EIS on  $DUF_6$  management (DOE, 1999), but did not
- 13 select the long-term storage option (64 FR 43358).
- In addition to creating a potential chemical hazard, the alternative of indefinite storage of  $DUF_6$
- does not meet the need to deconvert this material (as discussed in Section 1.3) and has
- 16 therefore been eliminated from consideration in this draft EIS.

# 172.2.2.5Commercial Enrichment Plant Deconversion of DUF6 at Uranium Enrichment18Facilities

19 The four U.S.-based enrichment companies could decide to construct and operate their own deconversion facilities. The only operational commercial enrichment facility in the U.S., the 20 URENCO USA plant near Eunice, New Mexico, has already signed an agreement with IIFP for 21 22 IIFP to accept URENCO's DUF<sub>6</sub>. Furthermore, it is expected that the potential environmental impacts of implementing this alternative at each enrichment facility would be similar to that for 23 24 the proposed action. However in this event these impacts would occur at up to four locations as a result of the construction of four deconversion facilities rather than just one as would be the 25 case for the proposed action. One deconversion facility for each U.S.-based enrichment 26 27 company would have greater environmental impacts than the construction of one facility to support all the enrichment facilities, which is the proposed action. Thus, the NRC staff has 28 29 concluded that this alternative offers no meaningful advantages over the proposed action, and therefore does not warrant further consideration in this draft EIS. 30

# 31 **2.3 Comparison of Predicted Environmental Impacts**

32 Chapter 4 of this draft EIS presents a detailed evaluation of the potential environmental impacts of the proposed action and the no-action alternative. Table 2-4summarizes and compares 33 34 these environmental impacts. A common element between the two alternatives is the occurrence of preconstruction activities. It is assumed that preconstruction activities take place 35 under both alternatives and, therefore, the impacts associated with preconstruction activities 36 37 would occur regardless of which alternative is selected. As a result, the comparison of 38 alternatives presented in Table 2-4 is intended primarily to highlight the differences between the two alternatives after preconstruction activities have occurred. A standard of significance has 39 been established for assessing potential environmental impacts. In its implementation of the 40 Council on Environmental Quality's regulations on significance (40 CFR 1508.27), NRC staff 41 has assigned each impact one of the following three significance levels, as defined in NRC 42 43 (2003):

- SMALL. The environmental effects are not detectable or are so minor that they would neither destabilize nor noticeably alter any important attribute of the resource.
- MODERATE. The environmental effects are sufficient to noticeably alter but not destabilize important attributes of the resource.
- LARGE. The environmental effects are clearly noticeable and are sufficient to destabilize important attributes of the resource.
- 7 These impact levels are used in the summary and comparison of alternatives in Table 2-4.

## 8 2.4 Staff Recommendation Regarding the Proposed Action

9 After weighing the impacts of the proposed action in Chapter 4 and comparing the impacts of 10 the proposed action and the no-action alternative in Table 2-4, the NRC staff, in accordance 11 with 10 CFR 51.71(f), sets forth its preliminary NEPA recommendation regarding the proposed 12 action.

13 The NRC staff preliminarily recommends that, unless safety issues mandate otherwise, the

14 proposed license be issued to IIFP. The NRC staff has concluded that potential environmental

15 impacts are in all aspects SMALL or MODERATE, and application of the environmental

monitoring program described in Chapter 6 and the proposed IIFP mitigation measures
 discussed in Chapter 5 would eliminate or substantially lessen any potential adverse

discussed in Chapter 5 would eliminate or substantially lessen any potential adve
 environmental impacts associated with the proposed action.

19 The NRC staff has concluded that the overall benefits of the proposed IIFP facility outweigh the

- 20 SMALL or MODERATE negative environmental impacts, based on consideration of the 21 following:
- 22 The proposed IIFP facility would deconvert DUF<sub>6</sub> into depleted uranium oxides for • disposal. With the existing inventory of stockpiled depleted uranium as well as four new 23 commercial enrichment plants in the U.S. expected to be operating within the next few 24 25 years, there is a need to deconvert the quantity of DUF<sub>6</sub> that exists and would be produced at these enrichment facilities. Without a deconversion facility, DUF<sub>6</sub> would 26 27 continue to be stored, primarily at commercial uranium enrichment facilities in the United States. Although DUF<sub>6</sub> could be transferred to DOE for a fee, DOE's existing inventory 28 of  $DUF_6$  is not projected to be deconverted for 25 years. 29
- The potential environmental impacts from the proposed action are in most aspects
   SMALL with the exception of short term construction related air quality impacts and in
   some cases, beneficial.

### 33 2.5 References

(DNFSB, 1995) U.S. Defense Nuclear Facilities Safety Board. 1995. Integrity of Uranium
 Hexafluoride Cylinders. Technical Report DNFSB/TECH-4. May 5, 1995.

(DOE, undated) U.S. Department of Energy. Undated. Transporting DOE Uranium Oxide from
 Portsmouth Ohio, and Paducah Kentucky. Portsmouth/Paducah Project Office, Lexington, KY.
 ADAMS Accession No. ML110120583.

(DOE, 1999) U.S. Department of Energy. 1999. Final Programmatic Environmental Impact
 Statement for Alternative Strategies for the Long-term Management and Use of Depleted

- 1 Uranium Hexafluoride, DOE/EIA-0269. Office of Nuclear Energy, Science and Technology,
- 2 Washington D.C. April 1999. ADAMS Accession No. ML050180302.
- 3 (DOE, 2000) U.S. Department of Energy. 2000. Assessment of Preferred Depleted Uranium
   4 Disposal Forms. ORNL/TM-2000/161, Oak Ridge, TN. June 2000. ADAMS Accession No.
   5 ML060110351.
- (DOE, 2004a) U.S Department of Energy. 2004. Final Environmental Impact Statement for
   Construction and Operation of a Depleted Uranium Hexafluoride Conversion Facility at the
- Paducah, Kentucky Site, DOE/EIS-0359, Washington, D.C., June 2004. ADAMS Accession No.
  ML 050380331.
- 9 ME 030300331.
- 10 (DOE, 2004b) U.S. Department of Energy. 2004. Final Environmental Impact Statement for
- Construction and Operation of a Depleted Uranium Hexafluoride Conversion Facility at the
   Portsmouth, Ohio Site, DOE/EIS-0360, Washington, D.C., June 2004. ADAMS Accession No.
- 13 ML051030392.
- 14 (IIFP, 2009) International Isotopes Fluorine Products. 2009. Fluorine Extraction Process and
- 15 Depleted Uranium De-conversion Plant (FEP/DUP) Environmental Report, Revision A, ER-IFP-
- 16 001, Revision A. December 27, 2009. ADAMS Accession No. ML100120758.
- 17 (IIFP, 2011a) International Isotopes Fluorine Products, Inc. 2011. Fluorine Extraction Process
- and Depleted Uranium De-conversion Plant (FEP/DUP) Official Responses to Environmental
- 19 Report RAIs, Revision A. March 31, 2011. ADAMS Accession No. ML110970481.
- 20 (IIFP, 2011b) International Isotopes Fluorine Products, Inc. 2011. "Site Selection Information
- 21 for International Isotopes Fluorine Products, Incorporated (IIFP) Fluorine Extraction and
- Depleted Uranium Deconversion Facility near Hobbs in Lea County, New Mexico," E-mail,
   September 22, 2011. ADAMS Accession No. ML11265A322.
- (NRC, 2003) U.S. Nuclear Regulatory Commission. 2003. Environmental Review Guidance for
   Licensing Actions Associated with NMSS Programs. Final Report. NUREG 1748, Division of
   Waste Management, Washington, D.C. August 2003. ADAMS Accession No. ML032450279.
- (NRC, 2005a) U.S. Nuclear Regulatory Commission. 2005. In the matter of Louisiana Energy
   Services, L.P. (National Enrichment Facility), CLI-05-05, Memorandum and Order. Docket No.
   20.2402 Min. January 40, 2005. ADAMS: Associate Nat. MI 050400205.
- 29 70-3103-ML. January 18, 2005. ADAMS Accession No. ML050180295.
- 30 (NRC, 2005b) U.S. Nuclear Regulatory Commission. 2005. Environmental Impact Statement
- for the Proposed National Enrichment Facility in Lea County, New Mexico, NUREG-1790,
- Vol. 1. Washington, D.C. June 2005. Available at http://www.nrc.gov/reading-rm/doc-
- 33 collections/nuregs/staff/sr1790/vl/. ADAMS Accession No. ML051730238.

# 3.0 AFFECTED ENVIRONMENT

This chapter describes the existing regional and local environmental conditions at and near the proposed IIFP site before any preconstruction activities begin and prior to the proposed action. This chapter presents information on land use; historic and cultural resources; visual resources; climatology, meteorology, and air quality; geology, minerals and soils; water resources; ecological resources; socioeconomic resources; traffic and transportation; noise; and public and occupational health. The data and information presented here provide a baseline against which to assess impacts (Chapter 4) of the proposed action described in Chapter 2 of this draft EIS.

### 9 3.1 Site Location

1

10 The proposed IIFP site would occupy Section 27, in Township 18S, Range 36E of southeastern 11 New Mexico, in Lea County. The 259-ha (640-ac) site is approximately 22.5 kilometers (km) (14 miles [mi]) west of Hobbs, New Mexico, 27.4 km (17 mi) west of the Texas/New Mexico 12 13 border, and 362 km (225 mi) southeast of Albuquergue, New Mexico. The nearest population center is Hobbs, New Mexico, which had an estimated population of 30,838 in 2009 (USCB, 14 15 2010a). The nearest important permanent surface water is the Pecos River, approximately 146 km (91 mi) west of the site. The southern boundary of Section 27 is 1.6 km (1 mi) north of U.S. 16 17 Highway 62/180 (US 62/180) and the western boundary is NM 483. Figures 3-1 and 3-2 depict 18 the 80-km (50-mi) and 10-km (6-mi) radii surrounding the site, respectively, and are referred to 19 in subsequent analyses.

IIFP has set aside approximately 16 ha (40 ac) in the northeast quadrant of the proposed site for the deconversion facility (see Figure 2-2). The remainder of Section 27 would remain as undeveloped (IIFP, 2009). The facility's location was selected to avoid, to the extent possible, utility rights-of-way including overhead transmission lines and underground pipelines. The facility would be enclosed by a security fence with a surveillance road just inside the fence. See Section 2.1.3 for a list of the structures at the facility.

### 26 **3.2** Land Use

27 This section includes a description of land use on and near the proposed IIFP site, including a

description of offsite areas and the regional setting. For the purposes of this draft EIS, the

Region of Influence (ROI) for land use is defined as the area within a 10-km (6-mi) radius of the

center point of the proposed IIFP site (see Figure 3-2 for site location and nearby features withinthe ROI).

32 The proposed IIFP site is in Section 27, in Township 18S, Range 36E of southeastern New

33 Mexico, in Lea County, approximately 22.5 km (14 mi) west of Hobbs, New Mexico. Property

34 ownership in the county (which is approximately 1.1 million ha [2.8 million ac] in size) is

35 17 percent Federal ownership, 31 percent State ownership, and 52 percent private ownership.

36 The Federally owned land is primarily in the southwestern portion of the county, the State-

owned land is located throughout the central portion of the county, and the privately owned land

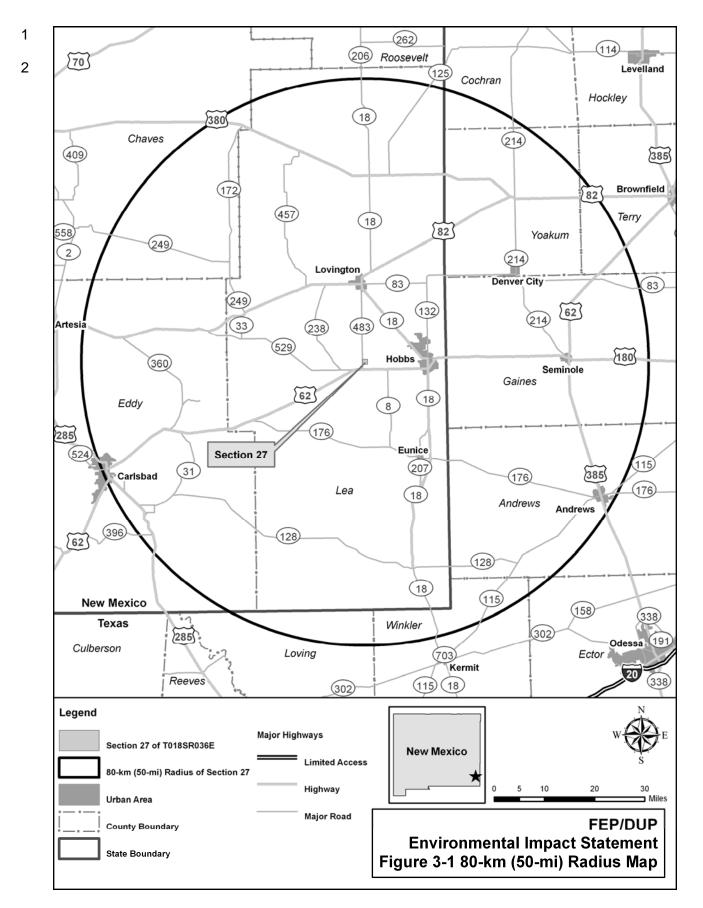
38 primarily extends from north to south in the county's eastern portion. Large tracts of land in Lea

39 County are privately owned by farmers, ranchers, and oil, gas, and mining companies.

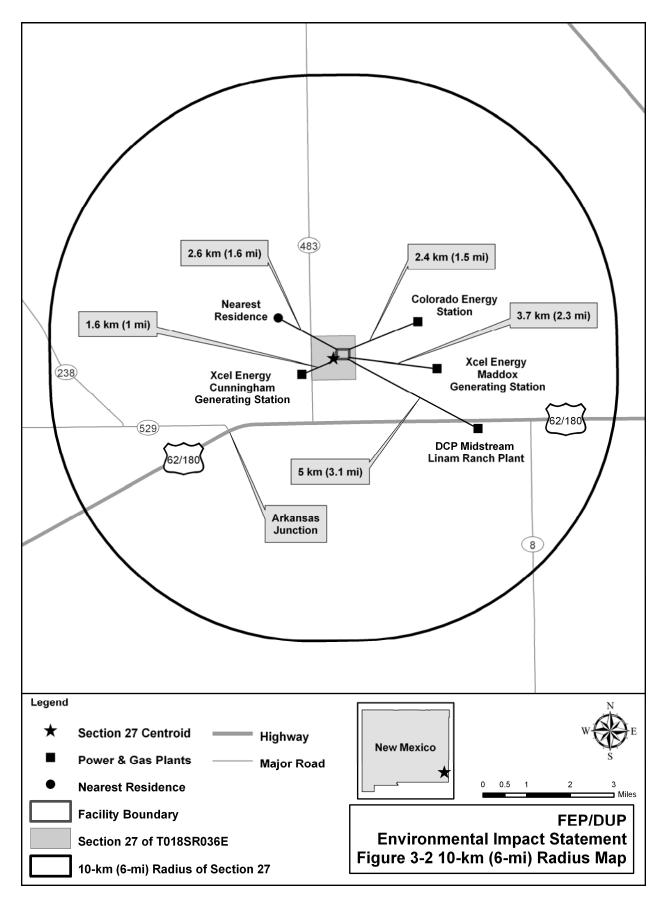
40 Urbanized areas near cities and towns include smaller tracts used for residential, municipal, and

commercial purposes. Approximately 93 percent of Lea County is used as range land for
 grazing and approximately 4 percent is used for crop farming. Urban areas and the roadway

3-1







system account for the county's remaining land use. Most of the land actively farmed in Lea
 County is irrigated (Leedshill-Herkenhoff et al., 2000).

The public roadways closest to the proposed IIFP site are US 62/180 running east-west and
NM 483 running north-south (Figure 3-2). These roadways mostly traverse open range land in
the ROI.

6 The proposed 259-ha (640-ac) IIFP site and the surrounding ROI are largely undeveloped. The 7 land has been used for cattle grazing and for gas and oil development (IIFP, 2009). There are 8 715 oil or gas wells within the 10-km (6-mi) ROI. Seven of these wells, all of which have been 9 abandoned, are within 1.6 km (1.0 mi) of the site (Oil and gas wells are discussed in more detail in Section 3.6.3). Both overhead and underground utilities, and their associated rights-of-way, 10 11 cross the site and the ROI. Several overhead transmission lines and underground gas/oil pipelines run generally east to west across the proposed IIFP site. Xcel Energy's Cunningham 12 13 Station, just west of Section 27, has four groundwater monitoring wells in Section 27 (see 14 Figures 3-2 and 3-14). Three other energy production facilities are within 10 km (6 mi) of the 15 proposed facility: the Colorado Energy Station (also known as the Hobbs Generating Station) is 16 2.4 km (1.5 mi) northeast of the proposed IIFP site; the Xcel Energy Maddox Generating Station 17 is 3.7 km (2.3 mi) east-southeast of the proposed site; and the DCP Midstream Linam Ranch 18 Plant is 5 km (3.1 mi) southeast of the proposed site (Figure 3-2).

19 The nearest residence is west-northwest of the site approximately 2.6 km (1.6 mi) from the

20 northern boundary of the site (Figure 3-2). There are no public recreational areas or National

21 Register of Historic Places (NRHP)-listed historic structures or properties within 10 km (6 mi) of

22 the proposed facility.

23 Other than the proposed IIFP facility (Phase 1 and Phase 2), there are no current developments

or proposed developments in the ROI. The proposed IIFP site is not subject to local or county zoning, land use planning, or associated review process requirements; and there are no

26 potential conflicts of land use plans, policies, or controls (Appendix A).

27 The State of New Mexico and Lea County have transferred ownership of the proposed 259-ha

28 (640-ac) site from the State and Lea County to IIFP. The transfer to IIFP was part of an

29 economic incentives package developed by the Economic Development Corporation of Lea

30 County. The land transfer was carried out in accordance with the *New Mexico Economic* 

31 Development Act.

32 See Section 3.6.4 for a discussion of farmland protection programs in New Mexico.

### 33 **3.3** Historic and Cultural Resources

34 This section includes a description of the potential and documented human habitation on and

35 near the proposed IIFP site, and a discussion of significant offsite historic resources and the

36 regional setting. The ROIs for historic and cultural resources are explained later in this section,

37 corresponding to Areas of Potential Effect (APEs), which vary for different resources that could

38 be directly or indirectly affected.

39 Southeastern New Mexico was settled by humans approximately 12,000 years ago. The

40 cultural sequence in the region includes six chronological periods: the Paleo-Indian period

41 (10,000 B.C. to 7,000 B.C.), the Archaic period (5,000 B.C. to A.D. 1000), the Formative period

42 (A.D. 900 to 1500), the Protohistoric/Spanish Colonial period (1541 to 1800), the Mexican

1 period (1828 to 1834), the Territorial period (1834 to 1912), and the Statehood period (1912 to 2 present) (NMHPD, 2001).

3 While archeological sites documenting occupation during all of these periods have been 4 identified in southeastern New Mexico, the proposed project site on the Llano Estacado is part 5 of a flat, arid plain without permanent or even intermittent water sources. While the Paleo-6 Indians used the Llano Estacado for hunting when the climate was less arid (prior to 6000 B.C.), 7 it was not hospitable to more extensive human occupation (Rothman and Holder, 1998). Archaeological resource records indicate prehistoric, protohistoric, and historic human 8 9 occupation in areas of southeastern New Mexico within the Llano Estacado only in areas with 10 reliable potable water, shelter, and food. Therefore, because there is no permanent water source near the site (see Section 3.7.2), the potential for archeological resources is low at the 11 12 IIFP site and any prehistoric, protohistoric, or historic activity would have been transient. Only isolated artifacts have been found in the vicinity of the proposed IIFP site (Daras, 2009). 13

## 14 3.3.1 Prehistoric Occupation

15 The initial prehistoric period in New Mexico, the Paleo-Indian period, is characterized by kill 16 sites, camp sites, butchering sites, and lithic guarries associated with small, nomadic groups 17 subsisting by the hunting of now-extinct large game animals such as mammoths and large 18 bison. The Paleo-Indian period is better represented in the southeastern guadrant of the State 19 than in any other area of New Mexico (Main, 1992). Several Paleo-Indian hunting sites have 20 been found on the Llano Estacado, although none have been found in the vicinity of the 21 proposed IIFP site (Daras, 2009). During the Archaic period, people became more sedentary 22 as a society, settling in small bands along major watercourses in response to drier conditions. 23 The vicinity of the proposed IIFP site, far from permanent watercourses, would have been 24 unattractive for hunting, gathering, or settlement (Rothman and Holder, 1998). During the 25 Formative (or Ceramic) period tribal groups became increasingly settled and concentrated within villages and base campsites. Formative period sites also were generally located near 26 27 permanent sources of water, and the proposed site's setting within the Llano Estacado - far from 28 watercourses - remained unsuitable for increasingly sedentary and growing populations 29 (Rothman and Holder, 1998). Therefore, the proposed IIFP site is not expected to yield 30 significant Formative period archaeological resources.

### 31 3.3.2 Historic Indian Tribes

32 By the early 1540s, when Spanish explorer Vasquez de Coronado arrived in New Mexico, the southeastern quadrant of the State was dominated by small hunter-gatherer groups and small 33 34 settlements along river valleys such as the Pecos (Rothman and Holder, 1998). The groups 35 occupying the region included the Suma, the Tigua, and the Jumano (Gerald, 1974; Kelley, 36 1986; Hickerson, 1994). In the nineteenth century, these groups were replaced by Apache and 37 Plains Indians, including the Kiowa and Comanche (Hickerson, 1994). Tribal testimony before 38 the U.S. Indian Claims Commission indicates that the proposed IIFP site lies west of a large 39 area used and/or or occupied by the Plains Apache, Comanche, and Kiowa; and east of a large 40 area used by the Mescalero Apache (ICC, 1979). However, the proposed IIFP site was not 41 known to be occupied, or known to have been used, other than for hunting, by tribes who 42 occupied lands to the east (Plains Apache, Comanche, and Kiowa) and west (Mescalero 43 Apache).

Today, the Mescalero Apache Reservation is approximately 190 km (118 mi) west of the
 proposed site, in northeast Otero County, New Mexico. The Kiowa, Plains Apache, and

Comanche reservations are in south central Oklahoma, approximately 570 km (354 mi) to the
northeast. A remnant group of the Tigua (Ysleta del Sur Pueblo) has traditional-use areas,
where activities such as hunting and gathering have traditionally occurred, in the general project
area, which includes large areas appropriate for traditional cultural uses throughout the region.

5 Therefore, the land containing the proposed IIFP site is not unique in providing traditional

6 cultural use opportunities for Native Americans.

### 7 **3.3.3** Historic Euro-American Exploration and Settlement

8 Historic Euro-American interests in the region began with Spanish exploration in the mid- to 9 late-sixteenth century during the Protohistoric/Spanish Colonial Period. There is no indication that any of the Spanish expeditions during the sixteenth and seventeenth centuries ventured 10 11 near the vicinity of the proposed project site, with almost all activity confined to the river valleys 12 of the Rio Grande and Pecos River (Rothman and Holder, 1998). The Llano Estacado region 13 was one of the last areas of New Mexico to be settled by Euro-Americans, because of the lack of surface water and semiarid climate. No settlement or significant activities took place in the 14 15 vicinity of the proposed site during the Mexican Period. In the 1810s and 1820s, sheep 16 ranchers, formerly concentrated west of and along the Rio Grande River, began to move into 17 the eastern plains and the Pecos Valley (Merlan, 2010), but would not likely have ventured into 18 the dry Llano Estacado region in the vicinity of the proposed site, and no archeological 19 resources from this period were found in the vicinity of the proposed IIFP site. 20 During the Territorial Period, some Texas cattle ranchers drove their herds through

During the Territorial Period, some Texas cattle ranchers drove their herds through
 southeastern New Mexico along the Goodnight-Loving Trail, which followed the Pecos River
 approximately 80 km (50 mi) west of the proposed site (Clampitt, 2008). Euro-American
 settlement in the area began in the late nineteenth and early twentieth centuries during the
 Territorial period, prior to New Mexico achieving statehood in 1912. After the American Civil
 War, homesteaders established ranches at Monument Springs, near Monument, New Mexico

26 (Anderson, Undated).

27 The Hat Ranch, established in 1890 and variously known as "Monument Springs" and the

"Monument Springs Ranch," was the largest ranch in the area. It operated on more than one
 million acres of purchased and leased public lands from Seminole, Texas westward to the

30 Pecos River, and northward to the vicinity of Tatum, New Mexico, including the area of the

31 proposed project. The ranch headquarters was established near Monument Springs, about

32 10 km (6 mi) south-southeast from the southern extent of the proposed IIFP site (Anderson,

33 Undated). As one of New Mexico's first large-scale cattle ranching operations, the Hat Ranch at

its peak in the early 1900s had 50,000 head of cattle, 500 saddle horses, 26 water wells, and
 several windmills and ranch houses (Anderson, Undated; NMMA, Undated), however, no

36 structures associated with the Hat Ranch have been documented on the IIFP site.

During the early Statehood Period, most of the land continued to serve as pasture for cattle
grazing. In the open-range tradition, no fences were used to demarcate property lines in Lea
County into the 1910s and 1920s (Merlan, 2010). The ranch continues operation today on
reduced acreage, and the headquarters remain at Monument Spring, where the ranch owners
reside (Hat Ranch, 2010). The Hat Ranch is not listed in or determined eligible for the NRHP,
but is listed on New Mexico's State list of historic resources (NMHPD, 2011).

### 1 3.3.4 Archaeological and Historic Resources at the Proposed IIFP Site

This section describes the historic and cultural resources in the vicinity of the proposed IIFP facility. Historic and cultural resources include archaeological sites, architectural resources (such as historic structures, objects, districts, or landscapes) and places of cultural importance to groups for maintaining their heritage. Cultural resources are nonrenewable; that is, once adversely altered, the information contained in cultural resources cannot be recovered.

7 The National Historic Preservation Act of 1966, as amended (NHPA), requires that all adverse 8 effects to National Register of Historic Places (NRHP)-listed and eligible historic and cultural 9 resources be considered during Federal undertakings, such as the NRC licensing activity for the proposed IIFP facility. The requirement to consider adverse effects to cultural resources takes 10 11 the form of a consultation process and/or mitigation. A resource is eligible for listing on the 12 NRHP if it meets at least one of the following four criteria (36 CFR 60.4): (1) association with an 13 historic person, (2) association with a historic event, (3) representation of the work of a master, or (4) potential to provide information on the history or prehistory of the United States. 14

15 Section 106 of the NHPA identifies the process for considering whether a project would affect

16 significant cultural resources, which are discussed in Chapter 4 of this draft EIS. The

17 archaeological APE for the Section 106 review for the proposed IIFP facility is the 16 ha (40 ac)

18 proposed facility site (Figure 2-2), the access road from NM 483, and an external parking lot

immediately outside the security fence surrounding the facility property all of which would be

20 directly affected by construction. The architectural resource APE includes the viewshed from

any NHRP-eligible historic resources which would include the proposed facility structures. The
 APE also considers the potential auditory or direct physical impacts of the project to historic

23 architectural resources. A distance of 10 km (6 mi) from the project site was determined to be

an appropriate APE, based on the height of the facility security fence and the facility buildings,

which would generally be less than 6 m (20 ft) high.

26 The Section 106 process requires consultation between the lead Federal agency and the State

27 Historic Preservation Office (SHPO), which is the custodian of information on cultural resources

for the State. The Section 106 process also requires that Federally recognized Native American

Tribes who have ancestral interest in the property be consulted to determine if resources

30 important to the Tribe are present (36 CFR 800.2(4)(c)(ii)).

31 Information on historic and archaeological resources at the proposed IIFP site was obtained by

32 a file review completed by the applicant's archaeological resources consultant at the Historic

33 Preservation Division of the New Mexico Office of Cultural Affairs on April 17, 2009, and from an

34 archaeological survey conducted by IIFP's archaeological consultant in response to the New

35 Mexico State Land Office for the proposed project in May 2009 (Daras, 2009).

36 According to the Archaeological Resource Management Records Section of the New Mexico

37 Office of Cultural Affairs, the proposed IIFP site had not been the focus of a cultural resource

38 survey, and no archaeological or historic architectural resources were identified at the proposed

39 site prior to the 2009 cultural resources survey (Daras, 2009) conducted by the applicant.

40 The New Mexico State Register of Cultural Resource Properties lists one historic resource

41 within 10 km (6 mi) of the proposed site. This is the cluster of stone ranch houses and

42 outbuildings that make up the Hat Ranch Headquarters (Site LA 43256, SR #162), which is

43 approximately 9.5 km (5.9 mi) from the southern boundary of the proposed site. As noted

44 earlier, the Hat Ranch Headquarters has not been listed in or determined eligible for the NRHP

1 (NMHPD, 2011); therefore, it is not an historic property subject to protection under Section 106

2 of the National Historic Preservation Act.

3 IIFP's archaeological consultant conducted a cultural resource survey in May 2009 on the entire 4 249-ha (640-ac) Section 27 tract. The survey was conducted according to New Mexico's 5 Cultural Properties and Historic Preservation, Standards for Survey and Inventory (NMHPD, 6 2005 and consisted of systematic surface pedestrian coverage at 15-m (49-ft) intervals. The 7 survey identified three isolated artifacts, but no archaeological sites. The isolated artifacts were 8 the distal end of a San Jose (Archaic period) chert projectile point, a gray quartzite 9 hammerstone, and three decolorized manganese glass vessel fragments. In accordance with 10 Section 18-6-5 of the New Mexico Cultural Properties Act, the archaeological consultant completed a "negative survey report" to describe the survey and record the isolated artifact 11 12 occurrences. The isolated occurrences were recorded, and the State Land Office and their contract archaeologists recommended no further archaeological studies or evaluations (Daras, 13 14 2009). The State Land Office cultural resources survey did not note the presence of any historic 15 structures or structural remains.

16 Consultation with Native American Tribes was undertaken using a list maintained by the New

17 Mexico (NM) SHPO. The NRC staff received three responses (Appendix B). On July 13, 2010, 18 the Ysleta del Sur Pueblo stated that the Pueblo believes the project will not adversely affect 19 traditional, religious, or culturally significant sites, but requested consultation should human 20 remains or artifacts regulated by the Native American Graves Protection and Repatriation Act 21 be discovered. On June 15, 2011, the Tribal Historic Preservation Officer for the Comanche 22 tribe noted that he had no comments on the project. On July 13, 2011, the Shawnee Tribe's 23 Tribal Historic Preservation Department concurred that no known historic properties would be 24 impacted by the project, but also requested consultation if archaeological materials are

25 encountered during construction or operation of the facility.

26 In a letter dated October 14, 2010, from David C. Eck, Trust Land Archaeologist, in the office of 27 the State of New Mexico Commissioner of Public Lands, to Jan Biella, New Mexico Historic 28 Preservation Division (Appendix B), the Commissioner's Office states that it "recommends a 29 finding of no effect/no cultural properties /no historic properties.... There are no documented 30 cultural properties within the Area of Potential Effect (APE) when considering direct effects. 31 Similarly, there are no registered cultural properties within the assumed, five-mile APE when considering indirect effects." The New Mexico State Historic Preservation Officer concurred 32 with this determination (Appendix B). 33

# 34 3.4 Visual Resources

This section includes a description of the visual setting on and near the proposed IIFP site. For the purposes of this draft EIS, the ROI for visual resources is defined as the area within a 10 km (6 mi) radius of the center point of the proposed IIFP site; accounting for the view of, and view from, the proposed facility.

The 259-ha (640-ac) site is flat and sparsely developed with a few irregularly spaced structures for natural gas and oil extraction, and overhead transmission lines. The proposed IIFP facility would be approximately 22.5 km (14 mi) west of the nearest population center, Hobbs, New Mexico, and would not be visible from Hobbs. As noted in Section 3.2, four energy industry facilities are less than 10-km (6-mi) of the proposed site, and three are visible from the site. The proposed IIFP site is 1.6 km (1 mi) north of US 62/180 and is bordered on the west by NM 483. 1 Although the proposed IIFP facility would be located near the center of the site, it is anticipated 2 that it would be visible from both roads.

No mountain ranges are in the site vicinity. The landscape of the site and vicinity is typical of a
 semi-arid climate and consists of caliche soils with Plains vegetation such as mesquite bushes
 and native prairie grasses.

As noted in Section 3.2, no recreational areas are within 10 km (6 mi) of the site. The closest recreation facilities are golf courses 12 km (7.5 mi) east and northeast (Hobbs Country Club, 2010; Ocotillo Park Golf Course, 2010), and a motorsports park, also 12 km (7.5 mi) northeast (Hobbs Motorsport Park, 2010). These recreational facilities are not within the visual resources ROI of the site. The nearest residence is approximately 2.6 km (1.6 mi) northwest of the site boundary. A State-listed historic site, Monument Springs, is approximately 10 km (6 mi) southeast of the site.

13 IIFP assessed the scenic quality of the proposed IIFP site using the U.S. Bureau of Land

14 Management (BLM) visual resource inventory process (BLM, 2007). A visual rating is

15 determined by evaluating potential impacts of a proposed project on the surrounding area.

16 Classes range from Classes I and II (most valued), through Class III (moderate value), to Class

17 IV (least valued). Based on the visual resource inventory, the proposed IIFP site was

18 determined to be in Class IV (IIFP, 2009). This rating means that the level of change to the 19 characteristic landscape can be high, and allows for the greatest level of landscape

characteristic landscape can be high, and allows for the greatest level of landscapemodification.

## 21 **3.5 Climatology, Meteorology, and Air Quality**

### 22 3.5.1 Climatology

The climate in the region of the proposed IIFP site is semi-arid with mild temperatures, low precipitation and humidity, and a high evaporation rate. The weather is often dominated in the winter by high-pressure systems in the central part of the U.S. and low-pressure systems in north-central Mexico. The region is typically affected by low-pressure systems located over

27 Arizona in the summer (WRCC, 2010).

28 The mean monthly temperature over the last 98 years has ranged from 5.7°C (42.2°F) in

29 January to 26.8°C (80.2°F) in July. July is the hottest month with an average maximum of

30 34.3°C (93.9°F) and an average minimum of 19.2°C (66.6°F). January is the coldest month with

- an average minimum of -2.3°C (27.9°F) and an average maximum of 13.6°C (56.4°F) (WRCC,
- 32 2010).
- 33 The average annual total rainfall in Hobbs, New Mexico, is 40.54 cm (15.96 in). Average

monthly rainfall ranges from 1.14 cm (0.45 in) in January to 6.58 cm (2.59 in) in September.

35 The mean annual snowfall in Hobbs is 12.7 cm (5.01 in) (WRCC, 2010).

36 Thunderstorms occur in Lea County throughout the year, though they are most common in the

37 spring and summer, and occasionally include hail. Thunderstorms occur on average 36 days

38 per year. Summer rains fall almost entirely during brief, but frequently intense, thunderstorms.

Rain showers and thunderstorms from June through September account for more than half the

40 annual precipitation. The general southeasterly circulation towards the Gulf of Mexico brings

moisture from the Pacific into New Mexico, and strong surface heating, combined with lifting as
 the air moves over higher terrain, causes air currents and condensation. As storms move inland

- 1 from the Pacific Coast, much of the moisture is precipitated over the coastal and inland
- 2 mountain ranges of California, Nevada, Arizona, and Utah. Much of the remaining moisture falls
- 3 on the western slope of the Continental Divide, which is west of the proposed site, and over
- 4 northern and high-central mountain ranges. Winter is the driest season in eastern New Mexico.
- 5 On average, nine tornadoes are reported per year in New Mexico. Ninety-two tornadoes were
- 6 reported in Lea County from January 1950 to May 2010. There has only been one tornado
- 7 reported in Hobbs, New Mexico, in May 1997 (NCDC, 2010).
- 8 Wind speeds in New Mexico are usually moderate, although relatively strong winds often
- 9 accompany occasional weather fronts during late winter and spring and sometimes occur just in
- 10 advance of thunderstorms. Frontal winds may exceed 48.3 kilometers per hour (km/hr)
- 11 (30 miles per hour [mph]) for several hours and reach peak speeds of more than 80.5 km/hr
- 12 (50 mph) (WRCC, 2010). Winds are generally stronger in the eastern plains, to the north of the
- proposed facility, than in other parts of the state. Winds are generally from the southeast in
- summer and from the west in winter, but local surface wind directions will vary greatly because
- 15 of local topography and mountain and valley breezes (WRCC, 2010).
- 16 Blowing sand may occur occasionally in the area due to the combination of strong winds, sparse
- 17 vegetation, and the semi-arid climate. High winds associated with thunderstorms are frequently
- 18 a source of localized blowing dust. Dust storms that cover an extensive region are rare; and
- 19 those that reduce visibility to less than 1.6 km (1 mi) occur only with the strongest pressure
- 20 gradients such as those associated with intense extra-tropical cyclones which occasionally form
- 21 in the area during winter and early spring (DOE, 2006).

### 22 3.5.2 Greenhouse Gases

- 23 Greenhouse gases (GHGs) include those gases, such as carbon dioxide ( $CO_2$ ), water vapor, 24 nitrous oxide (N<sub>2</sub>O), methane (CH<sub>4</sub>), hydrofluorocarbons (HFCs), perfluorocarbons (PFCs), and sulfur hexafluoride (SF<sub>6</sub>), that are transparent to solar (short-wave) radiation but opaque to long 25 wave (infrared) radiation from the earth's surface. The net effect over time is a trapping of 26 27 absorbed radiation and a tendency to warm the planet's surface and the boundary layer of the earth's atmosphere, which constitute the "greenhouse effect" (IPCC, 2007). Some direct GHGs<sup>1</sup> 28 (CO<sub>2</sub>, CH<sub>4</sub>, and N<sub>2</sub>O) are both naturally occurring and the product of industrial activities, while 29 30 others, such as the hydrofluorocarbons, are man-made and are present in the atmosphere 31 exclusively due to human activities. Each GHG has a different radiative forcing potential, which 32 is defined as the gas' ability to affect a change in climatic conditions in the troposphere<sup>2</sup> (IPCC, 33 2007). The radiative efficiency of a GHG is directly related to its concentration in the
- 34 atmosphere.
- 35 As a way to compare the radiative forcing potentials of various GHGs without directly calculating
- 36 changes in their atmospheric concentrations, an index known as the Global Warming Potential
- 37 (GWP) (IPCC, 2007) has been established with  $CO_2$  as the reference point<sup>3</sup>. GWPs are
- 38 calculated as the ratio of the radiative forcing that would result from the emission of 1 kg

<sup>&</sup>lt;sup>1</sup> Direct GHGs are those gases that can directly affect global warming once they are released into the atmosphere.

<sup>&</sup>lt;sup>2</sup> Radiative forcing potential is expressed as the amount of thermal energy [in watts] trapped by the gas per square meter of the earth's surface.

<sup>&</sup>lt;sup>3</sup> Water vapor is the most abundant and most dominant greenhouse gas in the atmosphere. However, it is neither long-lived nor well mixed in the atmosphere, varying from 0 to 2 percent.  $CO_2$  is the most abundant of GHGs released to the atmosphere after water vapor.

(2.2 lbs) of a GHG to that which would result from the emission of 1 kg (2.2 lbs) of  $CO_2$  over a 1 2 fixed period of time. GWPs represent the combined effect of the amount of time each GHG 3 remains in the atmosphere and its ability to absorb outgoing thermal infrared radiation. As the reference point in this index, CO<sub>2</sub> has a GWP of 1. On the basis of a 100-year time horizon, 4 5 GWPs for other key GHGs are as follows: 21 for CH<sub>4</sub>, 310 for N<sub>2</sub>O, 11,700 for HFC-23, and 6 23,900 for SF<sub>6</sub> (IPCC, 2007). Indirect GHGs, carbon monoxide (CO), nitrogen oxides (NO<sub>x</sub>)<sup>4</sup>, 7 nonmethane volatile organic compounds (NMVOCs), and sulfur dioxide (SO<sub>2</sub>), indirectly affect 8 terrestrial solar radiation absorption by influencing the formation and destruction of tropospheric 9 and stratospheric ozone or, in the case of  $SO_2$ , by affecting the absorptive characteristics of the 10 atmosphere.

# 11 **3.5.2.1** Greenhouse Gas Emissions and Sinks in the United States

12 The U.S. Environmental Protection Agency (EPA) is responsible for preparation and 13 maintenance of the official U.S. Inventory of Greenhouse Gas Emissions and Sinks to comply with existing commitments under the United Nations Framework Convention on Climate 14 15 Change. GHG sinks are those activities or processes that can remove GHGs from the atmosphere. GHG emissions<sup>5</sup> are reported in sectors, using the GWPs established in the 16 17 Second Assessment Report of the Intergovernmental Panel on Climate Change (IPCC)<sup>6</sup>. Site 18 preparation, construction, operation, and decommissioning of the proposed IIFP facility would 19 result in the release of GHGs as a result of the same human activities that were identified by EPA as the sources of GHGs in the U.S. Inventory. Results of the most recent report on the 20 21 U.S. Inventory of GHG Emissions and Sinks (EPA, 2010a) for direct GHGs that are most 22 relevant to the proposed IIFP facility include:

- The primary GHG emitted by human activities in the U.S. was CO<sub>2</sub>, representing approximately 85.1 percent of the total GHG emissions.
- In 2008, total U.S. GHG emissions were 6,957 teragrams of CO<sub>2</sub> equivalent (Tg CO<sub>2</sub>
   Eq), an increase of 14 percent from 1990.
- Overall emissions of GHGs fell 2.9 percent from 2007 to 2008.
- CO<sub>2</sub> emissions for 2008 were 5,921.2 Tg CO<sub>2</sub> Eq, of which 5,572.8 was the result of the combustion of fossil fuel primarily related to electricity generation (2,363.5), transportation (1,785.3), industrial applications (819.3), residential heating (342.7), and commercial applications (219.5) (this considers only fossil fuel emissions in the 50 U.S. states, not the U.S. territories).
- Fifty-three percent of the CO<sub>2</sub> emissions related to transportation were the result of
   consumption of gasoline in privately owned vehicles; the remainder was from
   combustion of fuels in diesel trucks and aircraft.
- $\begin{array}{ccc} & & & \\ &$

<sup>&</sup>lt;sup>4</sup> NO<sub>x</sub> represents all thermodynamically stable oxides of nitrogen, excluding nitrous oxide (N<sub>2</sub>O). <sup>5</sup> In keeping with the GWP convention that names CO<sub>2</sub> as the reference gas, assigning it a GWP of 1, GWPs of other direct GHGs are expressed as equivalents (Eq.) of CO<sub>2</sub>, as teragrams (Tg) of CO<sub>2</sub> equivalent (Tg CO<sub>2</sub> Eq.). One Tg is equal to  $10^{12}$  grams, or one million metric tons (1.102 million tons). <sup>6</sup> IPCC assessment reports are a compilation of separate reports of the various working groups that are established by the Panel. IPCC periodically updates assessment reports to incorporate newly established data, including revisions to GWPs and radiative forcing potentials of GHGs.

1	<ul> <li>Emission of N<sub>2</sub>O in 2008 as a result of combustion of fossil fuels in mobile sources was</li></ul>
2	26.1 Tg CO <sub>2</sub> Eq.
3	<ul> <li>Emission of HFCs (released from equipment) in 2008 was 113 Tg CO<sub>2</sub> Eq.</li> </ul>
4	<ul> <li>Emission of SF<sub>6</sub> in 2008 as a result of electrical transmission and distribution<sup>7</sup> was</li></ul>
5	13.1 Tg CO <sub>2</sub> Eq.
6	<ul> <li>The primary GHG sinks functional in 2008 included carbon sequestration in forests,</li></ul>
7	trees in urban areas, agricultural soils, and landfilled yard trimmings and food scraps, all
8	of which, in aggregate, offset 13.5 percent of the total GHG emissions in 2008.
9	The most significant emissions of indirect GHGs in 2008 included:
10	<ul> <li>13,578 Tg CO<sub>2</sub> Eq. of NOx, primarily from mobile fossil fuel combustion (7,441),</li></ul>
11	stationary fuel combustion (5,148), and industrial processes (520).
12 13	• $60,739$ Tg CO <sub>2</sub> Eq. of CO, primarily from mobile fossil fuel combustion (51,533), stationary fossil fuel combustion (4,792), and industrial processes (1,682).
14	<ul> <li>13,254 Tg CO<sub>2</sub> Eq. of NMVOCs, primarily from mobile fossil fuel combustion</li></ul>
15	(5,447), solvent use (3,834), industrial processes (1,804), and stationary fossil
16	fuel combustion (1,321).
17	<ul> <li>10,368 Tg CO<sub>2</sub> Eq. of SO<sub>2</sub>, primarily from stationary fossil fuel combustion</li></ul>
18	(8,891), industrial processes (795), and mobile fossil fuel combustion (472).
19	As noted above, consumption of fossil fuels for electricity generation represents the single

As noted above, consumption of fossil fuels for electricity generation represents the single 19 20 greatest source of CO<sub>2</sub> emissions in 2008 (2,363.5 Tg CO<sub>2</sub> Eq.). The total gross GHG 21 emissions in the United States from all sectors (transportation, industrial, residential, and commercial) in 2008 were 6,957 Tg CO<sub>2</sub> Eq. Net emissions (considering all emissions and 22 23

sinks) were 6,016.4 Tg  $CO_2$  Eq.

### 24 3.5.2.2 **Greenhouse Gas Emissions and Sinks in New Mexico**

25 A review of statewide emissions of GHGs can inform an understanding of the impact anticipated GHG emissions from the proposed IIFP facility would have in a regional context. Among the 26 United States, New Mexico ranks 35th with respect to GHGs emissions and 35th in population, 27 28 based on 2003 data (CRS, 2007). The Center for Climate Strategies<sup>8</sup>, published a report in November 2006 on New Mexico's Greenhouse Gas Inventory and Reference Case Projections 29 30 for the period 1990–2020 (CCS, 2006). Table 3-1 shows New Mexico GHG emissions by sector. Table 3-2 compares the most recent GHG inventories by sector in New Mexico with the 31 32 United States as a whole in calendar year 2000.

<sup>&</sup>lt;sup>7</sup> SF<sub>6</sub> is a gas at standard conditions and is used as a dielectric medium in high-voltage electrical equipment.

<sup>&</sup>lt;sup>1</sup> SF<sub>6</sub> is a gas at standard conditions and is used as a dielectric medium in high-voltage electrical equipment.

on established in 2004 to assist in climate policy development at the Federal and State levels.

<sup>&</sup>lt;sup>8</sup> The Center for Climate Strategies is a public-purpose, nonprofit, nonpartisan 501(c)(3) partnership organization established in 2004 to assist in climate policy development at the Federal and State levels.

	Carbon Dioxide Equivalents (million metric tons)			
Sector	1990 <sup>1</sup>	2000 <sup>1</sup>	2010 <sup>2</sup>	2020 <sup>2</sup>
Electricity Production	29.5	33.2	33.3	38.8
Coal	28.0	30.7	30.4	35.5
Natural Gas	1.4	2.5	2.9	3.2
Oil	0.0	0.0	0.0	0.0
Residential/Commercial/Non-Fossil Industrial (RCI)	7.0	7.3	8.5	9.9
Coal	0.1	0.2	0.2	0.2
Natural Gas	3.8	4.6	4.5	5.4
Oil	3.1	2.5	3.8	4.3
Wood (CH <sub>4</sub> and N <sub>2</sub> O)	0.0	0.0	0.0	0.0
Transportation	11.0	14.2	17.6	22.3
On-road Gasoline	7.2	8.7	10.2	12.2
On-road Diesel	2.5	4.2	5.6	7.9
Natural Gas, LPG, Other	0.1	0.1	0.1	0.1
Jet Fuel and Aviation Gasoline	1.2	1.2	1.6	2.0
Fossil Fuel Industry	15.2	19.5	20.3	20.7
Natural Gas Industry	12.7	17.0	17.3	17.7
Oil Industry	2.3	2.3	2.3	2.3
Coal Mining (Methane)	0.2	0.2	0.7	0.7
Industrial Processes <sup>3</sup>	0.5	1.5	2.0	2.8
ODS Substitutes	0.0	0.5	1.3	2.3
PFCs in Semi-conductor Ind.	0.1	0.5	0.2	0.1
SF <sub>6</sub> from Electric Utilities	0.2	0.1	0.1	0.0
Cement & Other Industry	0.2	0.4	0.4	0.4
Waste Management	0.8	1.2	1.4	1.2
Solid Waste Management	0.6	1.0	1.1	0.9
Wastewater Management	0.2	0.2	0.3	0.3
Agriculture	4.5	6.0	6.4	6.7
Manure Management & Enteric Ferment (CH <sub>4</sub> )	2.3	3.5	4.1	4.4
Agricultural Soils (N <sub>2</sub> O)	2.2	2.4	2.3	2.3
Total Gross Emissions	68.5	82.9	89.4	102.4
Forestry and Land Use	-20.9	-20.9	-20.9	-20.9
Net Emissions (incl. forestry)	47.6	62.0	68.5	81.5

### Table 3-1. New Mexico GHG Emissions, by Sector 1

23456

Source: CCS, 2006 <sup>1</sup> Historical estimates <sup>2</sup> Projected estimates <sup>3</sup> The proposed facility would be classified in the Industrial Processes sector.

Sector	Percent of State Total GHG Emissions <sup>2</sup>	Percent of U.S. GHG Emissions <sup>2</sup>	
Electricity	40	32	
Fossil fuel industry (CH <sub>4</sub> )	23	3	
Transportation	17	26	
Agriculture	7	7	
Residential/commercial fuel use	5	9	
Non-Fossil Industrial fuel use	4	14	
Waste	2	4	
Industrial processes	2	5	

### Comparison of New Mexico vs. U.S. GHG Emissions (Percent) by Sector<sup>1</sup> 1 Table 3-2.

Source: CCS, 2006

All data, calendar year 2000

23456 <sup>2</sup> As shown in Table 3-1, total net  $CO_2$  emissions for New Mexico for the year 2000 were 62 million metric tons (68 million tons) of CO<sub>2</sub> equivalents. For the United States for that same year, total net CO<sub>2</sub> emissions were 5,977 million metric tons (6,588 million tons) (EPA, 2010a)

7

8 In March 2010, the NMED published the Inventory of New Mexico Greenhouse Gas Emissions:

9 2000-2007 which presented estimates of historical New Mexico anthropogenic GHG emissions.

10 This information was compiled to support efforts to address anthropogenic climate change.

11 including those of the Climate Change Action Implementation Team, which was created by

12 Executive Order 2006-69 - New Mexico Climate Change Action. As reported in the inventory,

13 after a 3 percent annual GHG emissions growth rate experienced from 1990 to 2000, the total

14 (gross) direct emissions in New Mexico remained essentially level from 2000 to 2007 despite a

15 6.7 percent growth in New Mexico's population over that period (NMED, 2010a).

### 16 3.5.2.3 Projected Impacts from Construction and Operation of the Proposed IIFP 17 Facility on Carbon Dioxide and Other Greenhouse Gases

18 Site preparation, construction, operation, and decommissioning of the proposed IIFP facility can

19 be expected to result in emissions of  $CO_2$  and other GHGs through various mechanisms,

20 primarily from combustion of fossil fuels in both mobile and stationary sources. Individual

21 contributions of construction and operations are discussed in Chapter 4. Transportation

22 volumes used in the following sections were established in Section 4.1.2.9 and are applied here 23 without modification.

### 24 3.5.3 Meteorology

25 The closest National Climatic Data Center Cooperative Network weather station to the IIFP site

26 with the longest length of service is the Hobbs weather station, at the Hobbs Regional Airport,

27 approximately 13 km (8 mi) east of the proposed site, which has been in service since 1912. The most recent data available for the Hobbs weather station from the Western Regional 28

29 Climate Center are from July 2010.

30 Table 3-3 presents a summary of temperatures from the Hobbs weather station from 1912 to

31 2010. July, on average, is the hottest month and January is the coldest month. The highest

temperature measured over the period of record, 45.6°C) (114°F), occurred in June 1998. The 32

lowest temperature measured, -21.7°C (-7°F), occurred in January 1962. 33

Table 5-5.	Monthly Temperature in Hobbs, New Mexico, 1912 to 2010						
	Monthly Averages			Daily Extremes			
Month	Maximum	Minimum	Mean	High	Date	Low	Date
January	13.6°C (56.4°F)	-2.3°C (27.9°F)	5.7°C (42.2°F)	28.3°C (83°F)	1/11/1953	-21.7°C (-7°F)	1/11/1962
February	16.6°C (61.8°F)	0.0°C (32.0°F)	8.3°C (46.9°F)	30.6°C (87°F)	2/12/1962	-18.9°C (-2°F)	2/2/1985
March	20.6°C (69.1°F)	3.1°C (37.5°F)	11.8° (53.3°F)	35.0°C (95°F)	3/27/1971	-17.2°C (1°F)	3/2/1922
April	25.4°C (77.8°F)	7.9°C (46.3°F)	16.7°C (62.1°F)	36.7°C (98°F)	4/30/1928	-7.8°C (18°F)	4/4/1920
May	29.8°C (85.6°F)	12.9°C (55.3°F)	21.3°C (70.4°F)	41.7°C (107°F)	5/30/1951	1.1°C (34°F)	5/2/1916
June	33.9°C (93.0°F)	17.5°C (63.5°F)	25.7°C (78.2°F)	45.6°C (114°F)	6/27/1998	4.4°C (40°F)	6/3/1919
July	34.4°C (93.9°F)	19.2°C (66.6°)	26.8°C (80.2°F)	43.3°C (110°F)	7/15/1958	10.0°C (50°F)	7/1/1927
August	33.4°C (92.2°F)	18.7°C (65.6°F)	26.1°C (78.9°F)	41.7°C (107°F)	8/9/1952	8.3°C (47°)	8/29/1916
September	29.9°C (85.8°F)	15.2°C (59.3°F)	22.5°C (72.5°F)	40.6°C (105°F)	9/5/1948	1.1°C (34°F)	9/23/1948
October	25.0°C (77.0°F)	9.1°C (48.4°F)	17.1°C (62.7°F)	36.7°C (98°F)	10/3/2000	-11.1°C (12°F)	10/29/1917
November	18.4°C (65.2°F)	2.7°C (36.8°F)	10.6°C (51.0°F)	31.1°C (88°F)	11/1/1952	-15.6°C (4°F)	11/29/1976
December	14.3°C (57.7°F)	-1.4°C (29.4°F)	6.5°C (43.7°F)	28.9°C (84°F)	12/9/1922	-18.3°C (-1°F)	12/24/1983

1 Table 3-3. Monthly Temperature in Hobbs, New Mexico, 1912 to 2010

Source: WRCC, 2010

2

3 Table 3-4 summarizes precipitation at the Hobbs weather station from 1912 to 2010.

4 September, on average, is the wettest month, while January and February receive the least

5 precipitation. The one-day maximum rainfall of 19.05 cm (7.5 in) occurred in September, 1995.

6 The NRC staff prepared an EIS for the National Enrichment Facility in Eunice, New Mexico

7 (NRC, 2005). The NRC staff examined climatology data from four weather stations in the area:

8 Eunice, New Mexico; Hobbs, New Mexico; Midland-Odessa, Texas; and Roswell, New Mexico.

9 Table 3-5 describes these weather stations' locations relative to the proposed IIFP site, and the

10 historic records available for each station.

11 The data presented in the National Enrichment Facility EIS indicate that the general wind

12 patterns for Midland-Odessa, Hobbs, and Eunice were similar (NRC, 2005). Roswell data

13 appeared to have a stronger northerly and westerly component.

14 Midland-Odessa and Hobbs had comparable climate data based on a comparative analysis of

15 meteorological data at the four weather stations nearest the proposed IIFP site (Table 3-5).

16

<u>\_</u>

	•	-	llofaird						Cnowfoll	
	-		Raima							
Month	Mean	High	Year	Low	Year	1-Day Maximum	aximum	Mean	High	Year
January	1.14 cm (0.45 in)	7.52 cm (2.96 in)	1949	0.00	1924	3.07 cm (1.21 in)	1/11/49	3.30 cm (1.3 in)	31.75 cm (12.5 in)	1983
February	1.19 cm (0.47 in)	6.22 cm (2.45 in)	2010	00.0	1917	5.08 cm (2.0 in)	4/10	2.79 cm (1.1 in)	36.32 cm (14.3 in)	1973
March	1.42 cm (0.56 in)	7.57 cm (2.98 in)	2000	0.00	1918	5.08 cm (2.00 in)	3/20/02	1.27 cm (0.5 in)	25.40 cm (10.0 in)	1958
April	2.01 cm (0.79 in)	13.13 cm (5.17 in)	1922	00.0	1917	4.75 cm (1.87 in)	4/20/26	0.51 cm (0.2 in)	22.86 cm (9.0 in)	1983
May	5.05 cm (1.99 in)	35.13 cm (13.83 in)	1992	0.00	1938	13.21 cm (5.20 in)	5/22/92	0.0	0.0	1913
June	4.78 cm (1.88 in)	23.62 cm (9.30 in)	1921	0.00	1924	11.23 cm (4.42 in)	6/7/18	0.0	0.0	1913
July	5.38 cm (2.12 in)	23.90 cm (9.41 in)	1988	0.00	1954	11.35 cm (4.47 in)	7/19/88	0.0	0.0	1913
August	6.12 cm (2.41 in)	23.29 cm (9.17 in)	1920	0.10 cm (0.04 in)	1938	11.30 cm (4.45 in)	8/9/84	0.0	0.0	1913
September	6.58 cm (2.59 in)	32.99 cm (12.99 in)	1995	00.0	1939	19.05 cm (7.50 in)	9/15/95	0.0	0.0	1913
October	4.01 cm (1.58 in)	20.70 cm (8.15 in)	1985	0.00	1917	14.22 cm (5.60 in)	10/9/85	0.25 cm (0.1 in)	11.43 cm (4.5 in)	1976
November	1.42 cm (0.56 in)	11.00 cm (4.33 in)	1978	0.00	1915	9.65 cm (3.80 in)	11/4/78	1.52 cm (0.6 in)	41.91 cm (16.5 in)	1980
December	1.42 cm (0.56 in)	12.90 cm (5.08 in)	1986	0.00	1917	4.72 cm (1.86 in)	12/21/42	2.54 cm (1.0 in)	24.13 cm (9.5 in)	1986
Annual	40.54 cm (15.96 in)	81.76 cm (32.19 in)	1941	13.41 cm (5.28 in)	1917	19.05 cm (7.50 in)	9/15/95	12.7 cm (5.0 in)	68.83 cm (27.1 in)	1980
Source: WRCC, 2010	2010									

3-16

Station	Distances and Direction from Proposed Site	Length of Record (years) <sup>1</sup>	Station Elevation
Eunice, New Mexico	34 km (21 mi) south of site	1 (1993)	1,050 m (3,445 ft)
Hobbs, New Mexico	13 km (8 mi) east of site	16 (1982-1997)	1,115 m (3,658 ft)
Midland-Odessa, Texas	138 km (86 mi) southeast of site	16 (1982-1997)	872 m (2,861 ft)
Roswell, New Mexico	129 km (80 mi) northwest of site	16 (1982-1997)	1,118 m (3,668 ft)

1 Table 3-5. Weather Stations Located Near the Proposed IIFP Site

Source: NRC, 2005 and WRCC, 2010

<sup>1</sup> Years of compiled data for climatology analysis.

2

3 Because Midland-Odessa was a first-order weather station with data completeness exceeding 4 EPA requirements. NRC staff used the data from the Midland-Odessa weather station for its 5 dispersion modeling for the National Enrichment Facility EIS. Hourly meteorological 6 observations at Midland-Odessa were used to generate wind rose plots. Monthly wind speeds 7 and prevailing wind directions at Midland-Odessa for the years 1987 to 1991 are presented in Figure 3-3. The annual mean wind speed was 17.7 km/hr (11 mph) and the prevailing wind 8 9 direction was 180 degrees with respect to north. The maximum 5-second wind speed was 10 112.7 km/hr (70 mph) (NRC, 2005). At Hobbs, the average wind speed varied from 16.1 km/hr (10.0 mph) for the month of August to 21.6 km/hr (13.4 mph) for the month of April. The annual 11 12 average wind speed recorded at Hobbs was 18.3 km/hr (11.4 mph). The prevailing wind 13 direction was out of the north blowing to the south.

# 14 3.5.4 Air Quality

# 15 3.5.4.1 Regulatory Setting

16 3.5.4.1.1 Criteria Pollutants

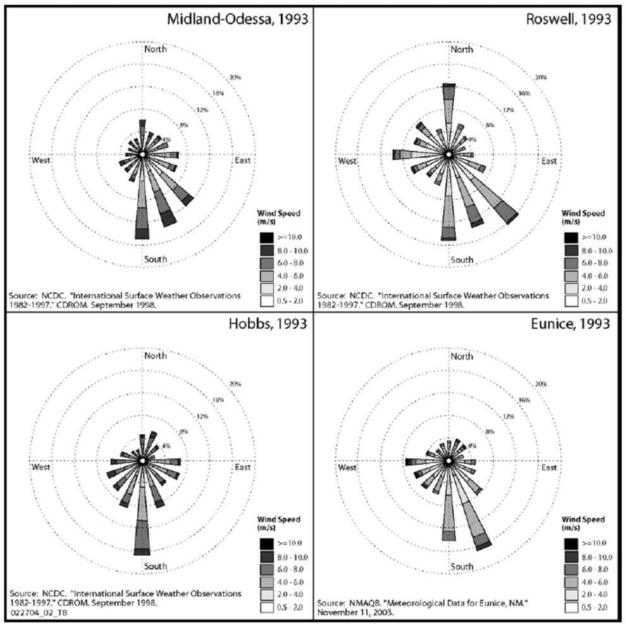
17 Under the Clean Air Act, the EPA has established National Ambient Air Quality Standards 18 (NAAQS) that specify the maximum concentrations for seven criteria air pollutants; CO. particulate matter with aerodynamic diameters of 10 microns or less ( $PM_{10}$ ), particulate matter 19 20 with aerodynamic diameters of 2.5 microns or less (PM<sub>2.5</sub>), ozone, SO<sub>2</sub>, lead, and NO<sub>2</sub>. New 21 Mexico also has ambient air quality standards in place (New Mexico Ambient Air Quality 22 Standards [NMAAQS]), which are equal to or more stringent than the NAAQS. NMAAQS are 23 enforced by New Mexico, and allowed under the Clean Air Act by EPA. Table 3-6 lists the 24 Federal and Mew Mexico Ambient Air Quality Standards. Areas with air quality as good as or 25 better than the standards are designated as "attainment areas." Areas with air quality that is 26 worse than the standards are designated as "non-attainment areas." Areas that were 27 designated non-attainment and subsequently re-designated as attainment due to meeting the 28 standards are termed "maintenance areas." States with maintenance areas are required to 29 develop an air quality maintenance plan as an element of the State Implementation Plan.

30 The EPA divided the nation into 247 Air Quality Control Regions (AQCRs) based on a number

of factors that influence regional air quality including climate and meteorology, topography,

32 vegetation, land use patterns, population characteristics, and growth projections. Lea County is

in the Pecos-Permian Basin Intrastate AQCR (40 CFR 81.242) and is in attainment for all of the NAAQS, as is the rest of the Pecos-Permian Basin Intrastate AQCR (40 CFR 81.332). The



Source: NRC, 2005

closest non-attainment areas are in the El Paso-Las Cruces-Alamogordo Interstate AQCR

6 (40 CFR 81.82), approximately 314 km (195 mi) southwest of the proposed IIFP facility. The 7

Anthony area in Doña Ana County, New Mexico and the city of El Paso in El Paso County,

8 Texas are designated as moderate non-attainment areas under the PM<sub>10</sub> NAAQS

9 (40 CFR 81.332 and 40 CFR 81.344).

#### 1 3.5.4.1.2 Hazardous Air Pollutants

- 2 Provisions of the Clean Air Act as amended required EPA to establish technology-based
- standards for Hazardous Air Pollutants (HAP). Under Federal law, HAPs are those air 3
- 4 pollutants listed in Section 112 of the Clean Air Act for which no NAAQS have been established.

Pollutant	Averaging Period	NAAQS	NMAAQS
CO	8-hour	9 ppm	8.7 ppm
		(10 mg/m <sup>3</sup> )	
	1-hour	35 ppm	13.1 ppm
		(40 mg/m³)	
NO <sub>2</sub>	Annual	0.053 ppm	0.05 ppm
	24-hour	None⁵	0.10 ppm
	1-hour	0.100 ppm	None⁵
Ozone	8-hour	0.075 ppm	None
	1-hour <sup>1</sup>	0.12 ppm	None
SO <sub>2</sub>	Annual	Revoked <sup>6</sup>	0.02 ppm
	24-hour	Revoked <sup>6</sup>	0.10 ppm
	3-hour	0.50 ppm	None
	1-hour	0.075 ppm	None
PM <sub>2.5</sub>	Annual	15.0 μg/m <sup>3</sup>	None
	24-hour	35 µg/m³	None
PM <sub>10</sub>	Annual	Revoked <sup>7</sup>	None
	24-hour	150 μg/m <sup>3</sup>	None
Lead	Rolling 3-month	0.15 μg/m <sup>3</sup>	None
Total Suspended	Annual Geometric Mean	Not an NAAQS Pollutant	60 µg/m³
Particulates	30-day		90 μg/m³
	7-day		110 µg/m³
	24-hour		150 µg/m³
Hydrogen Sulfide (H <sub>2</sub> S)	1-hour <sup>2</sup>	Not an NAAQS Pollutant	0.010 ppm
	½-hour <sup>3</sup>		0.100 ppm
	½-hour <sup>4</sup>		0.030 ppm
Total Reduced Sulfur	½-hour <sup>2</sup>	Not an NAAQS Pollutant	0.003 ppm
	½-hour <sup>3</sup>		0.010 ppm
	½-hour <sup>4</sup>		0.003 ppm

Federal and New Mexico Ambient Air Quality Standards 5 Table 3-6.

Source: : 40 CFR 50; NMAC 20.2.3

<sup>1</sup> The 1-hour ozone NAAQS will not apply to an area one year after the effective date of the designation of that area for the 8-hour ozone NAAQS. The effective designation date for most areas is June 15, 2004 (40 CFR 50.9).

<sup>2</sup> For the state, except for the Pecos-Permian Basin Intrastate AQCR.

<sup>3</sup> For the Pecos-Permian Basin Intrastate AQCR.

<sup>4</sup> For within 5 miles of the corporate limits of municipalities within the Pecos-Permian Basin Intrastate AQCR.

<sup>5</sup> Regulatory agencies have not established standards. <sup>6</sup> The 24-hour and annual SO<sub>2</sub> NAAQS was revoked by EPA on June 22, 2010.

<sup>7</sup> The annual PM<sub>10</sub> NAAQS was revoked by EPA on September 21, 2006.

 $\mu g/m^3 = micrograms per cubic meter$ 

 $mg/m^3 = milligrams$  per cubic meter

ppm = parts per million

- 1 There are currently 188 hazardous air pollutants listed, including, but not limited to, the
- 2 pollutants controlled by the National Emissions Standards for Hazardous Air Pollutants
- 3 (NESHAP) program (40 CFR 61 and 63).
- 4 3.5.4.1.3 Prevention of Significant Deterioration

5 Under the *Clean Air Act*, the EPA established Prevention of Significant Deterioration (PSD) 6 regulations, which apply to proposed new or modified sources in an attainment area that have 7 the potential to emit NO<sub>2</sub>, PM<sub>2.5</sub>, PM<sub>10</sub>, or SO<sub>2</sub> in excess of predetermined levels 8 (40 CFR 52.21). Allowable deterioration to air quality can be expressed as the incremental 9 increase in ambient concentrations of criteria pollutants, or PSD increment. Increments for criteria pollutants are based on the PSD classification of the area. Class I areas, which include 10 11 certain national parks and wilderness areas, allow the lowest amount of permissible 12 deterioration by precluding development near designated areas. All other areas of the United 13 States are Class II areas where moderate, well-controlled industrial growth is allowed. The 14 allowable PSD increments for Class I and Class II areas are identified in Table 3-7.

15 The proposed IIFP facility is in a PSD Class II area. There are no PSD Class I areas within

16 100 km (62 mi) of the proposed IIFP facility (40 CFR 81, Subpart D). The nearest PSD Class I

17 areas to the proposed IIFP facility are Carlsbad Caverns National Park and the Guadalupe

18 Mountains National Park, located about 114 km and 154 km (71 mi and 96 mi), respectively,

southwest of the proposed site. Therefore, due to the distances involved to the closest PSD

20 Class I areas; there is no reason to expect deterioration of air quality from the volumes of IIFP

21	facility-generated NO <sub>2</sub> , particulate matter, and SO <sub>2</sub> .	
----	--	--

# 22 Table 3-7. Allowable Prevention of Significant Deterioration Increments

Pollutant	Averaging Period	Class I PSD Increment (μg/m³)	Class II PSD Increment (µg/m³)
NO <sub>2</sub>	Annual	2.5	25
PM <sub>2.5</sub>	Annual	1	4
	24-hour	2	9
PM <sub>10</sub>	Annual	4	17
	24-hour	8	30
SO <sub>2</sub>	Annual	2	20
	24-hour	5	91
	3-hour	25	512

Source: 40 CFR 52.21

23

# 24 3.5.4.1.4 Regional Haze

25 Regional haze is a visibility impairment caused by cumulative air pollutant emissions from 26 numerous sources over a wide geographic area. The primary cause of regional haze in many 27 parts of the country is light scattering from fine particles (PM<sub>2.5</sub>) in the atmosphere. Course particles (PM<sub>10</sub>) can also contribute to light extinction. Section 169 of the Clean Air Act 28 29 established a national goal for visibility, defined as the "prevention of any future, and remedying of any existing, impairment of visibility in Class I areas...from manmade air pollution." Under 30 31 the regional haze rule, States are required to develop State Implementation Plans to address visibility at designated mandatory PSD Class I areas, including designated national parks, 32

1 wilderness areas, and wildlife refuges (40 CFR 51.309). A visibility analysis is required for each 2 PSD Class I area located within 100 km (62 mi) of any new or modified major stationary sources

- 3 whose emissions exceed PSD modeling thresholds. As discussed above, there are no PSD
- 4 Class I areas within 100 km (62 mi) of the proposed IIFP so no visibility analysis is required.
- 5 3.5.4.1.5 General Conformity for Federal Actions

According to Section 176 of the Clean Air Act (40 CFR 51.853), a Federal agency must make a 6 7 conformity determination in the approval of a project with air emissions that exceed specified 8 thresholds in nonattainment and/or maintenance areas. This General Conformity Rule ensures 9 that the actions taken by Federal agencies in non-attainment and maintenance areas meet 10 national standards for air quality and do not cause further degradation to air quality which would be inconsistent with the attainment and maintenance of ambient air quality standards. The 11 12 proposed project is not in a non-attainment or maintenance area; therefore, no general 13 conformity analysis is required.

### 14 3.5.4.2 **Existing Conditions**

15 Air quality in Lea County, New Mexico is considered unimpaired. Farming, ranching, oil and gas

16 development, a few industrial facilities, and vehicular traffic are the primary activities that would 17 affect ambient air quality.

18 The closest air quality monitoring station to the proposed IIFP site is in Hobbs, New Mexico.

19 The Hobbs station monitors NO<sub>2</sub>, ozone, PM<sub>2.5</sub>, and PM<sub>10</sub>. The nearest air quality monitoring

stations for CO, SO<sub>2</sub>, and lead are in Rio Rancho, New Mexico, Artesia, New Mexico, and El 20

21 Paso, Texas, respectively. The monitored criteria pollutant concentrations for the years 2006

22 through 2008 are summarized in Table 3-8.

	/		a i onatanto i			
Pollutant	Averaging Time	NAAQS	2006	2007	2008	Monitor Location
CO (ppm)	8-hour	9	1.4	0.6	NA	Rio Rancho,
	1-hour	35	1.6	1.1	NA	NM <sup>1</sup>
NO <sub>2</sub> (ppm)	Annual	0.053	0.008	0.006	0.006	Hobbs, NM
	1-hour	0.100	0.054	0.053	0.052	
Ozone (ppm)	8-hour	0.075	0.075	0.064	0.067	Hobbs, NM
SO <sub>2</sub> (ppm)	Annual	0.03	0.001	0.001	0.001	Artesia, NM
	24-hour	0.14	0.004	0.001	0.001	
	3-hour	0.50	0.017	0.005	0.001	
	1-hour	0.075	0.066	0.011	0.002	
PM <sub>2.5</sub> (µg/m <sup>3</sup> )	Annual	15.0	6.82	7.26	6.85	Hobbs, NM
	24-hour	35	12.5	14.8	14.6	
PM <sub>10</sub> (µg/m <sup>3</sup> )	24-hour	150	60	55	39	Hobbs, NM
Lead (µg/m <sup>3</sup> )	Quarterly	0.15	0.04	0.05	0.02	El Paso, TX

23 Ambient Levels of Criteria Pollutants in Nearby Counties Table 3-8.

Source: EPA, 2009a <sup>1</sup> The CO monitor in Rio Rancho did not operate in 2008.

# 1 3.6 Geology, Minerals, and Soil

# 2 3.6.1 Regional and Site Near-surface Geology

3 The proposed IIFP site is in the Llana Estacado section of the Southern High Plains

4 physiographic region. The Llana Estacado is an isolated mesa that slopes gently to the east-

5 southeast and covers a large part of eastern New Mexico and western Texas. The Mescalero

Ridge escarpment, which defines the southwestern limit of the Llano Estacado (Figure 3-4)
 crosses the western and central portions of Lea County as a nearly perpendicular cliff

Crosses the western and central portions of Lea County as a nearly perpendicular cliff
 (Nicholson and Clobson 1961)

8 (Nicholson and Clebsch, 1961).

9 The site is underlain by (in descending order) Quaternary-age alluvium, Triassic- and

10 Cretaceous-age rocks, and Permian-age rocks that fill the Permian Basin. The Permian Basin

11 underlies an area approximately 402 km (250 mi) wide and 483 km (300 mi) long and is a major

oil and natural gas producing area (UTPB, 2010). Beginning in 1921, more than 40,000

13 exploration wells and 200,000 development wells have been drilled in the Permian Basin region

14 (Scholle, 2000). The Basin produces 17 percent of the nation's crude oil (UTPB, 2010). The

Basin is also a major source of potassium salts (potash) (UTPB, 2010). Oil, gas, and potash

16 production in Lea County are summarized in Section 3.6.3.

17 According to the EPA, there were 95 point sources of criteria pollutants in Lea County, New

18 Mexico for emissions year 2002 (EPA, 2009b). Emission data for 2002 are the most recent data

19 available from EPA. Motor vehicles and various area sources also contributed to the criteria

20 pollutant emissions in Lea County. Table 3-9 presents a summary of the 2002 annual Criteria

21 Air Pollutants emissions for Lea County.

22 The Ogallala Formation consists of valley-fill deposits of clay, silt, fine- to coarse-grained sand,

23 gravel and caliche (hardened calcium carbonate), the distributions of which vary both vertically

and horizontally. The formation ranges in thickness from 0 to as much as 107 m (350 ft)

25 (Fahlquist, 2003; Tillery, 2008). Locally, the top of the Ogallala Formation consists of a resistant

26 layer of caliche as thick as 18 m (60 ft) (Nicholson and Clebsch, 1961).

# 27 Table 3-9. Lea County Criteria Pollutant Emissions in 2002

Pollutant	Point metric tons per year (tons per year)	Mobile metric tons per year (tons per year)	Area metric tons per year (tons per year)	Total metric tons per year (tons per year)
CO	7,250 (7,992)	13,376 (14,744)	618 (681)	21,244 (23,417)
NO <sub>2</sub>	25,605 (28,225)	1,386 (1,528)	128 (141)	27,119 (29,894)
SO <sub>2</sub>	7,197 (7,933)	67.8 (74.7)	68.5 (75.5)	7,334 (8,084)
PM <sub>2.5</sub>	214 (236)	47.9 (52.8)	2,630 (2,899)	2,892 (3,188)
PM <sub>10</sub>	244 (269)	57.2 (63.1)	24,747 (27,279)	25,048 (27,611)
VOC	1,996 (2,200)	1,067 (1,176)	1,373 (1,513)	4,436 (4,890)

Source: EPA, 2009b

28 Quaternary-age alluvial deposits underlying the site consist of sand ranging up to 1 m (3 ft) thick

29 (Hunt, 1977) that mantles the underlying late Tertiary-age Ogallala Formation (NMBGMR,

30 2003).

# 1 3.6.2 Seismicity and Volcanism

The proposed IIFP site is in a seismically quiet region, with local earthquakes of relatively small
magnitude (moment magnitude of less than 2 on the Modified Mercalli-Revised 1931 scale
[MM]). No Quaternary faults or folds, thought to be associated with most earthquakes of
moment magnitude 6 or greater over the last 1.6 million years, exist in the southeast New
Mexico/west Texas region (Crone and Wheeler, 2000; Machette et al., 1988; Yarger, 2009).
The nearest faulting is more than 161 km (100 mi) west of the site and is associated with the
Rio Grande Rift.

Seismic activity in southeastern New Mexico is typically of small magnitude and generally
caused by oil field injection activities. However, the largest recent major earthquake (5.0 MM) in
New Mexico occurred south of Eunice in January, 1992 (Sanford et al., 2002; Sanford et al.,
2006; Yarger, 2009). A seismic event of 5.0 MM would be felt outside only and observed inside
by swinging doors or swaying wall pictures.

14 The New Mexico Institute of Mining and Technology using instrumental data has estimated

15 probabilistic seismic hazards for New Mexico of duration magnitude 2.0 MM or greater for the

time period 1962 through 1998 (Sanford et al., 2002; Sanford et al., 2006). Figure 3-5 shows

the probabilistic seismic hazard map in the format of peak horizontal ground acceleration (PGA) at 10 percent probability of exceeding 6 MM in a 50-year period (or, approximately once every

19 500 years). PGA is a measure of earthquake force at ground surface and is an index of hazard

for structures. The units for PGA are in percent gravity (g). As shown in Figure 3-5, the highest

21 predicted PGA, approximately 0.18 g, is approximately 40 km (25 mi) north of Socorro. The

22 IIFP site area has a predicted PGA of approximately 0.02 g. A PGA of 0.02 g is considered the

23 acceleration level at which considerable damage can begin to occur to poorly designed or

24 weakly-built structures of masonry, adobe, or stone (Sanford et al., 2002; Sanford et al., 2006).

25 New Mexico has experienced almost 700 volcanic events over the past 5 million years, ranging

from small basalt flows to large eruptions. The volcanic events are roughly aligned with two

27 zones of structural weakness that cross New Mexico: the Colorado Plateau Transition Zone

28 and the Rio Grande Rift. The most recent volcanic activities were the eruptions of two relatively 29 large basalt flows associated with the tectonic activity along Rio Grande Rift: the Carrizozo and

large basalt flows associated with the tectonic activity along Rio Grande Rift: the Carrizozo
 McCarty's basalts (Limburg, 2009). The Carrizozo basalt covers approximately 329 km<sup>2</sup>

 $(127 \text{ m}^2)$  near the town of Carrizozo, approximately 258 km (160 mi) west of the site. Studies

indicate that the age of the basalt flow is between 4,800 and 5,200 years. The McCarty basalt

33 flow covers approximately 344 km<sup>2</sup> (133 mi<sup>2</sup>) near the town of Grants, approximately 547 km

34 (340 mi) northwest of the site. Isotope studies indicate that the Grants flow is approximately

35 3,000 years old (Zimbelman and Johnston, 2001).

# 36 3.6.3 Minerals

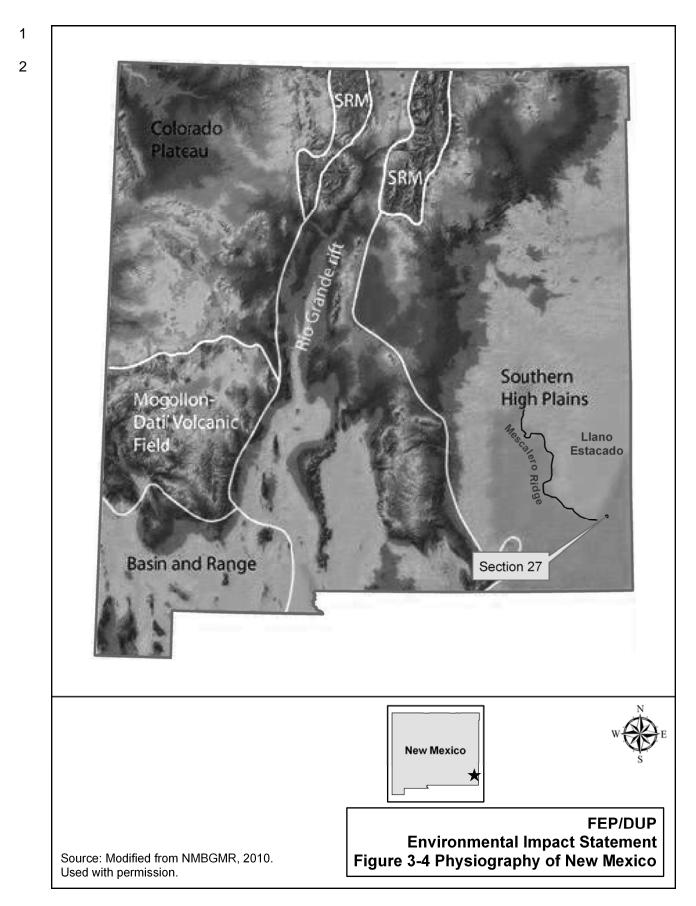
37 Mineral resources in Lea County include industrial minerals such as fluorite and gypsum;

construction materials such as potash, caliche, sand, and gravel; and energy sources such as
 coal, oil, and gas (Figure 3-6).

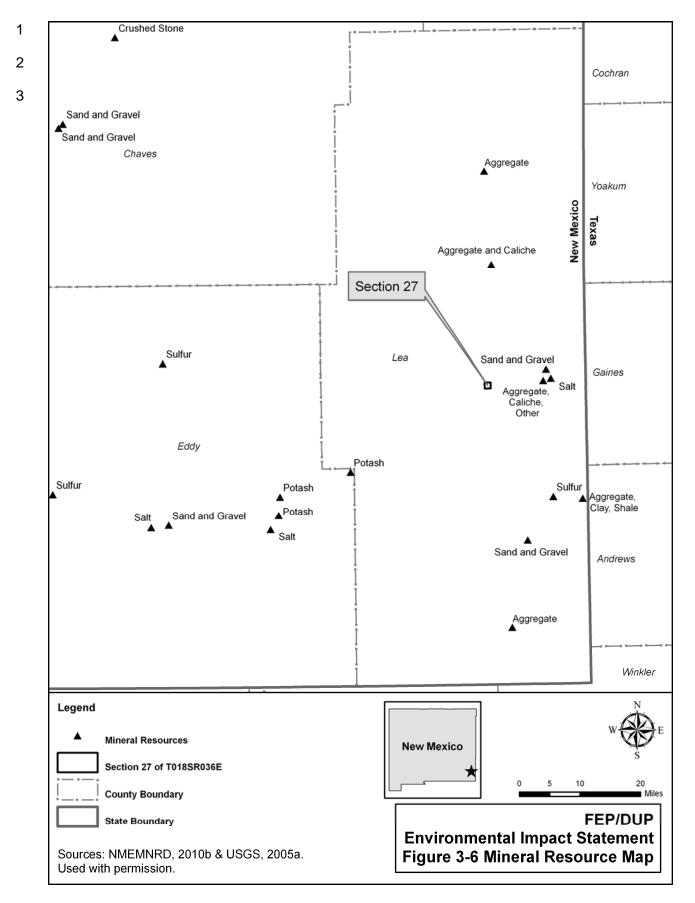
40 Although there are no designated mining districts in Lea County (McLemore et al., 2007),

41 industrial and construction materials including potash, salt, sulfur, sand, gravel and caliche are

42 mined at the eight active commercial mines/pits/mills in Lea County listed on Table 3-10.



1 0.14 2 37 0.10 0.02 0.10 0.02 0.061 36-Diez. Jamas **1**... iss, F 0.10 0.06 OAltonperque 0.10 0.06 35-0.10 Latitudo 0.18 0.14 O Sacorro 34 0.10 0.02 33 0.06 0.06 0.020.10 32 0.06 -109.0 -107.0 -105.0 -103.0 Longitude 0.08 0.04 0.12 0.16 0.20 0.00 Peak Ground Acceleration (g) New Mexico FEP/DUP **Environmental Impact Statement** Source: Lin and Sanford, 2000. Figure 3-5 PGA 10% for New Mexico Used with permission.



Name	Commodity	Operation
Lea County Pit	Base course, crushed rock, caliche, top soil, sand	Pit/Mill
Hawthorne Pit	Caliche	Pit
Constructors	Aggregate, caliche, other	Pit
Eunice Pit	Sand and gravel	Pit
Old Baldy Pit	Aggregate	Pit
Intrepid Potash	Potash	Mill
Rowland Salt	Salt	Mine
Eunice Plant Sulfur	Sulfur	Pit

## 1 Table 3-10. Summary of Active Mines, Mills, Pits and Quarries in Lea County

Sources: USGS, 2005a; Pfeil, et al., 2001; NMEMNRD, 2010a

2

3 Caliche caps the Llano Estacado to a maximum thickness of 18 m (60 ft). It is mined throughout

4 southeastern New Mexico, including Lea County, for construction and cement uses. Lea

5 County is riddled with hundreds of small, abandoned caliche pits that were used by the New

6 Mexico Department of Transportation for road construction material. There is a small caliche pit

7 in the southeastern corner of Section 27. Caliche is currently mined at the Hawthorne Pit north

8 of Lovington in Lea County.

9 Coal is not mined in Lea County (McLemore et al., 2007).

10 The New Mexico portion of the Permian Basin contains 1,112 designated, discovered oil

11 reservoirs and 672 designated, discovered gas reservoirs. Large active oil and gas fields have

12 existed in Lea County for more than 50 years (Leedshill-Herkenhoff et al., 2000).

13 According to the New Mexico Oil & Gas Wells database (NMEMNRD, 2010b), 715 oil or gas 14 wells are within a 10-km (6-mi) radius of the proposed IIFP site. Seven of these wells are within a 1.6-km (1-mi) radius. The seven wells were drilled between 1987 and 1999, but subsequently 15 abandoned. One abandoned well is in the extreme southwestern corner of Section 27, but no 16 17 oil or gas wells are located within the proposed facility boundary. The locations of the seven wells are shown in Figure 3-7, and well details are summarized in Table 3-11. The proposed 18 19 IIFP site has been explored for oil and gas and caliche. The site has very limited leasable, locatable, or marketable mineral resources (NMEMNRD, 2010a; NMEMNRD, 2010b; NMT, 20 21 2010; Pfeil, et al., 2001; USGS, 2005a).

# 22 **3.6.4 Soil**

23 Soils occupying the southern High Plains in Lea County generally comprise shallow to deep

24 gravelly and loamy soils, or deep sandy soils formed from windblown and water-deposited

25 materials in the Quaternary and late Tertiary periods. Soft or hard caliche is generally found

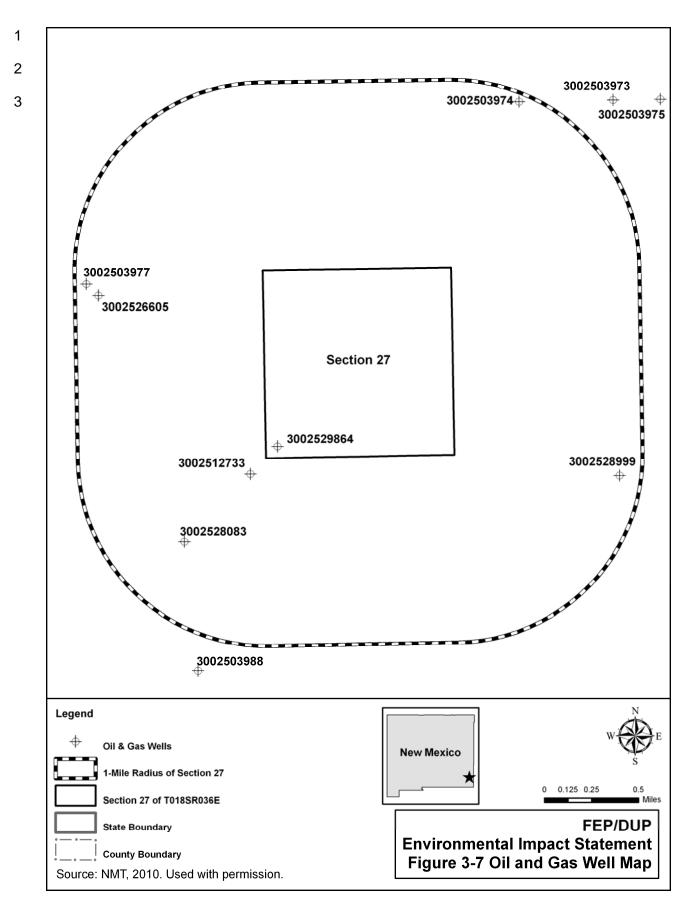
26 below the soils in most of the southern High Plains.

27 Soils underlying the proposed IIFP site include those of Kimbrough, Lea, Portales, Stegall 28 and Slaughter soil associations. The distribution of these soil associations are shown in

29 Figure 3-8, and the soil characteristics are summarized in Table 3-12.

30 In October 2010, a study was conducted by GL Environmental, Inc. for IIFP (GL Environmental,

31 2010a). They collected two soil samples from the site, which were analyzed to characterize



### Table 3-11. Oil and Gas Wells within 1.6 km (1 mi) of the Site 1

Grid Name	American Petroleum Institute (API) Number	Spud Date <sup>1</sup>	Depth Meters (ft)	Comments
Yates Petroleum Corp	3002529864	1987	3,360 (11,025)	Plugged and abandoned
Chevron USA Inc	3002528999	1999	3,475 (11,400)	Abandoned
Basin Alliance LLC	3002528083	1982	3,708 (12,164)	Abandoned
Westbrook Oil Corp	3002526605	1999	1,728 (5,670)	Abandoned
Shell Oil Company	3002512733	1999	1,612 (5,289)	Abandoned
Getty Oil Company	3002503974	1999	1,433 (4,700)	Abandoned
Texas Pacific & Pure	3002503977	1999	3,733 (12,245)	Abandoned

Source: NMT, 2010 <sup>1</sup> Spud date is the date when the drill bit first hits the ground. API = American Petroleum Institute

2

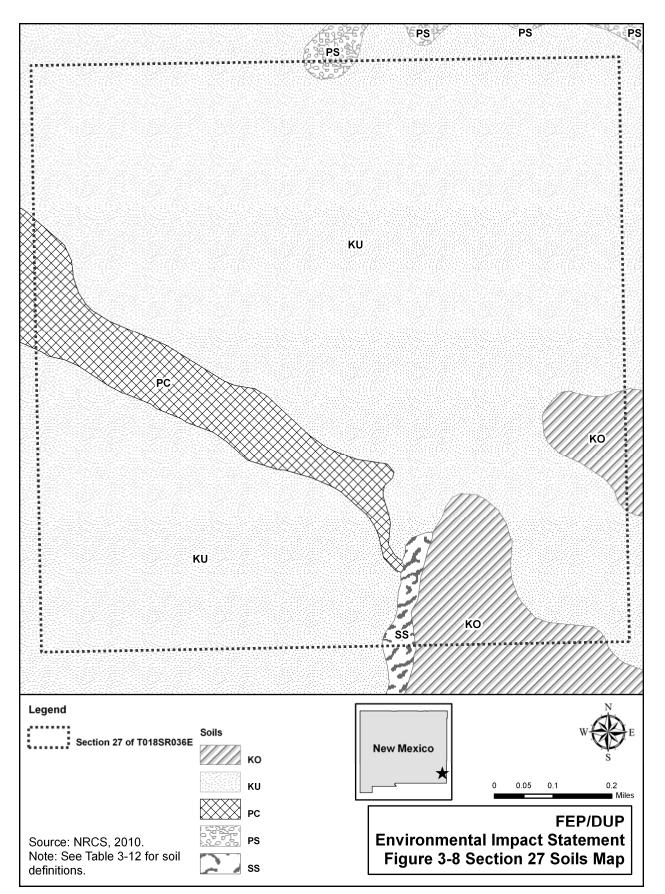
### 3 Table 3-12. **Site Soil Characteristics**

		1	r
Soil Association	Soil Map Symbol	Section 27 Hectares (Acreage)	Description
Kimbrough gravelly loam	КО	17.7 (43.7)	Gravelly loam from zero to 15.2 cm (6 in). Cemented material from 15.2 to 40.6 cm (6 to 16 in). Well-drained with a very low capacity to transmit water.
Kimbrough-Lea Complex	KU	227.3 (561.7)	Loam from zero to 66 cm (26 in). Cemented material from 25.4 to 66 cm (10 to 26 in). Well-drained with a very low capacity to transmit water.
Portales loam	PC	18 (44.5)	Farmland of Statewide Importance. Loam from zero to 20.3 cm (8 in). Clay loam from 20.3 to 152.4 cm (8 to 60 in). Well-drained with a high capacity to transmit water.
Portales-Stegall loam	PS	0.4 (0.9)	Farmland of Statewide Importance. Loam from zero to 22.9 cm (9 in). Clay loam from 22.9 to 71.1 cm (9 to 28 in). Cemented material from 71.1 to 96.5 cm (28 to 38 in). Variable from 96.5 to 152.4 cm (38 to 60 in). Well-drained with a very low to moderate capacity to transmit water.
Stegall and Slaughter soils	SS	2.0 (5.0)	Farmland of Statewide Importance. Loam from zero to 5.1 cm (2 in). Clay from 5.1 to 38.1 cm (2 to 15 in). Cemented material from 38.1 to 63.5 cm (15 to 25 in). Variable from 63.5 to 152.4 cm (25 to 60 in). Well-drained with a very low to moderately high capacity to transmit water.

4

Source: NRCS, 2010





- 1 baseline soil conditions. The soil samples were collected from a depth of 6 in and analyzed for
- 2 radiological parameters, RCRA metals, volatile organic compounds (VOCs) and semi-volatile
- 3 organic compounds (SVOCs).
- 4 U-234 was reported in the two soil samples at concentrations from  $4.42 \times 10^{-7}$  to  $5.95 \times 10^{-7}$
- 5 microcuries per gram ( $\mu$ Ci/g). U-235/-236 was reported in concentrations from 5.58 × 10<sup>-9</sup> to
- 6  $2.60 \times 10^{-8} \,\mu\text{Ci/g}$ . U-238 results were from  $5.86 \times 10^{-7}$  to  $5.95 \times 10^{-7} \,\mu\text{Ci/g}$ . All isotope
- 7 concentrations are consistent with background levels in the site area.
- 8 Detected RCRA metals included barium with concentrations from 88.5 to 109 milligrams per
- 9 kilograms (mg/kg), cadmium from 0.27 to 0.42 mg/kg, chromium from 10.0 to 12.2 mg/kg, and
- 10 lead from 11.7 to 14.7 mg/kg. All other RCRA metals were at less than laboratory method
- detection limits. These elements are not uncommon in soils, but levels may have been elevated due to past petrochemical-related operations in the area. No VOCs or SVOCs were detected
- due to past petrochemical-rela(GL Environmental, 2010a).
- 14 New Mexico has farmland protection programs to help slow the conversion of farmland to
- 15 developed uses. Farmland is usually divided into three distinct categories: prime farmland,
- 16 unique farmland, and farmland of statewide or local importance. Prime farmland is land of
- 17 exceptional physical and chemical soil characteristics that can be used in agriculture with
- 18 minimum input of nutrients, labor, etc. Prime farmland cannot be committed to urban
- development or water storage. Unique farmland is of lower quality than prime farmland but is
- 20 still able to produce high-value food or grain products. Farmland of statewide or local
- 21 importance does not meet the criteria for prime or unique farmland, but the soil is still 22 considered important for the production of feed and fiber
- 22 considered important for the production of food and fiber.
- The proposed IIFP site has approximately 20.4 ha (50.5 ac) of soils classified as farmland of statewide importance. The soils on the proposed site do not include tracts of land that have been designated for agriculture by state law (Carter, 2010).

# 26 3.7 Water Resources

These sections consider the groundwater and surface water use, and groundwater and surface water quality that could affect water use or quality at the site, or be affected by the construction or operation of the proposed IIFP facility.

# 30 3.7.1 Groundwater

- 31 Regional and site-specific data on the physical and hydrologic characteristics of the
- 32 groundwater resources at, and in the vicinity of, the site are summarized in this section to
- 33 provide basic data for an evaluation of impacts on the aquifers of the area.

# 34 3.7.1.1 Regional Groundwater

The High Plains aquifer, also known as the Ogallala aquifer, is a regional aquifer system that underlies 450,660 km<sup>2</sup> (174,000 mi<sup>2</sup>) in parts of eight States: Colorado, Kansas, Nebraska, New Mexico, Oklahoma, South Dakota, Texas, and Wyoming (USGS, 2010a; McGuire et al., 2003). Because of its large size, the High Plains aquifer has been geographically subdivided into three aquifer regions: the southern High Plains, central High Plains, and the northern High Plains. About 27 percent of the irrigated land in the United States overlies this aquifer system, which yields about 30 percent of the nation's groundwater for irrigation. In addition, the aquifer system provides drinking water to 82 percent of the population within the aquifer boundary (USGS,
 2010a).

3 The proposed IIFP site and surrounding region are underlain by the southern High Plains 4 aguifer (Hart and McAda, 1985). The southern High Plains aguifer is an unconfined aguifer and 5 is composed primarily of Quaternary-age alluvial sediments and the Tertiary-age Ogallala 6 Formation. The Ogallala Formation, which underlies about 80 percent of the High Plains, is the 7 principal geologic unit forming the aguifer (USGS, 2010a). The Ogallala aguifer is typically underlain by impermeable clays and shale, although in some places the underlying Cretaceous-8 9 age formations are hydraulically connected to the aquifer. Beneath the Ogallala aquifer in the 10 Lea County underground water basin (UWB) are the Triassic-age Lower Dockum Group Santa Rosa aquifer and the deeper Permian-age rocks, which include the Rustler Formation, Capitan 11 12 aquifer, and San Andres aquifer (Figure 3-9) (NMOSE, 2009; McCoy and Perry, 2004).

# 13 3.7.1.2 Local Groundwater

14 Groundwater resources in Lea County include hydrogeologic strata within five UWBs

- 15 (Figure 3 10). The UWBs are areas of underground water with reasonably ascertainable
- 16 boundaries declared by the New Mexico Office of the State Engineer (NM OSE). The four
- 17 primary basins, from north to south, are the Lea County UWB, the Capitan UWB, the Carlsbad

18 UWB, and the Jal UWB. A small area (approximately 142 km<sup>2</sup> [55 mi<sup>2</sup>]) of a fifth UWB, the

Roswell UWB, lies beneath west-central and northeast Lea County. The UWBs are designated
 based on their distinct hydrogeologic configurations, which do not typically end at county or

21 State boundaries. The four primary UWBs include the following primary aquifers: Lea County

22 UWB (Ogallala aquifer), Capitan UWB (Capitan aquifer), Carlsbad UWB (Santa Rosa aquifer),

and the Jal UWB (Alluvial aquifer) (Leedshill-Herkenhoff et al., 2000).

The Lea County UWB is discussed in detail below because it underlies the proposed IIFP site.
 Following that discussion, site and vicinity groundwater are more specifically characterized.

26 3.7.1.2.1 Lea County Underground Water Basin

27 The proposed IIFP site is above the Lea County UWB, which encompasses 5,646 km<sup>2</sup>

- 28 (2,180 mi<sup>2</sup>) and covers most of northern Lea County and small portions of Chaves and Eddy
- 29 Counties in southeast New Mexico (Stephens & Assoc., 2009). The basin boundaries are
- 30 shown in Figures 3-9, 3-10, and 3-11.

31 The Ogallala aquifer is the primary water source in the Lea County UWB, which extends the

32 width of Lea County to the east and west. To the south, the Lea County UWB is bounded by

33 the Mescalero Ridge and associated escarpment (Figures 3-11 and 3-4), which indicates the

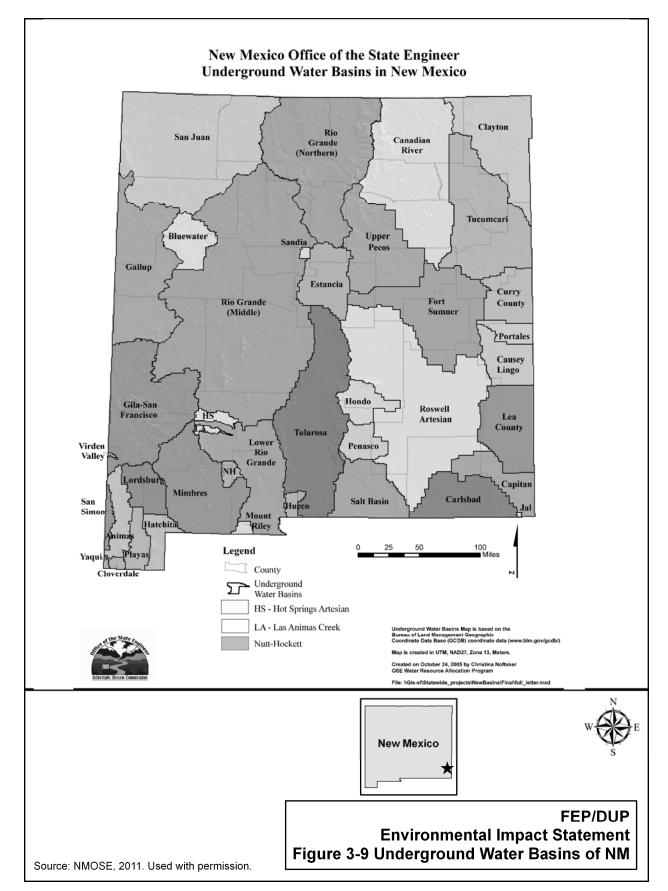
southern extent of the High Plains aquifer. The maximum saturated thickness of the Ogallala
 aquifer within the UWB is about 76 m (250 ft) (Leedshill-Herkenhoff et al., 2000). The depth to

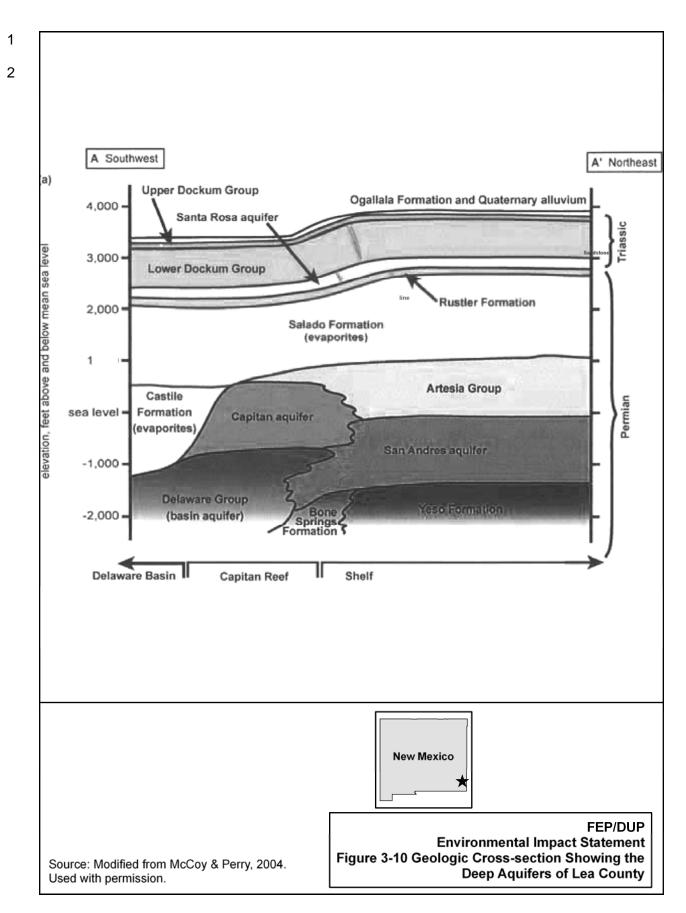
- aquifer within the UWB is about 76 m (250 ft) (Leedshill-Herkenhoff et al., 2000). The dep
   groundwater in the Ogallala Formation is approximately 9.1 m (30 ft) in the site area
- 37 (Figure 3-12).
- 38 Generally, the Ogallala Formation has an upward fining of sediments, which may have a

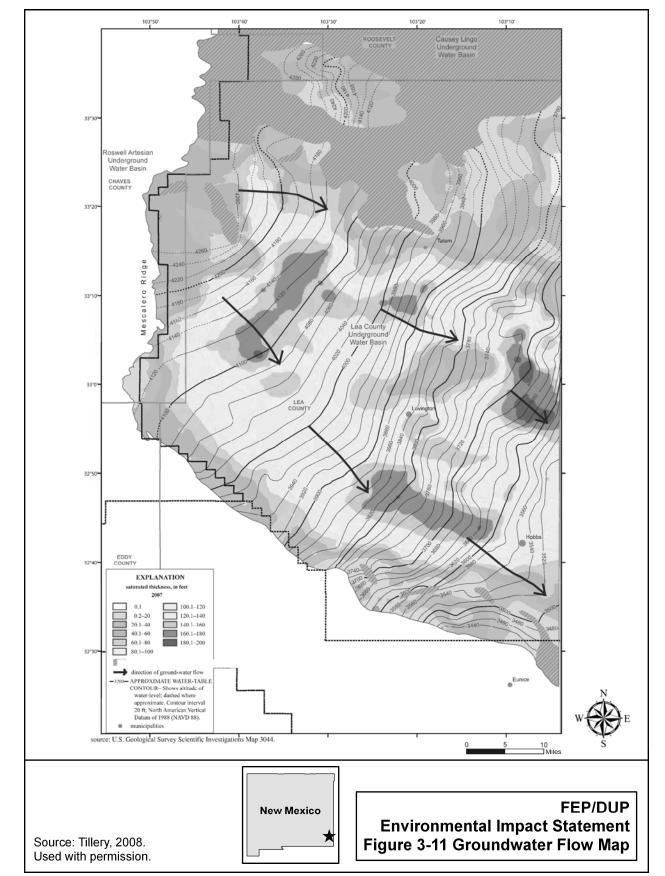
39 significant effect on the distribution of porosity and permeability in the aquifer, controlling both

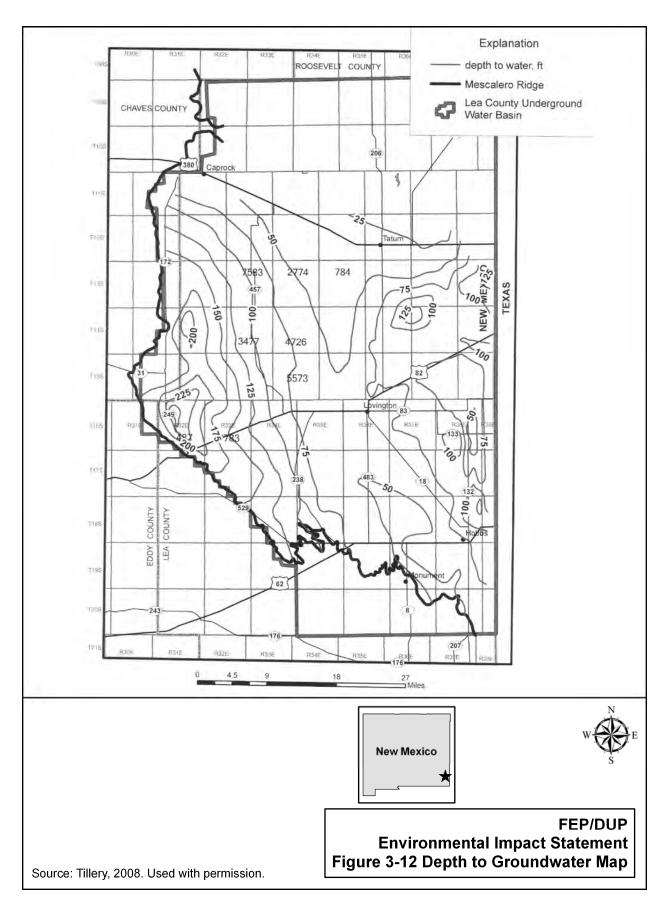
40 the amount of water that can be stored and its movement through the aquifer (Stephens &

41 Assoc., 2009).









1 The hydraulic conductivity of the Ogallala aquifer in the Lea County UWB, as reported by a

2 number of different studies (McGuire et al., 2003; Musharrafieh and Chudnoff, 1999; Stephens

- 3 & Assoc., 2009), ranges from 0.9 to 80 m per day (3 to 262 ft per day), with higher hydraulic
- conductivities near Hobbs (i.e., near the proposed IIFP site) and eastward toward the Texas
   border. Irrigation well yields in the aguifer range from 757 to nearly 7,571 liters per minute
- 6 (L/min) (200 to nearly 2,000 gallons per minute [gpm]) (Leedshill-Herkenhoff et al., 2000).
- 7 Discharge from the Ogallala aquifer in Lea County occurs through groundwater pumping and
- 8 subsurface flow. The largest amount of natural groundwater discharge is the subsurface flow
- 9 into Texas (Figure 3-11). A small amount of groundwater discharges through the Quaternary
- 10 alluvium to southern Lea County (McAda, 1984).
- 11 The principal source of recharge to the aquifer occurs from precipitation infiltrating into the
- 12 subsurface, primarily in areas covered by dune sand or playa lakes. Annual average recharge
- 13 is estimated to range from 1.3 to 2.5 cm (0.5 to 1 in) (Tillery, 2008). It is estimated that
- 14 approximately 3,840,000 ha-m (31,100,000 ac-ft) of groundwater is presently in storage in the
- 15 UWB, of which only 45 percent (approximately 1,730,000 ha-m [14,000,000 acre-ft]) can
- actually be recovered because the saturated thickness of much of the aquifer is too shallow for
- 17 water recovery to be feasible (Musharrafieh and Chudnoff, 1999; Leedshill-Herkenhoff et al.,
- 18 2000).
- 19 Under pre-pumping conditions, recharge of the Ogallala aquifer was in equilibrium with natural
- discharge. Because current pumping for municipal, industrial, irrigation and other uses exceed
- the Ogallala's recharge rate, the aquifer has experienced significant drawdown. The water level
- in the Ogallala aquifer has declined as much as 30 m (97 ft) in the Lea County UWB from 1914 to 2007. The area of maximum saturated thickness is generally near or coincident with the area
- to 2007. The area of maximum saturated thickness is generally near or coincident with the area of maximum water-level decline, which is north of Hobbs and near the Texas state line (Tillery,
- 25 2008). Groundwater in the Ogallala aquifer flows east-southeast towards Texas (Figure 3-11).
- 26 Depths to groundwater in the Lea County UWB range from 6.1 m (20 ft) in the Monument area
- to 76 m (250 ft) near the exposed caprock of the Mescalero Ridge (Figure 3-12) (Tilllery, 2008;
- 28 Musharrafieh and Chudnoff, 1999).
- 29 Modeling by Musharrafieh and Chudnoff (1999) and observed water level declines indicate
- 30 portions of the aquifer may become unsaturated by the year 2045. Other portions of the aquifer
- 31 are also predicted to have a saturated thickness inadequate to sustain existing water rights
- 32 (NMOSE, 2009).
- 33 Due to the limited groundwater supply within the southern High Plains aquifer, the NM OSE
- 34 issued an order on March 10, 2009 closing the southern High Plains aquifer to the filing of
- applications under NMSA Section 72-12-3, which is the statute that regulates wells for new
- appropriations other than those applications filed under Section 72-12-1. The order does not
- apply to applications filed under NMSA Section 72-12-1.1 (wells required for relatively small
   amounts of water for single or multiple households, or for drinking or sanitary uses in
- 39 conjunction with a commercial operation); Section 72-12-1.2 (livestock wells); or
- 40 Section 72-12-1.3 (wells used for a period not to exceed one year for specifically listed
- 41 purposes) (NMOSÈ, 2009).
- 42 Applications filed under NMSA Section 72-12-3 to appropriate groundwater from the units listed
- 43 on Table 3-13 are considered on a case-by-case basis (NMOSE, 2009).

Aquifer	Geologic Age	Typical Depth to Top of Aquifer m (ft) bgs	Typical Thickness m (ft)	Estimate Yields L/min (gpm)
Santa Rosa aquifer	Triassic	150 to 335 (500 to 1,100)	60 to 76 (200 to 250) [730 (2,400) max]	23 to 379 (6 to 100)
Rustler Formation	Upper Permian	210 to 410 (700 to 1,350)	24 to 43 (80 to140) [110 (360) max]	38 to 379 (10 to 100)
Capitan aquifer	Permian	850 to 1,400 (2,800 to 4,600)	270 to 430 (900 to1,400) [670 (2,200) max]	189 to 4,921 (50 to 1,300)
San Andres aquifer	Permian	910 to 1,500 (3,000 to 5,000)	210 to 610 (700 to 2,000)	833 (220)

### 1 Table 3-13. Summary of Potential Deep-Aquifer Groundwater Sources for Lea County

Source: McCoy and Perry, 2004 bgs = below ground surface

gpm = gallons per minute

L/min = litters per minute

2

3 The NM OSE guidelines for new groundwater withdrawal applications for all UWBs include

4 block administration and local assessment methods to limit aquifer drawdown. The block

5 administration consists of 1.6 km<sup>2</sup> (1 mi<sup>2</sup>) blocks that correspond to model cells in the

6 groundwater-flow model (Musharrafieh and Chudnoff, 1999). A 40-year planning period ending

7 in 2045 has been selected for block administration (NMOSE, 2009).

8 Model cells predicted to become unsaturated or with an inadequate saturated thickness for

9 continued well operation require a higher level of restriction. Areas requiring such restriction are

10 designated Critical Management Areas (CMAs). The CMAs include those model cells predicted

11 to have a saturated thickness of 17 m (55 ft) or less by the year 2045 (Figure 3-13).

12 Key aspects of the NM OSE guidelines for new groundwater applications include the following:

13 (1) water rights can be moved from one block to another throughout the basin, (2) the

14 administrative groundwater flow model will be used to determine regional drawdowns resulting

15 from an application, (3) applications to move water rights cannot create more drawdown than

16 0.0076 m/yr (0.025 ft/yr) in a CMA, or 0.061 m/yr (0.20 ft/yr) in a non-CMA, and (4) local area

17 impacts from the proposed water-rights application will be performed and will include evaluation

of impacts to the saturated thickness and reductions in water columns of existing wells (NMOSE 2009). On March 10, 2009, the NM OSE issued an order closing the Lea County UWB to the

19 2009). On March 10, 2009, the NM OSE issued an order closing the Lea County UWB to the 20 filing of groundwater applications (NMOSE, 2009). In 1999, in order to meet the projected

21 groundwater demands of Lea County, 138 applications were filed by the Lea County Water

22 Users Association to appropriate 6.389 ha-m (51,797 ac-ft) per year of groundwater, which was

essentially all the unappropriated groundwater in the Lea County UWB (Leadshill-Herkenhoff

24 et al., 2000).

A portion of the applications to appropriate groundwater, totaling 4,215.2 ha-m (34,173 ac-ft) per year, have been assigned to Lea County during (at least) the 40-year planning period to allow

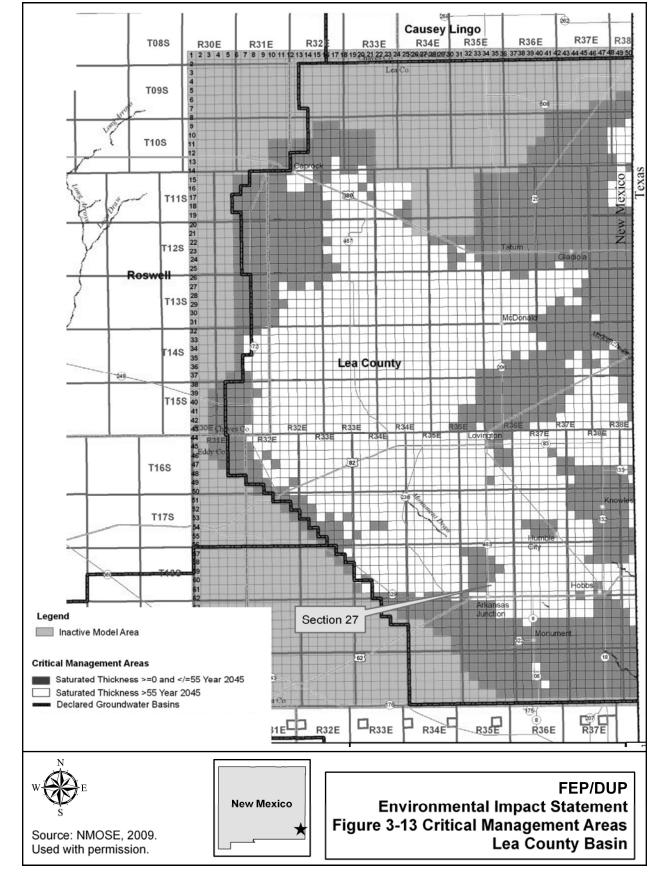
27 the County to hold the subject water rights unused until the rights can be put to beneficial use at

28 projects currently under construction, select future projects, and homes and businesses in

29 unincorporated areas. The proposed IIFP site has been included in Lea County's 40-Year

30 Water Development Plan as an area of proposed development where up to 21.6 ha-m (175

31 ac-ft) per year of the Lea County's water rights would be put to beneficial use. The estimated



- 1 quantity of groundwater that Lea County would need by the end of the 40-year planning period
- 2 for all projects that currently exist, are being constructed, or have a high likelihood of being
- 3 constructed in the near future is 1,173.5 ha-m (9,514 ac-ft) per year (Leadshill-Herkenhoff et al.,
- 4 2000).

## 5 3.7.1.2.2 Site and Vicinity Groundwater

6 A data query of the NM OSE Statewide well database on water supply wells within 1.6 km (1 mi)

7 of the site is summarized in Table 3-14, and the locations of the wells are shown in Figure 3-14.

8 The depth to groundwater in the 10 water supply wells within 1.6 km (1 mi) of the site ranges

9 from 8.5 to 21 m (28 to 70 ft) below ground surface (bgs). One well (L 04011) has insufficient
10 data and was most likely not completed. The wells are installed in the Ogallala aquifer at

11 depths ranging from 35 to 62.5 m (115 to 205 ft) bgs.

- 12 Xcel Energy's Cunningham Station, located just west of Section 27 has four groundwater
- 13 monitoring wells (M-3, CU-6, -8, and -9) in Section 27 (Figure 3-14).
- 14 According to the NM OSE Statewide well database (2010), 261 groundwater wells are within a
- 15 10-km (6-mi) radius of the site (Figure 3-15). Most of the wells are categorized as prospecting

16 wells. There is a domestic well approximately 2.6 km (1.6 mi) northwest of the site.

## 17 Table 3-14. Summary of Supply Wells within 1.6 km (1 mi) of the Site

Owner	POD Number	Well Use	Drill Date	Total Depth m (ft)	Depth to Water m (ft)	Well Yield L/min (gpm)
Abbott, Murrell	L 03757	PRO	1957	38.1 (125)	13.7(45)	NA
Abbott, Murrell	L 03928	PRO	1958	35 (115)	18.3 (60)	NA
NA	L 04011	PUB	NA	NA	NA	NA
Abbott Bros	L 05176 X	IND	1965	60.4 (198)	16.8 (55)	200 (53)
Abbott Bros	L 05176 X-2 (M-3)	IND	1965	50 (164)	16.8 (55)	151 (40)
Abbott Bros	L 05176 X-3	IND	1965	58 (190)	21.3 (70)	159 (42)
Abbott Bros	L 05176 X-4	IND	1965	54 (177)	21.3 (70)	144 (38)
Abbott Bros	L 05176 X-5	IND	1965	62.5 (205)	15.2 (50)	151 (40)
Abbott Bros	L 05176 X-6	IND	1965	61.9 (203)	8.5 (28)	151 (40)
NA	L 07469	DOM	1976	48.8 (160)	21.3 (70)	NA
Keith, Ronny	L 12341 POD1	SAN	2009	58 (190)	21.3 (70)	NA

Source: NMOSE, 2010

DOM = Domestic

IND = Industrial

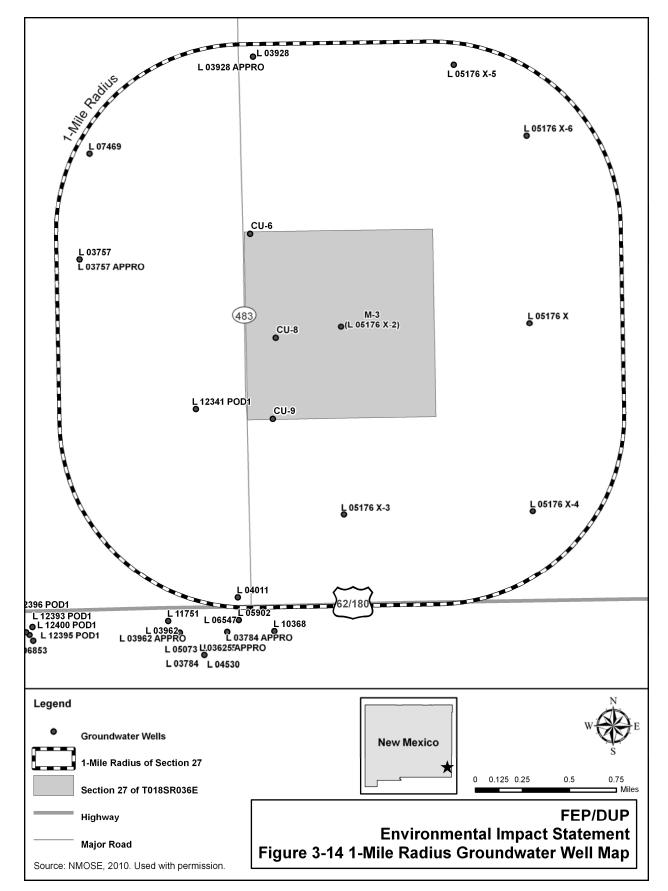
NA = Not available


POD = Point of diversion

PRO = Prospecting/development of natural resources

PUB = Construction of public works

SAN = Sanitary in conjunction with a commercial use





1 The nearest municipal water system is the City of Hobbs municipal system, approximately

2 16 km (10 mi) east northeast of the site. The system comprises 29 active groundwater supply

3 wells, which are grouped into five well fields or systems. The wells range in depth from 54 to

- 81.7 m (177 to 268 ft) bgs, and the depth to water ranges from 23 to 51 m (75 to 167 ft) bgs.
  Yields for the wells range from 927 to 3,407 L/min (245 to 900 gpm). The combined yield from
- 6 the five systems is estimated at 59,620 L/min (15,750 gpm) when the pumps are running
- 7 24 hours a day (Stephens & Assoc., 2009).

# 8 3.7.1.3 Groundwater Use

9 Groundwater use for Lea County, as reported by the NM OSE, is summarized in Table 3-15.

10 Irrigation systems are the largest users (72.8 percent) of groundwater in the county, followed by

11 mining (9.9 percent) and public water supply systems (7.2 percent). Smaller amounts of

12 groundwater are used by industry, electric power generators, livestock, and domestic/

13 commercial users.

Groundwater Use Category	Groundwater Use ha-m (ac-ft)
Commercial (self-supplied)	403 (3,264)
Domestic (self-supplied)	175 (1,419)
Industrial (self-supplied)	751 (6,088)
Irrigated Agriculture	16,698 (135,371)
Livestock (self-supplied)	453 (3,670)
Mining (self-supplied)	2,265 (18,365)
Power (self-supplied)	545 (4,415)
Public Water Supply	1,648 (13,360)
Total	22,937 (185,952)

# 14 Table 3-15. Summary of Groundwater Use in Lea County, 2005

Source: NMOSE, 2008 ha-m = hectare meters ac-ft – acre feet

15

# 16 3.7.1.4 Groundwater Quality

17 This section considers the groundwater quality of aquifers that could affect water use at the 18 proposed site, or be affected by the construction or operation of the proposed IIFP facility.

19 3.7.1.4.1 Regional Groundwater Quality

20 In 2001, the U.S. Geological Survey (USGS) National Water-Quality Assessment Program

21 collected groundwater samples from 48 wells screened in the Southern High Plains aquifer,

22 primarily from domestic wells in eastern New Mexico and western Texas. Depths of wells

sampled ranged from 30 to 152 m (100 to 500 ft), with a median depth of 61.3 m (201 ft).

Depths to water ranged from 10 to 136 m (34 to 445 ft) bgs, with a median depth of 40.8 m (134 ft).

26 Of 240 parameters analyzed in the 48 wells, EPA public drinking-water standards or guidelines 27 were exceeded in one or more wells for arsenic, boron, chloride, dissolved solids, fluoride,

- 1 manganese, nitrate, radon, strontium, or sulfate. Pesticides were detected at very low
- 2 concentrations (<1 mg/L) in fewer than 20 percent of the samples (Fahlquist, 2003).

Groundwater quality data from the City of Hobbs municipal drinking water system between 2005
and 2009 are summarized in Table 3-16. Each of the 29 wells comprising the system is
screened in the Ogallala aquifer. The data indicate that groundwater quality in the aquifer near
Hobbs is good and water quality standard exceedances are rare.

# 7 3.7.1.4.2 Site Groundwater Quality

8 The three monitoring wells along the western Section boundary (Figure 3-13) were installed by 9 Xcel Energy to monitor for the presence of contaminants in groundwater that could originate from an unlined cooling tower pond at the Cunningham Station, and runoff from agricultural 10 11 fields. Groundwater analytical data collected from monitoring wells CU-6, -8, and -9 indicate 12 that of seven constituents sampled, sulfate, total dissolved solids, and chloride exceeded the 13 New Mexico Water Quality Bureau Control Commission Standards for Groundwater (NMAC 14 20.6.2); however, boron, chlorite, pH and nitrates (including nitrate nitrogen) are below or within 15 the standards. Groundwater quality data were not available for monitoring well M-3 16 (GL Environmental, 2010b).

# 17 3.7.2 Surface Water

18 The Southern High Plains Basin in New Mexico encompasses 14,211 km<sup>2</sup> (5,487 mi<sup>2</sup>) in Curry,

19 Roosevelt, Chavez, and Lea Counties (NMWQCC, 2002). The Mescalero Ridge (see

20 Figure 3-4) separates the Southern High Plains (and the associated Texas Gulf Basin

21 watershed) from the Pecos River Basin watershed. The proposed IIFP site lies just east of the

22 Mescalero Ridge, in the Southern High Plains Basin and the Texas Gulf Basin watershed (see

23 Figure 3-4).

No perennial streams traverse the Southern High Plains although there are some ephemeral

25 streams that occasionally have large flows after rain storms. Surface water in Lea County is

limited to intermittent streams, lakes, and numerous small playa lakes that result from heavy
 rainfall during the summer (Leedshill-Herkenhoff, Inc. et al., 2000). Surface drainage to playa

27 raintal outling the summer (Leedshill-Herkenholl, Inc. et al., 2000). Surface drainage to playa
 28 lakes captures 80 to 90 percent of rainfall (Sublett and Peery, 2009). There is no true drainage

- 29 system off the High Plains within Lea County.
- 30 Several depressions that hold water after rainfalls dot Section 27. Two dry stream beds bisect
- 31 the southern portion of the Section from the northwest to the southeast, outside the boundaries
- 32 of the proposed facility (Figure 3-16). The US ACE has determined that these ephemeral
- 33 surface waters are not jurisdictional wetlands (USACE, 2011).
- 34 The nearest surface waters flow through Monument Draw, which is an ephemeral stream that
- 35 can have large flows (Leedshill-Herkenhoff, Inc. et al., 2000). The headwaters of Monument
- 36 Draw's nearest tributary is approximately 4 km (2.5 mi) from the nearest Section boundary and
- the main reach is approximately 10 km (6 mi) from the nearest Section boundary. The nearest
- 38 permanent lake is approximately 32 km (20 mi) southwest of the proposed IIFP site
- 39 (Figure 3-17). The site is in an area classified as an undetermined risk for flooding (Zone D) by
- 40 the Federal Emergency Management Agency (FEMA) (Figure 3-18) (eHow, undated).
- 41 Properties in Zone D lie outside areas that are known floodplains, but may still flood.

### 1 Table 3-16. Summary of City of Hobbs Municipal Water System Groundwater Water

2 Quality, 2005 - 2009

	MCL <sup>a</sup> (µg/L <sup>b</sup> )	Number of Detections	Detected Concentrations (µg/L <sup>b</sup> )		
Parameter			Minimum	Maximum	Average
1,2-Dichloroethane	5	3	0.47	0.61	0.52
Antimony, Total	6	4	0.09	0.13	0.11
Arsenic	10	13	6.5	8.1	7.29
Barium	2,000	13	43.51	89	69.77
Benzene	5	2	0.58	0.81	0.70
Beryllium, Total	4	1	0.25	0.25	0.25
Bromodichloromethane	100	3	0.08	0.3	0.16
Bromoform	100	4	0.092	12	6.43
Chloroform	100	4	0.057	0.24	0.13
Chromium	100	13	2.9	18.8	7.09
Combined Uranium	30	6	0.00321	0.00927	0.01
Dibromochloromethane	100	3	0.055	0.37	0.23
Dichloromethane	5	5	4.35	5.62	4.89
Ethylbenzene	700	1	0.50	0.50	0.50
Fluoride (mg/L)	4	13	0.719	1.13	0.91
Gross Beta Particle Activity (pCi/L)	4	6	2.869	7.305	4.33
Iron (mg/L)	0.3 <sup>c</sup>	1	0.0134	0.0134	0.0134
Nickel	100	13	0.3	3.51	1.46
Nitrate (as N) (mg/L)	10	12	2.69	5.82	4.01
Nitrate plus Nitrite (as N) (mg/L)	10	30	2.7	6.97	4.24
pH (standard units)	6.5 to 8.5 <sup>c</sup>	1	7.24	7.24	7.24
Radium-226 (pCi/L)	5	2	0.175	0.382	0.28
Radium-228 (pCi/L)	5	1	1.082	1.082	1.082
Selenium	50	13	0.00589	18	5.24
Total Haloacetic Acids)	60	11	1	105.3	14.01
Total Trihalomethanes	80	20	0.602	13.95	6.85
Thallium, Total	2	2	0.05	0.05	0.05
Xylenes, Total	10,000	6	0.7	2.05	1.37

Note: Includes water quality data for five ground storage reservoirs and Well 5, which pumps directly into the distribution system. Samples were collected after the raw water had been chlorinated.

Source: Stephens & Associates, 2009. <sup>a</sup> Maximum contaminant level specified in EPA National Primary Drinking Water Regulations (40 CFR 141 (2010)) <sup>b</sup> Unless otherwise noted

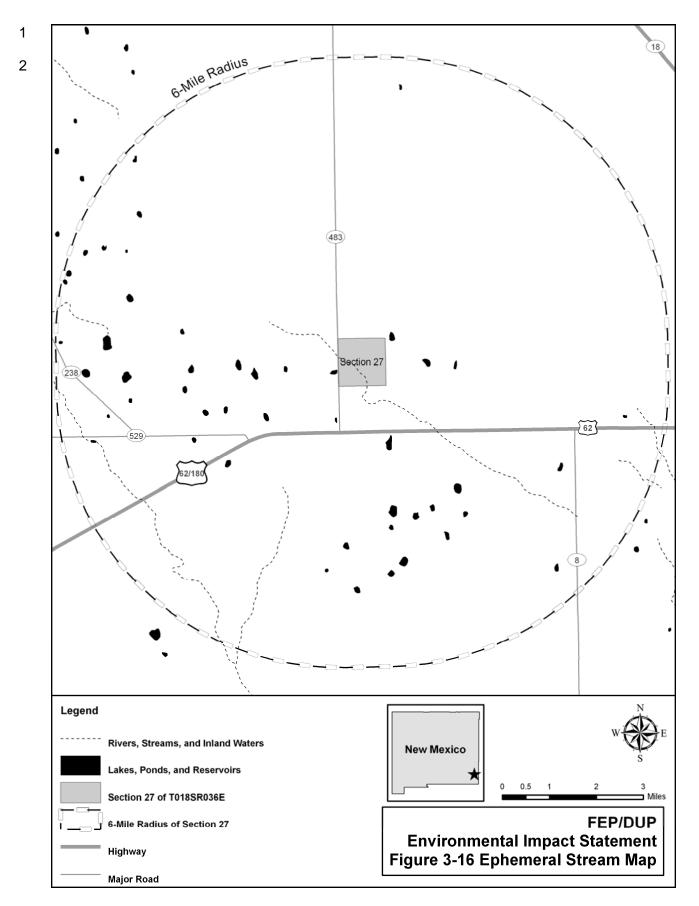
<sup>c</sup> EPA National Secondary Drinking Water Regulations (40 CFR 143 (2010))

 $\mu g/L = micrograms per liter$ 

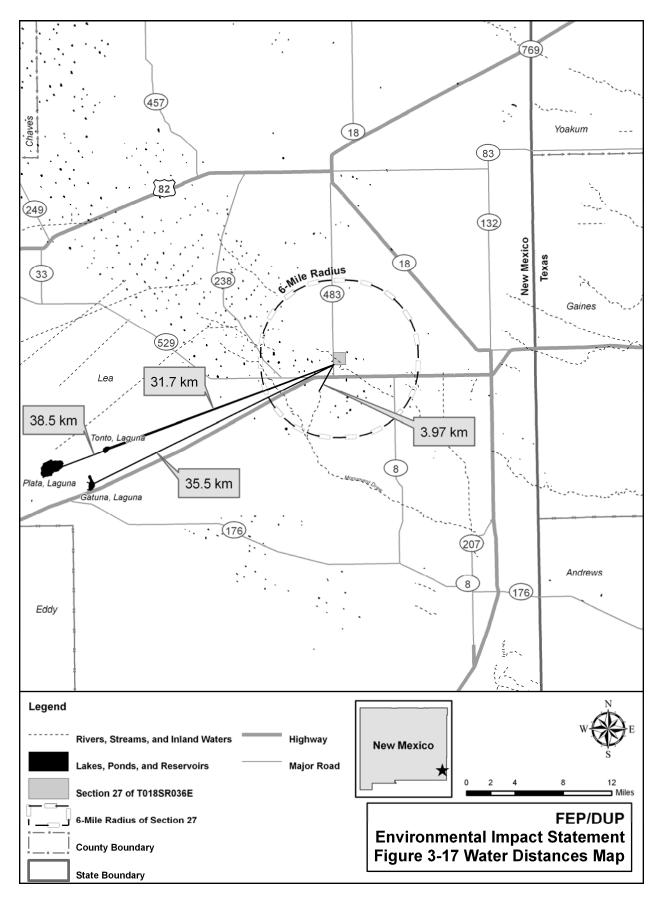
MCL = maximum contaminant level

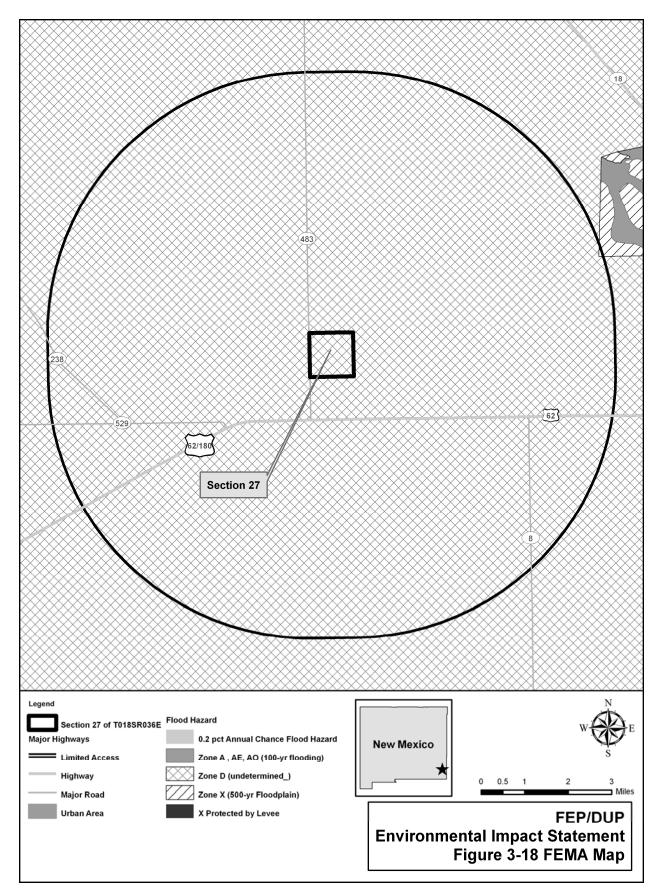
mg/L = milligrams per liter

pCi/L = picocuries per liter









# 1 3.8 Ecological Resources

2 This section describes the ecological communities on the 259-ha (640-ac) proposed IIFP site,

3 which includes the 16-ha (40-ac) proposed facility, and in the vicinity of the proposed site. It

also discusses important species that occur or have the potential to occur on the site or in the

5 vicinity, and habitats in the vicinity that are important to those species.

6 Surveys were conducted for IIFP for vegetation and wildlife, including the dunes sagebrush

7 lizard (Sceloporus arenicolus) and the lesser prairie chicken (Tympanuchus pallidicintus), two

8 Federal candidate species (GL Environmental, 2010c; GL Environmental, 2010d; SORA, 2011).

9 The dunes sagebrush lizard's range encompasses the IIFP site and a BLM resource

10 management plan has been proposed to preserve habitat for the lesser prairie-chicken and the

11 dunes sagebrush lizard, roughly 11 km (7 mi) from the IIFP site, and create a travel corridor for 12 the lesser prairie-chicken roughly 52 km (32 mi) from the site, as discussed in Section 3.8.6.2

12 the lesser prairie-chicken roughly 52 km (32 mi) from the site, as discussed in Section 3.8.6.3.

# 13 **3.8.1 Ecosystems in the Proposed Facility**

14 As described in Section 3.6.1, the site is on the Llano Estacado of the Southern High Plains

15 physiographic region. The western portion of the Llano Estacado supports shortgrass prairie

16 habitat, and the southern portion is transitional to the more arid Chihuahuan Desert. The site

17 lies in a transitional zone between two distinct ecoregions: Western Great Plains Shortgrass

18 Prairie and Apacherian-Chihuahuan Mesquite Upland Scrub (Figure 3-19) (USGS, 2010b).

# 19**3.8.1.1**Western Great Plains Shortgrass Prairie

20 Western Great Plains Shortgrass Prairie habitat covers approximately 55 percent of the

21 proposed site. The short grasses that dominate the system are extremely drought- and grazing-

22 tolerant. This ecosystem is characterized by blue grama grass (Bouteloua gracilis). Scattered

shrub and dwarf-shrub species such as sand sagebrush (*Artemisia filifolia*), prairie sagewort

24 (*Artemisia frigida*), little sagebrush (*Artemisia tridentate*), fourwing saltbush (Atriplex

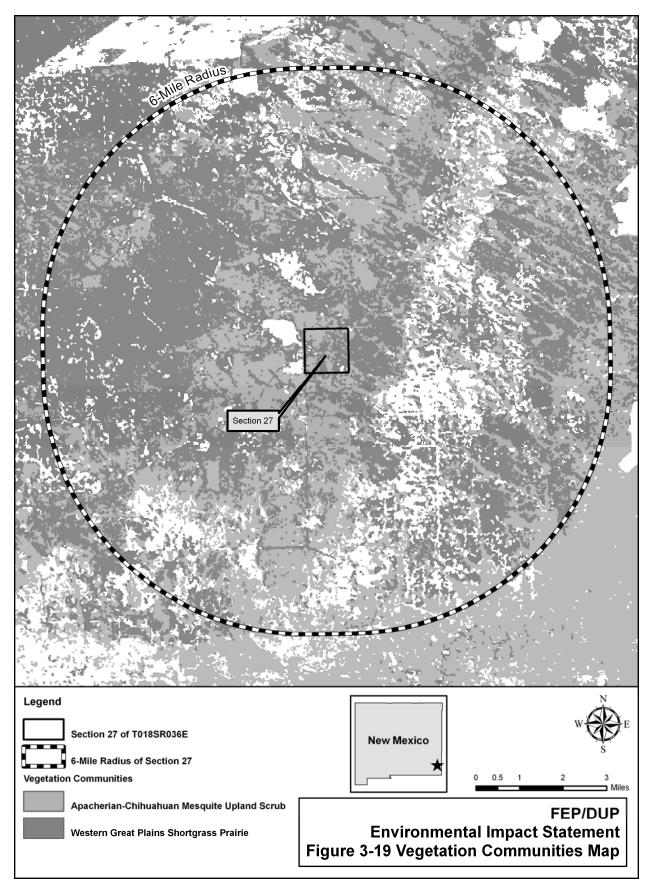
25 canescens), crispleaf buckwheat (*Eriogonum effusum*), broom snakeweed (*Gutierrezia* 

26 sarothrae), and pale desert-thorn (*Lycium pallidum*) may also be present. Climate, fire, and

27 grazing maintain this system (NatureServe, 2009; USGS, 2010b).

# 28 **3.8.1.2** Apacherian-Chihuahuan Mesquite Upland Scrub

29 Apacherian-Chihuahuan Mesquite Upland Scrub habitat covers approximately 45 percent of the 30 proposed site. This ecosystem often occurs as invasive upland shrublands such as those that 31 are concentrated in the foothills and piedmont of the Chihuahuan Desert (NatureServe, 2009). 32 Vegetation is dominated typically by honey mesquite (Prosopis glandulosa) or velvet mesquite 33 (Prosopis velutina) and succulents. Grass cover is typically low and composed of desert 34 grasses such as low woollygrass (Dasyochloa pulchella), bush muhly (Muhlenbergia porteri), 35 curlyleaf muhly (Muhlenbergia setifolia), and tobosagrass (Pleuraphis mutica) (NatureServe, 2009). During the last century, the area occupied by this ecosystem has increased through 36 37 conversion of desert grasslands as a result of drought, overgrazing by livestock, and decreases 38 in fire frequency (NatureServe, 2009; USGS, 2010b).



# 1 **3.8.1.3 Wetland and Riparian Habitat**

As described in Section 3.7.2, there are no wetlands or stream systems within the footprint of the proposed facility. Depressions that hold ephemeral water, which are located throughout Section 27, are important breeding and nursery sites for amphibians, and can be important stopovers for migrating waterfowl and shorebirds. Vegetated arroyos, such as the one running across the southern part of Section 27 (and outside the 16-ha [40-ac] facility footprint), serve as excellent wildlife corridors, and nesting habitat for birds (New Mexico Department of Game and Fish [NMGF] correspondence in Appendix B).

# 9 **3.8.2** Vegetation of the Proposed Facility

Most of the plant species on the proposed facility are typical of Plains-Mesa Grassland and
Desert Grassland communities (Dick-Peddie, 1993). These communities are characterized by
significant amounts of grasses and less than 10 percent of total cover being forbs and shrubs
(Dick-Peddie, 1993).

14 A vegetation survey was conducted by GL Environmental on behalf of IIFP at the proposed 16-15 ha (40-ac) facility on October 16, 2010 to determine total vegetative cover and relative cover (GL Environmental, 2010c). Total vegetative cover represents the percentage of ground that 16 17 has living vegetation on it compared to bare ground or litter. Relative cover represents the 18 fraction of total vegetative cover that is composed of a certain species or category of plants (e.g., perennial plants). Total vegetative cover is approximately 45 percent with 98 percent of 19 20 this cover consisting of perennial grasses, including blue grama, burrograss (Scleropogon 21 bevifolius), black grama (Bouteloua eripoda), and James Galleta grass (Pleuraphis jamesii). Shrubs included honey mesquite and hedgehog cactus (Echinocereus sp.). Forbs on the site 22 23 included Texas croton (Croton texensis), Texas blueweed, (Helianthus ciliaris), and curly cup 24 gumweed (Grindelia squarrosa) (GL Environmental, 2010c).

# 25 **3.8.3** Wildlife that Could Occur on the Site and Proposed Facility

26 Wildlife that could occur on the IIFP site include species typical of arid grassland and desert 27 habitats. Table 3-17 lists mammals, birds, amphibians, and reptiles that could be present on the 28 site, based on habitat requirements, and presents information regarding their preferred habitats. 29 The table was compiled from the lesser prairie-chicken survey (SORA, 2011) conducted by SORA on behalf of IIFP for the proposed site in April 2011 and surveys conducted in 2004 for 30 the Louisiana Enrichment Services (LES) National Enrichment Facility, located approximately 31 33 km (20 mi) southeast of the proposed IIFP (NRC, 2005). Comparison with the LES site is 32 33 appropriate because both facilities are in the transition zone from the shortgrass prairie to the 34 Chihuahuan desert (USDA, 2004).

35 A diverse assemblage of animals, including several commercially and recreationally important 36 game species are typical of this habitat. Pronghorn "antelope" (Antilocapra americana) and 37 mule deer (Odocoileus hemionus) are plentiful in eastern New Mexico (NMGF, 2009). NMGF 38 has assigned sections of the State to specific Antelope Management Units in order to better 39 manage pronghorn antelope populations. The proposed IIFP site is within Antelope 40 Management Unit 26, one of several management units in southeastern New Mexico. An 41 estimated 44 pronghorn were harvested from this Management Unit in 2007-2008 (NMGF, 42 2008a). The site is also a part of New Mexico Game Management Unit 31. Approximately 43 500 mule deer were harvested from Game Management Unit 31 in 2009 (NMGF, 2010a).

# 1 Table 3-17. Mammal, Bird, Amphibian, and Reptile Species Likely to be Present at the 2 Proposed Site and Vicinity

Common Name	Scientific Name		
Mammals		Preferred Habitat	
Black-tailed jackrabbit	Lepus californicus	Grasslands and open areas	
Black-tailed prairie dog	Cynomys Iudovicianus	Shortgrass prairie	
Cactus mouse	Peromyscus eremicus	Grasslands, prairies, and mixed vegetation	
Collared peccary	Dicotyles tajacu	Brushy, semi-desert, chaparral, mesquite, and oaks	
Coyote	Canis latrans	Open space, grasslands, and brush country	
Deer mouse	Peromyscus maniculatus	Grasslands, prairies, and mixed vegetation	
Desert cottontail	Sylvilagus audubonii	Arid lowlands, brushy cover, and valleys	
Mule deer	Odocoileus hemionus hemionus	Desert shrubs, chaparral, and rocky uplands	
Ord's kangaroo rat	Dipodomys ordii	Hard desert soils	
Plain's pocket gopher	Geomys bursarius	Deep soils of the plains	
Pronghorn	Antilocapra americana	Sagebrush flats, plains, and deserts	
Raccoon	Procyon lotor	Brushy, semi-desert, chaparral, and mesquite	
Southern Plains woodrat	Neotoma micropus	Grasslands, prairies, and mixed vegetation	
Spotted ground squirrel	Spermophilus spilosoma	Brushy, semi-desert, chaparral, mesquite, and oaks	
Striped skunk	Mephitis mephitis	All land habitats	
Swift fox	Vulpes velox	Rangeland with short grasses and low shrub density	
White-throated woodrat	Neotoma albigula	Grasslands, prairies, and mixed vegetation	
Yellow-faced pocket gopher	Pappogeomys castanops	Deep soils of the plains	
Birds		Seasonal Preference	
American kestrel	Falco sparverius	Year round	
Ash-throated flycatcher	Myiarchus cinerascens	Spring	
Bewick's wren	Thyromanes bewickii	Spring and summer	
Black-chinned hummingbird	Archilochus alexandri	Spring	
Blue grosbeak	Guiraca caerulea	Summer	
Bullock's oriole	Icterus bullockii	Summer	
Cassin's sparrow	Aimophila cassinii	Spring and Fall	
Cactus wren	Campylorhynchus brunneicapillus	Year round	

# 1Table 3-17.Mammal, Bird, and Amphibian, and Reptile Species Likely to be Present at2the Proposed Site and Vicinity (Continued)

Common Name	Scientific Name	
Birds (Continued)		Seasonal Preference
Chihuahuan raven	Corvus cryptoleucus	Year round
Common raven	Corvus corax	Summer and winter
Crissal thrasher	Toxostoma dorsale	Migrant
Eastern meadowlark	Sturnella magna	Year round
European starling	Sturnus vulgaris	Year round
Gambel's quail	Lophortyx gambelii	Rare
Great-tailed grackle	Quiscalus mexicanus	Year round
Green-tailed towhee	Pipilo chlorurus	Migrant
Horned lark	Eremophila alpestris	Spring
House finch	Carpodacus mexicanus	Spring and summer
Killdeer	Charadrius vociferus	Spring and summer
Lark bunting	Calamospiza melanocorys	Winter
Lark sparrow	Chondestes grammacus	Spring and summer
Loggerhead shrike	Lanius Iudovicianus	Summer
Long-eared owl	Asio otus	Summer and winter
Mallard	Anas platrhynchos	Spring
Mourning dove	Zenaida macroura	Spring and summer
Nighthawk	Chordeiles minor	Spring
Northern mockingbird	Mimus polyglottos	Summer
Northern bobwhite	Colinus virginianus	Spring
Pyrrhuloxia	Cardinalis sinuatus	Winter
Red-tailed hawk	Buteo jamaicensis	Winter
Red-winged blackbird	Agelaius phoeniceus	Year round
Roadrunner	Geococcyx californianus	Uncommon
Sage sparrow	Amphispiza belli	Uncommon
Say's phoebe	Sayornis saya	Spring
Scaled quail	Callipepla squamata	Spring and summer
Scissor-tailed flycatcher	Tyrannus forficatus	Migrant
Scott's oriole	Icterus parisorum	Summer and winter
Swainson's hawk	Buteo swainsoni	Summer
Turkey vulture	Cathartes aura	Summer
Vermillion flycatcher	Pyrocephalus rubinus	Winter and migrant
Vesper sparrow	Pooecetes gramineus	Spring
Western burrowing owl	Athene cunicularia hypugaea	Spring
Western kingbird	Tyrannus verticalis	Summer

#### 1 Table 3-17. Mammal, Bird, and Amphibian, and Reptile Species Likely to be Present at 2 the Proposed Site and Vicinity (Continued)

Common Name	Scientific Name	
Amphibians/Reptiles		Preferred Habitat
Coachwhip	Masticophis flagellum	Mixed grass prairie and desert grasslands
Collared lizard	Crotaphytus collaris	Desert grasslands
Eastern fence lizard	Sceloporus undulates	Mixed grass prairie and desert grasslands
Garter snake	Thamnophis sp.	Desert grasslands
Ground snake	Sonora semiannulata	Desert grasslands
Longnose leopard lizard	Gambelia wislizenii	Mixed grass prairie and desert grasslands
Lesser earless lizard	Holbrookia maculata	Mixed grass prairie and desert grasslands
Longnosed snake	Rhinocheilus lecontei	Desert grasslands
Ornate box turtle	Terrapene ornate ornata	Desert grasslands and shortgrass prairie
Pine-gopher snake	Pituophis melanoleucus	Shortgrass prairie and desert grasslands
Plains blackhead snake	Tantilla nigriceps	Shortgrass prairie and desert grasslands
Plains spadefoot toad	Spea bombifrons	Shallow to standing pools of water
Rattlesnakes	Crotalus sp.	Shortgrass prairie and desert grasslands
Six-lined racerunner	Cnemidophorus sexlineatus	Mixed grass prairie and desert grasslands
Tiger salamander	Ambystoma tigrinum	Tall-grass and mixed prairie
Texas horned lizard	Phrynosoma cornutum	Desert grasslands
Western whiptail lizard	Cnemidophorus tigris	Mixed grass prairie and desert grasslands

Source: NRC, 2005; USDA, 2004; eBird, 2011; SORA, 2011

3

4 Lea County also provides opportunities to hunt small birds, most notably scaled quail (*Callipepla* 

5 squamata) and Northern bobwhite (Colinus virginianus). Scaled quail occur primarily in semi-

6 arid rangelands with mixed scrub communities (shrubs, grasses, and bare ground) (NMGF,

7 2008b). The vegetation on the proposed IIFP site provides habitat for scaled quail. Northern

8 bobwhites also occur in southeastern New Mexico, including Lea County (NMGF, 2008b).

Northern bobwhite habitat in New Mexico is characterized by large expanses of native warm weather grasses mixed with annual weeds and legumes, with dense, brushy areas for escape

10 weather grasses mixed with annual weeds and legumes, with dense, brushy areas for escape 11 cover and roosting (NMGF, 2008b). The near absence of dense thickets on the proposed IIFP

12 site suggests that it offers only marginal Northern bobwhite habitat.

### 1 3.8.4 Wildlife Travel Corridors for Resident and Migratory Species

### 2 **3.8.4.1 Migratory Species**

3 Southeastern New Mexico, including Lea County, is within the Central Flyway, one of the four 4 major North American bird migration corridors between nesting and wintering grounds (CFC, 5 undated; TPWD, 2007). Birds of prey associated with the Central Flyway include the American 6 kestrel (Falco sparverius), ferruginous hawk (Buteo regalis), Swainson's hawk (Buteo 7 swainsoni) and others. Waterfowl that use the Central Flyway to move between breeding areas 8 in Canada and wintering areas in Texas and Mexico include the mallard (Anas platrhynchos), 9 American widgeon (Anas americana), green-winged teal (Anas crecca) and others. Songbirds 10 that migrate along the Central Flyway include the American goldfinch (Spinus tristis), Western kingbird (Tyrannus verticalis), lark bunting (Calamospiza melanocorys), vesper sparrow 11 (Pooecetes gramineus) and others. Common shorebirds associated with the Central Flyway 12 13 include the killdeer (Charadrius vociferus), greater yellowlegs (Tringa melanoleuca), spotted 14 sandpiper (Actitis macularia), least sandpiper (Calidris minutilla) and others (Stokes and Stokes, 15 1996). Depending on the availability of food and water that may be temporarily present in the depressions that dot Section 27 during seasonal migrations, migratory birds such as these could 16 17 occasionally be present on or in the vicinity of the site.

### 18 3.8.4.2 Resident Species

19 Wildlife corridors are typically linear habitats that link larger habitats. They can serve a region

20 (e.g., a river followed by migratory waterfowl), a landscape (e.g., a transmission corridor right-of-

21 way that connects two natural areas), or a local site (e.g., a gully or strip of trees that deer use

to move between bedding and feeding areas). There are no terrain features at the proposed

23 IIFP site that would serve as wildlife corridors.

### 24 3.8.5 Critical Habitats

25 Under the *Endangered Species Act* "critical habitat" is defined as: (1) specific areas within the

26 geographical area occupied by the [listed] species at the time of listing, if they contain physical

or biological features essential to conservation, and those features may require special

28 management considerations or protection; and (2) specific areas outside the geographical area

occupied by the [listed] species if the agency determines that the area itself is essential forconservation.

The nearest critical habitat is the Pecos River, approximately 146 km (91 mi) northwest of the site, which supports the Pecos bluntnose shiner (*Notropis simus pecosensis*). This fish is listed

as Federally threatened (USFWS, 2010a).

## 34 **3.8.6** Wildlife Sanctuaries, Wildlife Management Areas, Refuges, and Preserves

Wildlife sanctuaries, management areas, refuges, and preserves are areas designated by the
 NM GF as open to wildlife-associated recreation activities beyond the traditional uses of hunting
 and fishing.

## 38 3.8.6.1 Green Meadow Lake

- 39 Green Meadow Lake is a New Mexico-designated Wildlife Area approximately 16 km (10 mi)
- 40 northeast from the proposed site (NMGF, Undated 1). Migratory waterfowl using the Central
- 41 Flyway may rest at the lake during migrations.

### 1 **3.8.6.2 Prairie Chicken Wildlife Area**

The New Mexico-designated Prairie Chicken Wildlife Area comprises parcels throughout
southeastern New Mexico that provide habitat for the preservation and restoration of the lesser
prairie-chicken (NMGF, Undated 2). The closest Prairie Chicken Wildlife Area is more than
80 km (50 mi) from the proposed site.

# 6 3.8.6.3 Lesser Prairie-Chicken Habitat Preservation Area of Critical Environmental 7 Concern and Proposed Lesser Prairie-Chicken Expansion Corridor

8 In 2008, the BLM issued a Record of Decision (ROD) to implement a resource management
9 plan (RMP) for all resources on approximately 343,983 surface ha (850,000 surface ac) of
10 public land in parts of Chaves, Eddy, Lea, and Roosevelt Counties in southeastern New Mexico.

To meet some of the objectives of this RMP, the BLM will establish a 23,472-ha (58,000-ac)

12 Lesser Prairie-Chicken Habitat Preservation Area of Critical Environmental Concern (ACEC) to

13 maintain and enhance habitat for the lesser prairie-chicken and the dunes sagebrush lizard.

14 The entire RMP area lies west and south of the proposed facility location; the nearest part of the

- 15 RMP area is approximately 11 km (7 mi) due south of the site (Figure 3-20) (BLM, 2008).
- 16 Additionally, the BLM has proposed a Lesser Prairie-Chicken Expansion Corridor in

17 southeastern New Mexico in order to maintain a north-south travel way for lesser prairie-

18 chickens. No final decision has been made about the corridor (BLM, 2010) which is 51.5 km

19 (32 mi) from the proposed site at its nearest boundary (Figure 3-20).

The IIFP proposed site does not provide optimal habitat for the lesser prairie-chicken and is not included in the ACEC nor in the proposed corridor.

### 22 **3.8.7** Special-Status Species

23 The *Endangered Species Act* defines an endangered species as any species which is in danger

of extinction throughout all or a significant portion of its range, and a threatened species as any

species which is likely to become an endangered species within the foreseeable future

throughout all or a significant portion of its range.

- According to the New Mexico Rare Plant Technical Council there are no special-status plant
   species in Lea County (NMRPTC, 1999).
- 29 The U.S. Fish and Wildlife Service (USFWS) maintains lists of endangered and threatened

30 species, candidate species, and species of concern for Lea County (USFWS, 2010b; USFWS,

31 2010c). The Northern aplomado falcon (*Falco femoralis septentrionalis*), the black-footed ferret

32 (*Mustela nigripes*), and the least tern (*Sterna antillarum athalassos*) are listed as Federally

and endangered species occurring in Lea County (USFWS, 2010b; NMGF, 2010b).

34 Candidate species are those that the USFWS has sufficient information to propose that they be 35 added to the Federal list of threatened and endangered species, but the listing action has been

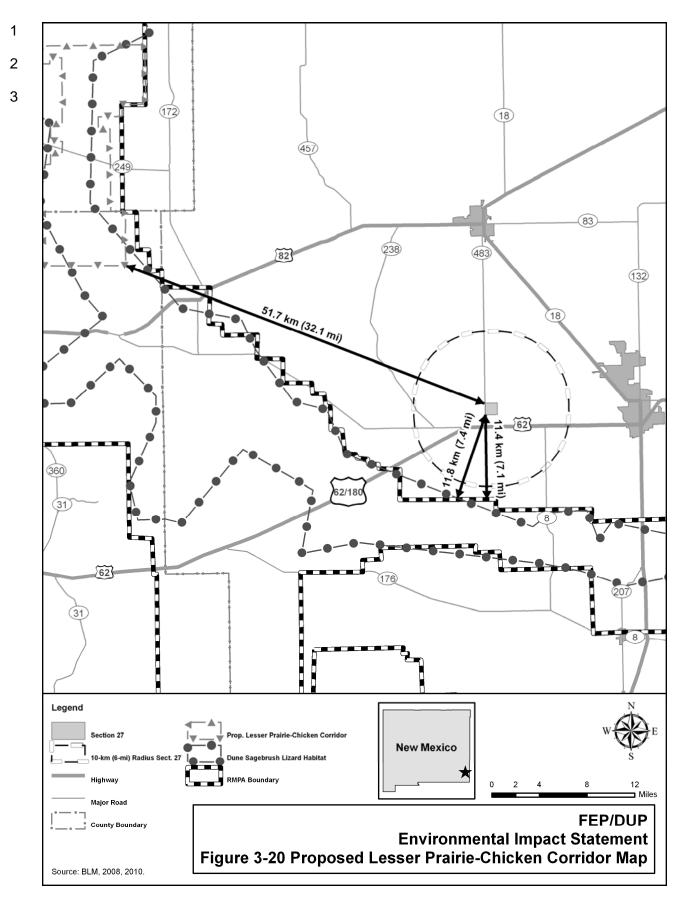
36 precluded by other higher priority listing activities. Two candidate species are listed as

37 potentially occurring in Lea County: the lesser prairie-chicken and the dunes sagebrush lizard.

38 On December 14, 2010, the USFWS issued a proposal to list the dunes sagebrush lizard as a

39 Federally endangered species (USFWS, 2010d). The USFWS also maintains a list of species

40 of concern, however, these species are not protected by law. There are eight Federal species



3-57

1 of concern in Lea County: black-tailed prairie dog (*Cynomys ludovicianus*), swift fox (*Vulpes* 

2 velox), American peregrine falcon (*Falco peregrinus anatum*), arctic peregrine falcon (*Falco* 

3 peregrinus tundrius), Baird's sparrow (Ammodramus bairdii), Bell's vireo (Vireo bellii), western

4 burrowing owl (*Athene cunicularia hypugaea*), and the yellow-billed cuckoo (*Coccyzus* 

5 *americanus*) (USFWS, 2010b).

Based on the best available information, the swift fox and western burrowing owl could occur on
or visit the proposed site. It is unlikely that the dunes sagebrush lizard (GL Environmental,

8 2010d) or the lesser prairie-chicken (SORA, 2011) would occur at the site. The black-tailed

9 prairie dog has not been reported as occurring within Lea County; and the American peregrine

10 falcon, arctic peregrine falcon, and Baird's sparrow have been reported only rarely or very rarely

11 in Lea County. No preferred habitat for the Northern aplomado falcon, least tern, black-footed

12 ferret, Bell's vireo, or yellow-billed cuckoo occurs on the proposed site.

13 Endangered, threatened, candidate species, and species of concern listed by the USFWS and

14 the State of New Mexico for Lea County are described in the following sections and presented

15 in Table 3-18.

# Table 3-18. Rare, Threatened or Endangered Species Listed for Lea County, New Mexico

Common Name	Scientific Name	Federal Status <sup>a</sup>	State Status <sup>a</sup>
Mammals			
Black-footed ferret	Mustela nigripes	E <sup>2</sup>	-
Black-tailed prairie dog	Cynomys Iudovicianus	S <sup>2</sup>	-
Swift fox	Vulpes velox	S <sup>1</sup>	-
Birds			
American peregrine falcon	Falco peregrinus anatum	S <sup>2</sup>	$T^1$
Arctic peregrine falcon	Falco peregrinus tundrius	S <sup>2</sup>	$T^1$
Baird's sparrow	Ammodramus bairdii	S <sup>2</sup>	$T^1$
Mammals			
Bald eagle	Haliaeetus leucocephalus	-	$T^1$
Bell's vireo	Vireo bellii	S <sup>2</sup>	$T^1$
Broad-billed hummingbird	Cynanthus latirostris magicus	-	$T^1$
Least tern <sup>b</sup>	Sterna antillarum athalassos	E <sup>1</sup>	E <sup>1</sup>
Lesser prairie-chicken	Tympanuchus pallidicinctus	C <sup>2</sup>	-
Northern aplomado falcon	Falco femoralis septentrionalis	E <sup>2</sup>	E <sup>1</sup>
Western burrowing owl	Athene cunicularia hypugaea	S <sup>2</sup>	-
Yellow-billed cuckoo	Coccyzus americanus	S <sup>2</sup>	-
Amphibians/Reptiles			
Dunes sagebrush lizard	Sceloporus arenicolus	PE <sup>3</sup>	E <sup>1</sup>

Sources: <sup>1</sup>NMGF, 2010b; <sup>2</sup>USFWS, 2010b; <sup>3</sup>USFWS, 2010d

<sup>a</sup> C = Candidate, E = Endangered, T = Threatened, S = Species of Concern, PE = Proposed Endangered, , - = Not listed.

<sup>b</sup> The least tern is not listed by the USFWS as occurring in Lea County, however, it is listed by the New Mexico Department of Game and Fish as occurring in Lea County.

### 1 3.8.7.1 Federally Endangered Species

#### 2 Northern Aplomado Falcon

3 The Northern aplomado falcon is listed as both a Federal and State endangered species. The

4 preferred habitat in New Mexico for this species consists of open yucca desert land from the Rio

5 Grande westward and north to Deming and Separ. The few nests known to occur in New

6 Mexico were in areas of yucca grassland (USGS, 2005b; NMGF, 2010c). This habitat does not

7 occur on the proposed site.

### 8 Black-Footed Ferret

9 The black-footed ferret is a Federally listed endangered species, but is not listed by the State of

10 New Mexico. The historic range of the black-footed ferret included all of New Mexico; however,

11 it was extirpated from most of its range, including New Mexico, by the 1960s. Black-footed

12 ferrets are being reintroduced to their historic range, and the State of New Mexico has pursued

13 reintroduction efforts (USFWS, 2008). The black-footed ferret is limited to open habitat, the

14 same habitat used by prairie dogs: grasslands, steppe, and shrub steppe. The black-footed

15 ferret has co-evolved with the prairie dog; their ranges and habitat closely overlap; however, the

16 prairie dog has fewer protective regulations than the ferret (USFWS, 2008; USGS, 2005b). The

17 preferred habitat does not occur on the proposed site.

### 18 Least Tern

19 The least tern is Federally listed as endangered and is also listed as endangered by the State of

20 New Mexico. Its historic distribution was coincident with the major river systems of the Midwest

as its habitat includes barren shorelines of lakes, rivers, and reservoirs (USGS, 2005b). The

22 least tern has not been documented in Lea County, but has been reported as a migrant in Eddy

23 County, just west of the proposed site, and has been documented breeding at Bitter Lake

National Wildlife Refuge in Chaves County, approximately 161 km (100 mi) northwest of the

proposed site (NMGF, 2010c; USGS, 2005b). No rivers, lakes, or reservoirs occur on the site;
 therefore, no habitat for this species is present on the proposed site.

### 27 **3.8.7.2** Federally Proposed Endangered Species

### 28 Dunes Sagebrush Lizard

29 On December 14, 2010, the USFWS issued a proposal to modify the listing of the dunes

30 sagebrush lizard from its current status as a Federal candidate species to that of endangered;

31 this species is already listed as endangered by the State of New Mexico (USFWS, 2010c).

32 The range of the dunes sagebrush lizard within New Mexico appears to be confined to areas of

33 active sand dunes vegetated by shinnery oak (Quercus havardii) in the extreme southeastern

portion of the state and adjoining areas of Texas; although adjacent open habitats may be used

in some places (NMGF, 2010c). The range stretches from eastern Chaves County,

36 southernmost Roosevelt, and northernmost Lea Counties, southward and eastward into

37 northeastern Eddy and south/central Lea counties. The closest part of the range lies 11.9 km

38 (7.4 mi) south of the boundary of the facility site (Figure 3-20) (BLM, 2008; Center for Biological

Diversity, 2002). Shinnery oak and sand dunes do not occur on the proposed IIFP site and;
 therefore, it is unlikely for the dunes sagebrush lizard to occur at the proposed site

41 (GL Environmental, 2010d).

### 1 **3.8.7.3 Federal Candidate Species**

#### 2 Lesser Prairie-Chicken

3 The lesser prairie-chicken is a candidate species for Federal protection due to habitat loss

4 (USGS, 2005b). See Section 3.8.6.3 for a discussion on the BLM Lesser Prairie-Chicken ACEC 5 and proposed Lesser Prairie-Chicken Expansion Corridor.

Lesser prairie-chickens are most common in dwarf shrub-mixed grass vegetation, interspersed
with short-grass or mixed-grass habitats. They are also found in shinnery oak and bunch
sumac and squaw bush (USGS, 2005b). Lea County is historically known to have habitat for
lesser prairie-chickens, but the proposed site is at the southern periphery of their range
(BLM, 2010; SORA, 2011). The IIFP site could provide suitable habitat for the lesser prairie-chicken, though there are limited water sources on the site (SORA, 2011).

#### 12 3.8.7.4 Federal Species of Concern

#### 13 American Peregrine Falcon

14 The American peregrine falcon is Federal species of concern and is listed as threatened by the 15 State of New Mexico. It breeds in mountain areas and migrates essentially statewide; however,

16 this species has only been reported rarely in Lea County (NMGF, 2010b).

#### 17 Arctic Peregrine Falcon

18 The arctic peregrine falcon is a Federal species of concern and is listed as threatened by the

19 State of New Mexico. This species is migratory and is found in a variety of habitats including

20 forests, grasslands, and the Chihuahuan Desert Scrub (NMGF, 2010c). It is a very rare migrant

21 through the State of New Mexico, but was reported in Lea County in 2007 (NMGF, 2010b).

### 22 Baird's Sparrow

23 The Baird's sparrow is a Federal species of concern and is listed as threatened by the State of

24 New Mexico. Found in a variety of habitats ranging from desert grasslands to prairies and

25 mountain meadows, the Baird's sparrow is a transient species in eastern and southern New

26 Mexico and is considered rare to uncommon in Lea County (NMGF, 2010b).

### 27 Bell's Vireo

28 Bell's vireo is a Federal species of concern and is listed as threatened by the State of New

- 29 Mexico. It winters south of the Mexican border and is a rare summer resident in Lea County
- 30 (NMGF, 2010b). In New Mexico, this species occurs in riparian and wooded lowland habitats

31 (NMGF, 2010c), none of which occur on the proposed site.

### 32 Black-Tailed Prairie Dog

33 The black-tailed prairie dog is a Federal species of concern, but it is not listed by the State of

34 New Mexico. The black-tailed prairie dog commonly occurs in shortgrass prairie habitats

35 (USGS, 2005b; NMGF, 2010c). However, it has not been reported in Lea County (NMGF, 2010b)

36 2010b).

### 1 Swift Fox

2 The swift fox is a Federal species of concern, but it is not listed by the State of New Mexico. It

is a year-round resident throughout the State, inhabiting shortgrass, midgrass and mixed
 prairies and adapting to overgrazed pastures, plowed fields, and fencerows (NMGF, 2010c).

#### 5 Western Burrowing Owl

6 The Western burrowing owl is a Federal species of concern, but it is not listed by the State of

7 New Mexico. Habitats include well-drained grasslands, prairies, steppes, deserts, and

8 agricultural lands. The owls normally migrate south in late fall, but may not migrate if there are

9 abandoned mammal burrows, which the owl uses for nests (NMGF, 2010c). This species has

been reported only in the summer in Lea County; however, it has been documented as a year

11 round resident in southern New Mexico (USGS, 2005b; NMGF, 2010c).

#### 12 Yellow-Billed Cuckoo

13 The yellow-billed cuckoo population in eastern New Mexico is listed as a Federal species of

14 concern, while the population in western New Mexico is a Federal candidate species; but it is

15 not listed by the State of New Mexico. Yellow-billed cuckoos are often associated with riparian

16 forests and deciduous woodlands (USGS, 2005b; NMGF, 2010c). They have been reported to

17 occur in Lea County during the fall (USGS, 2005b; NMGF, 2010b).

### 18 **3.8.7.5** New Mexico Threatened Species

### 19 Bald Eagle

20 The bald eagle was removed from the Federal endangered and threatened species list in 2007;

21 however, it remains listed as threatened by the State of New Mexico and it still receives

22 protection under the Bald and Golden Eagle Protection Act, Lacey Act, and Migratory Bird

23 *Treaty Act.* It is a rare visitor to Lea County (NMGF, 2010b).

### 24 Broad-billed Hummingbird

25 The broad-billed hummingbird is listed as a threatened species by the State of New Mexico. It

is rare in Eddy County (adjacent to Lea County) and is not known to occur in Lea County. It is

usually associated with riparian woodlands (NMGF, 2010c), none of which occur on theproposed site.

### 29 **3.9 Socioeconomics and Environmental Justice**

30 This section describes the socioeconomic resources that have the potential to be affected by

31 the construction and operation, and decommissioning of the IIFP facility at a rural site near

32 Hobbs, New Mexico. The section is divided into six major subsections: (1) demography,

including minority and low-income populations (environmental justice); (2) employment and

income; (3) taxes; (4) housing; (5) public utilities; and (6) public services. These subsections

35 include discussions of spatial (e.g., regional, vicinity, and site) and temporal (e.g., 10-year

36 increments of population growth) considerations, where appropriate. Supporting analyses are

37 provided in Appendix D – Socioeconomics.

- 1 NRC staff collected and analyzed regional socioeconomic data, including the commuting points
- 2 of origin and destination of all workers among Lea County and its neighboring counties, to
- 3 determine the appropriate socioeconomic ROI.

4 The NRC staff considered counties with their land area mostly within the 80-km (50-mi) radius of

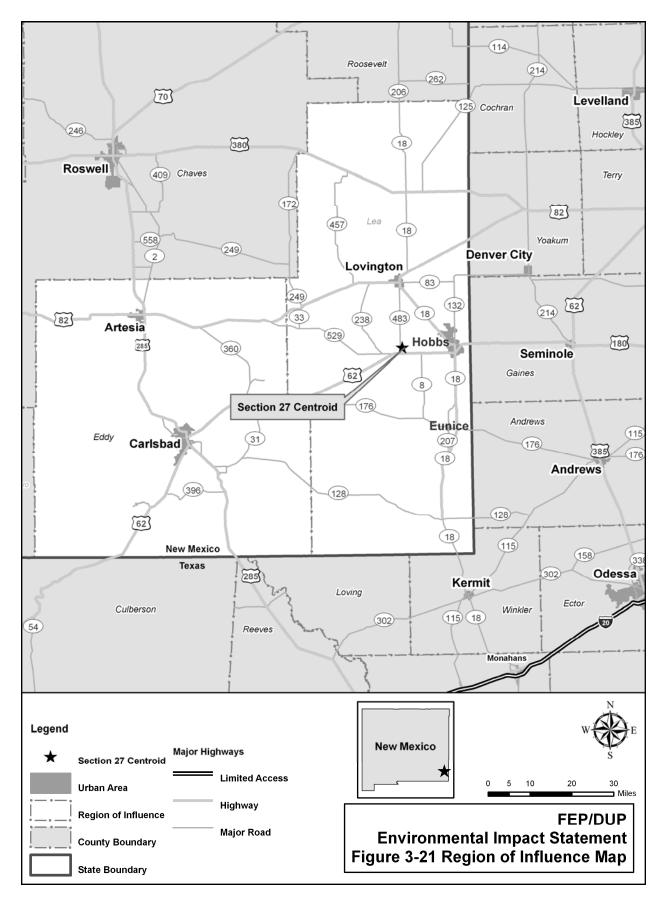
- 5 the site, or with a small portion of the area within the 80-km (50-mi) radius, but with a large
- 6 population center within the 80-km (50-mi) radius, which was assumed to be a reasonable
- 7 commuting distance. Two counties in New Mexico and three counties in Texas have these
- 8 characteristics: Lea County and Eddy Counties, in New Mexico, and Andrews, Gaines, and
- 9 Yoakum Counties, in Texas.
- 10 Commuting patterns of working residents in Lea County demonstrate a preference for a work
- site in Lea County, and residents of the surrounding counties have demonstrated a reluctance
- 12 to drive to a worksite in Lea County. However, Carlsbad and the Waste Isolation Pilot Plant are
- 13 in Eddy County, approximately 80 km (50 mi) from the proposed site, and some residents with
- the appropriate skill set for the IIFP facility may commute to the proposed IIFP facility. Despite
- the limited employment opportunities in Andrews, Gaines, and Yoakum Counties, few residents
- 16 of those counties work in Lea County, even with its larger employment base. Therefore, it is
- 17 reasonable to assume that most of the IIFP workforce will come from Lea or Eddy Counties.
- 18 Changes in population are the key driver of impacts to socioeconomics. Therefore, the
- 19 proposed action has the potential to impact socioeconomics (employment, population, income,
- 20 housing, infrastructure, and community services) within Lea and Eddy Counties, because those
- are the counties most likely to incur population increases due to the proposed action, and it is
- 22 unlikely to affect socioeconomic variables in the Texas counties.
- 23 Based on this analysis, NRC staff assumes that the socioeconomic ROI for this project is Lea
- and Eddy Counties, New Mexico. The majority of the socioeconomic impacts would be
- expected to occur in Lea County because the proposed IIFP site is in Lea County, and
- because of Lea County's population characteristics, commuting patterns, and amenities. See
- Figure 3-21 for the counties and major populated areas within the ROI.

# 28 **3.9.1 Demography**

# 29 **3.9.1.1 Populations within the Socioeconomic ROI**

- 30 The socioeconomic ROI comprises Lea and Eddy Counties, New Mexico. The proposed IIFP
- 31 site would be in unincorporated Lea County, New Mexico. The nearest population center,
- 32 Hobbs, is approximately 22.5 km (14 miles) east of the proposed site. The nearest residence is
- approximately 2.6 km (1.6 mi) northwest of the proposed site (Figure 3-2).
- 34 Table 3-19 lists selected population characteristics of the counties in the ROI, and for
- 35 comparison, New Mexico. Population characteristics, including race, ethnicity, and population
- 36 density of the counties in the ROI broadly reflect those same characteristics in New Mexico.
- The ROI 2009 estimated population of 112,938 is about 5.6 percent of the 2009 estimated New
- 38 Mexico population (Table 3-19). The racial and Hispanic demographics of the ROI residents
- 39 generally reflect the racial and Hispanic demographics of residents in New Mexico as a whole.
- However, the ROI has a noticeably greater percentage than the state of persons who identified
   themselves as of the white race and a markedly smaller percentage of persons who identified
- 41 memserves as or the white race and a markedly smaller percentage of persons who identifie
   42 themselves as "American Indian and Alaskan Native." Both ROI counties are sparsely
- 43 populated, as is New Mexico. New Mexico's average density is 15 persons per square mile,





#### 1 Table 3-19. Select Population Characteristics of Counties within the ROI and the State

#### 2 of New Mexico

	New Mexico	Lea County	Eddy County
Population, 2009 estimate <sup>a</sup>	2,009,671	60,232	52,706
White, percent	83.6	90.5	93.5
Black, percent	3.1	5.8	2.5
American Indian and Alaskan Native, percent	9.7	1.4	1.6
Asian, percent	1.5	0.7	0.8
Native Hawaiian and other Pacific Islander, percent	0.2	0.1	0.2
Two or more races, percent	1.9	1.5	1.4
Hispanic or Latino Origin, percent <sup>b</sup>	45.6	49.6	43.4
Average Family Size, 2008 <sup>c</sup>	3.23	2.93	3.04
Land Area, 2000, square mile <sup>a</sup>	121,356	4,393	4,182
Persons per square mile, 2000 <sup>a</sup>	15.0	12.6	12.4

3 Source:

<sup>a</sup> USCB, 2010a

<sup>b</sup> Hispanics may be of any race, so are also included in applicable race categories

6 ° USCB, 2010b

and Lea and Eddy counties' densities are between 12 and 13 persons per square mile. The
 average density in the United States is about 80 persons per square mile (USCB, 2010a). The

10 average density in the United States is about 80 persons per square mile (USCB, 2010a). The 11 average family size in Lea County (2.93 people) and in Eddy County (3.04 people) is smaller

12 than the average family size in New Mexico (3.23 people) (USCB, 2010b).

Table 3-20 provides 2009 estimated population information for Lea and Eddy Counties and their
incorporated municipalities. In 2009, the population of Lea County was estimated to be 60,232
(USCB, 2010c). Slightly more than half of the county's population resides in Hobbs, the largest
municipality in the county (USCB, 2010d). Hobbs is the largest city in southeastern New Mexico
and serves as a commercial center for the population within the 80-km (50-mi) radius of the
proposed site. The Lea County seat, Lovington, had an estimated 2009 population of 10,108

19 (USCB, 2010d). Other incorporated communities in the county include Eunice, Jal, and Tatum.

20 Tables 3-21 and 3-22 provide historic populations, population estimates, and population

21 projection data, including average annual growth rates, for the counties in the ROI, and for

comparison, New Mexico. Historically, the population growth rates in the ROI counties have

23 generally lagged the population growth rate of New Mexico. The projected population growth

rates for the counties also lag the projected growth rates for the state.

In 2009, the Eddy County population was estimated to be 52,706 (USCB, 2010a). Carlsbad, the

county seat, is the largest city in the county with approximately half of the county population

27 (USCB, 2010d). Northeastern sections of Carlsbad are within 80 km (50-mi) of the proposed

site (Figure 3-1) but most of the town is just outside the 80-km (50-mi) radius. Other

29 incorporated communities in Eddy County include Artesia, Hope, and Loving.

#### 1 2 Population Estimates of ROI Counties and Incorporated Municipalities, Table 3-20.

2009

Political Jurisdiction	2009 Estimated Population	Percent of County Population
Lea County <sup>a</sup>	60,232	
Eunice <sup>b</sup>	2,809	4.7
Hobbs <sup>b</sup>	30,838	51.2
Jal <sup>b</sup>	2,074	3.4
Lovington <sup>b</sup>	10,108	16.8
Tatum <sup>b</sup>	767	1.3
Eddy County <sup>a</sup>	52,706	
Artesia <sup>b</sup>	11,338	21.5
Carlsbad <sup>b</sup>	26,259	49.8
Hope <sup>b</sup>	109	0.2
Loving <sup>b</sup>	1,366	2.6

Source: <sup>a</sup> USCB, 2010c <sup>b</sup> USCB, 2010d

7

#### Historic Population in the ROI, 1990 to 2009 Table 3-21.

Political Jurisdiction	1990 <sup>a</sup>	2000 <sup>b</sup>	2009 <sup>b</sup>				
New Mexico	1,515,069	1,819,046	2,009,671				
Lea County	55,765	55,511	60,232				
Eddy County	48,605	51,658	52,706				
Avera	ge Annual Growth	n Rate					
Political Jurisdiction 1990 to 2000 <sup>a,b</sup> 2000 to 2009 <sup>b</sup>							
New Mexico		1.85%	1.11%				
Lea County		-0.05%	0.91%				
Eddy County		0.61%	0.22%				

Source: <sup>a</sup> USCB, 2000b <sup>b</sup> USCB, 2010c

8 9 10 11

# 12

#### Projected Population in the ROI, 2005 to 2035 Table 3-22.

2005ª	2010 <sup>ª</sup>	2020 <sup>ª</sup>	2030 <sup>ª</sup>	2035 <sup>ª</sup>
1,969,292	2,162,331	2,540,145	2,864,796	3,018,289
57,006	60,896	67,479	72,928	75,716
52,167	54,145	58,294	60,764	61,605
	Average Annu	al Growth Rate		
	2005 to 2010	2010 to 2020	2020 to 2030	2030 to 2035
	1.89%	1.62%	1.21%	1.05%
	1.33%	1.03%	0.78%	0.75%
	0.75%	0.74%	0.42%	0.28%
	1,969,292 57,006	1,969,292       2,162,331         57,006       60,896         52,167       54,145         Average Annu         2005 to 2010       1.89%         1.33%       1.33%	1,969,292       2,162,331       2,540,145         57,006       60,896       67,479         52,167       54,145       58,294         Average Annual Growth Rate         2005 to 2010       2010 to 2020         1.89%       1.62%         1.33%       1.03%	1,969,292       2,162,331       2,540,145       2,864,796         57,006       60,896       67,479       72,928         52,167       54,145       58,294       60,764         Average Annual Growth Rate         2005 to 2010       2010 to 2020       2020 to 2030         1.89%       1.62%       1.21%         1.33%       1.03%       0.78%

13 14

Source: BBER, 2008 <sup>a</sup> Population projections are built on slightly different base year numbers than those presented in Table 3-22.

### 1 **3.9.1.2** Environmental Justice: Minority and Low Income Populations

#### 2 3.9.1.2.1 Methodology

3 On February 11, 1994, the President signed Executive Order 12898, "Federal Actions to 4 Address Environmental Justice in Minority Populations and Low-Income Populations," which 5 directs all Federal agencies to develop strategies that consider environmental justice in their 6 programs, policies, and activities. Environmental justice is described in the Executive Order as 7 "identifying and addressing, as appropriate, disproportionately high and adverse human health 8 or environmental effects of its programs, policies, and activities on minority populations and low-9 income populations." On December 10, 1997, the Council on Environmental Quality (CEQ) issued Environmental Justice Guidance under the National Environmental Policy Act (CEQ, 10 11 1997). The NRC has provided general guidelines on the evaluation of environmental analyses 12 in Environmental Review Guidance for Licensing Actions Associated with NMSS [Nuclear 13 Material Safety and Safeguards] Programs (NUREG-1748) (NRC, 2003), and issued a final policy statement on the Treatment of Environmental Justice Matters in NRC Regulatory and 14 15 Licensing Actions (69 FR 52040) and environmental justice procedures to be followed in NEPA 16 documents prepared by the NRC's Office of Nuclear Material Safety and Safeguards (NMSS).

17 NRC's NMSS environmental justice guidance, as found in Appendix C to NUREG-1748 (NRC,

18 2003), recommends that the area for assessment for a facility in a rural area be a circle with a

19 radius of approximately 6.4 km (4 mi) whose centroid is the facility being considered. However,

the guidance also states that the scale should be commensurate with the potential impact area.

Therefore to ensure consistency with the accident analysis, which considers airborne impacts to

populations within an 80-km (50-mi) radius, the NRC staff concludes that an environmental
 justice assessment area with an 80-km (50-mi) radius would be appropriate. As such, New

24 Mexico and Texas and each county with some land area within the 80-km (50-mi) radius of the

25 proposed IIFP site (i.e., centroid of Section 27) are appropriate areas for comparative analysis.

A minority or low-income community may be considered as either a population of individuals

27 living in geographic proximity to one another or a dispersed/transient population of individuals

28 (e.g., migrant workers) where either type of group experiences common conditions of

29 environmental exposure (NRC, 2003). NUREG-1748 defines minority categories as: American

30 Indian or Alaskan Native, Asian, Native Hawaiian or other Pacific Islander, African American

31 (not of Hispanic or Latino origin), some other race, and Hispanic or Latino ethnicity (of any race)

32 (NRC, 2003). The 2000 Census introduced a multiracial category. Anyone who identifies

themselves as white and a minority is counted as that minority group. Individuals that identify themselves as more than one minority are counted in a "two or more races" group (NRC, 2003).

themselves as more than one minority are counted in a "two or more races" group (NRC, 2003).
 Low-income is defined as being below the poverty level as defined by the U.S. Census Bureau

36 (NRC, 2003).

37 The NRC-recommended area for evaluating census data is the census block group, which is

delineated by the United States Census Bureau and is the smallest area unit for which race and

poverty data are available (NRC, 2003). The NRC staff used ESRI ArcGIS® 9.3 software which
 accessed the 2000 decennial census, to identify block groups with low-income or minority

40 accessed the 2000 decembra census, to identify block groups with low-income of minority
 41 populations within 80 km (50 mi) of the proposed IIFP site. NRC staff included a block group if

42 any part of its fell within 80 km (50 mi) of the proposed site; 96 block groups were identified as

43 being within, or partially within the 80-km (50-mi) radius.

44 NRC guidance indicates that a significant minority or low-income population exists if at least one
 45 of these conditions exists:

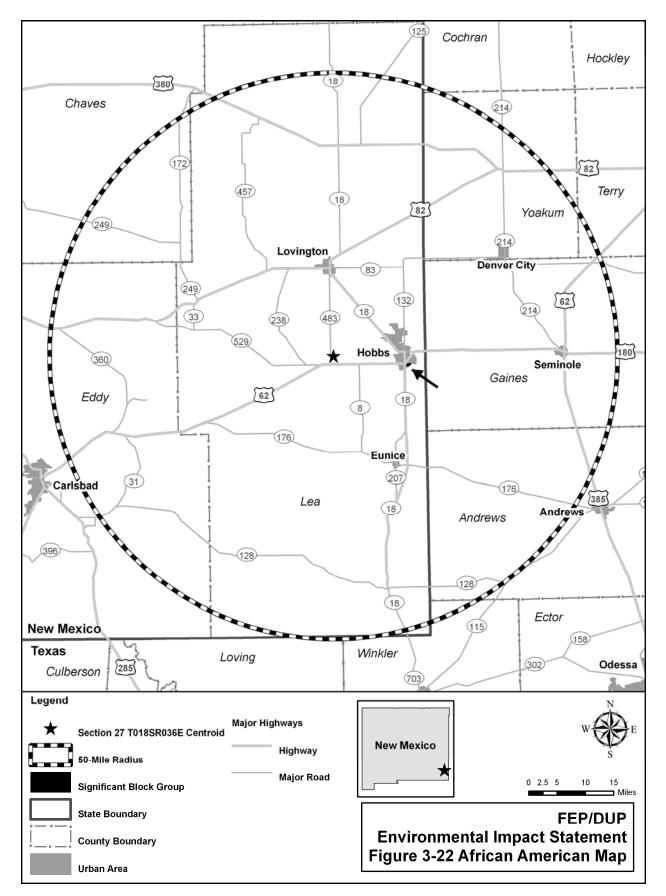
- The minority or low-income population of the block group is more than 50 percent of the entireblock group population.
- 3 The minority or low-income population percentage of the block group is significantly greater
- 4 (typically at least 20 percentage points) than the minority or low-income population percentage 5 in the geographic areas chosen for comparative analysis.

### 6 3.9.1.2.2 Minority Populations

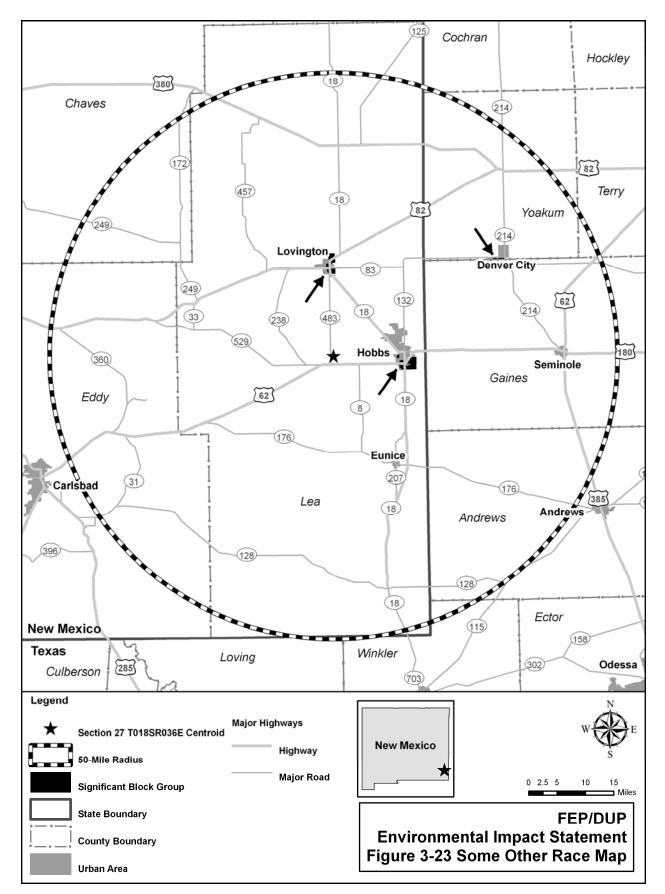
7 Using the U.S. Census Bureau (USCB) 2000 census data, NRC staff calculated (1) the

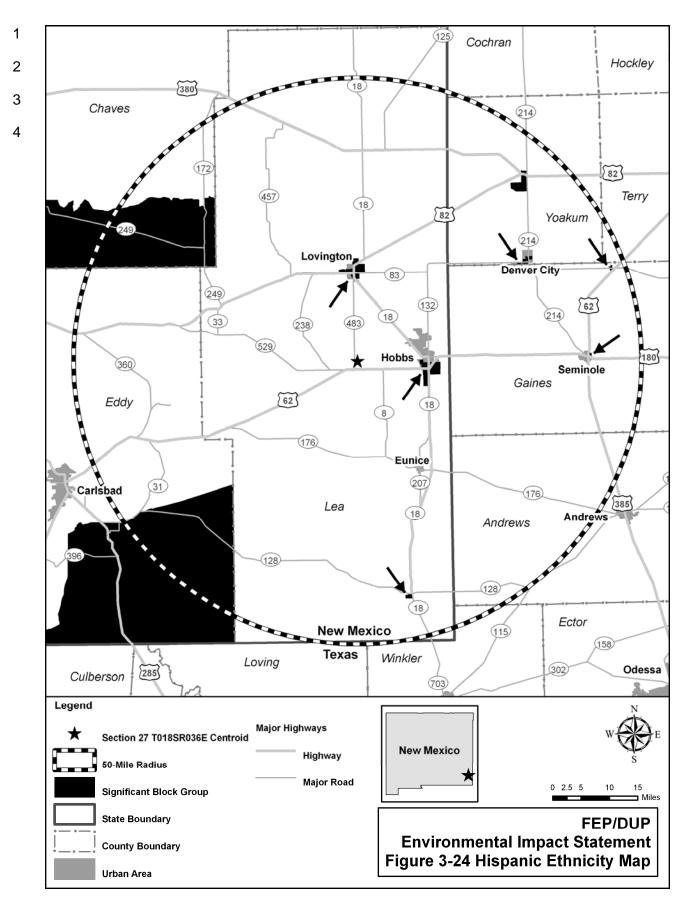
- 8 percentage of each block group's population represented by each minority category for each of
- 9 the 96 block groups within the 80 km (50-mi) radius, (2) the percentage that each minority
- 10 category represented of the entire populations of New Mexico and Texas and (3) the
- 11 percentage that each minority category represented of each of the counties that has some land
- 12 within the 80-km (50-mi) radius of the proposed site. If the percentage of any minority in any
- 13 block group exceeded 50 percent of the block group's total population or exceeded the
- 14 minority's corresponding county or state percentages by more than 20 percent, then that block
- 15 group was identified as having a significant minority population.
- 16 Table 3-23 identifies the number of block groups that met the 50 percent criterion or the more-
- 17 than-20-percent criterion (some block groups may meet both criteria) for their corresponding
- 18 state and/or county. If a block group met one or both of the criterion for either the state or the
- county, it was not double-counted. Of the 96 census block groups within the 80-km (50-mi)
- 20 radius, 16 have a significant percentage of minority residents. Thirty-two block groups have a
- significant percentage of Hispanic ethnicity residents. Figures 3-22 through 3-24 provide
   graphical representations of the data presented in Table 3-23.
  - 23 Seasonal agricultural (migrant) workers may make up a portion of the minority population within 24 the 80-km (50-mi) radius. Although migrant worker population counts are not available from the 25 USCB, the U.S. Department of Agriculture has collected information on farms that employ 26 migrant labor. The number of farms that employ migrant laborers in each county which falls 27 wholly or partially within the 80-km (50-mi) radius are: in New Mexico Lea County (9), Eddy County (12), and Chaves County (19) and in Texas Loving County (1), Winkler County (2). 28 29 Andrews County (2), Gaines County (27), Yoakum County (9), Terry County (26), and Cochran 30 County (15) (USDA, 2007). The number of these farms which fall wholly or partially within the 80-km (50-mi) radius is not known. 31
  - There are no Federally recognized Native American reservations within the 80-km (50-mi)
     radius of the proposed IIFP site (NPS, Undated).
  - 34 3.9.1.2.3 Low-Income Populations
  - The NRC guidance defines low-income households based on statistical poverty thresholds(NRC, 2003).
  - 37 Using the USCB 2000 census data, NRC staff calculated the percentage of each block group's
  - 38 population represented by low-income households for each of the 96 block groups within the
  - 39 80 km (50-mi) radius, and the percentage of low-income households in New Mexico and Texas
  - and in each of the counties that had some land within the 80-km (50-mi) radius of the site. If the
     percentage of any low-income block group exceeded 50 percent of the block group's total
  - 42 population or exceeded the corresponding county or State low-income percentages by more











### 1 Table 3-23. Block Groups within 80 km (50 mi) of the Proposed IIFP Site with

2 Significant Minority or Low-Income Populations (Meeting 50 Percent Criteria or

#### 3 Exceeding Respective County or State Percentages by 20 Percent)

County Name	Number of Block Groups	African American	American Indian or Alaskan Native	Asian	Native Hawaiian or Other Pacific Islander	Some Other Race	Two or More Races	Hispanic Ethnicity	Low- Income Households
Chaves	2	0	0	0	0	0	0	1	0
Eddy	3	0	0	0	0	0	0	1	0
Lea	64	1	0	0	0	14	0	24	10
Andrews	3	0	0	0	0	0	0	0	0
Cochran	1	0	0	0	0	0	0	0	0
Gaines	13	0	0	0	0	0	0	3	0
Loving	1	0	0	0	0	0	0	0	0
Terry	1	0	0	0	0	0	0	0	0
Winkler	1	0	0	0	0	0	0	0	0
Yoakum	7	0	0	0	0	1	0	3	0
Total	96	1	0	0	0	15	0	32	10
State/0	County	African American (%)	American Indian or Alaskan Native (%)	Asian (%)	Native Hawaiian or Other Pacific Islander (%)	Some Other Race (%)	Two or More Races (%)	Hispanic Ethnicity (%)	Low- Income Households (%)
New Mexi	co (State)	1.89	9.54	1.06		17.04	3.65		
Chaves Co					0.08	17.04	3.05	42.08	16.78
	ounty	1.97	1.13	0.53	0.08	21.25	3.05	42.08 43.83	16.78 19.12
Eddy Cou		1.97 1.56	1.13 1.25						
Eddy Court	nty			0.53	0.06	21.25	3.12	43.83	19.12
· ·	nty Y	1.56	1.25	0.53 0.45	0.06 0.09	21.25 17.67	3.12 2.64	43.83 38.76	19.12 16.72
Lea Count	nty y ate)	1.56 4.37	1.25 0.99	0.53 0.45 0.39	0.06 0.09 0.04	21.25 17.67 23.81	3.12 2.64 3.27	43.83 38.76 39.65	19.12 16.72 19.90
Lea Count Texas (Sta	nty y ate) County	1.56 4.37 11.53	1.25 0.99 0.57	0.53 0.45 0.39 2.70	0.06 0.09 0.04 0.07	21.25 17.67 23.81 11.69	3.12 2.64 3.27 2.47	43.83 38.76 39.65 31.99	19.12 16.72 19.90 13.98
Lea Count Texas (Sta Andrews C	nty y ate) County County	1.56 4.37 11.53 1.65	1.25 0.99 0.57 0.88	0.53 0.45 0.39 2.70 0.71	0.06 0.09 0.04 0.07 0.02	21.25 17.67 23.81 11.69 16.79	3.12 2.64 3.27 2.47 2.87	43.83 38.76 39.65 31.99 40.00	19.12 16.72 19.90 13.98 16.74
Lea Count Texas (Sta Andrews C Cochran C	nty y ate) County County county	1.56 4.37 11.53 1.65 4.53	1.25 0.99 0.57 0.88 0.83	0.53 0.45 0.39 2.70 0.71 0.21	0.06 0.09 0.04 0.07 0.02 0.05	21.25 17.67 23.81 11.69 16.79 27.35	3.12 2.64 3.27 2.47 2.87 2.55	43.83 38.76 39.65 31.99 40.00 44.13	19.12         16.72         19.90         13.98         16.74         21.67
Lea Count Texas (Sta Andrews ( Cochran ( Gaines Co	nty y ate) County County punty unty	1.56         4.37         11.53         1.65         4.53         2.28	1.25 0.99 0.57 0.88 0.83 0.76	0.53 0.45 0.39 2.70 0.71 0.21 0.15	0.06 0.09 0.04 0.07 0.02 0.05 0.01	21.25 17.67 23.81 11.69 16.79 27.35 14.17	3.12 2.64 3.27 2.47 2.87 2.55 2.35	43.83 38.76 39.65 31.99 40.00 44.13 35.77	19.12         16.72         19.90         13.98         16.74         21.67         19.08
Lea Count Texas (Sta Andrews C Cochran C Gaines Co Loving Co	nty y ate) County County county punty unty nty	1.56 4.37 11.53 1.65 4.53 2.28 0.00	1.25 0.99 0.57 0.88 0.83 0.76 0.00	0.53 0.45 0.39 2.70 0.71 0.21 0.15 0.00	0.06 0.09 0.04 0.07 0.02 0.05 0.01 0.00	21.25 17.67 23.81 11.69 16.79 27.35 14.17 8.96	3.12 2.64 3.27 2.47 2.87 2.55 2.35 1.49	43.83 38.76 39.65 31.99 40.00 44.13 35.77 10.45	19.12         16.72         19.90         13.98         16.74         21.67         19.08         0.00

4 5 6 Source: USCB, 2000a; USCB, 2000b; USCB, 2000c; USCB, 2000d; USCB, 2000e; USCB, 2000f;

6 than 20 percent, then that block group was identified as having a significant low-income
7 population. Again, if the block group met one or both criteria, for either the state or county, it
8 was not double-counted

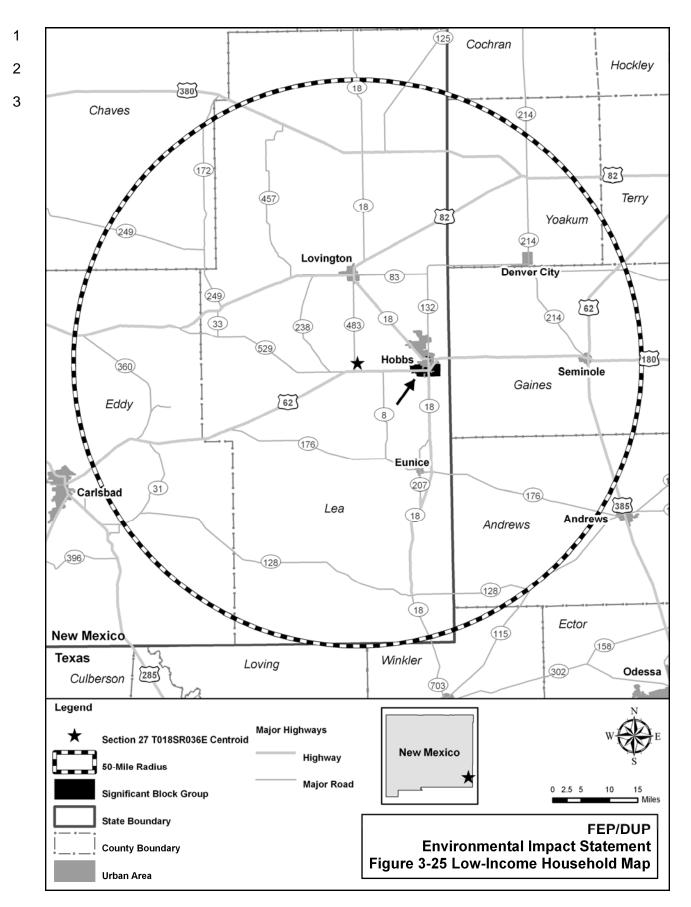
8 was not double-counted.

9 Table 3-23 lists the number of block groups in each county within the 80-km (50-mi) radius that

10 meets the 50 percent criterion or the more than 20 percent criterion for its corresponding State

11 or county. Ten census block groups within the 80-km (50-mi) radius have a significant

12 percentage of low-income households. Figure 3-25 locates the low-income block groups.



### 1 3.9.2 Employment and Income

#### 2 **3.9.2.1 Employment**

3 Table 3-24 summarizes employment trends in the ROI from 2001 to 2008. From 2001 to 2008, 4 growth in employment in the ROI was greater than population growth. The number of jobs in 5 the ROI grew from 54,649 (29,463 for Lea County plus 25,186 for Eddy County) in 2001(BEA, 6 2011a; BEA, 2011b) to 68,314 in 2008 (BEA, 2010), an increase of 25 percent. The ROI 7 population increased from 105,562 to 110,903 (59,129 for Lea County plus 51,774 for Eddy 8 County) (USCB, 2010c), an increase of 5 percent. Within the ROI, 2008 employment was 9 dominated by jobs in mining (20.6 percent), government and government enterprises (10.4 percent), retail trade (10.1 percent), and construction (8.3 percent). With the exception of 10 11 employment in farming, a sector that represents less than 0.5 percent of all jobs in the ROI, the 12 number of jobs in all industrial sectors grew from 2001 to 2008 (BEA, 2010). A major employer 13 in the ROI is the DOE's Waste Isolation Pilot Plant, in Eddy County. Nearly 600 individuals are employed at the facility (ECP, 2008). From 2001 to 2008, the ROI unemployment rate 14 15 decreased from 4.6 to 3.0 percent. However, from 2008 to June of 2010, the rate increased 16 from 3.0 to 7.0 percent.

17 Table 3-25 presents information about labor statistics in the ROI, and for comparison, New

18 Mexico. The size of the ROI labor force grew from 47,199 to 57,708 (22.3 percent) between

19 2001 and 2008, but shrank in 2009 to 57,590 and declined again in 2010, to 56,945

20 (BLS, 2010a). The unemployment rate in the ROI has consistently remained below the

- 21 unemployment rate in the State. As a point of comparison, the unemployment rate in the United
- 22 States in June 2010 was 9.6 percent (BLS, 2010b).

### 23 **3.9.2.2** Income

24 Table 3-26 presents income statistics for the ROI counties, their major population centers, and

New Mexico. In 2008, various measures of income in Eddy County were higher and the rates of

26 poverty in Eddy County lower than in New Mexico. With the exception of median household

27 income, the various measures of income in Lea County were lower and the rates of poverty

higher in Lea County than in New Mexico. In 2008, the poverty threshold ranged from \$10,326
 to \$47,915, depending on family characteristics. Families and individuals residing in Lea

- 30 County were more likely to be living below the poverty level than those living in Eddy County.
- 31 3.9.3 Taxes

### 32 3.9.3.1 Income Taxes

### 33 Corporate Income Taxes

New Mexico imposes a corporate income tax on the total net income (including New Mexico and non-New Mexico income) of every domestic and foreign corporation doing business in or from the State, or which has income from property or employment within the State. The percentage of New Mexico income is then applied to the gross tax. For corporations with a total net income exceeding \$1,000,000 annually, corporate income tax is \$56,000 plus 7.6 percent of net income over \$1,000,000 (NMTRD, 2010a).

40 New Mexico also levies a corporate franchise tax of \$50 per year (NMTRD, 2010a).

Table 3-24. Employment in ROI, by Ind	by Industr	ustry, 2001 to 2008	008					
	Lea County 2001 <sup>a</sup>	Lea County 2008 <sup>b</sup>	Lea County, Percent Change, 2001 to 2008	Eddy County 2001 <sup>°</sup>	Eddy County 2008 <sup>b</sup>	Eddy County, Percent Change, 2001 to 2008	ROI Jobs 2008	ROI, Percent Change in Jobs, 2001 to 2008
Total Employment	29,463	37,622	27.7%	25,186	30,692	21.9%	68,314	25.0%
Farm Employment	1,026	725	-29.3%	675	798	-18.2%	1,523	-23.9%
Nonfarm Employment	28,437	36,897	%2.62	24,211	29,894	23.5%	66,791	26.9%
Private Employment	24,622	33,176	34.7%	20,604	26,007	26.2%	59,183	30.9%
Forestry, fishing, and related activities	108	101	-6.5%	163	177	8.6%	278	2.6%
Mining	5,484	8,339	52.1%	3,042	4,585	50.7%	12,924	51.6%
Utilities	247	489	%0.86	134	145	8.2%	634	66.4%
Construction	2,131	3,460	62.4%	1,506	2,597	72.4%	6,057	66.5%
Manufacturing	428	805	88.1%	897	922	2.8%	1,727	30.3%
Wholesale Trade	1,199	1,255	4.7%	555	669	20.5%	1,924	9.7%
Retail Trade	3,371	3,393	0.7%	2,972	3,126	5.2%	6,519	2.8%
Transportation and Warehousing	996	1,588	59.4%	972	1,097	12.9%	2,685	36.4%
Information	251	382	52.2%	345	309	-10.4%	691	15.9%
Finance and Insurance	722	879	21.7%	701	909	29.7%	1,788	25.7%
Real Estate and Rental and Leasing	779	1,130	45.1%	645	890	38.0%	2,020	41.9%
Professional, Scientific, and Technical Services	603	1,019	69.0%	715	1,315	83.9%	2,334	77.1%
Management of Companies and Enterprises	121	137	13.2%	54	219	305.6%	356	103.4%
Administrative and Waste Services	1,446	2,039	41.0%	1,563	1,924	23.1%	3,963	31.7%
Educational Services	(D)	(D)	NA	97	118	21.6%	NA	NA
Health Care and Social Assistance	(D)	(D)	NA	2,450	2,835	15.7%	NA	NA

2
<b>t</b>
try, 2001 t
Industry,
ą
õ,
Ľ
Employment in ROI, by Industry
Table 3-24.

				(50)				
	Lea County 2001 <sup>a</sup>	Lea County 2008 <sup>b</sup>	Lea County, Percent Change, 2001 to 2008	Eddy County 2001 <sup>c</sup>	Eddy County 2008 <sup>b</sup>	Eddy County, Percent Change, 2001 to 2008	ROI Jobs 2008	ROI, Percent Change in Jobs, 2001 to 2008
Arts, Entertainment, and Recreation	219	909	%2.371	208	207	-0.5%	812	90.2%
Accommodation and Food Services	1,685	2,200	%9 <sup>.</sup> 0£	1,898	2,175	14.6%	4,375	22.1%
Other Services, except Public Administration	1,652	1,921	16.3%	1,687	1,788	%0.9	3,709	11.1%
Government and Government Enterprises	3,815	3,721	-2.5%	3,607	3,887	%8.7	7,608	2.5%
Federal, Civilian	119	105	-11.8%	488	764	26.6%	869	43.2%
Military	178	160	-10.1%	165	139	-15.8%	299	-12.8%
State and Local	3,518	3,456	-1.8%	2,954	2,984	1.0%	6,440	-0.5%
State Government	286	289	1.0%	141	250	1.2%	1,039	1.2%
Local Government	3,232	3,167	-2.0%	2,213	2,234	%6'0	5,401	-0.8%
Source: <sup>a</sup> BEA, 2010								

Employment in ROI, by Industry, 2001 to 2008 (Continued) Table 3-24.

20450000

<sup>a</sup> BEA, 2010 <sup>b</sup> BEA, 2011b <sup>c</sup> BEA, 2011a NA Not Applicable (D) Information not shown (by BEA) to avoid disclosure of confidential information, but estimates for this item are included in the totals

<u>\_</u>

	Lea County	Eddy County	ROI	New Mexico
2001 (annualized) Labor Force	23,702	23,497	47,199	863,682
2008 (annualized) Labor Force	29,895	27,813	57,708	961,259
2009 (annualized) Labor Force	28,890	28,700	57,590	955,904
2010 (June) Labor Force	28,103	28,842	56,945	962,423
Percent Change 2001 to 2008	26.1%	18.4%	22.3%	11.3%
Percent Change, 2001 to 2010	18.6%	22.7%	20.6%	11.4%
2001 Unemployment Rate	4.3%	5.0%	4.6%	4.9%
2008 Unemployment Rate	2.9%	3.1%	3.0%	4.5%
2009 Unemployment Rate	7.6%	5.5%	6.6%	7.2%
June, 2010 Unemployment Rate	8.0%	6.1%	7.0%	8.5%

#### 1 Labor Statistics, ROI and New Mexico, 2001 to 2010 Table 3-25.

2 3

# Source: BLS, 2010a

#### 4 Income Statistics, ROI Counties and Population Centers, and New Mexico, Table 3-26. 5 **2008**<sup>a</sup>

	Lea County	Eddy County	New Mexico
Median Household Income	\$43,638	\$45,858	\$43,202
Median Family Income	\$47,853	\$57,658	\$51,724
Per Capita Income	\$20,319	\$25,151	\$22,781
Families below Poverty level, percent	15.7	10.2	13.7
Individuals below Poverty Level, percent	18.9	14.4	17.9

6 7

Source: USCB, 2010b <sup>a</sup> All dollar values are expressed in 2008 inflation-adjusted dollars 8

#### 9 Individual Income Taxes

10 New Mexico imposes an individual income tax on the net income of every resident and

nonresident employed or engaged in business in or from the State or deriving any income from 11

12 any property or employment within the State. The rates vary depending upon filing status and

13 income.

14 The top tax bracket is 4.9 percent (NMTRD, 2010b).

#### 15 3.9.3.2 Sales Tax/Gross Receipts Tax

16 New Mexico is one of a minority of states that has a gross receipts tax structure instead of a

sales tax structure. Gross receipts are the total amount of money or value of other 17

18 considerations received from (NMTRD, 2011):

- 19 Selling property in New Mexico •
- Leasing or licensing property used in New Mexico 20 ٠
- 21 Granting a right to use a franchise used in New Mexico •

- Performing services in New Mexico
  - Selling research and development services performed outside New Mexico, the product of which is initially used in New Mexico

Although the gross receipts tax is imposed on businesses, it is common for a business to pass
the gross receipts tax on to the purchaser either by separately stating it on the invoice or by
combining the tax with the selling price (NMTRD, 2011).

The gross receipts tax rate varies throughout the state from 5.125 percent to 8.6875 percent,
depending on the location of the business. It varies because the total rate combines rates
imposed by the state, counties, and, if applicable, municipalities where the businesses are
located. The business pays the total gross receipts tax to the state, which then distributes the
counties' and municipalities' portions to them (NMTRD, 2011).

12 The current gross receipts taxes in Lea and Eddy Counties are presented in Table 3-27.

Lea County	Rates <sup>a</sup>	Eddy County	Rates	
Eunice	6.8125%	Artesia	7.1875%	
Hobbs	6.8125%	Carlsbad	7.4375%	
Jal	6.8125%	Норе	6.6250%	
Lovington	6.8750%	Loving	6.8125%	
Lovington Industrial Park	5.5%	Remainder of County	5.75%	
Tatum	6.8125%			
Remainder of County	5.5%			

#### 13 Table 3-27. Gross Receipts Tax Rates in the ROI, as of July, 2010

14 Source: NMTRD, 2011

<sup>a</sup> Rates include State, county, and municipal gross receipts taxes, combined

#### 16

2

3

### 17 **3.9.3.3 Property Taxes**

18 Four governmental entities in New Mexico are authorized to tax: the state, counties,

19 municipalities, and school districts (NRC, 2005). Property assessment rates are 33.3 percent of

20 appraised values (NRC, 2005; Eddy County, 2007). The tax applied to the assessed property

value is a combination of state, county, municipal, and school district levies (NRC, 2005). The

22 Lea County tax rate for nonresidential property outside the city limits of Hobbs is \$24.949 per

23 \$1,000 of net taxable value of a property (Lea County, 2009). Rates for nonresidential

24 properties are higher within the city limits of Hobbs. Residential property tax rates are lower for

25 properties outside of Hobbs, and higher for those within Hobbs.

26 New Mexico and its local governments offer industrial revenue bonds (IRBs) as a way to 27 encourage company relocations and expansions that provide jobs and economic opportunities 28 for residents and communities. IRBs allow projects to qualify for certain tax incentives, including a property tax exemption on most real and personal property constituting a project's property, 29 and possible exemptions from gross receipts tax and use tax related to the acquisition of 30 equipment and other personal property for use in the business to be conducted at the project 31 (City of Albuquerque, 2011). International Isotopes, the parent corporation of IIFP, has an IRB 32 33 agreement with Lea County, New Mexico (IIFP, 2011). As a result, IIFP is generally exempt 34 from property taxes. However, the school district and the New Mexico Junior College are not

1 part of this IRB agreement. Table 3-28 contains annual property tax revenue data for the local

2 entities that would have the authority to levy a property tax on the proposed IIFP facilities.

#### 3 Table 3-28. **IIFP Annual Property Tax Information**

Property Taxing Entity	Total Annual Tax Revenues	Estimated IIFP Facility in Lieu of Property Tax Payment	IIFP Facility Estimated in Lieu of Property Tax Payment as Percent of Total Annual Tax Revenues
Hobbs Municipal School District	\$71,126,000 <sup>a</sup>	\$78,300 - \$123,300	<1%
New Mexico Junior College	\$37,201,924 <sup>b</sup>	\$139,200 - \$219,200	<1%

4 5 6 Sources:

<sup>a</sup> NCES, 2008 <sup>b</sup> NCES, 2009

7

#### 8 3.9.4 Housing

9 Table 3-29 summarizes housing data for Lea County, Eddy County and the largest city within 10

each county, Hobbs and Carlsbad, respectively. A variety of types, prices, and settings 11 comprise the housing inventory in the socioeconomic ROI. In 2008 there were 46,971 housing

12 units in Lea and Eddy Counties (USCB, 2010b). The two largest population centers in the

counties, Hobbs and Carlsbad, had approximately half of the total ROI housing inventory 13

14 (USCB, 2010b). Within the ROI, approximately 12.4 percent (5,823 units) of the units were

15 vacant (USCB, 2010b). Of the 41,148 occupied units, 29,021 were owner-occupied

16 (70.5 percent) and 12,127 (29.5 percent) were renter-occupied (USCB, 2010c). The median

17 value of an owner-occupied unit was \$82,200 in Lea County and \$85,600 in Eddy County

18 (USCB, 2010b). For comparison, the median value of an owner-occupied house in New Mexico 19 was \$154,900 in 2008 (USCB, 2010b).

20 In 2008, the median monthly rent was \$661 in New Mexico and slightly less in both Lea and

21 Eddy Counties (USCB, 2010b). Mobile homes accounted for 16.9 percent of the housing in Lea

22 County and 14.0 percent of the housing in Eddy County (USCB, 2010e). Mobile homes made

23 up 16.7 percent of the housing inventory in New Mexico (USCB, 2010e). The housing inventory 24 in the ROI grew by 1.1 percent from 2008 to 2009, while the growth in the ROI's population was

25 0.2 percent (USCB, 2010a; USCB, 2010d).

)	Table 3-29.	поизінд	Housing Characteristics in ROI Counties and Population Centers, 2006						
	County/ Population Center	Housin g Units 2008 <sup>a</sup>	Occupied Units, 2008 <sup>a</sup>	Owner- Occupied Units, 2008 <sup>a</sup>	Renter- occupied, 2008 <sup>a</sup>	Vacant Housing Units, 2008 <sup>a</sup>	Percent Units Vacant of All Units, 2008 <sup>a</sup>	Mobile Homes, 2008 <sup>b</sup>	
	Lea County	24,495	21,653	14,912	6,741	2,842	11.6%	4,134	
	Hobbs	12,299	10,854	6,998	3,856	1,445	11.7%	1,201	
	Eddy County	22,476	19,495	14,109	5,386	2,981	13.3%	3,142	
	Carlsbad	11,565	10,073	6,954	3,119	1,492	12.9%	556	
	ROI Total	46,971	41,148	29,021	12,127	5,823	12.4%	7,276	
,	Source:	•		•	•				

#### Table 3-20 Housing Characteristics in ROI Counties and Population Centers 2008 26

27

28 <sup>a</sup> USCB, 2010b

29 <sup>b</sup> USCB, 2010f

#### 1 3.9.5 **Public Utilities**

#### 2 3.9.5.1 Major Public Water Suppliers

EPA lists two major public water suppliers in Lea County and three major public water suppliers 3

in Eddy County (EPA, 2010b). Major public water systems are those that serve more than 4

3,300 people. Table 3-30 presents water production and use statistics for these suppliers. 5

6 Most of the major water suppliers in the ROI have excess capacity.

7	Table 3-30.	Major Public Water Suppliers in ROI, 2007 – 2009	9
---	-------------	--	---

Water System Name <sup>a</sup>	County Served <sup>a</sup>	Population Served <sup>a</sup>	Primary Water Source Type <sup>a</sup>	Average Daily Use (MGD) <sup>b</sup>	Maximum Capacity (MGD) <sup>b</sup>
Hobbs Municipal Water Supply	Lea	33,000	Groundwater	7.0	N/A
Lovington Municipal Water Supply	Lea	9,643	Groundwater	2.5	6
Artesia Municipal Water System	Eddy	14,000	Groundwater	2.3	8.64
Carlsbad Municipal Water System	Eddy	27,000	Groundwater	3.8	28.8
Otis Mutual Domestic Water Consumer's Association	Eddy	5,000	Groundwater	1.0	NA
Source:					•

8

<sup>a</sup> EPA, 2010b

9 10 <sup>b</sup> NMED, 2010b

11 MGD = million gallons per day

12

#### 13 3.9.5.2 **Major Public Wastewater Treatment Facilities**

14 The New Mexico Environment Department (NMED) lists four major public wastewater treatment

15 facilities in Lea and Eddy Counties (NMED, 2010c). Major wastewater treatment facilities are

those that serve more than 3,000 people. Table 3-31 presents wastewater treatment production 16

and capacity statistics for these facilities. All of the major wastewater treatment facilities in the 17

18 ROI have excess capacity.

#### 19 Table 3-31. Major Wastewater Treatment Facilities in ROI<sup>a</sup>

Facility Name <sup>b</sup>	2009 Population Served <sup>b</sup>	Average Daily Production (MGD)	Maximum Permitted Capacity (MGD) <sup>b</sup>
City of Artesia	11,208	1.3 <sup>c</sup>	3.0
City of Carlsbad	26,352	2.5 <sup>d</sup>	8.5
City of Hobbs	31,151	3.4 <sup>e</sup>	7.2
City of Lovington	10,206	0.8 <sup>f</sup>	2.7

Source:

<sup>a</sup> Includes permitted, municipal wastewater treatment plants serving at least 3,000 persons.

<sup>b</sup> NMED, 2010c

<sup>c</sup> Artesia, 2010

<sup>d</sup> Carlsbad, 2010

20 21 22 23 24 25 <sup>e</sup> Hobbs, 2010

<sup>f</sup> Lovington, 2010 26

### 1 3.9.6 Community Services

### 2 **3.9.6.1** Education

3 Table 3-32 summarizes information about public school districts and schools in the ROI. Lea 4 County has 5 public school districts, with 36 schools for early childhood education (Age 3) 5 through Grade 12. The total enrollment in the county public schools was 12,588 students in 6 2008 (NCES, 2010a). There are also three private schools in the county with a total 2008 7 enrollment of 111 students (NCES, 2010b). In addition, there are two colleges in the county, 8 both in Hobbs. New Mexico Junior College had a 2009 enrollment of 2,300 and University of 9 the Southwest had an enrollment of 528, with an undergraduate enrollment of 317 10 (NCES, 2010c).

#### 11 Table 3-32. Public School Districts in the ROI, 2008

County	Schools	Number of Schools in District	Number of Students
	Eunice Municipal Schools	3	589
	Hobbs Municipal Schools	17	8,038
Lea County	Jal Public Schools	3	405
	Lovington Public Schools	10	3,247
	Tatum Municipal Schools	3	309
	Carlsbad Municipal Schools	15	3,581
Eddy County	Artesia Public Schools	10	6,058
	Loving Municipal Schools	3	620

12 Source: NCES, 2010a

13 Eddy County has 28 schools in 3 public school districts with a 2008 enrollment of 10,259

14 students (NCES, 2010a). There is also a private school in Carlsbad with a 2008 enrollment of

15 68 students (NCES, 2010b). New Mexico State University has a campus in Carlsbad with an

16 enrollment of 2,050 (NCES, 2010c).

### 17 3.9.6.2 Fire Protection

18 In 2010, there were 468 active career and volunteer firefighters in the ROI (USFA, 2010).

19 Twenty fire departments, operating out of 37 fire stations, are in the ROI (USFA, 2010). The

20 proposed IIFP site would be within the jurisdiction of the City of Hobbs Fire Department

21 (HFD, 2010), which is staffed with 70 career firefighters (USFA, 2010). Lea County and Eddy

22 County have mutual aid agreements among all the municipal and independent fire departments

to assist with additional response services (HFD, 2010; LPD, 2010). Table 3-33 provides

24 information about fire protection in the ROI.

### 25 **Table 3-33.** Fire Protection in the ROI, 2010

County	2009 County Population <sup>a</sup>	Active Firefighters 2010 <sup>b</sup>	Ratio of Residents to Active Firefighters, 2010	Number of Fire Stations, 2010 <sup>b</sup>
Lea	60,232	176	342	9
Eddy	52,706	292	181	28
ROI Total	112,938	468	241	37

26 Sources:

27 <sup>a</sup> USCB, 2010a; <sup>b</sup> USFA, 2010

#### 1 3.9.6.3 Law Enforcement

2 In 2009, there were 89 county and 196 municipal law enforcement officers serving the two ROI counties (FBI, 2009a; FBI, 2009b; LPD, 2010). Law enforcement services in the ROI are 3 4 provided by the Lea County and Eddy County Sheriff Departments and the Artesia, Carlsbad, 5 Eunice, Hobbs, Jal, Lovington, and Tatum municipal police departments (FBI, 2009a; FBI, 6 2009b). Hope and Loving also maintain police departments (LPD, 2010). The Lea County 7 Sheriff's Department has jurisdiction in the unincorporated portion of Lea County, including the 8 proposed site (HFD, 2010; LPD, 2010). The New Mexico State Police could provide a second 9 level of response to any sheriff or police department via existing mutual aid agreements (HFD, 10 2010; LPD, 2010). Table 3-34 provides information about law enforcement in the ROI.

#### 11 3.9.6.4 **Hospitals and Physicians**

12 Lea County has two general medical and surgical hospitals. The Lea Regional Medical Center

13 in Hobbs is the closest hospital to the proposed site. It has 214 staffed beds (AHA, 2007).

14 Nor-Lea General Hospital, in Lovington, has 12 staffed beds (AHA, 2007). Eddy County also

15 has two general medical and surgical hospitals. The Carlsbad Medical Center has 127 staffed

16 beds and the Artesia General Hospital, in Artesia, has 20 staffed beds (AHA, 2007). The ROI

17 has 146 practicing physicians: 69 physicians in Lea County representing 24 specialties and 77 physicians representing 25 specialties in Eddy County (AMA, 2010). Both Lea County and 18

19 Eddy County are considered to be medically underserved areas (HRSA, Undated).

~~		Law Estance mant in DOL Occurrite a surd has some sector d Disease 2000
20	l able 3-34.	Law Enforcement in ROI Counties and Incorporated Places, 2009

County/City <sup>a,e</sup>	Population 2009 <sup>a,e</sup>	Law Enforcement Officers 2009 <sup>b,c</sup>	Ratio of residents- to-Law Enforcement Officers, 2009
Lea County		43	
Eunice	2,809	7	
Hobbs	30,838	70	
Jal	2,074	5	
Lovington	10,108	23	
Tatum	767	3	
Lea County Totals	60,232	151	399
Eddy County <sup>b</sup>		46	
Artesia	11,338	33	
Carlsbad	26,259	50	
Hope <sup>d</sup>	109	1 <sup>d</sup>	
Loving <sup>d</sup>	1,366	4 <sup>d</sup>	
Eddy County Totals	52,706	134	393

21

Sources: <sup>a</sup> USCB, 2010a

<sup>b</sup> FBI, 2009a

22 23 24 25 <sup>c</sup> FBI, 2009b

<sup>d</sup> LPD, 2010

26 <sup>e</sup> USCB, 2010d

### 1 **3.10** Traffic and Transportation

#### 2 3.10.1 Roadways

Figure 3-26 shows the major highways near the proposed IIFP site. The site is approximately
1.6 km (1 mi) north of US 62/180 and immediately east of NM 483, in close proximity to the

5 intersection of the two roadways.

6 From the east, US 62/180 crosses into New Mexico from Texas approximately 29 km (18 mi)

7 from the IIFP site, runs through the City of Hobbs, intersects NM 483 at the IIFP site, and

8 continues to Carlsbad, NM. Near the proposed IIFP site, US 62/180 is called Carlsbad Highway

9 and is a 4-lane divided highway that provides access to the proposed site from the east and

10 west.

11 NM 483 is a 2-lane north-south highway that connects Lovington, New Mexico to US 62/180.

12 East of the proposed site north-south roadways NM 8 and NM 18 provide access to US 62/180

13 from Eunice, New Mexico and several unincorporated areas. NM 132 provides access to US

14 62/180 in Hobbs from points in Texas. NM 529 is an east-west roadway that intersects

15 US62/180 just west of the proposed IIFP site (Figure 3-26).

16 Table 3-35 provides annual average daily traffic (AADT) data for the roadways in the vicinity of

17 the proposed IIFP site (Figure 3-26). These roadways are used as trucking routes. The

18 numbers in the left column correspond to the numbered locations on Figure 3-26.

9	Iable	3-35. AADI Volumes I	or Ruadways that Access the Prop	USEU IIFF SIL	e
	Roadway		Roadway Location		Year
	1	US 62/180	NM 8 Junction	7,868 <sup>a</sup>	2008
	2	NM 483	US 62/180 Junction	955 <sup>b</sup>	2008
	3	NM 132	US 18/NM 218 Junction	4,604 <sup>b</sup>	2008
	4	NM 8	0.256-mi South of US 62/180	1,302 <sup>b</sup>	2008
	5	NM 18	US 62/180 Junction	12,407 <sup>a</sup>	2007
	6	NM 176	NM 8 Junction	2,124 <sup>a</sup>	2008

#### 19 Table 3-35. AADT Volumes for Roadways that Access the Proposed IIFP Site

Source: NMDOT, 2009

7

<sup>a</sup> The AADT was derived from recent coverage counts.

NM 529

<sup>b</sup> The AADT was derived using an Annual Growth Factor, generalized from coverage counts within the traffic segment and updated with loop and growth factors.

West of US 62/180 Junction

2,393<sup>b</sup>

2008

20

### 21 3.10.2 Railroads

22 The Texas-New Mexico Railroad is an active rail line through Hobbs, New Mexico,

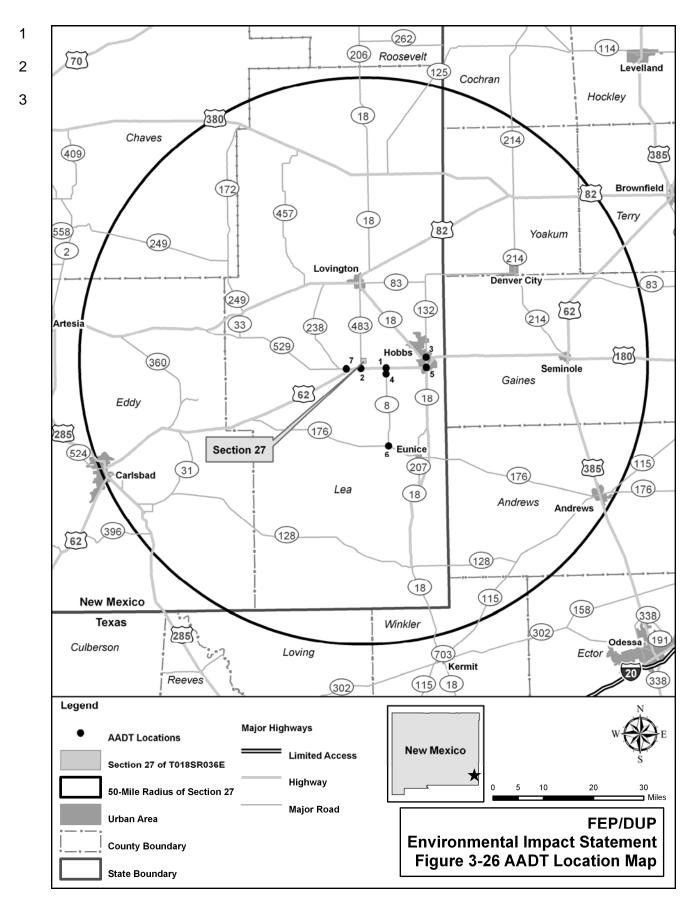
23 approximately 16.2 km (10 mi) east of the proposed IIFP site. It is a shortline railroad operating

24 between Monahans, Texas and Lovington, New Mexico. The rail line is predominantly used for

25 freight transport associated with the oil and gas industry, and typical freight includes chemicals,

26 minerals, construction aggregate, industrial waste, and scrap. There is a freight dock and

27 warehouse in the Hobbs area. Train frequency is daily six days per week (IPH, 2010).



#### 1 3.10.3 Airports

2 The Lea County Regional (Hobbs) Airport is approximately 13 km (8 mi) from the proposed IIFP 3 site just northwest of the Hobbs city limits. The airport currently supports only general aviation, 4 but may support domestic flights in the future (AIRNAV, 2010). Two additional airports are in 5 Lea County: The Lea County-Zip Franklin Memorial Airport is 5 km (3 mi) west of Lovington 6 (approximately 26 km [16 mi] from the IIFP site) and the Lea County-Jal Airport is 6 km (3.7 mi) 7 northeast of Jal (approximately 64 km [40 mi] from the IIFP site). These airports support 8 general aviation operations (AIRNAV, 2010).

#### 9 3.11 Noise

10 The definition of noise is "unwanted or disturbing sound." Sound measurements are described

11 in terms of frequencies and intensities. The decibel (dB) is used to describe the sound pressure

12 level. The A-scale on a sound level meter best approximates the audible frequency response of

13 the human ear, and is commonly used in noise measurements. Sound pressure levels

14 measured on the A-scale of a sound meter are abbreviated dB(A). In noise measurements,

15 sound pressure levels are typically averaged over a given length of time, because

- 16 instantaneous levels can vary widely.
- 17 The intensity of sound decreases with increasing distance from the source. Typically,
- sound levels for a point source will decrease by 6 dB(A) for each doubling of distance. This 18
- may vary depending on the terrain, topographical features, and frequency of the noise 19
- 20 source.

21 Generally, sound level changes of 3 dB(A) are barely perceptible, while a change of 5 dB(A) is

22 readily noticeable by most people. A 10 dB(A) increase is usually perceived as a doubling of

23 loudness, and conversely, noise is perceived to be reduced by one-half when a sound level is

24 reduced by 10 dB(A).

25 Sound levels can vary for indoor and outdoor noise sources. For example, a jet flying overhead

26 at 1,000' will produce a sound level of 100 dB(A), the same as an inside subway train. A typical

outdoor commercial area is equivalent to a normal speech conversation indoors, at 65 dB(A), 27

28 and a quiet rural nighttime environment will mimic an empty concert hall, at 25 dB(A).

#### 29 3.11.1 **Noise Level Standards**

30 Noise level standards are established by Federal agencies including the U.S. Department of

Housing and Urban Development (HUD) (24 CFR 51), the Environmental Protection Agency 31

(EPA, 1974), Federal Highway Administration (23 CFR 772), and the Occupational Safety and 32 33 Health Administration (OSHA) (29 CFR 1910).

34 Neither the city of Hobbs, Lea County, nor New Mexico have ordinances or regulations 35 governing noise. There are no Native American Tribes within 10 km (6 mi) of the proposed site.

36 Therefore, the facility is not subject to state, tribal, or local noise ordinances.

37 The EPA has defined a goal of 55 dB(A) for average day-night sound levels in outdoor spaces

38 (EPA 1974). OSHA standards prescribe the maximum noise levels that employees can be

39 exposed to within a facility. For an 8-hour work period, sound levels must remain below

40 90dB(A) or noise abatement measures must be taken, in order to comply with OSHA [29 CFR

1 1910.95(b)(2)]. HUD guidelines are that noise levels at 65 dB(A) or below are acceptable in a 2 residential setting in normal situations.

#### 3 3.11.2 Noise Receptors in the Vicinity of the Proposed Facility

4 The determination of noise impacts is based on the relationship between the ambient noise levels and the established noise abatement criteria for the project area. Noise sensitive areas 5 6 are created to represent common noise environments within the same activity category, and are 7 represented by receptors, which represent a discrete or representative location within the noise 8 sensitive area. Activity categories include land uses such as residences, hotels, motels, active 9 sport areas, schools, places of worship, hospitals, parks and others. No noise sensitive areas are within 10 km (6 mi) of the site, based on a review of aerial photographs. 10

11 The nearest commercial facilities are Xcel Energy's Cunningham Generating Station,

12 approximately 1.6 km (1 mi) west of the proposed site, Xcel Energy's Maddox Generating

13 Station approximately 3.7 km (2.3 mi) east of the proposed site, and the Colorado Energy

14 Station approximately 2.4 km (1.5 mi) northeast of the proposed site. The nearest residence is

15 approximately 2.6 km (1.6 mi) northwest of the site. No recreational facilities are within 10 km

16 (6 mi) of the proposed site.

#### 17 3.11.3 Noise in the Vicinity of the Proposed Facility

18 Noise sources in the vicinity of the site include ambient noise from the natural setting, highway 19 noise from NM 483, and occasional noise associated with the overhead and underground 20 utilities. The noise from the proposed facility would be associated with construction and 21 operation activities and associated employee traffic. During operations, intermittent noise could 22 be expected from delivery/disposal of the depleted uranium cylinders and other materials. 23 commuting workers' vehicles, and operating equipment such as forklifts. Noise levels near the 24 closed-loop cooling towers could be relatively high, but otherwise, most noise sources would be 25 within buildings and would not be audible outside. Baseline ambient noise levels are the basis for comparison with predicted noise levels from construction and operation. It is typical in this 26 27 type of topography and setting for background ambient noise levels to be between 50 and 28 60 dB(A).

29 Noise levels at uranium deconversion facilities in Paducah, KY and Piketon, OH would be comparable. DOE reported estimated or actual noise levels for those facilities (during 30

operation) to range from 40 to 46 dB(A) at the closest receptors, which are residences 31

approximately 1.6 km (1 m) from the proposed facility; similar to the distance to sensitive 32 33

receptors at the proposed site (DOE, 2004a; DOE 2004b).

#### 34 3.12 Public and Occupational Health

35 This section describes the natural and manmade sources of radiation and chemicals and the levels of exposure that may occur in the vicinity of the proposed IIFP facility. 36

#### 37 3.12.1 Background Radiological Exposure

38 Figure 3-27 depicts the major sources of background radiation in the United States. As shown

39 on Figure 3-27, humans are exposed to ionizing radiation from both natural and manmade

sources. In the United States, each source contributes on average approximately one-half of an 40

41 individual's total annual radiation dose. The total annual exposure to individuals from both 1 natural and manmade sources of radioactivity is approximately 6.2 millisieverts (620 millirem)

2 (NCRP, 2009).

3 A major proportion of natural radiation comes from naturally occurring airborne sources such as 4 radon and thoron (an isotope of radon). The proposed IIFP site is in an area characterized by 5 radon concentrations of 2 to 4 picocuries per liter (pCi/L) and is defined as of moderate radon 6 potential. Moderate radon potential indicates that one-third to one-half of the structures have 7 more than 0.148 becquerel per liter (Bg/L) or 4 pCi/L of indoor radon. In May 2004, direct background radiation was measured by the NMED Radiation Control Bureau to be 8 to 10 8 9 microrad per hour, which corresponds to 0.70 to 0.88 millisieverts (mSv) (70 to 88 millirem 10 [mrem]) per year. The measured range falls within the average annual direct background radiation for the United States (NRC, 2005). Additionally cosmic radiation, which primarily 11 12 consists of positively charged ions from protons to larger nuclei from sources outside our solar system, is continuously penetrating the earth's atmosphere, adding to the overall amount of 13 14 natural background exposure each individual receives. As shown on Figure 3-27, the total 15 contribution from natural background radiation to each individual is approximately 3.1 mSv

16 (310 mrem) (NCRP, 2009).

17 Manmade sources include x-rays for medical purposes and consumer products such as smoke 18 detectors. The National Council on Radiation Protection and Measurements (NCRP) released a 19 report, Ionizing Radiation Exposure of the Population of the United States, (NCRP Report No. 20 160; NCRP 2009) in 2009 that updated the findings of the previously issued NCRP Report No. 21 93 (NCRP, 1987). The 2009 NCRP report found significant increases in radiation exposures 22 related to medical procedures and treatments. The approximate doses to individuals for 23 medical procedures such as x-rays comprise approximately 48 percent of the total dose 24 received by individuals living in the United States (NCRP, 2009). Natural sources include 25 cosmic sources, radionuclides within a person's body, radionuclides in soils, and radon and 26 thoron inhalation.

27 DOE established radiological monitoring programs in southeastern New Mexico prior to the

28 Waste Isolation Pilot Plant project to determine the level of background radiation. DOE

estimated an annual dose in southeastern New Mexico of approximately 0.65 mSv (65 millirem)

from atmospheric particulate matter, ambient radiation, soil, surface water and sediment,
 groundwater, and biota (NRC, 2005). These doses are within expected ranges and do not

31 groundwater, and blota (NRC, 2003). These doses are within expected ranges and do hot 32 indicate any unexpected environmental concentrations in the area. Based on natural and

33 manmade sources, residents living near the proposed IIFP facility could be expected to receive,

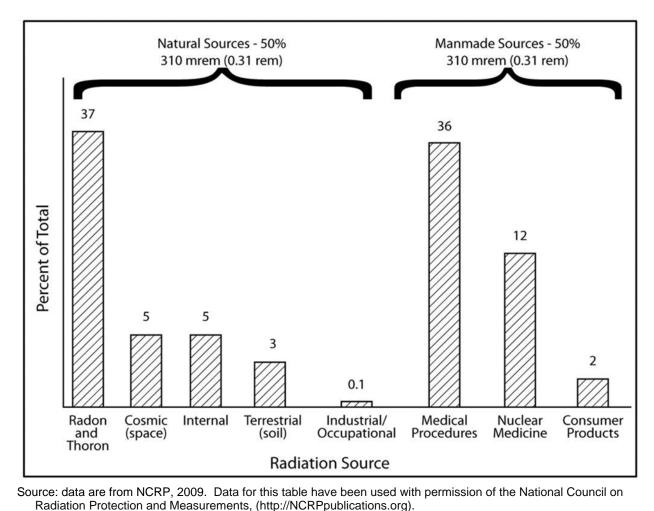
34 on average, an annual dose of approximately 6.2 mSv (620 millirem).

### 35 **3.12.2 Background Chemical Characteristics**

The 16-ha (40-ac) area that would contain the proposed facility is undeveloped land. There is no known past activity on this land that would make its background chemical characteristics

38 different than other undeveloped land. No site-specific chemical data are available.

#### Figure 3-27. Major Sources and Levels In The Vicinity of the Proposed FEP/DUP Background Radiation Exposure



34 5 6

#### 7 3.13 References

8 (AHA, 2007) American Hospital Association. 2007. AHA Guide, America's Directory of

- 9 Hospitals and Health Care System.
- 10 (AIRNAV, 2010) AirNav, LLC. 2010. Lea County Airports. Available at
- 11 http://www.airnav.com/airport. Accessed on September 21, 2010.

12 (AMA, 2010) American Medical Association. 2010. Physician-Related Data Resource, Lea

13 County New Mexico and Eddy County New Mexico. Available at http://www.ama-assn.org/.

- 14 Accessed August 26, 2010.
- 15 (Anderson, Undated) Anderson, H. A. "Hat Ranch," Handbook of Texas Online. Available at
- 16 http://www.tshaonline.org/handbook/online/articles/aph04. Accessed November 20, 2010.
- 17 ADAMS Accession No. ML 112710277.

- 1 (Artesia, 2010) City of Artesia Water and Wastewater Department. 2010. Personal
- 2 Communication between M. Stroud, (City of Artesia Water and Wastewater Department) and
- 3 P. Baxter (TtNUS). September 28, 2010. ADAMS Accession No. ML112840402.
- 4 (BBER, 2008) University of New Mexico, Bureau of Business and Economic Research. 2008.
- 5 Population Projections for New Mexico and Counties. Released August 2008. Available at
- http://bber.unm.edu/demo/table1.htm. Accessed September 16, 2010. ADAMS Accession No.
   ML103430027.
- 8 (BEA, 2010) U.S. Department of Commerce, Bureau of Economic Analysis. 2010. Total
- 9 Employment, "Table CA25N Total Employment by Industry, New Mexico, Lea County New
- 10 Mexico, and Eddy County New Mexico, 2008," Updated August 9, 2010. Available at
- 11 http://bea.gov/regional/reis/action.cfm. Accessed September 21, 2010. ADAMS Accession No.
- 12 ML103430029.
- 13 (BEA, 2011a) U.S. Dept of Commerce, Bureau of Economic Analysis. 2011. "Table CA25N
- 14 Total Full-Time and Part-Time Employment by NAICS Industry, Lea County and Eddy County,
- 15 New Mexico, 2001" Updated April 21, 2011. Available at http://bea/gov/regional/reid/action/cfm.
- 16 Accessed May 31, 2011. ADAMS Accession No. ML 1212710284.
- 17 (BEA, 2011b) U.S. Dept of Commerce, Bureau of Economic Analysis. 2011. "Table CA25N
- 18 Total Full-Time and Part-Time Employment by NAICS Industry, Eddy County New Mexico,
- 19 2001" Updated April 21, 2011. Available at http://bea/gov/regional/reid/action/cfm. Accessed
- 20 May 31, 2011. ADAMS Accession No. ML 1212710284.
- (BLM, 2007) U.S. Bureau of Land Management. 2007. Visual Resource Inventory. April 30,
  2007. ADAMS Accession No. ML 112710288.
- 23 (BLM, 2008) U.S. Bureau of Land Management. 2008. Record of Decision and Approved
- 24 Resource Management Plan Amendment, BLM NM/PL-08-05-1610. Pecos District Office,
- 25 Roswell, New Mexico. April. Available at http://www.blm.gov/pgdata/etc/medialib/blm/
- 26 nm/field\_offices/roswell/rfo\_planning/special\_status\_species.Par.34868.File.dat/pdf\_sss\_rod\_r
- 27 mpa\_May\_2008.pdf. Accessed August 11, 2010. ADAMS Accession No. ML103090063.
- 28 (BLM, 2010) U.S. Bureau of Land Management. 2010. Lesser Prairie Chicken Corridor.
- 29 Roswell Field Office. Available at http://www.blm.gov/nm/st/en/fo/Roswell\_Field\_
- 30 Office/lpc\_corridor.html. Accessed August 16, 2010. ADAMS Accession No. ML103090065.
- 31 (BLS, 2010a) U. S. Department of Labor, Bureau of Labor Statistics. 2010. Local Area
- 32 Unemployment Statistics (LAUS), 2001 to 2010, New Mexico, Lea County and Eddy County
- 33 New Mexico. Available at http://data.bls.gov/. Accessed September 21, 2010. ADAMS
- 34 Accession No. ML103430031.
- 35 (BLS, 2010b) U. S. Department of Labor, Bureau of Labor Statistics. 2010. Labor Force
- 36 Statistics from the Current Population Survey, USA. Available at http://data.bls.gov/. Accessed
- 37 September 21, 2010. ADAMS Accession No. ML103430033.
- 38 (Carlsbad, 2010) City of Carlsbad Waste Water Treatment Plant. 2010. Personal
- 39 Communication between A. Sena (City of Carlsbad Waste Water Treatment Superintendent)
- 40 and P. Baxter (TtNUS). November 17, 2010. ADAMS Accession No. ML112840422

- 1 (Carter, 2010) Carter, P.S. 2010. Criteria for disturbing soils on the site classified at Farmland
- 2 of Statewide Importance. Personal Communication between P. Carter (District Conservationist,
- 3 NRCS, NM) and Krista Dearing (TtNUS) on August 16, 2010. ADAMS Accession No.
- 4 ML112840429.
- 5 (CCS, 2006) Center for Climate Studies. 2006. Appendix D: New Mexico Greenhouse Gas
  6 Inventory and Reference Case Projections, 1990 2020. Prepared for the New Mexico
  7 Environment Department. November, 2006. ADAMS Accession No. ML1127103003.
- 8 (Center for Biological Diversity, 2002) Center for Biological Diversity. 2002. Petition to List the
  9 Sand Dune Lizard, *Sceloporus arenicolus*, as a Threatened or Endangered Species Under the
  10 U. S. Endangered Species Act. Available at http://www.biologicaldiversity.org/species/reptiles/
  11 dunes\_sagebrush\_lizard/pdfs/petition.pdf. Accessed October 24, 2011. ADAMS Accession No.
  12 ML112710308.
- 13 (CEQ, 1997) Council on Environmental Quality. 1997. Environmental Justice Guidance Under
- 14 the National Environmental Policy Act. December 1997. Executive Office of the President.
- 15 ADAMS Accession No. ML103430030.
- (CFC, Undated) Central Flyway Council. Undated. "The Central Flyway." Available at
   http://central.flyways.us/. Accessed August 17, 2010. ADAMS Accession No. ML103090070.
- (City of Albuquerque, 2011) City of Albuquerque. 2011. "Industrial Revenue Bonds Explained."
   Available at http://www.cabq.gov/econdev/irbs.html. Accessed March 21, 2011.
- 20 (Clampitt, 2008) Clampitt, M. A. 2008. Hobbs and Lea County (Images of America:
- 21 New Mexico). Arcadia Publishing.
- 22 (Crone and Wheeler, 2000) Crone, A.J. and R. L. Wheeler, R.L. 2000. Data for Quaternary
- 23 Faults, Liquefaction Features, and Possible Tectonic Features in the Central and Eastern United
- 24 States, East of the Rocky Mountain Front. U.S. Geological Survey Open File Report 00-0260.

Available at http://pubs.usgs.gov/of/2000/ofr-00-0260/ofr-00-0260.pdf. ADAMS Accession No.
 ML103080519.

- 27 (CRS, 2007) Congressional Research Service. 2007. CRS Report for Congress State
- 28 Greenhouse Gas Emissions: Comparison and Analysis. Jonathan Ramseur. Prepared for
- 29 Members and Committees of Congress. December 5, 2007. Available at
- 30 http://opencrs.com/document/RL34272/. Accessed March 22, 2011. ADAMS Accession No.
- 31 ML112710313.
- 32 (Daras, 2009) Daras, S. 2009. Cultural Resource Survey of 640 acres for the Arkansas
- 33 Junction Site, Lea County, New Mexico. 2009 Report No. 1224. Prepared for New Mexico
- 34 State Land Office by Lone Mountain Archeological Services, Inc. 2009. ADAMS Accession No.
- 35 ML113120204.
- 36 (Dick-Peddie, 1993) Dick-Peddie, W. 1993. New Mexico Vegetation Past, Present, and Future.
   37 University of New Mexico Press. 1993.
- (DOE 2004a) U.S. Department of Energy. 2004. Final Environmental Impact Statement for
   Construction and Operation of a Depleted Uranium Hexafluoride Conversion Facility at the

- Paducah, Kentucky Site, DOE/EIS-0359. Washington, D,C., June 2004. ADAMS Accession
   No. ML ML051030392.
- 3 (DOE 2004b) U.S. Department of Energy. 2004. Final Environmental Impact Statement for
  4 Construction and Operation of a Depleted Uranium Hexafluoride Conversion Facility at the
  5 Portsmouth Ohio Site, DOE/EIS-0360. Washington, D.C. June 2004. ADAMS Accession No.
  6 050380334.
- 7 (DOE, 2006) U.S. Department of Energy, 2006. Waste Isolation Pilot Plant Contact Handled
- 8 (CH) Waste Documented Safety Analysis, DOE/WIPP-95-2065 Rev. 10, Washington, D.C.,
- 9 November, 2006. Available at http://www.energy.ca.gov/nuclear/yucca/documents/AG-155-
- 10 2007-005754.pdf. Accessed August 21, 2010. ADAMS Accession No. ML103080100.
- 11 (eBird, 2011) Audubon and Cornell Lab of Ornithology. 2011. Bird Observations for Lea
- 12 County, New Mexico. Available at http://ebird.org/ebird/GuideMe?step=saveChoices&
- 13 getLocations=counties&parentState=US-NM&bMonth=01&bYear=1900&eMonth=12&eYear=
- 14 2010&reportType=location&counties=US-NM-025&continue.x=36&continue.y=4&continue
- 15 =Continue. Accessed January 20, 2011.
- 16 (ECP, 2008) Eddy County Comprehensive Plan, 2008. Eddy County Comprehensive Plan,
- 17 October. Available at http://www.co.eddy.nm.us/, http://www.co.eddy.nm.us/EddyCty-
- 18 FinalRPT10-08.pdf. Accessed August 31, 2010. ADAMS Accession No. ML103430034.
- 19 (Eddy County, 2007) Eddy County, New Mexico. 2007. Eddy County, New Mexico. County
- Treasurer. 2007. Available at http://www.co.eddy.nm.us/treasurer.html. Accessed August 31,
   2010.
- (eHOW) eHOW. Undated. "FEMA Flood Zone Definitions. Available at http://www.ehow.com/
   about\_5043095\_fema-flood-zone-definitions.html/ Accessed October 29, 2010.
- 24 (EPA, 1974) U. S. Environmental Protection Agency. 1974. Information on Levels of
- 25 Environmental Noise Requisite to Protect Public Health and Welfare with an Adequate Margin of
- 26 Safety," EPA/ONAC 550/9-74-004. March 1974. Available at http://www.nonoise.org/
- 27 library/levels74/levels74.htm. Accessed on December 13, 2010. ADAMS Accession No.
- 28 ML110110692.
- 29 (EPA, 2009a) U.S. Environmental Protection Agency. 2009. Lea County, New Mexico
- 30 Emissions by Category Report Criteria Air Pollutants, Texas. Washington, D.C., January 10,
- 31 2009. Available at http://www.epa.gov/oar/data/geosel.html. Accessed on May 31, 2011.
- 32 ADAMS Accession No. ML1112710378.
- 33 (EPA, 2009b) U.S. Environmental Protection Agency. 2009. County Air Quality
- 34 Report Criteria Air Pollutants for Eddy, Lea, and Sandoval Counties, New Mexico,
- and El Paso County, Texas. Washington, D.C. January, 10, 2009. Available at
- 36 http://www.epa.gov/oar/data/geosel.html. Accessed on May 31, 2011.
- 37 (EPA, 2010a) U.S. Environmental Protection Agency. 2010. Inventory of U.S. Greenhouse Gas
- 38 Emissions and Sinks: 1990–2008. Executive Summary. April 15, 2010. Available at
- 39 http://www.epa.gov/climatechange/emissions/usgginv\_archive.html. Accessed March 10, 2011.
- 40 ADAMS Accession No. ML112710366.

- 1 (EPA, 2010b) U.S. Environmental Protection Agency. 2010. "Safe Drinking Water Information
- 2 System (SDWIS)." Available at http://oaspub.epa.gov/enviro/sdw\_form\_v2.create\_page?
- 3 state\_abbr=NM. Accessed August 26, 2010. ADAMS Accession No. ML 103430026.
- 4 (Fahlquist, 2003) Fahlquist, L. 2003. Ground-Water Quality of the Southern High Plains
- 5 Aquifer, Texas and New Mexico. U.S. Geological Survey Open File Report 03-345. Available 6 at http://co.water.usgs.gov/nawqa/hpgw/reports/ofr03\_345.pdf. Accessed July 28, 2010.
- 7 ADAMS Accession No. ML103080521.
- 8 (FBI, 2009a) Federal Bureau of Investigation. 2009. Uniform Crime Report, "Table 80: Full-
- 9 time Law Enforcement Employees, by State, by Metropolitan and Nonmetropolitan Counties,
- 2009." Available at http://www.fbi.gov/ucr/. Accessed September 21, 2010. ADAMS Accession
  No. ML103430037.
- (FBI, 2009b) Federal Bureau of Investigation. 2009. Uniform Crime Report, "Table 78: Full-time
  Law Enforcement Employees, by State, by Cities, 2008." Available at http://www.fbi.gov/ucr/.
  Accessed September 21, 2010. ADAMS Accession No. ML103430041.
- (Gerald, 1974) Gerald, R.E. 1974. Aboriginal Use and Occupation by Tigua, Manso, and Suma
  Indians. Garland Publishing. 1974.
- 17 (GL Environmental, 2010a). GL Environmental, Inc. 2010. 2010 Soil and Vegetation
- 18 Characterization Report. Prepared for International Isotopes Fluorine Products. ADAMS19 Accession No. ML112140543.
- (GL Environmental, 2010b) GL Environmental, Inc. 2010. Existing Groundwater Condition in
   Section 27, Range 18 South, Township 36 East. Prepared for International Isotopes Fluorine
   Products. ADAMS Accession No. ML112720073.
- (GL Environmental, 2010c) GL Environmental, Inc. 2010. 2010 Soil and Vegetation Survey
   Report. Prepared for International Isotopes Fluorine Products. November 29, 2010. ADAMS
   Accession No. ML112720310.
- (GL Environmental, 2010d) GL Environmental, Inc. 2010. Status and Habitat of the Dune
  Sagebrush Lizard at the Proposed Site for the International Isotopes Fluorine Products Facility
  in Lead County, New Mexico. Prepared for International Isotopes Fluorine Products. November
  11, 2010. ADAMS Accession No. ML112720311.
- (Hart and McAda, 1985) Hart, D.L. and D. P. McAda, 1985. Geohydrology of the High Plains
  Aquifer in Southeastern New Mexico. U.S. Geological Survey Hydrologic Atlas 679. Available at
  http://pubs.er.usgs.gov/#search:basic/query=HA-679/page=1/page\_size=25:0. Accessed
  August 9, 2010. ADAMS Accession No. ML103080964.
- 34 (Hat Ranch, 2010) Hat Ranch. 2010. "Ranch History." Hat Ranch Quarter Horses,
- 35 http://www.hatranchquarterhorses.com/history.html .Accessed December 12, 2010. ADAMS
- 36 Accession No. ML112710379.
- 37 (HFD, 2010) City of Hobbs Fire Department. 2010. Fire Protection and Law Enforcement in
- 38 Hobbs and New Mexico. Personal Communication between C. Allen (Hobbs Fire Department)
- and P. Baxter (TtNUS), September 1, 2010. ADAMS Accession No. ML112840437.

- 1 (Hickerson, 1994) Hickerson, N.P. 1994. The Jumanos: Hunters and Traders of the South 2 Plains. University of Texas Press. 1994.
- 3 (Hobbs, 2010) City of Hobbs. 2010. Personal communication between L. Wilson (City of Hobbs
- 4 City Hall) and P. Baxter (TtNUS). September 28 30, 2010. ADAMS Accession No.
- 5 ML112840425.
- 6 (Hobbs Country Club, 2010) Hobbs Country Club. 2010. Available at
- 7 http://www.hobbscountryclub.com/golf/proto/hobbscountryclub/ directions/directions.htm.
- 8 Accessed November 11, 2010.
- 9 (Hobbs Motorsports Park, 2010) Hobbs Motorsports Park. 2010. Available at
- 10 http://www.hobbsmotorsportspark.com/general/contact.htm. Accessed November 11, 2010.
- 11 (HRSA, Undated) U. S. Department of Health and Human Resources, Health Resources and
- 12 Services Administration. Undated. Medically Underserved Areas by State and County.
- 13 Available at http://muafind.hrsa.gov/. Accessed August 27, 2010. ADAMS Accession No.
- 14 ML103430043.
- 15 (Hunt, 1977) Hunt, C.B. 1977. Surficial Geology of Southeast New Mexico. New Mexico
- 16 Bureau of Mines & Mineral Resources, Geologic Map 41. ADAMS Accession No.
- 17 ML103080523.
- 18 (ICC, 1979) U.S. Indian Claims Commission. 1979. "U.S. Indian Claims Commission, August
- 19 13, 1946-September 30, 1978: Final Report and Map (Indian Land Areas Judicially Established,
- 20 1978)."U.S. Government Printing Office. 1979. Available at http://www.nps.gov/history/nagpra/
- 21 DOCUMENTS/ClaimsMAP.HTM and http://www.nps.gov/history/nagpra/DOCUMENTS/
- JUDICIAL.PDF. Accessed August 15, 2010. ADAMS Accession No. ML103080097.
- (IIFP, 2009) International Isotopes Fluorine Products. Inc. 2009. Fluorine Extraction Process
   and Depleted Uranium De-conversion Plant (FEP/DUP) Environmental Report, Revision A, ER IFP-001. December 27, 2009. ADAMS Accession No. ML100630503.
- (IIFP, 2011) International Isotopes Fluorine Products, Inc. 2011. Fluorine Extraction Process
   and Depleted Uranium De-conversion Plant (FEP/DUP) Official Responses to Environmental
   Report RAIs, Revision A. March 31, 2011. ADAMS Accession No. ML110970481.
- (INIS, 2011) International Isotopes, Inc. 2011. "International Isotopes Inc. Provides an Update
   Summary on the Progress of the Uranium Deconversion and Fluorine Extraction Processing
   Facility" Press Release. Idaho Falls, ID, February 7, 2011. Available at http://www.intisoid.com/
   wp-content/uploads/2010/08/INISAnnouncesContinuedProgress TowardstheLicensingand Construction pdf. Accessed March 28, 2011. ADAMS Accession No. MI 112710381
- Construction.pdf. Accessed March 28, 2011. ADAMS Accession No. ML112710381.
- 34 (IPCC, 2007) Intergovernmental Panel on Climate Change. 2007. Summary for Policy Makers
- 35 in: Climate Change 2007: The Physical Science Basis. Contribution of Working Group I to the
- 36 Fourth Assessment Report of the Intergovernmental Panel on Climate Change. S. Solomon, D.
- 37 Qin, M. Manning, Z. Chen. M. Marquis, K.B. Averyt, M. Tignor and H.L. Miller (eds.).
- 38 Cambridge University Press, Cambridge, United Kingdom and New York, NY, USA. Available
- 39 at http://www.ipcc.ch/publications\_and\_data/ar4/wg1/en/spm.html. Accessed October 24, 2011.
- 40 ADAMS Accession No. ML112710385.

- 1 (IPH, 2010) Iowa Pacific Holdings, LLC 2010. Texas-New Mexico Railroad. Available at
- http://www.iowapacific.net/texas-new-mexico-railroad.html. Accessed on September 21, 2010.
   ADAMS Accession No. ML 103430159.
- 4 (Kelley, 1986) Kelley, J.C. 1986. Jumano and Patarabueye: Relations at La Junta de los Rios.
  5 University of Michigan, Museum of Anthropology. Anthropological Papers No. 77.
- 6 (Lea County, 2009) Lea County, New Mexico. 2009. "2009 Tax Levies, Lea County, New
- Mexico." Available at http://www.leacounty.net/. Accessed August 31, 2010. ADAMS
   Accession No. ML103430051.
- 9 (Leedshill-Herkenhoff et al., 2000) Leedshill-Herkenhoff, Inc., John Shomaker & Associates,
- 10 Inc., and Montgomery and Andrews. 2000. Region 16: Lea County Regional Water Plan.
- 11 Prepared for the Lea County Water User's Association. Available at http://www.ose.state.
- 12 nm.us/isc\_regional\_plans16.html. Accessed July 25, 2010.
- 13 (Limburg, 2009) Limburg, E. 2009. Recent and Potential Volcanism of New Mexico. April 16,
- 2009. Available at http://dspace.nmt.edu/dspace/handle/10136/296. Accessed August 16,2010.
- 16 (Lin and Sanford, 2000) Lin, K., and A.R., Sanford. 2000. Some Characteristics of a
- 17 Probabilistic Seismic Hazard Map for New Mexico. July 2000. New Mexico Institute of Mining
- 18 and Technology Geophysics Open-File Report 92. Available at http://www.ees.nmt.edu/Geop/
- 19 nmquakes/R92/R92.HTM. Accessed August 15, 2010
- 20 (Lovington, 2010) City of Lovington Wastewater Treatment Plant. 2010. Personal
- 21 Communication between M. De La Cruz (City of Lovington Wastewater Treatment Plant) and
- P. Baxter (TtNUS). September 30, 2010. ADAMS Accession No. ML112840439.
- (LPD, 2010) Lovington Police Department. 2010. "Law Enforcement in Hope, Lovington, New
  Mexico and Mutual Aid Agreements." Personal Communication between Chief M.Bird (Loving
  Police Department) and P Baxter (TtNUS). September 1, 2010. ADAMS Accession No.
  ML112840414.
- 27 (Machette, et al., 1998) Machette, M.N., Personius, S.F., Kelson, K.I., Haller, K.M., and
- R.L. Dart. 1998. Map of Quaternary Faults and Folds in New Mexico and Adjacent Areas.
- U.S. Geological Survey Open File Report 98-521, (Revised 2000). ADAMS Accession No.
   ML103080536.
- 31 (Main, 1992) Main, R. 1992. Limited Testing at Maljamar Lea County, New Mexico.
- Archaeological Notes 78. Prepared for Museum of New Mexico, Office of Archaeological
   Studies. Santa Fe, NM. 1992.
- 34 (McAda, 1984) McAda, D.P. 1984. Projected Water-Level Declines in the Ogallala Aquifer in
- 35 Lea County, New Mexico. U.S. Geological Survey Water-Resources Investigations Report 84
- 36 4062. Available at http://pubs.er.usgs.gov/#search:basic/query=water%20resources
- 37 %20investigation%20report%2084-4062/page=1/page\_size=25:0. Accessed July 28, 2010.
- 38 ADAMS Accession No. ML103080967.

- 1 (McCoy and Perry, 2004) McCoy, A.M., and R.L. Perry. 2004. Second Draft, Lea County Deep
- 2 Aquifer Study. Prepared for Lea County Water Users Association. John Shomaker &
- 3 Associates, Inc. ADAMS Accession No. ML103080447.
- 4 (McGuire et al., 2003) McGuire, V.L., M. R. Johnson, R. L. Schieffer, J. S. Stanton, S. K.
- 5 Sebree, and I. M. Verstraeten. 2003. Water Storage and Approaches to Groundwater
- 6 Management, High Plains Aquifer, 2000 Circular 1243. U.S. Geological Survey. Available at
- 7 http://pubs.er.usgs.gov/#search:basic/query=circular%201243/page=1/page\_size=25:0.
- 8 Accessed July 29, 2010. ADAMS Accession No. ML103080969.
- 9 (McLemore, et. al., 2007) McLemore, V., T., Hoffman, G.K., Mansell, M., Jones, G. R., Krueger,
- 10 C.B., and M. Wilks. 2007. Mining Districts in New Mexico. July 2007. New Mexico Bureau of
- 11 Geology and Mineral Resources Open File Report 494. Available at http://geoinfo.nmt.edu/
- 12 publications/openfile/downloads/OFR400-499/476-499/494/494\_CDROM/NMMD\_
- 13 10July07\_fin.pdf. Accessed July 25, 2010. ADAMS Accession No. ML103080540.
- 14 (Merlan, 2010) Merlan, Thomas. 2010. Historic Homesteads and Ranches in New Mexico: A
- Historic Context. State of New Mexico, Historic Preservation Division. ADAMS Accession No.
   ML112710390.
- 17 (Musharrafieh and Chudnoff, 1999) Musharrafieh, G., and M. Chudnoff. 1999. Numerical
- 18 Simulation of Groundwater Flow for Water Rights Administration in the Lea County
- 19 Underground Water Basin New Mexico, Technical Report 99-1. Prepared for the New Mexico
- 20 Office of the State Engineer. January 1999. Available at http://www.ose.state.nm.us/
- 21 publications\_library\_hydrologyrpts.html. Accessed July 27, 2010. ADAMS Accession No.
- 22 ML103080980.
- 23 (NatureServe, 2009) NatureServe. 2009. International Ecological Classification Standard:
   24 Terrestrial Ecological Classifications. NatureServe Central Databases. Arlington, Va. Available
- 25 at http://www.natureserve.org/getData/vegData/nsDescriptions.pdf. Accessed August 17, 2010.
- 26 (NCDC, 2010) National Climatic Data Center. 2010. Storm Events Lea County, New Mexico.
   27 Available at http://www4.ncdc.noaa.gov/cgi-win/wwcgi.dll?wwevent~storms. Accessed August
   28 24 2010. ADAMS Accession No. ML103080177.
- 29 (NCES, 2008) National Center for Education Statistics. 2008. Search for Public School
- 30 Districts District Name: Hobbs Municipal Schools. Available at http://nces.ed.gov/
- 31 ccd/districtsearch/. Accessed March 10, 2011. ADAMS Accession No. ML112710441.
- 32 (NCES, 2009) National Center for Education Statistics. 2009. Finance 2008-2009. Institution:
- 33 New Mexico Junior College (187903). Available at http://nces.ed.gov/ipeds/
- 34 datacenter/Default.aspx. Accessed March 10, 2011. ADAMS Accession No. ML112710447.
- 35 (NCES, 2010a) National Center for Education Statistics. 2010. Search for Public School
- 36 Districts, Lea and Eddy Counties, New Mexico. Available at http://nces.ed.gov/
- 37 ccd/districtsearch/. Accessed August 30, 2010. ADAMS Accession No. ML103430054.
- 38 (NCES, 2010b) National Center for Education Statistics. 2010. Search for Private Schools, Lea
- 39 and Eddy Counties, New Mexico. Available at http://nces.ed.gov/ccd/districtsearch/. Accessed
- 40 August 31, 2010. ADAMS Accession No. ML103430061.

- 1 (NCES, 2010c) National Center for Education Statistics. 2010. College Navigator. Available at
- 2 http://nces.ed.gov/collegenavigator/. Accessed August 30, 2010 September 1, 2010. ADAMS
- 3 Accession No. ML103430065.
- 4 (NCRP, 1987) National Council on Radiation Protection and Measurements. 1987. Ionizing
- 5 Radiation Exposure of the Population of the United States. NCRP Report No. 93.
- 6 September 1, 1987.
- 7 (NCRP, 2009) National Council on Radiation Protection and Measurements. 2009. Ionizing
- 8 Radiation Exposure of the Population of the United States. NCRP Report No. 160, Bethesda,
  9 MD. March 3, 2009.
- 10 (Nicholson and Clebsch, 1961) Nicholson, A. and A. Clebsch. 1961. Geology and Ground-
- 11 Water Conditions in Southern Lea County, New Mexico. New Mexico Bureau of Mines and
- 12 Mineral Resources Ground-Water Report 6. ADAMS Accession No. ML103080877.
- (NMBGMR, 2003) New Mexico Bureau of Geology and Mineral Resources. 2003. Geologic
   Map of New Mexico. ADAMS Accession No. ML103080881.
- 15 (NMBGMR, 2010) New Mexico Bureau of Geology and Mineral Resources, 2010.
- 16 Physiographic Map of New Mexico. Available at http://geoinfo.nmt.edu/tour/. Accessed March
- 17 7, 2011. ADAMS Accession No. ML112710476.
- 18 (NMDOT, 2009) New Mexico Department of Transportation. Consolidated Highway Database
- 19 (CHDB). Website no longer accessible. Accessed April 10, 2009. ADAMS Accession No.20 ML112860287.
- 21 (NMED, 2010a) New Mexico Environment Department. 2010. Inventory of New Mexico
- 22 Greenhouse Gas Emissions: 2000 2007. Prepared by the New Mexico Environment
- 23 Department. March 15, 2010. Available at http://www.nmenv.state.nm.us/cc/documents/
- 24 GHGInventoryUpdate3\_15\_10.pdf. Accessed March 11, 2011. ADAMS Accession No.
- 25 ML112710489.
- (NMED, 2010b) New Mexico Environment Department. 2010. "RE: FOIA Request." Personal
  Communication between M. Huber (New Mexico Environment Department) and N. Hill (TtNUS).
  September 22, 2010. ADAMS Accession No. ML112850086.
- 29 (NMED, 2010c) New Mexico Environment Department, Ground Water Quality Bureau. 2010.
- 30 Ground Water Regulated Facilities, List of Current Discharge Permits, updated 07/29/2010.
- 31 Available at http://www.nmenv.state.nm.us/gwb/NMED-GWQB-Permits.htm. Accessed August
- 32 31, 2010. ADAMS Accession No. ML112710484.
- 33 (NMEMNRD, 2010a) New Mexico Energy, Minerals, and Natural Resources Department. 2009
- 34 Annual Report. Available at http://www.emnrd.state.nm.us/main/documents/EMNRD2009
- 35 AnnualReportWeb.pdf. Accessed July 28, 2010. ADAMS Accession No. ML103080893.
- 36 (NMEMNRD, 2010b) New Mexico Energy, Minerals, and Natural Resources Department. 2010.
- 37 New Mexico Oil & Gas Wells. Available at http://mapserve.nmt.edu/Website/
- 38 NMOG/viewer.htm. Accessed August 12, 2010.
- 39 (NMGF, 2008a) New Mexico Department of Game and Fish. 2008. "2007-2008 Pronghorn
- 40 Antelope Hunter Harvest Report." New Mexico Dept. of Game and Fish, Santa Fe, NM.

- 1 Available at http://www.wildlife.state.nm.us/recreation/hunting/harvest/documents/07-
- 2 08PronghornAntelopeHarvestReportv2.pdf. Accessed August 17, 2010. ADAMS Accession
- 3 No. ML103090074.
- 4 (NMGF, 2008b) New Mexico Department of Game and Fish. 2008. "New Mexico's Quail:
- 5 Biology, Distribution, and Management Recommendations." New Mexico Dept. of Game and
- 6 Fish, Santa Fe, NM. Available on line at http://www.wildlife.state.nm.us/publications/documents/
- 7 QuailHabitat.pdf. Accessed August 17, 2010. ADAMS Accession No. ML103090080.
- 8 (NMGF, 2009) New Mexico Department of Game and Fish. 2009. "New Mexico Pronghorn
- 9 Management." Presentation to the New Mexico State Game Commission. Available at
- 10 http://www.wildlife.state.nm.us/commission/presentations/documents/PronghornManagement.p
- 11 df. Accessed August 17, 2010. ADAMS Accession No. ML103090060
- 12 (NMGF, 2010a) New Mexico Department of Game and Fish. 2010. New Mexico Deer Harvest
- 13 Survey Report for the 2009-2010 Season. Available at http://www.wildlife.state.nm.us/
- 14 recreation/hunting/harvest/documents/2009-2010\_ DeerHarvestReport.pdf. Accessed October
- 15 14, 2010. ADAMS Accession No. ML103090088.
- 16 (NMGF, 2010b) New Mexico Department of Game and Fish. 2010. Biota Information System
- 17 of New Mexico Database Query for Lea County. Available at http://www.bison-
- 18 m.org/reports.aspx?rtype=13&category=&county='025',&gapveg=&habitat=&landuse=&otherdist
- 19 =&statenm=&status='101','102','105','106','107','112','201','202','215'. Accessed August 17,
- 20 2010. ADAMS Accession No. ML103090102.
- (NMGF, 2010c) New Mexico Department of Game and Fish. 2010. "Biota Information System
   of New Mexico." Available at http://www.bison-m.org/speciesbooklet.aspx. Accessed October
   14, 2010. ADAMS Accession No. ML103090099.
- 24 (NMGF, Undated 1) New Mexico Department of Game and Fish. Undated. Green Meadows
- 25 Lake NM State Wildlife Area. Available at http://www.wildlife.state.nm.us/conservation/
- 26 wildlife\_management\_areas/documents/GreenMeadowLk.pdf. Accessed August 9, 2010.
- 27 ADAMS Accession No. ML103090353.
- 28 (NMGF, Undated 2) New Mexico Department of Game and Fish. Undated. Prairie Chicken
- 29 Wildlife Areas. Available at http://www.wildlife.state.nm.us/recreation/gain/documents/
- 30 maps/PCAs.pdf. Accessed August 13, 2010. ADAMS Accession No. ML103090360.
- 31 (NMHPD, 2001) New Mexico Historic Preservation Division. 2001. Office of Cultural Affairs.
- 32 New Mexico Historic Preservation: A Plan for 2002-2006. Santa Fe, NM. Available at
- 33 http://www.nmhistoricpreservation.org/plan/2002-2006plan.pdf. Accessed July 25, 2010.
- 34 ADAMS Accession No. ML103080080.
- 35 (NMHPD 2005) New Mexico Historic Preservation Division, Department of Cultural Affairs.
- 36 August 15, 2005. New Mexico Register, Volume XVI, Number 15. Title 4, Cultural Resources;
- 37 Chapter 10, Cultural Properties and Historic Preservation; Part 15, Standards for Survey and
- 38 Inventory. Santa Fe, NM. ADAMS Accession No. ML112710497.
- 39 (NMHPD, 2011) New Mexico Historic Preservation Division. New Mexico's Rich Cultural
- 40 Heritage: Listed State and National Register Properties. Santa Fe, NM. 2011. Available at

- 1 http://www.nmhistoricpreservation.org/documents/PropertiesByCounty.pdf.Accessed April 26,
- 2 2011. ADAMS Accession No. ML112710469.
- 3 (NMMA, Undated) New Mexico Museum of Art. Undated. "Growing New Mexico: History:
- 4 Ranching." New Mexico Art Tells New Mexico History. Available at
- 5 http://www.nmartmuseum.org/online/nmhistory/growing-new-mexico/ranching/history-
- 6 ranching.html. Accessed July 8, 2011.
- 7 (NMOSE, 2008) New Mexico Office of the State Engineer. 2008. New Mexico Water Use by
- 8 Categories, 2005, Technical Report 52. Available at http://www.ose.state.nm.us/PDF/
- 9 Publications/Library/TechnicalReports/TechReport-052.pdf. Accessed July 25, 2010. ADAMS
- 10 Accession No. ML103080984.
- 11 (NMOSE, 2009) New Mexico Office of the State Engineer. 2009. Proposed Lea County
- Underground Water Basin Guidelines for Review of Water Right Applications. Adopted May 25,
   2009. Accessed July 29, 2010. ADAMS Accession No. ML103080986.
- (NMOSE, 2010) New Mexico Office of State Engineer. 2010. Lea County Wells with Well Logs.
   Available at http://nmwrrs.ose.state.nm.us/nmwrrs/index.html. Accessed July 29, 2010.
- 16 (NMOSE, 2011) New Mexico Office of the State Engineer. Underground Water Basin Map in
- 17 New Mexico. 2011. Available at ttp://www.ose.state.nm.us/PDF/Maps/underground\_water.pdf.
- 18 Accessed June 5, 2011. ADAMS Accession No. ML112710537.
- 19 (NMRPTC, 1999) New Mexico Rare Plant Technical Council. 1999. New Mexico Rare Plants.
- 20 Albuquerque, New Mexico: New Mexico Rare Plants Home Page. Available at
- 21 http://nmrareplants.unm.edu (Latest update: July 22, 2010). Accessed on July 26, 2010.
- 22 (NMT, 2010) New Mexico Tech Institute of Mining and Technology. 2010. New Mexico Oil and
- 23 Gas. Available at http:// mapserve.nmt.edu/Website/NMOG/viewer.htm. Accessed August 12,
- 24 2010. ADAMS Accession No. ML112710538.
- 25 (NMTRD, 2010a) New Mexico Taxation and Revenue Department. 2010. FYI-350. For Your
- 26 Information. Corporate Income Tax and Corporate Franchise Tax. Rev. 7/10. Available at
- 27 http://www.tax.newmexico.gov/. Accessed August 31, 2010. ADAMS Accession No.
- 28 ML103430069.
- 29 (NMTRD, 2010b) New Mexico Taxation and Revenue Department. 2010. Personal Income
- Tax. Available at http://www.tax.newmexico.gov/All-Taxes/Pages/Personal-Income-Tax.aspx.
   Accessed August 31, 2010.
- 32 (NMTRD, 2011) New Mexico Taxation and Revenue Department. 2011. "Gross Receipts Tax."
- 33 Available at http://www.tax.newmexico.gov/All-Taxes/Pages/Gross-Receipts-Tax.aspx.
- 34 Accessed March 31, 2011.
- 35 (NMWQCC, 2002) New Mexico Water Quality Control Commission. 2002. "Water Quality and
- 36 Water Pollution in New Mexico." A report prepared for submission to the Congress of the
- 37 United States by the State of New Mexico pursuant to Section 305(b) of the Federal Clean
- 38 Water Act. Santa Fe. NMED/SWQ-02/1. Available at http://www.nmenv.state.nm.us/
- 39 swqb/305b/2002/2002\_305b\_Report-Introduction.pdf. Accessed October 11, 2011.

- 1 (NPS, Undated) National Park Service, U. S. Department of the Interior. Undated. "Indian
- 2 Reservations in the Continental United States," Available at http://www.nps.gov/. Accessed
- 3 September 2, 2010. ADAMS Accession No. ML103430075.
- 4 (NRC, 2003) U.S. Nuclear Regulatory Commission. 2003. Environmental Review Guidance for
- 5 Licensing Actions Associated with NMSS Programs. Final Report. NUREG-1748. August
- 6 2003. Division of Waste Management, Washington, D.C. ADAMS Accession No. ML
- 7 ML032450279.
- 8 (NRC, 2005) U.S. Nuclear Regulatory Commission. 2005. Environmental Impact Statement for 9 the Proposed National Enrichment Facility in Lea County, New Mexico. Final Report. NUREG
- 10 1790. June 2005. ADAMS Accession No's. ML051730238 (v1) and ML051730292 (v2).
- 11 (NRCS, 2010) U.S. Department of Agriculture, Natural Resource Conservation Service. 2010.
- Custom Soil Resource Report for Lea County, New Mexico. August 16, 2010. ADAMSAccession No. ML103080906.
- 14 (Ocotillo Park Golf Course, 2010) Ocotillo Park Golf Course. 2010. Ocotillo Park website,
   15 Directions. Available at http://home.valornet.com/lyle/location.htm. Accessed November 11,
- 16 2010. ADAMS Accession No. ML112710544.
- 17 (Pfeil, et al., 2001) Pfeil, J.P., A.J. Leavitt, M. E. Wilks, S. Azevedo, L. Hemenway, K. Glesener,
- and J.M. Baker. 2001. Mines, Mills and Quarries in New Mexico. Mining and Minerals Division,
   New Mexico Energy, Minerals, and Natural Resources Department and New Mexico Bureau of
- 20 Geology and Mineral Resources New Mexico Institute of Mining and Technology. ADAMS
- 21 Accession No. ML103080933.
- 22 (Rothman and Holder, 1998) Rothman, H. K. and D. Holder. 1998. Promise Beheld and the
- 23 Limits of Place: A Historic Resource Study of Carlsbad Caverns and Guadalupe Mountains
- 24 National Parks and the Surrounding Areas. Department of the Interior, National Park Service,
- 25 Washington, DC. 1998. ADAMS Accession No. ML103080082.
- 26 (Sanford, et. al., 2002) Sanford, A.R., K. Lin, I. Tsai, I., and L.H. Jaksha. 2002. Earthquake
- 27 Catalogs for New Mexico and Bordering Areas: 1969-1998. New Mexico Bureau of Geology 28 and Minoral Resources. Circular 210
- and Mineral Resources, Circular 210.
- 29 (Sanford, et. al., 2006) Sanford, A., T. Mayeau, J. Schlue, R. Aster, and L. Jaksha. 2006.
- Earthquake Catalogs for New Mexico and Bordering Area II: 1999-2004. November 2006. In
   New Mexico Geology, Volume 28, Number 4.
- 32 (Scholle, 2000) Scholle, P. 2000. An Introduction and Virtual Geologic Field Trip to the
- 33 Permian Reef Complex, Guadalupe and Delaware Mountains, New Mexico-West Texas.
- 34 Available at http://geoinfo.nmt.edu/staff/scholle/guadalupe.html. Accessed July 27, 2010.
- 35 (SORA, 2011) SORA. 2011. Lesser Prairie-Chicken Survey on the International Isotope
- Flourine Products Project Site-2011. Prepared for International Isotopes, Inc., May 24, 2011.
   ADAMS Accession No. ML112720317.
- 38 (Stephens & Assoc., 2009) Stephens & Associates, Inc. 2009. Preliminary 40-Year Water
- 39 Plan, City of Hobbs, New Mexico. October 30, 2009. Prepared for City of Hobbs, New Mexico.
- 40 ADAMS Accession No. ML103080960.

(Stokes and Stokes, 1996) Stokes, D.W. and L.Q. Stokes. 1996. Stokes Field Guide to Birds.
 Little, Brown, and Company. Boston.

3 (Sublett and Peery, 2009) L. Sublett and R. Peery. 2009. 40-Year Development Plan, Lea

- County, New Mexico. John Shomaker & Associate, Inc. July 2, 2009. ADAMS Accession No.
  ML112710546.
- 6 (Tillery, 2008) Tillery, A., 2008. Current (2004 2007) Conditions and Changes in
   7 Groundwater Levels from Predevelopment to 2007, Southern High Plain Aquifer, Southeast
- 8 New Mexico-Lea County Underground Water Basin. U.S. Geological Survey Scientific

9 Investigations Map 3044. Available at http://pubs.usgs.gov/sim/3044. Accessed July 28, 2010.

- 10 ADAMS Accession No. ML103080935.
- 11 (TPWD, 2007) Texas Parks and Wildlife Department. 2007. Migratory Flyways of North
- 12 America: Central Flyway. Available at http://www.tpwd.state.tx.us/huntwild/wild/birding/
- 13 migration/flyways/central/. Accessed August 16, 2010.
- (USACE, 2011) U.S. Army Corps of Engineers. 2011. Approved Jurisdictional Determination
   Form. SPA-2011-00030-LCO. 2011. ADAMS Accession No. ML112710549.
- 16 (USCB, 2000a) U. S. Census Bureau. 2000. Summary File 1 for New Mexico: Census 2000.
- 17 Available at http://www2.census.gov/census\_2000/datasets/Summary\_File\_1/New\_Mexico/.
- 18 Accessed July 23, 2010. ADAMS Accession No. ML112710551.
- 19 (USCB, 2000b) U. S. Census Bureau. 2000. Summary File 1 for Texas: Census 2000.
- Available at http://www2.census.gov/census\_2000/datasets/Summary\_File\_1/Texas/.
- Accessed July 23, 2010. ADAMS Accession No. ML112710551.
- 22 (USCB, 2000c) U. S. Census Bureau. 2000. Summary File 3 for New Mexico: Census 2000.
- 23 Available at http://www2.census.gov/census\_2000/datasets/Summary\_File\_3/New\_Mexico/.
- Accessed July 23, 2010. ADAMS Accession No. ML112710554.
- 25 (USCB, 2000d) U. S. Census Bureau. 2000. Summary File 3 for Texas: Census 2000.
- Available at http://www2.census.gov/census\_2000/datasets/Summary\_File\_1/Texas/.
   Accessed July 23, 2010. ADAMS Accession No. ML112710554.
- (USCB, 2000e) U. S. Census Bureau. 2000. P92. Poverty Status in 1999 of Households by
  Household Type by Age of Householder. Detailed Tables. Census 2000 Summary File 3 (SF
  3) Sample Data. Available at http://factfinder.census.gov/. Accessed July 26, 2010.
- (USCB, 2000f) U. S. Census Bureau. 2000. P3. Race and P4. Hispanic or Latino, and Not
   Hispanic or Latino by Race (Total Population). Detailed Tables. Census 2000 Summary File 1
   (SF 1) 100-Percent Data. Available at http://factfinder.census.gov/. Accessed September 7,
- 34 2010.
  - 35 (USCB, 2010a) U. S. Census Bureau. 2010. State and County Quick Facts, "Lea County and
  - 36 Eddy County New Mexico." Revised August 16. Available at http://quickfacts.census.gov/.
  - 37 Accessed September 21, 2010. ADAMS Accession No. ML103430121.
  - 38 (USCB, 2010b) U. S. Census Bureau. 2010. American Fact Finder, "Fact Sheet, Lea County
  - 39 New Mexico, Eddy County New Mexico, Hobbs New Mexico, and Carlsbad New Mexico,"

- Revised August 16. Available at http://factfinder.census.gov. Accessed September 21, 2010.
   ADAMS Accession No. ML103430104.
- 3 (USCB, 2010c) U. S. Census Bureau. 2010. Population Estimates, Vintage 2009, "Table 1.
  4 Annual Estimates of the Resident Population for Counties of New Mexico: April 1, 2000 to July
  5 1, 2009." Available at http://www.census.gov/. Accessed August 26, 2010. ADAMS Accession
  6 No. ML 103430109.
- 7 (USCB, 2010d) U. S. Census Bureau. 2010. Population Estimates, Vintage 2009, "Table 4.
- 8 Annual Estimates of the Resident Population for Incorporated Places of New Mexico: April 1,
- 9 2000 to July 1, 2009." Available at http://www.census.gov/. Accessed August 26, 2010.
- 10 ADAMS Accession No. ML 103430116.
- 11 (USCB, 2010e) U. S. Census Bureau. 2010. American Fact Finder, "Fact Sheet: 2006 2008.
- American Community Survey 3-Yar Estimates." Available at http://factfinder.census.gov/servlet/
   ADPTable? bm=y&-geo id=05000US35025&-gr no. Accessed August 29, 2010. ADAMS
- 14 Accession No. ML103430131.
- 15 (USCB, 2010f) U. S. Census Bureau. 2010. State and County Quick Facts, "New Mexico and
- 16 Lea County, New Mexico," Revised August 16. Available at http://quickfacts.census.gov/.
- Accessed September 21, 2010. ADAMS Accession No. ML103430126.
- 18 (USDA, 2004) U. S. Department of Agriculture. 2004. Assessment of Grassland Ecosystem
- 19 Conditions in the Southwestern United States. Volume 1. Gen. Tech. Rep. RMRS-GTR-135-
- vol. 1. Fort Collins, CO. Available at http://www.fs.fed.us/rm/pubs/rmrs\_gtr135\_1.pdf'.
- 21 Accessed on July 27, 2010. ADAMS Accession No. ML103090363.
- (USDA, 2007) U.S. Department of Agriculture. 2007. 2007 Census of Agriculture. Table 7:
  Hired Farm Labor. Available at http://www.agcensus.usda.gov/. Accessed August 30, 2010.
  ADAMS Accession No. ML103430132.
- (USFA, 2010) U. S. Fire Administration. 2010. National Fire Department Census, New Mexico.
  Available at http://www.usfa.dhs.gov/. Accessed September 21, 2010. ADAMS Accession No.
  ML103430147.
- 28 (USFWS, 2008) United States Fish and Wildlife Service. 2008. Black-footed Ferret (Mustela
- nigripes) 5-year Status Review: Summary and Evaluation. South Dakota Field Office, Pierre,
- 30 South Dakota. Available at http://www.fws.gov/ecos/ajax/docs/five\_year\_review/doc2364.pdf.
- 31 Accessed October 24, 2011. ADAMS Accession No. ML112710563.
- 32 (USFWS, 2010a) United States Fish and Wildlife Service. 2010. FWS Critical Habitat for
- Threatened and Endangered Species Mapper. Available at http://criticalhabitat.fws.gov/crithab/.
   Accessed January 19, 2011. ADAMS Accession No. ML112710570.
- 35 (USFWS, 2010b) United States Fish and Wildlife Service. 2010. New Mexico Ecological
- 36 Services Field Office, "Listed and Sensitive Species in Lea County." New Mexico Ecological
- 37 Service Field Office. Available at http://www.fws.gov/southwest/es/NewMexico/
- 38 SBC\_view.cfm?spcnty=Lea. Accessed on August 9, 2010. ADAMS Accession No.
- 39 ML103090370.

- 1 (USFWS, 2010c) United States Fish and Wildlife Service. 2010. Consultation Response Letter
- regarding Federal Endangered, Threatened. Proposed, and Candidate Species and Species of
   Concern in New Mexico. New Mexico Ecological Services Field Office, Albuquerque, New
- Movice August 10 2010 ADAMS Accession No. MI 102370576
- 4 Mexico. August, 10, 2010. ADAMS Accession No. ML102370576.
- (USFWS, 2010d) United States Fish and Wildlife Service. 2010. Endangered and Threatened
   Wildlife and Plants; Endangered Status for Dunes Sagebrush Lizard, 75 FR 239, pages 77801 –
   77817. December 14, 2010. ADAMS Accession No. ML112710578.
- 8 (USGS, 2005a) U.S. Geological Survey. 2005. USGS Mineral Resources On-Line Spatial
- 9 Database. Available at http://tin.er.usgs.gov/mrds/find-mrds.php. Accessed August 11, 2010.
- 10 ADAMS Accession No. ML103080936.
- 11 (USGS, 2005b) U.S. Geological Survey. USGS National Gap Analysis Program. Digital
- 12 Animal-Habitat Models for the Southwestern United States. Version 1.0, 200. Center for
- 13 Applied Spatial Ecology, New Mexico Cooperative Fish and Wildlife Research Unit, New Mexico
- 14 State University. Available at http://fws-nmcfwru.nmsu.edu/swregap/habitatreview/ Review.asp.
- 15 Accessed on October 15, 2010. ADAMS Accession No. ML103090472.
- 16 (USGS, 2010a) United States Geological Survey. National Water-Quality Assessment
- 17 (NAWQA) Program. High Plains Regional Ground Water (HPGW) Study. Available at
- 18 http://co.water.usgs.gov/nawqa/hpgw/HPGW\_home.html. Accessed August 15, 2010. ADAMS
- 19 Accession No. ML103080991.
- 20 (USGS, 2010b) U.S. Geological Survey. National Biological Information Infrastructure, Gap
- 21 Analysis Program (GAP). February 2010. National Land Cover, Version 1. 2010. Available at
- 22 http://www.nbii.gov/portal/server.pt/community/maps\_and\_data/1850. Accessed on October 15,
- 23 2010. ADAMS Accession No. ML103090471.
- 24 (UTPB, 2010) University of Texas of the Permian Basin. 2010. Graph and Data on the Permian
- 25 Basin Oil Production and Reserves. Available at http://ceed.utpb.edu/energy-
- 26 resources/petroleum-library/permian-basin-statistics/graphs-and-data-on-permian-basin-oil-
- 27 production-and-reserves/. Accessed August 17, 2010. ADAMS Accession No. ML103080937.
- 28 (WRCC, 2010) Western Regional Climate Center. 2005. Climate Summary of New Mexico,
- Hobbs New Mexico". Available at http://wrcc.dri.edu/narratives/NEWMEXICO.htm. Accessed
   August 18 2010. ADAMS Accession No. ML103080182.
- 31 (Yarger, 2009) Yarger, F. 2009. Seismic Probability in Lea County, NM: A Brief Analysis, New
   32 Mexico Institute of Mining and Technology, New Mexico Center for Energy Policy. ADAMS
- 33 Accession No. ML103080942.
- 34 (Zimbelman and Johnston, 2001) Zimbelman, J.R. and A.K. Johnston. 2001. Improved
- 35 Topography of the Carrizozo Lava Flow: Implications for Emplacement Conditions. In
- 36 Volcanology in New Mexico. New Mexico Museum of Natural History and Science. Bulletin 18.
- 37 ADAMS Accession No. ML103080947.

# 4.0 ENVIRONMENTAL IMPACTS

This chapter describes the potential environmental impacts associated with the construction, operation, and decommissioning of the proposed IIFP facility. Section 4.1 addresses both construction and operations impacts from the proposed action. Plant decommissioning at the termination of the license is included as part of the proposed action. Cumulative impacts of the proposed action and past, present, and reasonably foreseeable future actions are presented in Section 4.2. The no-action alternative is discussed in Section 4.3.

### 8 4.1 Proposed Action

9 As defined in Chapter 2 of this draft EIS, the proposed action is to construct, operate, and

- 10 decommission a chemical plant for the deconversion of commercially generated DUF<sub>6</sub>
- 11 inventories into depleted uranium oxide and other deconversion products.
- 12 The impacts discussions are organized by the subject areas described in Chapter 3,
- 13 "Description of the Affected Environment." NRC staff significance criteria, SMALL,
- 14 MODERATE, and LARGE, are used throughout the analyses. These are defined as follows
- 15 (NRC, 2003):

1

- 16 SMALL: The environmental effects would not be detectable or are so minor that they would
- 17 neither destabilize, nor noticeably alter any, important attribute of the resource.
- MODERATE: The environmental effects would be sufficient to noticeably alter, but not
   destabilize, important attributes of the resource.
- LARGE: The environmental effects would be clearly noticeable and are sufficient to destabilize
   important attributes of the resource.
- Section 4.1.1 addresses environmental impacts of construction and Section 4.1.2 addressesenvironmental impacts of operations.

### 24 **4.1.1** Environmental Impacts of Construction

The impacts of construction on each of the major resource areas described in Chapter 3 are
presented in this Section. Impacts of preconstruction activities (defined and identified in
Chapter 2) are evaluated as cumulative impacts in Section 4.2.

### 28 4.1.1.1 Land Use

- 29 Impacts on land use result from commitment of the land for the proposed use and therefore, its
- 30 potential exclusion from other possible uses. Land use impacts occur when the presence of a
- 31 project would limit possible future land uses near the proposed project. For example, land use
- 32 impacts could occur if the project restricts future access to mineral resources.
- 33 The current land uses on the proposed 259-ha (640-ac) site are cattle grazing, and access to
- 34 and maintenance of utility rights-of-way and monitoring wells. The proposed site is not subject
- to local or county zoning, land use planning, or associated review process requirements, and
- 36 there are no potential conflicts of land use plans, policies, or controls (Appendix A). The
- 37 conversion of 16 ha (40 ac) of the 259-ha (640-ac) site from its current land use to the

- 1 proposed facility without disturbing the remaining 240 ha (600 ac) would not conflict with any
- 2 existing Federal, State, local, or Tribal land uses or restrict current or planned mineral resources
- 3 exploitation (Appendix A).

4 Construction of the proposed IIFP facility would modify the current land use by restricting cattle grazing on the entire 259-ha (640-ac) site. Currently, approximately 93 percent of land in Lea 5 6 County is used as range land for grazing (approximately 1.0-million ha [2.6-million ac]). 7 Restricting grazing on the 259-ha (640-ac) site would result in a loss of 0.02 percent of the land available for grazing. The proposed facility footprint was selected by IIFP to avoid, to the extent 8 9 possible, existing utility rights-of-way so that the change in land use would not limit access to or 10 maintenance of the rights-of-way. In addition, it is not likely that any of Xcel Energy's Cunningham Station's monitoring wells (CU-6, CU-8, and CU-9) in Section 27 (the proposed 11 12 IIFP site) would be affected by the construction of the facility or the associated infrastructure such as the access road. NRC staff expects the remainder of the proposed IIFP site 13 14 (Section 27) to be left in its present condition, largely undeveloped for the duration of the

- 15 facility's operation and decommissioning.
- 16 Consequently, the NRC staff finds that the impacts to land use from the construction of the
- 17 facility within the 259-ha (640-ac) site would be SMALL, due to the abundance of other nearby
- 18 grazing land and the ability to continue to access utility rights-of-way.

### 19 **4.1.1.2** Historic and Cultural Resources

20 This section describes the potential environmental impacts on historic and cultural resources 21 resulting from construction of the proposed IIFP facility. As Chapter 3 states, historic and cultural resources include archaeological sites, historic structures, and places of cultural 22 23 importance to groups for maintaining their heritage. Cultural resources are nonrenewable; that 24 is, once altered, the information contained in cultural resources cannot be recovered. NRC staff 25 identified separate Areas of Potential Effect (APEs) for archaeology and architecture; and for 26 construction versus operations. For construction impacts, the APE for archaeology is considered to include the 16-ha (40-ac) IIFP facility, approach road, and parking lot where 27 28 disturbance would occur. For construction impacts, the APE for historic architectural resources, 29 would include the IIFP facility (limits of disturbance), and any areas where noise or construction 30 activity would be heard or visible.

- 31 NRC staff identified no historic properties, districts, resources or significant culturally important 32 or archaeological sites within the cultural resources APE during files research at the New 33 Mexico State Historic Preservation Office (NM SHPO), and tribal consultation. The field survey 34 conducted by IIFP's archaeological consultant also identified no significant cultural resources 35 although it found three isolated artifact occurrences - a brown chert San Jose projectile point 36 fragment, a gray quartzite hammerstone, and three glass vessel fragments. The artifacts were 37 recorded with the SHPO, but are not National Register-eligible as determined by the 38 archaeological consultant for the State Land Office.
- As discussed in Section 3.3.4, on October 14, 2010, the New Mexico Trust Land Archaeologist
   in the office of the State of New Mexico Commissioner of Public Lands recommended a finding
   of no effect to historic properties, districts, resources or significant historic/precontact
- archaeological sites because the cultural resource survey found no significant cultural resources
   in the proposed IIFP site, and no historic properties have been identified within the APE. The
- 44 NM SHPO concurred with this determination on October 25, 2010 (Appendix B).

1 NRC staff also consulted with Native American Tribes which were identified from a list

- 2 maintained by the NM SHPO, consistent with the NHPA Section 106. The NRC staff received
- 3 three responses (Appendix B). On July 13, 2010, the Ysleta del Sur Pueblo stated that the
- 4 Pueblo believes the project will not adversely affect traditional, religious, or culturally significant
- 5 sites, but requested consultation should human remains or artifacts regulated by the *Native*
- 6 American Graves Protection and Repatriation Act be discovered. On June 15, 2011, the Tribal
- Historic Preservation Officer for the Comanche Tribe noted that he had no comments on the
   project. On July 13, 2011, the Shawnee Tribe's Tribal Historic Preservation Department
- project. Of July 13, 2011, the Snawnee The Similar Historic Preservation Department
   concurred that no known historic properties would be impacted by the project, but also
- 10 requested consultation if archaeological materials are encountered during construction or
- 11 operation of the facility.
- 12 Based on the history of the region, its lack of permanent surface water, and the results of
- 13 previous investigations, no significant archaeological, cultural, or historic resources are present
- 14 on the site. Therefore, the NRC staff finds that impacts to historic properties, districts,
- 15 resources or significant historic/precontact archaeological sites during construction would be
- 16 SMALL.

# 17 4.1.1.3 Visual Resources

- 18 As discussed in Section 3.4, the scenic value of the proposed IIFP site is low ("least valued")
- 19 and is further diminished by the presence, within 5 km (3 mi), of four industrial facilities, three of
- 20 which are visible from the proposed site. Consequently, the NRC staff concludes that the
- 21 impacts to visual resources during construction would be SMALL.

# 22 4.1.1.4 Climatology, Meteorology, and Air Quality

- 23 4.1.1.4.1 Greenhouse Gases
- This section presents an assessment of the effect of construction of the proposed IIFP facility on the concentration of  $CO_2$  and other greenhouse gases in the atmosphere.

26 During construction, air emissions would come from (1) construction vehicles and equipment,

- 27 (2) personal vehicles of the construction workforce, (3) delivery vehicles bringing materials and
- equipment to the proposed site, and (4) vehicles transporting construction-related wastes from
- 29 the proposed site to area landfills and treatment/disposal facilities.
- NRC staff used NONROAD (EPA, 2005) and MOVES (EPA, 2009a) computer models to
   calculate the estimated emissions for construction vehicles and equipment at 1,320 metric tons
- 32 (1,455 tons) of CO<sub>2</sub> equivalent emissions (Table 4-1). During construction, an estimated
- 33 140 workers would commute to and from the proposed site with an assumed average (round-
- trip) distance of 64 km (40 mi) daily for 250 days per year (IIFP, 2011b). This is based on the assumption that the workforce would live in the nearby population centers of Hobbs. Lovington.
- assumption that the workforce would live in the nearby population centers of Hobbs, Lovington,
   and Carlsbad. New Mexico. A weighted average of the distance to each population center and
- 37 the 2000 population was used to determine average daily trip distance (IIFP, 2011a). Over the
- 38 12-month construction period, the workforce commuting distance would be 2,253,082 km
- 39 (1,400,000 mi). It was also estimated that over the course of the construction period, there
- 40 would be 20 truck deliveries each day each traveling 64 km (40 mi). The EPA MOVES (EPA,
- 41 2009a) was used to calculate estimated CO<sub>2</sub> equivalents from all anticipated construction traffic
- 42 as 790 metric tons (871 tons) (Table 4-2).

- 1 Finally, onsite storage and dispensing of fuels during construction would result in minor
- 2 greenhouse gas emissions; however, because neither the specific volume nor the chemical
- 3 speciation's of these evaporative losses are known, resulting greenhouse gas emissions have
- 4 not been estimated.
- 5 Total  $CO_2$  emissions expected during the 12-month construction period are 2,110 metric tons
- 6 (2,326 tons); 1,320 metric tons (1,455 tons) from construction equipment and 790 metric tons
- 7 (871 tons) from workforce commuting and deliveries. Using calendar year 2000 as a reference point (the latest year for which New Mexico greenhouse gas emission data are available), and
- 8
- 9 as shown in Table 3-1, total net CO<sub>2</sub> emissions for New Mexico for the year 2000 were 10 62 million metric tons (68 million tons) of CO<sub>2</sub> equivalents. For the United States for that same
- year, total net CO<sub>2</sub> emissions were 5,977 million metric tons (6,588 million tons) (EPA, 2010a). 11
- 12 By comparison, during the 12 months of construction, the proposed IIFP facility CO<sub>2</sub> emissions
- are projected to be 2,110 metric tons (2,326 tons) or 0.003 percent of New Mexico's statewide 13
- output and 0.00004 percent of the projected nationwide CO<sub>2</sub> emissions for the same period. 14
- 15 Therefore, the NRC staff concludes that impacts from the construction of the proposed IIFP
- 16 facility from the emissions of  $CO_2$  and other greenhouse gases would be SMALL.

#### 17 Table 4-1. CO<sub>2</sub> Emissions from Construction Equipment

Activity	Annual CO <sub>2</sub> Ei	nissions
	(ton)	(MT)
Construction Equipment	1,455	1,320

- 18 MT = metric ton
- 19

### 20 Table 4-2. **Emissions from Workforce Commuting and Delivery Activities**

### 21 **During Construction**

	Total Distances	s for 12 months	Annual CO <sub>2</sub> E	missions
Activity	(mi)	(km)	(ton)	(MT)
Commuting traffic (workforce)	1,400,000	2,300,000	660	599
Delivery Truck traffic	200,000	320,000	211	191
Total for workforce commuting and deliveries	1,600,000	2,600,000	871	790

22 MT = metric ton

23

#### 24 4.1.1.4.2 Air Quality

- 25 Air quality impacts from the operation of construction equipment during facility construction were 26 evaluated based on the construction schedules and parameters provided by IIFP.
- 27 Impacts to ambient air resources would occur from the construction of the proposed IIFP facility.

As discussed in more detail below, the impacts would not be significant. Because the proposed 28

- IIFP site is located in an air quality control region that is designated as attainment with Federal 29
- 30 and state ambient air quality standards, a General Conformity evaluation is not required.
- 31 Construction of the proposed project would produce criteria pollutants (i.e., CO, NO<sub>2</sub>, PM<sub>10</sub>,
- 32 PM<sub>2.5</sub>, SO<sub>2</sub>, lead, and volatile organic compounds (VOCs), an ozone precursor) and hazardous

- 1 air pollutants (HAPs) emissions from construction equipment, delivery vehicles, commuter
- 2 vehicles, and onsite refueling activities. Particulate emissions in the form of fugitive dust from
- 3 soil transfers, land grading, and vehicle and equipment travel on unpaved roads would also be
- 4 generated.
- 5 The NRC staff used emission factors to estimate annual emissions from the construction of the
- 6 proposed IIFP facility. Emission factors for highway vehicles (i.e., worker commute vehicles and
- 7 delivery vehicles) were determined using the EPA MOVES Model (EPA, 2009a). Emission
- 8 factors for non-road vehicles (including construction engines and equipment) were determined
- 9 using the EPA NONROAD model (EPA, 2005). Emission factors for all other sources
- 10 associated with construction were obtained from the EPA document AP-42, "Compilation of Air
- 11 Pollutant Emission Factors" (EPA, 1995a).
- 12 Emissions from each type of non-road equipment are a function of equipment-specific factors,
- 13 including engine horsepower, load factor, and hours of operation. IIFP estimated that the
- construction project would be completed in approximately 12 months based on the assumption
- that construction would occur 10-hrs per day, 5 days per week, and would involve conventional
- 16 construction equipment (e.g., dozers, graders, excavators, dump trucks, lifts). IIFP compiled a
- 17 list of construction equipment that identifies for each month of construction, the quantity and
- 18 average monthly hours of operation for each piece of equipment (See Table 4-3).
- 19 Emissions from highway vehicles (i.e., worker commute vehicles and delivery vehicles) are a
- 20 function of the vehicle-specific factors, including type of vehicle and age, fuel type, and vehicle
- 21 miles traveled. The NRC staff used Lea County, New Mexico-specific default values for vehicle
- type, age, and fuel type to determine highway vehicle emission factors. IIFP estimated that over
- the 12-month construction period, 140 workers would commute to and from the proposed site
- an average daily trip distance of 64 km (40 mi) for 250 days each year; and delivery trucks
   would make 20 delivery trips per day (at an average round trip distance of 64 km [40 mi]) to
- would make 20 delivery trips per day (at an average round trip distance of
   transport materials and equipment and remove wastes (IIFP, 2011a).
- OZ Everyther duct men everted during the ball of the transfer of the transfer
- Fugitive dust generated during land clearing and soil transfer operations is dependent on a
   number of factors including silt and moisture content of the soil, wind speed, and disturbed area.
- 20 To estimate fugitive dust emissions, IIFP used the EPA emission factor of 1.2 tons/acre/month
- 30 of activity (EPA, 1995a). This emission factor represents total suspended particulates
- 31 (i.e., particles less than 30 microns in diameter). IIFP assumed that the emission factor would
- 32 drop to 0.3 tons/acre/month after the first month of construction, when the majority of earth
- 33 moving activities would be complete. Multiplication factors of 0.15 and 0.075 were used to
- 34 adjust the emission factor for PM<sub>10</sub> and PM<sub>2.5</sub>, respectively. IIFP also assumed that water would
- 35 be applied to disturbed areas. This would reduce fugitive dust emissions by about 50 percent
- 36 (IIFP, 2011a).
- 37 Small quantities of VOCs and HAPs emissions would be released from the refueling and onsite
- 38 maintenance of construction equipment. Diesel fuel would be stored on site during construction
- and would be hand pumped into construction equipment and support vehicles. Annual VOCs
- 40 and HAPs fugitive emissions are a function of diesel fuel consumption.

~	Table 4-3.	Construction Equipment and Hours of Operation by Type and Month	ructi	ion E	quip	nem	t and	1 Hol	JI'S O	f Op(	<u>srati</u>	on b	y Ty	ре аі	ס pר צ	lonth	_									
			Mol	Month 1	Moi	Month 2	Mon	onth 3	Month 4	h 4	Month 5	h 5	Month 6	h 6	Month 7	h 7	Month 8	8 (	Month 9		Month 10		Month 11		Month 12	12
	Equipment	Max HP	No.	Ъ	No.	hr	No.	hr	No.	hr	No.	hr	No.	۲	No.	۲	No.	hr 1	No.	hr N	No.	hr 1	No.	hr	No.	h
	Tractor/ backhoe	150	2	160	-	80	1	80	-	80	1	80	1	80	٦	80	-	80	~	80	1	80	٢	80	1	80
	Grader	400	~	160	0	0	0	0	0	0	0	0	0	0	0	0	0	0	0	0	0	0	0	0	0	0
	Excavator	500	~	160	0	0	0	0	0	0	0	0	0	0	0	0	0	0	0	0	0	0	0	0	0	0
	Dump Truck	300	2	160	2	160	2	160	~	100	-	100	-	100	-	100	-	100	-	100	-	100	-	100	-	100
	Dozer	400	-	160	0	0	0	0	0	0	0	0	-	160	-	160	0	0	0	0	0	0	0	0	0	0
	Air Compressor	325	~	80	7	160	2	160	2	160	7	160	7	160	2	160	N N	160	2	160	2	160	2	160	N	160
	Concrete Pump	125	0	0	~	160	-	160	~	160	-	160	-	160	-	160	~	160	-	160	-	160	-	160	<del>-</del>	160
	Crane	175	0	0	~	160	-	160	~	160	-	160	-	160	-	160	~	160	-	160	-	160	~	160	~	160
	Fuel Truck	250	-	50	~	50	-	50	~	50	-	50	-	50	-	50	~	50	~	50	-	50	-	50	~	50
	Water Truck	250	-	50	~	50	-	50	~	50	-	50	-	50	-	50	~	50	~	50	-	50	-	50	~	50
	Forklifts	200	~	50	2	160	7	160	7	160	7	160	7	160	2	160	, N	160	2	160	2	160	, N	160	N	160
	Flatbed, 2-ton	200	~	80	-	80	-	80	2	160	7	160	7	160	7	160	N N	160	7	160	7	160	N N	160	2	160
	Generator	33	0	0	-	80	-	80	2	160	2	160	7	160	2	160	, N	160	2	160	2	160	, N	160	N	160
	Welder	50	-	30	2	60	2	60	5	160	5	160	5	160	5	160	ر	160	3	160	3	160	, σ	160	e	160
<u></u> 200	Source: IIFP, 2011a No. = number	1a					]		1					ł	1			-		-						

00 <del>4</del>

1 The estimated maximum annual pollutant emissions from construction activities are presented

2 in Table 4-4. Actual construction emissions are expected to be less, because conservative

assumptions used in the modeling of construction activities tend to overestimate impacts. The

applicant's environmental report described Best Management Practices (BMPs) they would use
 to reduce impacts to various resources at the proposed IIFP site, including those to minimize

6 the impacts of construction activities on air quality. These BMPs are described in Chapter 5,

7 Mitigation Measures and Commitments.

8	Table 4-4.	Estimated Maximum Annual Emissions from Construction of the IIFP
9	Facility	

Source	CO metric tons (tons)	NO <sub>2</sub> metric tons (tons)	PM <sub>2.5</sub> metric tons (tons)	PM <sub>10</sub> metric tons (tons)	SO <sub>2</sub> metric tons (tons)	VOC metric tons (tons)	HAP metric tons (tons)	
Construction	4.00	8.55	0.639	0.660	0.268	0.778		
Equipment	(4.41)	(9.43)	(0.705)	(0.727)	(0.295)	(0.858)		
Delivery	2.05	0.926	0.0394	0.0476	0.00224	0.174	0.174	
Vehicles	(2.26)	(1.02)	(0.0434)	(0.0524)	(0.00247)	(0.192)	(0.192)	
Personal	10.9	1.46	0.0266	0.0494	0.0116	1.03	1.03	
Vehicles	(12.1)	(1.61)	(0.0293 (0.0545) (0.0128) (1.14)		(1.14)			
Fugitive			3.67	7.35		0.00161	1 0.0016	
Emissions			(4.05)	(8.10)		(0.00177)	(0.00177)	
Total	17.7	10.9	4.38	8.11	0.282	1.99	1.21	
	18.7	(12.1)	(4.83)	(8.93)	0.31	(2.19)	(1.33)	

10 Source: See Appendix C

11 CO = carbon monoxide

12  $NO_2$  = nitrogen dioxide

13  $PM_{2.5}$  = particulate matter less than 2.5 microns in diameter

14  $PM_{10}$  = particulate matter less than 10 microns in diameter

15  $SO_2$  – sulfur dioxide

16 VOC = volatile organic compounds

17 HAP = hazardous air pollutants

19 To estimate the impact to local air quality, the NRC staff compared the anticipated criteria

20 pollutant and VOCs emissions from the proposed IIFP construction activities to baseline

emissions from Lea County, New Mexico. As shown in Table 4-5, emissions from the proposed

construction activities at the IIFP site would represent a very small portion of the annual criteria

23 pollutant emissions in Lea County.

NRC staff used EPA's SCREEN3 model (EPA 1995b) to estimate the maximum concentrations of pollutants at the proposed IIFP site property line that would be associated with construction activities. As shown in Table 4-6, the estimated incremental increases in ambient background concentrations due to the proposed construction activities would be above the National NAAQS for NO<sub>2</sub>, PM<sub>2.5</sub>, and PM<sub>10</sub> emissions. HAPs and VOCs are not included in Table 4-6 because there are no regulatory metrics for comparison (HAPs and VOCs emissions are regulated by

30 source controls and permit requirements).

<sup>18</sup> 

#### 1 Table 4-5. Comparison of Maximum Annual Emissions from Construction of the IIFP

### 2 **Facility to Lea County Baseline Conditions**

Source	CO	NO <sub>2</sub>	PM <sub>2.5</sub>	PM <sub>10</sub>	SO <sub>2</sub>	VOC
	metric	metric	metric	metric	metric	metric
	tons (tons)	tons (tons)	tons (tons)	tons (tons)	tons (tons)	tons (tons)
Site Construction	17.0	10.90	4.38	8.11	0.28	1.99
	(18.70)	(12.10)	(4.83)	(8.93)	(0.31)	(2.19)
Lea County	21,244	27,119	2,892	25,048	7,334	4,436
Baseline (a)	(23,417)	(29,894)	(3,188)	(27,611)	(8,084)	(4,890)
Net Increase over Baseline	0.080%	0.040%	0.151%	0.032%	0.004%	0.045%

Source: EPA, 2009b

Source: See Appendix C

CO = carbon monoxide

 $NO_2$  = nitrogen dioxide

3456789 10  $PM_{2.5}$  = particulate matter less than 2.5 microns in diameter

 $PM_{10}$  = particulate matter less than 10 microns in diameter

SO<sub>2</sub> – sulfur dioxide

VOC = volatile organic compounds

11 HAP = hazardous air pollutants

Source: See Appendix C

12

### 13 **Comparison of Predicted Maximum Downwind Concentrations Due to** Table 4-6.

**Construction Activities to NAAQS** 14

Pollutant	Averaging Time	NAAQS μg/m³	Incremental Concentration Increase µg/m <sup>3</sup>	Incremental Concentration Increase as Percentage of NAAQS
СО	1-hr	10,000	116	1.2%
	8-hr	40,000	81.3	0.20%
NO <sub>2</sub>	1-hr	100	269	269%
	Annual	188	26.9	14%
PM <sub>2.5</sub>	24-hr	35	142	406%
	Annual	15	35.5	237%
PM <sub>10</sub>	24-hr	150	277	185%
SO <sub>2</sub>	1-hr	200	8.5	4.3%
	3-hr	1,300	7.7	0.6%

15

16

17 As discussed above, the estimated emissions during construction of the proposed IIFP facility represent a very small fraction of the current emissions in Lea County. Because conservative 18 19 assumptions that tend to overestimate impacts were used to produce these estimates, actual 20 emissions from the construction activities are expected to be lower. Pollutant emissions from 21 construction activities have the potential to change the existing ambient air quality in the vicinity 22 of the proposed IIFP facility. Overall, the construction impacts would be localized and shortterm. Therefore, the NRC staff concludes that the air quality impacts resulting from the 23 24 construction of the proposed IIFP facility would be MODERATE for NO<sub>2</sub>, PM<sub>2.5</sub>, and PM<sub>10</sub> 25 emissions and SMALL for CO, and SO<sub>2</sub> emissions. BMPs identified by the applicant to use during construction to reduce impacts to air quality are described in Chapter 5, Mitigation 26

- 1 Measures and Commitments. The NRC staff finds that the BMPs committed to by IIFP for the
- 2 proposed facility would be sufficient to maintain impacts as MODERATE to SMALL.

# 3 4.1.1.5 Geology, Minerals, and Soil

4 Section 3.6 describes the geology, minerals, and soils at the proposed IIFP site. Alluvium and/or caliche would be removed during site preparation. If the materials are of the appropriate 5 6 quality they would be used for roads or facility foundations at the site. The existing caliche pit 7 described in Section 3.6.3 could be a source of caliche for site roads. Impact to topography and 8 bedrock would be limited to clearing and excavating areas for facility and road construction. 9 These impacts would be largely limited to the 16-ha (40-ac) facility, with the exception of the roadway construction that would extend beyond the facility, through the 259-ha (640-ac) site, to 10 11 NM 483.

12 The proposed IIFP site has been explored for oil and gas and caliche. The site has very limited 13 leasable, locatable, or marketable mineral resources. Therefore, the proposed IIFP construction 14 activities would not result in loss of mineral resources.

- 15 As discussed in Section 3.6.2, the site is in an area of limited seismic and volcanic activity
- 16 (Crone and Wheeler, 2000; Machette et al. 2000; Yarger, 2009), and the statistical probability of
- 17 risk of earthquake damage is very low. Because excavation depth is limited to near-surface
- 18 geology, construction activities are not expected to cause seismic or fault-related impacts.

19 Soil erosion due to stormwater runoff and wind erosion must be managed during construction.

- As described in Section 3.6.4, the proposed site does not contain any prime farmland; therefore, prime farmland would not be impacted. During construction, BMPs would be employed to limit soil loss and mitigate any impacts. These would include:
- Soil stabilization (e.g. temporary and permanent seeding),
- Structural controls (e.g. hay bales and sediment fences), and
- Management practices (e.g. construction sequencing, materials delivery sequencing, and physical delineation of disturbed areas).

Construction excavation would be limited to near-surface geology at the 16-ha (40-ac) facility,
and would result in minimal loss of mineral resources. BMPs identified in the applicant's
environmental report would be used to limit soil loss. Therefore, the NRC staff finds that the
BMPs committed to by IIFP would be sufficient to ensure that construction impacts of the
proposed IIFP facility to geology, minerals, and soil would be SMALL.

# 32 4.1.1.6 Water Resources

- This section discusses the potential impacts of construction of the proposed IIFP facility onwater resources.
- 35 4.1.1.6.1 Groundwater

As discussed in Section 3.7.1.2, the site is within the Lea County underground water basin (UWB). The Ogallala aquifer is the primary water supply source in the Lea County UWB, and is proposed as the water supply source for the proposed IIFP project. The aquifer is encountered at a depth of approximately 9.1 m (30 ft) beneath the proposed site (GL Environmental, 2010). 1 Excavation through the dense caliche at the site could be required for sewer systems, roads,

- pads, and building foundations. Excavation depths are not expected to exceed the depth to
   groundwater (GL Environmental, 2010; IIFP, 2009a).
- 4 4.1.1.6.1.1 Groundwater Use

As discussed in Section 3.7.1.2, all the groundwater wells in the site vicinity obtain water from
the Ogallala aquifer. The closest domestic groundwater supply well is (L-07469) approximately
1.6 km (1 mi) northwest of the proposed site (IIFP, 2011a). The well depth is 48.8 m (160 ft)
and the depth to water is 21.3 m (70 ft) (NMOSE, 2010).

9 No municipal water line runs near the proposed site. The construction activities for the facility would require relatively low volumes of water. Up to two groundwater production wells would be 10 11 installed in the Ogallala aquifer to supply all the water for the proposed facility. One of these 12 production wells would be installed on the site by Lea County prior to the property transfer. This 13 well would be designed to meet the production needs for both proposed Phase 1 and 2 14 operations. This well would be drilled to a depth estimated to be between 61 to 76.2 m (200 to 15 250 ft) below ground surface with an estimated pumping capacity of 1,325 L/min (350 gpm). A 16 second production well may be needed during IIFP operations for emergency preparedness purposes. This well, if required, would be installed by IIFP during construction. If the second 17 18 production well is installed, it would be located to minimize interference with the first production 19 well (INIS, 2011). All new monitoring and production wells installed at the site would be 20 installed in accordance with the New Mexico Office of the State Engineer and Lea County Water

- 21 Users Association regulations.
- 22 IIFP states that during construction, water use is projected to equal 3,600 L/day (960 gpd) on
- average, and 12,500 L/day (3,300 gpd) maximum (IIFP, 2011a). Groundwater may be used
- 24 during construction for personal use, construction activities, and dust suppression.
- 25 Groundwater pumped from the site well would be a consumptive loss because the groundwater
- would either be consumed or evaporated. For more information on groundwater appropriations
- and use restrictions refer to Section 4.1.2.6.1.
- As discussed in Section 3.7.1.2.1, because current pumping is in excess of the Ogallala's
- 29 recharge rate, the aquifer has experienced significant drawdown in the last several decades. In
- 30 2009, the New Mexico Office of the State Engineer (NM OSE) prepared guidelines on the
- 31 procedures for processing water rights applications filed with the Lea County UWB. The NM
- 32 OSE developed administrative guidelines in order to promote the orderly development of water
- resources in the Lea County UWB, while meeting statutory obligations regarding existing water
- rights, availability of unappropriated water, conservation of water with the State, and public
- 35 welfare of the State through a 40-year planning period beginning on January 1, 2005 and
- 36 ending on January 1, 2045.
- 37 On March 10, 2009, the NM OSE issued an order closing the Lea County UWB to the filing of
- 38 groundwater applications (NMOSE, 2009a). In 1999, in order to meet the projected
- groundwater demands of Lea County, 138 applications were filed by the Lea County Water
   Users Association to appropriate 6,389 ha-m (51,797 ac-ft) per year of groundwater, which was
- Users Association to appropriate 6,389 na-m (51,797 ac-π) per year of groundwater, which was
   essentially all the unappropriated groundwater in the Lea County UWB (Leadshill-Herkenhoff
- 42 et al., 2000).
- A portion of the applications to appropriate groundwater, totaling 4,215.2 ha-m (34,173 ac-ft) per
- 44 year, have been assigned to Lea County during (at least) the 40-year planning period to allow

1 the County to hold the subject water rights unused until the rights can be put to beneficial use at

2 projects currently under construction, select future projects, and homes and businesses in

3 unincorporated areas. The proposed IIFP site has been included in Lea County's 40-Year

4 Water Development Plan as an area of proposed development where up to 21.6 ha-m

5 (175 ac-ft) per year of the Lea County's water rights would be put to beneficial use. The 6 estimated quantity of additional groundwater that Lea County would need by the end of the

40-yr planning period for all projects that currently exist, are being constructed, or have a high

likelihood of being constructed in the near future is 1,173.5 ha-m (9,514 ac-ft) per year

9 (Leadshill-Herkenhoff et al., 2000).

10 Groundwater rights for the facility would be obtained from the Lea County unallocated water

11 rights under State Engineer Office Water Right File No. L-04719-A for industrial water use. The

12 proposed facility would obtain a joint Lea County and New Mexico Office of State Engineer

13 (NM OSE) Water Rights Agreement for 6.2 ha-m (50 ac-ft) per year (far less than the 21.6 ha-m

14 [175 ac-ft] per year estimation in the Lea County Water Development Plan). The site would use

15 approximately 0.5 percent of the estimated annual 40-year planning period groundwater

demand of 9,514 ac-ft per year for Lea County, and only 0.15 percent of the 4,215.2 ha-m

17 (34,173 ac-ft) per year of unappropriated water rights that have been assigned to Lea County.

18 The proposed site production well(s) could be the sole source of water during construction; or

19 the applicant could use water from tanker trucks. Groundwater from onsite wells, or tankers

20 filled from the Hobbs city water system, would be required during Phase 1 construction, mostly

21 for dust suppression, fill compaction, and concrete formation. Unlike preconstruction, where

water is assumed to be brought in on tanker trucks, IIFP may have operating wells at some

point during construction. This water is not anticipated to be recycled and reused like plant

24 process water during operations (discussed in Section 4.1.2.6.1), however the volumes required 25 during construction would be less than a third of the volumes required during operations.

26 Regardless if water comes from onsite wells or from the Hobbs municipal system via tanker

trucks, the water use is accounted for in, and consistent with, Lea County's water use plan.

Therefore, the NRC staff finds that groundwater use impacts during construction would be

29 SMALL.

# 30 4.1.1.6.1.2 Groundwater Quality

31 The Ogallala aquifer beneath the site is unconfined, and is recharged by natural precipitation

32 that percolates to the groundwater table. As a consequence, any contaminants (e.g., diesel

33 fuel, hydraulic fluid, antifreeze, or lubricants) spilled during construction and not controlled by

34 spill control measures could affect the unconfined aquifer, although migration of contaminants

35 would be slowed by the approximately 9.1-m (30-ft) thick indurated caliche layer that overlies

36 the aquifer at the site (GL Environmental, 2010).

37 Any spills of diesel fuel, hydraulic fluid, antifreeze, or lubricants during construction would be

38 cleaned up quickly in accordance with the proposed facility's Spill Prevention Control and

39 Countermeasure Plan, to prevent the contaminant from entering the groundwater.

40 All construction activities would comply with the site's National Pollutant Discharge Elimination

41 System (NPDES) General Permit to discharge stormwater associated with construction and the

42 associated stormwater pollution prevention plan. Surface water flow from rain events would be

43 directed to the site's proposed catch basins.

- 1 During construction activities, portable sanitary facilities would be used until a permanent
- 2 sanitary waste treatment facility is functional. The waste collected from these temporary
- 3 facilities would be disposed of offsite by a licensed sanitary waste disposal contractor.

4 No process waste effluent will be generated during this construction phase.

5 Therefore, the NRC staff finds that impacts to groundwater quality due to construction-related 6 activities would be SMALL.

7 4.1.1.6.2 Surface Water

As discussed in Section 3.7.2, no permanent surface water, including jurisdictional waters, is
present on the proposed IIFP site. Therefore, the NRC staff finds that impacts to surface water
quality or quantity due to construction-related activities would be SMALL.

# 11 4.1.1.7 Ecological Resources

12 This section discusses the potential impacts of construction of the proposed IIFP facility on ecological resources. Most of the potential ecological disturbances due to habitat loss from land 13 clearing of the proposed IIFP site would occur during preconstruction, and thus is evaluated as 14 15 a cumulative impact. Other potential ecological disturbances could include: noise and vibrations 16 from heavy equipment and traffic, fugitive dust, and the presence of construction personnel. 17 Approximately 16 ha (40 ac) of land would be affected by construction, which represents less 18 than 10 percent of the total 259 ha (640 ac) site. Leaving a majority of the site undisturbed 19 would allow mobile resident wildlife within the disturbed areas an opportunity to relocate to the 20 undisturbed areas. These undisturbed areas are expected to be left undisturbed for the life of 21 the proposed facility. Some wildlife may suffer stresses or mortality during construction. 22 Human encounters with some wildlife could increase due to loss of habitat. No construction 23 facilities or equipment would be 61 m (200 ft) high or taller, so no aviation safety lights will be 24 required (FAA, 1992). Security lighting will be directed downward, and construction will not 25 require night shifts so night-migrating and nocturnal animals would not be affected. 26 As described in Section 3.7.2, there are no wetlands or permanent stream systems, and

27 therefore no riparian habitat within the facility footprint.

As described in Section 3.8, no Federal or state-listed threatened or endangered species are

29 likely to be found on the site as their preferred habitats are not found on the site. No unique or

30 critical habitats occur on the site. No threatened or endangered species are known from the site

- or in the vicinity. No commercially or recreationally important species use the habitat at the site
- 32 exclusively.

33 Maintenance practices such as the use of chemical herbicides, roadway maintenance, and

34 clearing practices could be employed during construction. Land clearing would destroy the

35 Western Great Plains Shortgrass Prairie and Apacherian-Chihuahuan Mesquite Upland Scrub

vegetation communities within the 16 ha (40 ac) facility footprint. However, neither of these
 vegetation communities provides unique habitat in the area and the impacted area of 16 ha

vegetation communities provides unique habitat in the area and the impacted area of 16 ha
 (40 ac) constitutes a small fraction of these vegetation communities in the vicinity of the

30 (40 ac) constitutes a small fraction of these vegetation communities in the vicinity of the 39 proposed IIFP site (see Figure 3-19). Therefore, the NRC staff finds that the loss of 16 ha

40 (40 acres) of either habitat type would have a SMALL impact on native vegetation in the vicinity

41 of proposed action.

1 During construction, the presence of humans, the presence of construction equipment and 2 associated noise and vibrations, and general construction activities could result in animals currently using the property, such as birds, foxes and other small mammals, to avoid the 3 4 construction area. Many other species, such as rodents, and some reptiles, are small, have 5 limited mobility, occur in habitats that provide concealment, or spend at least a portion of their lives underground. During site clearing and grading activities, it is likely that some individuals of 6 7 these species will not survive the construction activities. Rodents and larger mammals and 8 reptiles may be killed along access roads by vehicles moving to and from the site. There are many square miles of undeveloped land surrounding the IIFP site (i.e., Section 27) which have 9 10 native vegetation and habitats suitable for native species. As discussed in Section 3.8.3 the 11 species of wildlife present or that could be present are typical of those found in the habitat in the 12 surrounding area. Because the area surrounding the proposed IIFP site is largely undeveloped 13 (see Section 3.2), there is sufficient suitable habitat in the vicinity of the project to support 14 displaced animals. Therefore the NRC staff finds that impacts to ecological resources from 15 construction of the proposed facility would be SMALL.

### 16 4.1.1.8 Socioeconomic Resources and Environmental Justice

17 This section analyzes the potential social and economic (socioeconomic) impacts associated 18 with construction of the proposed IIFP facility. As discussed in Section 3.9, most socioeconomic 19 impacts would occur within a two-county area (Lea and Eddy Counties, New Mexico), where the 20 majority of the construction workforce would live and spend their wages. These two counties 21 comprise the socioeconomic Region of Interest (ROI) in these analyses which are based on 22 IIFP's estimate of a peak of 140 construction workers (IIFP, 2011a). Construction would begin 23 in 2012 and be completed in 2013. Wage and salary spending would have a small positive 24 economic benefit in the ROI, and expenditures associated with materials, equipment, and 25 supplies would produce local and State tax revenue. The migration of workers and their families into the area would slightly increase the population of the ROI and affect housing availability and 26 27 community services such as education, fire protection, law enforcement, medical resources, and 28 the availability of public utilities.

29 The major factor influencing socioeconomic impacts of construction is the number of 30 construction workers who would relocate to the area with their families. An NRC staff study, 31 Migration and Residential Location of Workers at Nuclear Power Plant Construction Sites 32 (BMI, 1981) evaluated behaviors and characteristics of construction workers at nuclear power 33 plant construction sites. It provides a methodology for estimating in-migrating workforce sizes and residential distribution patterns at nuclear power plant construction sites. There is no 34 35 evidence that the fundamental nuclear construction workforce characteristics and behaviors 36 have changed appreciably since the study's publication. The proposed IIFP facility is a nuclear fuel cycle facility, and, as such would require construction methods, quality control, and safety 37 38 procedures similar to those used for constructing nuclear power plants. Therefore, the current analysis assumed that the construction behaviors and characteristics identified in the BMI study 39 40 would be a fair representation of the expected IIFP construction workforce, and therefore the 41 worker migration patterns and family characteristics described in the BMI study remain valid assumptions. The BMI study indicates the following construction worker characteristics: 42

- Between 15-35 percent of the construction workforce would migrate into the ROI.
- Approximately 70 percent of in-migrating construction workers are likely to bring families
   (this may be an overestimate for a construction job with a duration of one year, however,
   to be conservative, the NRC staff maintained this assumption).

- Average family size of a construction worker is 3.25 persons.
- Average number of school-aged children per construction worker family is 0.8.
  - Approximately 50 percent of the in-migrating construction workforce will remain in the ROI following construction.

5 IIFP anticipates the peak number of construction workers would be 140. In 2008, construction and mining employment provided more than 28 percent of all non-farm employment in the ROI. 6 7 They are two of the largest employment sectors in the ROI. Because of the presence of 8 workers with construction experience, the NRC staff estimates that 80 percent of the total 9 construction workforce would already reside within the ROI and 20 percent would migrate into 10 the ROI. An estimate of 20 percent in-migrants is within the range of the in-migrating 11 construction workforce identified in the BMI study when there is already an existing, viable 12 construction workforce within the ROI. Table 4-7 depicts workforce in-migration, family, and workforce retention characteristics based on the BMI study and the maximum workforce for the 13 14 construction of the proposed IIFP facility. These projections are used throughout this analysis.

### 15 4.1.1.8.1 Population

16 As presented in Section 3.9.1.2, the population within the ROI was 112,938 persons in 2009.

17 Construction of the proposed IIFP facility would directly employ a maximum of 140 people, of

18 which 80 percent would be ROI residents. The other 20 percent (28 workers) would migrate

19 into the socioeconomic ROI (Table 4-7). Of the 28 employees that would migrate into the ROI,

70 percent (20 workers) would bring their families (Table 4-7). Eight construction workers would
 not bring families. Using an average family size of 3.25 from the BMI study, the total

22 construction workforce in-migration would result in 72 new residents (Table 4-7) in the two-

county ROI. An increase of 72 residents would result in a 0.06 percent increase in the ROI

24 population.

3

4

### 25 4.1.1.8.2 Employment and Income

26 Workers already residing in the ROI would fill 80 percent of the construction jobs or 112 jobs

27 (see Table 4-7). These workers represent 0.2 percent of the June 2010 labor force within the

ROI. If all 112 of the jobs were filled by unemployed workers, the unemployment rate in the ROI

would decrease by 0.2 percent. The remaining 28 jobs would be filled by workers migrating into

30 the ROI (Table 4-7). The in-migrating workers would increase the labor force by 0.05 percent.

31 The U.S. Department of Commerce Bureau of Economic Analysis (BEA), Economic and

32 Statistics Division uses an economic model called RIMS II, which incorporates buying and

33 selling linkages among regional industries and uses a multiplier specific to an industry to

34 estimate the economic impact within the region. The multiplier is the number of times the final 35 increase in consumption exceeds the initial dollar spent. In this analysis, the NRC staff uses the

35 increase in consumption exceeds the initial dollar spent. In this analysis, the NRC staff uses the 36 multiplier for the construction industry in the ROI to estimate the number of indirect jobs that

37 would result from the in-migration associated with the construction of the proposed IIFP facility.

38 Indirect jobs are often non-technical and non-professional positions in the retail and service

- 39 sectors. The 12 indirect jobs that would be created (Table 4-8) would likely be filled by ROI
- 40 residents. If all 12 jobs were filled by unemployed workers, those workers would represent

41 0.3 percent of the unemployed labor force in June 2010.

#### Assumptions for Workforce Characterization during Peak Construction 1 Table 4-7.

### 2 Period

Workforce characterization	
Peak number of workers on site during construction <sup>1</sup>	140
Workforce migration	
Percent of construction workers migrating into ROI <sup>2</sup>	20%
Total number of construction workers migrating into ROI during construction peak <sup>3</sup>	28
Families	
Percent of construction workers who bring families <sup>2</sup>	70%
Percent of construction workers who do not bring families <sup>3</sup>	30%
Average construction worker family size (worker, spouse, children) <sup>2</sup>	3.25
Number of construction workers who would move into ROI and bring families	20
Post-construction workforce retention	
Number of construction workers who would move into ROI and would not bring families	8
Number of construction worker family members who would move into ROI	44
Total number of workers and family members migrating into ROI (new population in ROI)	72
School-age children	
Number of school-age children per family <sup>2</sup>	0.8
Number of school-age children in ROI	16
Percent of in-migrating workers that would leave ROI, post-construction <sup>2</sup>	50%
Number of in-migrating workers that would leave ROI, post-construction	14
Total number of in-migrating workers and family members that would leave ROI, post- construction	36
Number of school-age children of in-migrating workers that would leave ROI, post- construction	8

<sup>1</sup> IIFP, 2011a

34 56 7 <sup>2</sup> BMI, 1981

<sup>3</sup> See Appendix D

Note: there are slight variations in the calculations due to rounding,

8

#### 9 **Direct and Indirect Employment** Table 4-8.

Construction workforce peak (Table 4-7)	140
Number of construction workers who migrate into ROI (20 percent of construction workforce peak) (Table 4-7)	28
Employment multiplier for construction in ROI (BEA, 2010)	0.4324
Indirect jobs resulting from in-migrating construction workers (i.e., 28x0.4324=12)	12

10

11 Expenditures for goods and services to support construction activities would occur both inside

and outside the ROI. Approximately \$70 million to \$94 million in capital costs would be spent 12

for construction (IIFP, 2009a). Also, construction workers would spend a portion of their 13

- earnings on goods and services within the ROI. Construction worker wages are estimated to
   average \$32,700 annually (IIFP, 2011a).
- 3 The NRC staff finds that due to the size of the available workforce in the ROI, the effect of 4 construction on employment and income within the ROI would be SMALL and beneficial.

### 5 4.1.1.8.3 Taxes

- 6 Construction-related activities, purchases, and workforce expenditures would generate several
- 7 types of taxes, including individual income taxes, gross receipts taxes, and property taxes.
- 8 Increased tax collections are viewed as a benefit to the State of New Mexico, Lea County, the
- 9 Hobbs Municipal School District, the New Mexico Junior College, the communities in Lea
- 10 County, and other locales where plant-related spending would occur.

### 11 Income Taxes

- 12 New Mexico imposes a tax on the net income of every resident and nonresident employed or
- engaged in business in or from the State or deriving any income from any property or
- 14 employment within the State. The rates vary depending upon filing status and income
- 15 (Section 3.9.3). Construction wages would be taxed as income and the NRC staff finds that
- 16 those tax payments would have a SMALL, beneficial impact.
- 17 IIFP would not pay corporate income tax during construction.

### 18 Gross Receipts Taxes

- 19 New Mexico has a gross receipts tax structure instead of a sales tax structure. Like sales taxes,
- 20 gross receipts taxes are generated by the purchase of goods and services. The gross receipts
- 21 tax rate varies throughout the state from 5.125 percent to 8.6875 (Section 3.9.3).
- IIFP estimates (in 2009 dollars) that construction capital costs would be between \$70 million and \$94 million. Some portion of those expenditures would occur within the ROI and adjacent counties. The expenditures would generate gross receipts tax revenues for both the counties and New Mexico (IIFP, 2009a). The NRC staff finds that these revenues would be SMALL and beneficial. Because IIFP would have an industrial revenue bond with Lea County, some
- 27 expenditure would be exempt from gross receipts taxes.
- 28 Regional spending on goods and services by the construction workforce would generate gross
- 29 receipts tax revenues for Lea County and Eddy County municipalities, the two counties, New
- 30 Mexico, and other locales where spending occurs. The NRC staff finds that this increase in
- 31 gross receipt taxes would create a SMALL, beneficial impact.

# 32 Property Taxes

- 33 Property taxes in Lea County are derived using property assessment values (33.3 percent of
- 34 appraised values) and the tax rates of the taxing entities. The annual payment in lieu of tax
- 35 (PILT) to the Hobbs Municipal School District is based on a tax rate of \$7.60 per \$1,000 of
- 36 assessed value (IIFP, 2011a). The annual PILT to the New Mexico Junior College is based on
- a tax rate of \$4.30 per \$1,000 of assessed value (IIFP, 2011a). Based on the estimated
- 38 assessed value of the IIFP land and attachments to the land and on the equipment and
- 39 materials, the estimated PILTs during the construction would be \$261,000 in 2012 and

\$293,400 in 2013 (IIFP, 2011a). According to Table 3-28, the Hobbs Municipal School District's
total 2007-2008 revenues were about \$71 million and the New Mexico Junior College's total
2008-2009 revenues were about \$37 million. Therefore, the NRC staff finds that the property
tax impact of construction would be SMALL (less than 1 percent of the school revenues in all
cases) but nonetheless, beneficial.

### 6 4.1.1.8.4 Housing

In 2008, 5,823 vacant housing units were within the ROI (Section 3.9.4). Construction would
result in an influx of approximately 28 construction workers (Table 4-7), all of whom would need
housing. Housing the 28 in-migrating construction workers would require 0.5 percent of the
vacant housing units within the ROI. The in-migrating workers would not adversely affect the
existing housing inventory. In addition, the ROI has temporary housing in hotel/motel rooms
available for short-term leasing and areas available for trailers and recreational vehicles that
some workers may elect to live in.

- 14 Because the existing vacant housing inventory would be sufficient to accommodate the
- 15 expected population increase associated with the proposed IIFP construction project, the NRC
- 16 staff finds that the impact of construction on housing would be SMALL.

### 17 4.1.1.8.5 Public Utilities

### 18 Public Water

19 All onsite potable, process, and fire water needed during the construction of the IIFP facility 20 would be provided by one or two wells installed in the Ogallala aquifer (IIFP, 2009a). During 21 construction. 72 people (Table 4-7) would relocate to the ROI and likely find housing within an 22 area that is served by a public water utility. The major public water suppliers in the ROI serve 23 88,643 people (Table 3-30) and most have excess capacity. The in-migration during 24 construction would result in a 0.08 percent increase in people who rely on the ROI's public 25 water supply. The NRC staff finds that the impact of construction on public water supplies would be SMALL, because the excess capacity of water suppliers in the ROI is sufficient to 26 27 support the in-migrating workforce. The construction site would not be connected to a public

water supply.

### 29 Public Wastewater

30 There would be no onsite disposal of any solid or liquid waste during construction of the IIFP

- 31 facility. The proposed IIFP site would not be connected to any public wastewater or sewage
- 32 system (IIFP, 2011a). All wastes generated during construction, including sanitary wastes,
- would be shipped offsite for disposal. During construction, 72 people (Table 4-7) would relocate
- to the ROI and likely find housing within areas that are served by a public wastewater system.
- The major public wastewater treatment facilities in the ROI serve approximately 78,917 people (Table 3-31) and all have excess capacity. Construction in-migration would result in a
- 37 0.09 percent increase in people who rely on the ROI's public wastewater systems. Therefore,
- 38 the NRC staff concludes that the impact of construction on public wastewater would be SMALL.

### 1 4.1.1.8.6 Community Services

### 2 Education

3 In 2008, there were 8 public school districts, containing 64 schools, educating 22,847 students in the ROI (Section 3.9.6.1). Construction would result in an influx of approximately 28 4 5 construction workers, 20 of whom would bring their families (Table 4-7). Each in-migrating 6 family is estimated to have 0.8 school-aged children (Table 4-7); therefore, 16 children could 7 require public school during construction (Table 4-7). The new student enrollment resulting 8 from construction would represent an increase of 0.07 percent in the 2008 enrollment in the 9 ROI. The increase in public school enrollment would be less than 1 percent of total enrollment and would be essentially undetectable. Therefore, the NRC staff concludes that the impact of 10 11 construction on education would be SMALL.

### 12 Fire Protection

- 13 The in migrating workforce would increase the population in the ROI less than 0.1 percent
- 14 (Section 4.1.1.8.1) and would result in filling 0.5 percent of the available housing. Therefore,
- 15 there would not be a detectable increase in the demand for fire protection. Existing fire
- 16 protection personnel, facilities, and equipment would be sufficient to support the population
- 17 increase. Therefore, the NRC staff concludes that the impact of construction would be SMALL.

### 18 Law Enforcement

- 19 The in migrating workforce would increase the ROI population less than 0.1 percent
- 20 (Section 4.1.1.8.1) and would not change the ability of existing law enforcement services to
- 21 meet the needs of the population. Existing law enforcement personnel, facilities, and equipment
- would be sufficient to support the population increase; therefore, the NRC staff concludes that
- 23 the impact of construction of the proposed IIFP facility would be SMALL.

### 24 Hospitals and Physicians

- An ROI population increase of less than 0.1 percent (Section 4.1.1.8.1) would not measurably
- increase the demand for hospital and physician services. Therefore, the NRC staff concludes
   that the impact of construction on hospitals and physician services would be SMALL.

# 28 4.1.1.8.7 Environmental Justice

- 29 Environmental Justice refers to a Federal executive order that directs all Federal agencies, including the NRC, to identify and address disproportionately high and adverse human health 30 31 and environmental effects on minority or low-income populations. Section 3.9.1.2 defines and 32 identifies the minority and low-income populations within the 80-km (50-mi) radius of the proposed IIFP site. There are 96 block groups that fall completely or partially within the 80-km 33 34 (50-mi) radius of the proposed site. Of the 96 block groups, 1 has a significant African American population, 15 have significant "some other race" populations, 32 have significant 35 36 Hispanic populations, and 10 have significant low-income populations. The locations of these 37 block groups are shown on Figures 3-22, 3-23, 3-24 and 3-25. The following discussion summarizes project impacts on the general population and addresses whether or not minority 38 39 and low-income populations would experience disproportionately high and adverse impacts. The primary resource areas that could be affected by construction are soil, groundwater quality, 40
- 41 groundwater quantity, air quality, ecology, and socioeconomics.

- 1 Land Use – The primary land use on the proposed IIFP site is cattle grazing. Less than • 2 10 percent of the 259-ha (640-ac) site area would be disturbed during construction, and 3 cattle grazing would not be permitted on the site. Construction would not conflict with 4 any existing Federal, State, local, or Indian Tribe land use plans, or planned 5 development in the area. The NRC staff finds that the land use impacts resulting from 6 construction and conversion from agricultural (grazing) land use to industrial use would 7 be SMALL due to the abundance of other nearby grazing land (Section 4.1.1.1 Land 8 Use).
- Soils The largest potential for impacts on soils during construction would result from clearing and grading, which loosens soil and increases the potential for erosion by wind and water. BMPs would be implemented during construction to limit soil loss. The NRC staff finds that the construction impacts on soils would be SMALL and confined to the site (Section 4.1.1.5 Geology, Minerals, and Soils).
- Groundwater quality Groundwater beneath the proposed IIFP site is unconfined and recharged by natural precipitation, therefore, uncontrolled spills during construction could temporarily and locally affect the aquifer. However, a site-specific Spill Prevention Control and Countermeasure Plan would be developed with procedures to manage spills. Therefore, the NRC staff finds that impacts on groundwater quality would be SMALL, localized, and temporary (Section 4.1.1.6 Water Resources).
- 20 Groundwater quantity – No municipal water line runs near the proposed IIFP facility. • Water brought in tanker trucks from Hobbs, or one or two wells onsite would supply all of 21 22 the water for the construction activities. Average and peak site water requirements for 23 construction are expected to be approximately 6.05 L/min (1.6 gpm) and 20.5 L/min 24 (5.42 gpm), respectively. Because the IIFP site is not located in a critical management 25 area (CMA, the legal drawdown limit for any wells on the property would be on average 0.06 m/yr (0.20 ft/yr). It is unlikely that the two wells would ever exceed the Lea County 26 27 Underground Water Basin drawdown limit (Section 4.1.2.6 Water Resources). 28 Therefore, the NRC staff finds that impacts to groundwater quantity would be SMALL.
- Air quality Section 4.1.1.4 reports that site boundary concentrations of some criteria air pollutants would be higher than the NAAQS. Therefore, the NRC staff finds that Phase 1 construction impacts to air quality would be SMALL to MODERATE and localized.
- 32 Ecology – Approximately 16 ha (40 ac) of land would be disturbed, which represents • 33 less than 10 percent of the total 259 ha (640 ac) site. Construction would destroy or displace local wildlife. No impacts to rare or unique habitats, threatened or endangered 34 species, or commercially or recreationally valuable species would result from 35 36 construction. The NRC staff finds that potential impacts to ecological resources during 37 construction would be SMALL and localized (Section 4.1.1.7 Ecological Resources), 38 based on the small area that would be impacted, compared to the available comparable habitat within the region. 39
- Socioeconomics Construction would require a maximum of 140 workers, 28 of whom would migrate into the ROI, 20 of whom would bring families. The potential in-migrating population would increase the population within the ROI by 0.1 percent. The NRC staff concludes that this small increase in the population within the ROI would have a SMALL impact on employment, taxes, housing, community services, and public utilities (Section 4.1.1.8 Socioeconomics).
- 46 The NRC staff concludes that the impacts of construction on each of these resource areas 47 would be SMALL (SMALL to MODERATE for air quality) and localized. Furthermore, the

nearest minority or low-income population meeting the NRC definition is 22.5 km (14 mi) from the proposed site. Therefore, because potential impacts to all resource area impacts would be SMALL or MODERATE and localized, and the identified minority and low-income populations are not in close proximity to the proposed site, the NRC staff finds that impacts would not be disproportionately high and adverse for any populations in the region, including minority or lowincome populations.

### 7 **4.1.1.9 Traffic and Transportation**

8 This section identifies the traffic and transportation impacts within the region during

9 construction. The transportation mode for personnel, construction equipment, and materials

10 deliveries would be exclusively by roadways to the proposed IIFP site. There are no plans to

11 extend the railroad in Hobbs to transport goods or materials to the proposed site. Although

12 routine rail freight and air freight is expected to be used for shipping materials or equipment to

13 the region, this freight would be offloaded elsewhere and arrive at the site on trucks.

14 The principal highway routes that would handle this traffic include NM 483, which borders the

15 site to the west, and US 62/180, which provides an east-west route to the nearest population

16 centers. All traffic would access the site via NM 483, and most traffic would use US 62/180 to

17 NM 483 to access the site. Some portion of the workforce may access the site from the north,

using NM 83 to access NM 483 north of the site. At the junction of NM 483 and US 62/180,

19 traffic would go east to Hobbs, Eunice and other Lea County municipalities or southwest to 20 Eddy County. After the intersection of NM 483 and US 62/180 traffic associated with the site

20 Eddy County. After the intersection of Nin 463 21 would be increasingly dispersed.

22 Peak construction would use 140 workers (IIFP, 2011b). Therefore, if each employee

commutes alone, there would be an increase of 140 vehicles on NM 483. IIFP estimated

24 20 delivery or waste disposal trucks each day, for an additional 40 additional trips during one

25 construction shift.

26 The Highway Capacity Manual 2000 (TRB 2000) indicates that the capacity of a two-lane 27 highway is 1,700 passenger cars per hour for a single direction and 3,400 passenger cars per hour for both directions. The annual average daily traffic count (AADT) on NM 483, a two-lane 28 29 highway, at the intersection of US 62/180 in 2008 was 955 vehicles per day (NMDOT, 2009). If 30 all the vehicles on NM 483 in one day used the road in a single hour, and if the construction 31 workforce used the road to access the site during that same hour, a maximum of 1,095 vehicles 32 would be on the road. This is less than the design capacity of a two-lane highway. Traffic 33 impacts on NM 483 due to 20 truck trips per shift would have a smaller impact than the scenario 34 described here. The maximum construction traffic on US62/180, which is a four-lane highway, 35 also would have a smaller impact that that of the scenario analyzed here. Therefore, the NRC staff concludes that impacts to traffic from construction would be SMALL. 36

37 The potential for traffic accidents increases with increased traffic. Assuming that the majority of 38 the workers and trucks would travel from Hobbs (a distance of 23.3 km [14.5 mi ]) and Lovington 39 (24.9 km [15.5 mi]), and a small percentage would come from Carlsbad (80 km [50 mi]), the 40 NRC staff estimates an average one-way commute distance of 32 km (20 mi). Delivery trucks 41 would travel an average round trip distance of 80 km (50 mi). A 64-km (40-mi) daily commute 42 by 140 commuting workers and an 80-km (50-mi) commute by 20 truck results in 10,600 km (6,600 mi) traveled each day for 250 work days per year during the peak construction period. In 43 44 New Mexico in 2010, vehicle accidents resulted in 51.73 injuries and 1.73 fatal accidents per 160 million vehicle-km (100 million vehicle-mi) (UNM, 2010). Based on these rates, statistically, 45

- 1 there would be one injury (risk of less than 0.85 injury crashes per year) and no fatalities (risk of
- 2 less than 0.03 fatal crashes per year) as a result of the construction traffic.
- 3 Therefore, the NRC staff concludes that impacts to traffic due to construction would be 4 temporary and SMALL.

### 5 4.1.1.10 Noise

6 As discussed in Section 3.11, noise from the construction of the proposed facility would be

7 restricted to daylight hours, temporary, and attenuated with distance. Four industrial facilities

8 are within 5 km (3.1 mi) of the site. The nearest residence is approximately 2.6 km (1.6 mi)

9 northwest of the site and there are no recreational facilities within 8.0 km (5.0 mi) of the 10 proposed site. Because the construction equipment noise will attenuate within a short distance

11 of the proposed IIFP site, the nearest residence and other land uses would not be adversely

12 affected by construction noise. The NRC staff finds that impacts due to noise would be SMALL,

- 13 based on the distances to surrounding residences and recreational areas and the rate at which
- 14 noise is attenuated with distance.

### 15 4.1.1.11 Public and Occupational Health Impacts

16 This section analyzes the potential impacts on public and occupational health from the proposed

17 IIFP facility construction. The analysis is divided into two main sections: nonradiological

18 impacts and radiological impacts.

19 The proposed action involves a major construction activity with the potential for industrial

20 accidents, material-handling accidents, and construction accidents that could result in temporary 21 injuries. long-term injuries and/or disabilities, and fatalities.

22 The number of potential fatal and nonfatal occupational injuries from construction of the 23

proposed IIFP facility were estimated based on injury rate data from the U.S. Department of 24 Labor's Bureau of Labor Statistics. As shown in Table 4-9, six nonfatal injuries and less than

25 one fatality are expected during construction. Additionally, because of the commitment that IIFP

26 is making to a safe design basis for facilities and programs, its safety culture, and adherence to

27 the Integrated Safety Management System program and procedures, the occupational injury

28 rates during construction of the proposed IIFP facility could be better than the industry average.

29 Therefore, the NRC staff concludes that impacts to human health from occupational injuries

30 during construction would be SMALL.

#### Nonfatal/Fatal Occupational Injuries Projected for IIFP Facility Construction 31 Table 4-9.

Category	Injury Rate	Expected Occurrences <sup>1</sup>
Nonfatal Injuries	4.3 injuries per 100 workers per year <sup>2</sup>	6.0
Fatal Injuries	9.7 fatalities per 100,000 workers per year <sup>3</sup>	less than 1 (1.4 x 10 <sup>-2</sup> )

Expected occurrences are based on an average of 140 workers during the construction of the facility for 12 months (IIFP, 2011a).

32 33 34 The expected nonfatal injury rate (total recordable cases) is from BLS (2010a).

35 <sup>3</sup> The fatal injury rate is from BLS (2010b).

36

37 In addition to the potential occupational injuries that could result during construction, impacts to 38 the public from air pollutants have been considered. Air pollutants would be generated by the

39 internal combustion engines used in heavy equipment. As discussed in Section 4.1.1.4, the 1 estimated air quality impacts from the air emissions during construction for the proposed IIFP

2 facility would not measurably change the existing ambient air quality in the vicinity of the

3 proposed IIFP facility. As a result, the NRC staff finds that the impacts to human health from air

4 pollutants would be SMALL.

### 5 4.1.1.12 Waste Management

6 Construction of the proposed IIFP facility would generate waste materials that would be 7 collected and transported offsite for recycling or disposal. Refuse and construction debris 8 typical of industrial construction projects would be the predominant wastes generated during the 9 construction phase (IIFP, 2011a). IIFP conservatively assumes that small quantities of low level radioactive wastes are also expected to be generated during the construction phase. This is 10 11 because IIFP plans to install previously-used process vessels and standard unit operations 12 equipment shipped from the decommissioned Sequoyah uranium conversion facility in Gore, 13 Oklahoma, to the proposed IIFP facility (IIFP, 2011a; IIFP, 2011b). Because this equipment has been used for processing of radioactive materials, refuse and construction debris from its 14 15 transport and installation could be disposed of as LLW as a precaution.

16 The anticipated construction wastes include paper, plastic, cardboard, packaging materials,

wood scraps, metal scraps, roofing and insulation scraps, masonry and ceramic materials, and
 empty paint and coating containers. Small guantities of organic solvent-based residuals

remaining from application of specialty paints, architectural coatings, sealants, and adhesives,

and wastes from certain other materials that are used for construction may be required to be

21 managed as hazardous waste. The specific compositions and quantities for these construction

waste types would depend on the final facility design (IIFP, 2011a). Tables 4-10 through 4-12

23 provide the estimated annual quantities of solid, hazardous, and LLW currently anticipated by

24 IIFP to be generated during construction, respectively.

25 The general design/build contractor selected for the proposed IIFP facility would have

26 responsibility for the day-to-day supervision of onsite waste collection and storage and for

arranging for removal of these wastes from the IIFP site. Good work practices would be used to

collect and sort the wastes for recycling or disposal (e.g., using designated roll-off containers
 and collection areas for different types of wastes). Solid (nonhazardous, nonradioactive) wastes

30 would be transported offsite to an approved local landfill. Hazardous waste generated

31 throughout the construction phase would be temporarily stored onsite and then shipped to an

32 offsite facility appropriate for handling the waste composition, in accordance with established

33 recycling and hazardous waste management programs. Any radiological waste would be

34 shipped offsite to licensed LLW disposal facilities (IIFP, 2011a). The management of

35 stormwater at the proposed IIFP facility is discussed in Section 4.1.1.6.

36 The proposed IIFP facility would be located in the New Mexico Environment Department 37 (NMED) district comprising Chaves, Eddy, Lincoln, and Lea Counties. At present disposal rates, the remaining disposal life of the three permitted solid waste landfills (Roswell Municipal 38 39 Landfill, Sand Point Landfill, and Lea County Landfill) in that district ranges from 16 years to 40 63 years (NMED, 2009). This district also has an "industrial waste only" landfill, Lea Land, Inc. 41 Industrial Landfill, with an anticipated remaining disposal life of more than 100 years (NMED, 42 2009). Nonhazardous wastes from the proposed IIFP facility would likely be transported to the 43 Lea County landfill for disposal. The landfill accepts residential, commercial, private and public 44 waste material from generators within a 161-km (100-mi) radius. The landfill is operated by the 45 Solid Waste Authority of Lea County under NMED Permit # Stormwater Management

Waste Type	Estimated Annual Amount
Air filters (vehicle)	23 – 45 kg (50 – 100 lbs)
Cardboard / packing	140 – 230 kg (300 – 500 lbs)
Fiber drums	140 – 230 kg (300 – 500 lbs)
Total	300 – 500 kg (650 – 1,100 lbs)
Source: IIFP, 2011a	· · · · ·

#### 1 Table 4-10. Solid Waste Generation - Construction

2 3 4

#### Table 4-11. Hazardous Waste Generation - Construction

Waste Type	Estimated Annual Amount
Adhesives, resins, caulking residues	45 – 90 kg (100 – 200 lbs)
Lead (batteries)	45 –110 kg (100 – 250 lbs)
Oil filters	45 – 90 kg (100 – 200 lbs)
Paints, thinners, solvents, organic residues	45 – 230 kg (100 – 500 lbs)
Pesticides	45 – 68 kg (100 – 150 lbs)
Petroleum products, oils, lubricants residues	45 – 230 kg (100 – 500 lbs)
Total	270 – 820 kg (600 – 1,800 lbs)

5 6 7

#### Table 4-12. Low Level Radioactive Waste Generation - Construction

Material	Estimated Annual Amount
Scrap metal	1,800 – 2,700 kg (4,000 – 6,000 lbs)
Spent blasting sand	45 kg (100 lbs)
Wood trash (pallets)	450 – 680 kg (1,000 – 1,500 lbs)
Total	2,300 – 3,400 kg (5,100 – 7,600 lbs)
Source: IIFP, 2011a	L

<sup>8</sup> 9

<sup>10 (</sup>SWM) -13030. The Lea County landfill receives approximately 74,800 metric tons

<sup>11 (82,500</sup> tons) annually (NMED, 2009). Nonhazardous waste generated from the proposed IIFP

<sup>12</sup> construction activities would result in a negligible increase (less than 0.5 metric ton or

<sup>13 0.0007</sup> percent) in the waste that the Lea County landfill receives annually from all other

<sup>14</sup> sources. Therefore, the NRC staff finds that the solid waste management impacts resulting

<sup>15</sup> from construction of the IIFP facility would be SMALL.

- 1 Hazardous wastes generated during construction would be packaged and shipped offsite to
- 2 licensed hazardous waste treatment and disposal facilities in accordance with Federal and State
- regulations (IIFP, 2011a). The projected annual hazardous waste generation would likely
   classify the proposed IIFP facility as small quantity generator (over 100 kg/mo [220 lb/mo] but
- 5 less than 1,000 kg/mo [2,200 lb/mo]) during construction. Hazardous waste generators in New
- 6 Mexico accounted for 978,000 metric tons (1,079,000 tons) of hazardous waste in 2009, with all
- but 3,700 metric tons (4,084 tons) originating at one facility operated by the Navajo Refining
- 8 Company (EPA, 2010b). Less than 0.9 metric tons (1 ton) per year of hazardous wastes would
- 9 be expected from construction of the proposed IIFP facility. The IIFP facility would, during
- 10 construction, be one of the smaller hazardous waste generators in New Mexico and would
- 11 contribute less than 0.00009 percent to the overall hazardous waste generated in the State.
- 12 Therefore, the NRC staff concludes that the quantity of construction-generated hazardous waste
- 13 material would result in SMALL impacts that could be managed effectively.
- 14 Radiological waste generated during construction, due to the use of previously-used radiological
- 15 processing equipment, would be shipped offsite to licensed LLW disposal facilities (IIFP,
- 16 2011a). As shown in Table 4-12, up to 3.4 metric tons (3.8 tons) per year of LLW could be sent
- 17 for disposal. That corresponds to approximately 22.5 drums per year. This LLW volume
- 18 represents 0.008 percent of the annual commercial waste volume currently received at the
- 19 Energy Solutions facility in Clive, Utah (NRC, 2010). All LLW generated will be Class A wastes
- as defined by 10 CFR 61.55 (IIFP, 2009a). The Clive facility accepts the majority of the United
- 21 States' Class A LLW (as detailed in 10 C.F.R. § 61.55, Waste Classification, enforced by NRC)
- and is estimated to have capacity to accept this waste at current volume levels for more than
   20 years (GAO, 2004). Thus, the NRC staff finds that the quantity of construction-generated
- 24 LLW would result in SMALL impacts to LLW disposal capacity.

## 25 4.1.2 Environmental Impacts of Operation

- 26 The impacts of operations of the facility described in Chapter 2 on each of the major resource
- 27 areas described in Chapter 3 (Affected Environment) are presented in this section. Impacts of
- the proposed Phase 2 facility activities identified in Chapter 2 are evaluated as cumulative
- 29 impacts in Section 4.2.

## 30 4.1.2.1 Land Use

This section describes the potential impacts on land use during operation of the proposed IIFPfacility.

33 During operations the primary current land use at the site, which is cattle grazing, would be 34 eliminated by a fence surrounding the entire 259-ha (640-ac) site. Except for the 16-ha (40-ac) facility footprint, the remainder of the site (240 ha or 600 ac) would be remain undeveloped for 35 36 the duration of the license. Operation of the proposed IIFP facility would be consistent with the industrial nature of land in the vicinity which supports four energy production facilities (Xcel 37 38 Energy's Cunningham Station and Maddox Station, Colorado Energy Station, and the DCP 39 Midstream Linam Ranch Plant). The proposed IIFP facility and retention of the remaining portion of the site as undeveloped land would not conflict with any existing Federal, State, local, 40 41 or Native American tribal land use plans. The use of land for the facility would not interfere with 42 any planned development in the area (Appendix A). The facility's location within Section 27 was 43 selected to avoid, to the extent possible, utility rights-of-way, and operation of the facility will not 44 prohibit access to the rights-of-way for maintenance. None of the Cunningham Station's monitoring wells in Section 27 would be affected by the operation of the facility 45

4-24

- 1 (GL Environmental, 2010). Because many square miles around the facility have similar habitat,
- 2 and because the industrial nature of the facility would be consistent with local land use, the NRC
- 3 staff concludes that land use impacts associated with operation of the proposed facility would be
- 4 SMALL.

### 5 4.1.2.2 Historic and Cultural Resources

- 6 This section describes the potential environmental impacts on historic and cultural resources
- 7 resulting from operation of the proposed IIFP facility. Impacts to historic or cultural resources
- 8 would most likely occur during ground-disturbing activities associated with construction.
- 9 Therefore, because operations would not require additional land disturbance, the NRC staff
- 10 concludes that any impacts to historic properties, districts, resources or significant
- 11 historic/precontact archaeological sites during facility operation would be SMALL.

## 12 4.1.2.3 Visual Resources

- 13 This section discusses the potential visual and scenic impacts that could result from operation of
- the proposed IIFP facility. Visual impacts could occur as a result of tall or massive structures being imposed on a landscape, or if plumes visible from a long distance were emitted from a
- 16 facility.
- The tallest proposed building would be 21.3 m (70 ft) high and emission stacks would be less than 30.5 m (100 ft) tall (IIFP, 2009a); well under the 61-m (200-ft) threshold that requires lights for aviation safety (FAA, 1992). The facility will not be visible from any recreational or historic facilities, and will not degrade the existing viewscape which includes four other industrial facilities. In addition, security lighting would be directed downward to minimize light pollution (IIFP, 2009a), therefore, the NRC staff concludes that impacts to visual resources would be
- 23 SMALL.

## 24 **4.1.2.4** Climate, Meteorology and Air Quality

- 25 4.1.2.4.1 Greenhouse Gases
- This section presents an assessment of the effect operation of the proposed IIFP facility could have on the concentrations of  $CO_2$  and other greenhouse gases in the atmosphere.
- During operation, greenhouse gas emissions would result from workforce commuting, deliveries
  of feedstock and consumable materials to the proposed facility, return of empty feedstock
  containers to their points of origin, transfer of wastes to designated offsite disposal facilities and
  operation of a gas-fired boiler. An incidental amount of greenhouse gas emissions would result
  from the onsite storage and dispensing of fossil fuels to support operations, but is not evaluated
  here.
- A workforce of 140 is assumed to commute a round-trip distance of 64 km (40 mi), assuming 250 round trips per year and taking no credit for carpooling or busing. Annually, the workforce
- would commute approximately 2,200,000 km (1,400,000 mi).
- 37 Deliveries and returns of DUF<sub>6</sub> cylinders and waste shipments are estimated at 2,650 round
- 38 trips per year. Thus, an average of approximately 10 truck round trips would occur daily during
- a 5-day work week. The  $DUF_6$  feed materials for the facility would be transported by
- 40 18-wheeled trucks via highway only and are expected to come from several facilities across the

2 Enrichment 2,600 km (1,616 mi) away; and the Eagle Rock Enrichment Facility approximately 1,796 km (1,116 mi) away. Waste from the IIFP facility would likely be transported to one of 3 4 several disposal facilities. One low-level waste disposal facility is the Energy Solutions facility in 5 Clive. Utah approximately 1.572 km (977 mi) from the IIFP site. Hazardous and mixed low-level 6 radioactive wastes could be disposed at Waste Control Specialists which is approximately 61 km (38 mi) from the IIFP facility. Because it is difficult to anticipate the proportion of 7 8 shipments among the  $DUF_6$  feed materials suppliers and waste disposal sites, an average of the 9 distances to the five facilities was used to establish a conservative scenario with respect to 10 GHG emissions. An average roundtrip distance of 2,433 km (1,512 mi) was assumed. The 11 resulting annual travel distance is 6,447,450 km (4,006,800 mi). Table 4-13 shows the 12 estimated total transportation-related CO<sub>2</sub> emission associated with proposed IIFP facility 13 operations. The total CO<sub>2</sub> emissions expected during IIFP facility operations from commuting of the operational workforce, deliveries of feedstock to the proposed facility, return of empty 14 15 feedstock containers to their points of origin and delivery of operational wastes to designated 16 offsite disposal facilities are 4,433 metric tons (4,886 tons) per year. NRC staff estimated these

country: the URENCO USA facility approximately 53 km (33 mi) away; Global Laser

17 levels based on modeling summarized and presented in Appendix C (Air Emissions) of this draft18 EIS.

19	Table 4-13.	Annual Transportation-Related CO <sub>2</sub> Emissions During IIFP Facility
20	Operations	

Total		RT Distance		Working Days/	Total Dist Ye	Annual CO <sub>2</sub> Emissions		
Activity	Workers	(mi)	(km)	Year	(mi)	(km)	(ton)	(MT)
Commuting traffic	140	40	64	250	1,400,000	2,300,000	660	599
Operational deliveries and waste removal shipments	N/A	1,512	2,433	N/A	4,000,000	6,400,000	4,226	3,833
Subtotal of CO <sub>2</sub> emissions as a result of transportation related impacts from IIFP facility operations	_	_	_	_	_	_	4,886	4,433

21

1

22 The proposed IIFP facility would also require a gas-fired boiler (the facility would install two

23 boilers for redundancy, but only one at a time would operate). The estimated emissions of CO<sub>2</sub>

equivalents from the boilers are 1,345 metric tons (1,483 tons) per year (IIFP, 2009a).

25 Therefore, the total CO<sub>2</sub> emissions expected from facility operations are 5,778 metric tons

26 (6,369 tons) per year.

27 Using calendar year 2000 as a reference point (the latest year for which New Mexico GHG

28 emission data are available), and as shown in Table 3-1, total net CO<sub>2</sub> emissions for New

29 Mexico for the year 2000 were 62 million metric tons (68 million tons) of CO<sub>2</sub> equivalents. For

30 the United States for that same year, total net CO<sub>2</sub> emissions were 5,977 million metric tons

31 (6,588 million tons) (EPA, 2010a). By comparison, during any typical year of IIFP facility

- 1 operation, CO<sub>2</sub> emissions are projected to be 5,778 metric tons (6,369 tons), approximately
- 2 0.009 percent of the New Mexico statewide output or 0.0001 percent of the nationwide
- 3 emissions for calendar year 2000. Therefore, the NRC staff concludes that impacts from the
- 4 operation of the proposed IIFP facility from the emissions of  $CO_2$  and other greenhouse gases
- 5 would be SMALL.

## 6 4.1.2.4.2 Air Quality

Air quality would be affected during operation of the proposed uranium deconversion facility. As
discussed in more detail below, the impact levels would not be significant.

9 4.1.2.4.2.1 Criteria Pollutant Emissions

10 Operation of the proposed project would produce criteria pollutant (i.e., CO, NO<sub>2</sub>, PM<sub>10</sub>, PM <sub>2.5</sub>,

11 SO<sub>2</sub>, and VOC, an ozone precursor) emissions from natural-gas fired boilers, an emergency

12 diesel generator, a fire-water pump, a hydrogen generator, and commuter/delivery vehicles.

13 IIFP used emission factors obtained from the EPA document AP-42, "Compilation of Air

14 Pollutant Emission Factors" (EPA, 1995a) to estimate emissions from the natural gas boilers,

15 emergency diesel generator, and fire water pump. Emissions from each equipment type are a

16 function of equipment-specific factors, including engine horsepower, load factor, and hours of

operation. During operations one boiler would operate continuously, providing 3000 pounds of steam per hour for the heating and autoclave feed systems. The diesel generator and fire water

- 18 steam per hour for the heating and autoclave feed systems. The diesel generator and fire water 19 pump are assumed to be operated for emergency and testing purposes only (IIFP, 2011c). IIFP
- 20 used equipment manufacturer data to estimate emissions from the hydrogen generator.

21 Operation of the hydrogen generator would be on demand (IIFP, 2011a). Title V of the 1990

22 Clean Air Act Amendments requires facilities defined as "major stationary sources" to obtain a

23 Title V operating permit. A major stationary source is any facility that has the potential to emit

more than 100 tons of any criteria pollutant per year. As shown in Table 4-14, emissions

resulting from operations at the proposed IIFP facility would be well below the 100 tons per year

threshold. Therefore, the proposed project would not require a Title V operating permit.

27 NRC staff used emission factors to estimate annual criteria pollutant emissions from highway

- 28 vehicles (i.e., worker commute vehicles and delivery vehicles). The emission factors were
- determined using the EPA MOVES Model (EPA, 2009a). Emissions from highway vehicles

30 (i.e., worker commute vehicles and delivery and waste transport vehicles) are a function of the

31 vehicle-specific factors, including type of vehicle and age, fuel type, and vehicle miles traveled.

NRC staff used Lea County, New Mexico-specific default values for vehicle type, age, and fuel
 type to determine highway vehicle emission factors. IIFP estimates that during operations

type to determine highway vehicle emission factors. IIFP estimates that during operations
 140 workers would commute to and from the proposed site, an average daily trip distance of

35 64 km (40 mi), for 250 days each year. Delivery and waste transport trucks (presumed to be

36 diesel-fueled, long-haul semi-trailer trucks averaging 10 mpg) would make on average, 10 trips

37 per day (at an average round-trip distance of 2,433 km [1,512 mi]) to transport materials and

remove wastes. Table 4-15 shows the estimated annual emissions as a result of a commuting

39 workforce and material transport.

40 To estimate the impact to local air quality, NRC staff compared the total anticipated direct

41 (facility) and indirect (highway vehicle) criteria pollutant and VOC emissions from the proposed

- 42 IIFP facility to baseline emissions from Lea County, New Mexico. As shown in Table 4-16,
- 43 emissions from the proposed project would represent a very small portion of the annual criteria

1 Table 4-14 Estimated Maximum Annual Criteria Pollutant Emissions from Phase 1

2	Operation	of the	IIFP	Facility

Source	CO metric tons (tons)	NO <sub>2</sub> metric tons (tons)	PM <sub>2.5</sub> metric tons (tons)	PM <sub>10</sub> metric tons (tons)	SO <sub>2</sub> metric tons (tons)	VOC metric tons (tons)
Boilers	0.93	1.09	0.08	0.08	0.01	0.06
	(1.03)	(1.20)	(0.09)	(0.09)	(0.01)	(0.07)
Generators	0.032	0.149	0.011	0.011	0.010	0.00308
	(0.035)	(0.164)	(0.012)	(0.012)	(0.011)	(0.00340)
Firewater	0.003	0.013	8.98 x 10 <sup>-4</sup>	9.0 x 10 <sup>-4</sup>	8.4 x 10 <sup>-4</sup>	2.63 x 10 <sup>-4</sup>
Pump	(0.003)	(0.014)	(9.9 x 10 <sup>-4</sup> )	(9.9 x 10 <sup>-4</sup> )	(9.3 x 10 <sup>-4</sup> )	(2.90 x 10 <sup>-4</sup> )
Hydrogen	0.21	0.02	0	0	0	0
Generator	(0.23)	(0.02)	0	0	0	0
Total	1.18	1.27	0.093	0.093	0.020	0.067
	(1.30)	(1.40)	(0.103)	(0.103)	(0.022)	(0.074)

Source: IIFP, 2011b

3 4

#### 5 **Table 4-15.** Estimated Maximum Annual Criteria Pollutant Emissions from Highway 6 Vehicles during Phase 1 Operation of the IIFP Facility

Source	CO metric tons (tons)	NO <sub>2</sub> metric tons (tons)	PM <sub>2.5</sub> metric tons (tons)	PM <sub>10</sub> metric tons (tons)	SO <sub>2</sub> metric tons (tons)	VOC metric tons (tons)
Commuter	10.9	1.46	0.0266	0.0495	0.0116	1.03
Vehicles	(12.1)	(1.61)	0.(0293)	0.(0545)	(0.0128)	(1.14)
Delivery	41.0	18.6	0.789	0.953	0.0449	3.50
Vehicles	(45.2)	(20.5)	(0.870)	(1.05)	(0.0495)	(3.85)
Total	51.9	20.0	0.816	1.00	0.0565	4.53
	(57.3)	(22.1)	(0.899)	(1.10)	(0.0623)	(4.99)

7 Source: IIFP, 2011b

#### 9 Table 4-16. Comparison of Maximum Annual Emissions from Phase 1 Operations to 10 Lea County Baseline Conditions

Source	CO metric tons (tons)	NO <sub>2</sub> metric tons (tons)	PM <sub>2.5</sub> metric tons (tons)	PM <sub>10</sub> metric tons (tons)	SO <sub>2</sub> metric tons (tons)	VOC metric tons (tons)
Operations	53.1	21.3	0.908	1.09	0.0774	4.60
	(58.6)	(23.5)	(1.00)	(1.21)	(0.0853)	(5.06)
Lea County Baseline <sup>a</sup>	21,244 (23,417)	27,119 (29,894)	2,892 (3,188)	25,048 (27,611)	7,334 (8,084)	4,436 (4,890)
Net Increase over Baseline	0.25%	0.079%	0.031%	0.0044%	0.0011%	0.10%

11 <sup>a</sup> Source: EPA, 2009b

- 1 pollutant emissions in Lea County. Because conservative assumptions that tend to
- 2 overestimate impacts were used, actual emissions from operations would be less.
- 3 IIFP used EPA's SCREEN3 model (EPA, 1995b) to estimate the maximum concentrations of
- 4 pollutants at the IIFP site property line that would be associated with operations. As shown in
- 5 Table 4-17, the estimated incremental increases in ambient background concentrations due to
- 6 the proposed operations would be below allowable PSD Class II increments and well below the
- 7 National NAAQS. VOCs are not included in Table 4-17 because there are no regulatory metrics.
- for comparison (VOC emissions are regulated by source controls and permit requirements). 8

#### 9 Predicted Property Boundary Concentrations Due to Phase 1 Operations, Table 4-17. NAAQS and Allowable Class II PSD Increments 10

Pollutant	Averaging Time	NAAQS (μg/m³)	Allowable Class II PSD Increment (μg/m <sup>3</sup> )	Incremental Concentration Increase (µg/m³)	Incremental Concentration Increase as Percentage of NAAQS
CO	1-hr	10,000	NA	5.8	0.06%
	8-hr	40,000	NA	4.1	0.010%
NO <sub>2</sub>	Annual	100	25	0.059	0.6%
PM <sub>2.5</sub>	24-hr	35	9	0.17	0.5%
	Annual	15	4	0.042	0.3%
PM <sub>10</sub>	24-hr	150	8	0.17	0.11%
SO <sub>2</sub>	1-hr	200	NA	0.096	0.05%
	3-hr	1,300	512	0.086	0.007%

11 12

## Source: IIFP, 2011a; EPA, 2009a

#### 13 4.1.2.4.2.2 Nonradioactive Process Effluents

14 Radioactive and nonradioactive gaseous effluents would be generated during operation of the

proposed IIFP facility (IIFP, 2011a). Radioactive gaseous effluents are addressed in 15

Section 4.1.2.11. 16

- 17 IIFP estimated annual nonradioactive process emissions for operation (IIFP, 2011a).
- 18 Nonradioactive gaseous effluents would include HF, SiF<sub>4</sub>, BF<sub>3</sub> CaF<sub>2</sub>, calcium hydroxide
- 19  $[Ca(OH_2)]$ , and  $B_2O_3$ . Gaseous effluents from the DU<sub>6</sub> to DU<sub>4</sub>, SiF<sub>4</sub> and BF<sub>3</sub> processes
- (comprised mostly of nitrogen, air, some relatively low amounts of the product gases and other 20
- 21 trace fluorides) would undergo treatment in the plant KOH scrubbing system to remove
- approximately 99.9 percent of the fluoride components before being released to the atmosphere 22
- 23 via a monitored stack (IIFP, 2011a). The plant KOH scrubbing system is described in 24 Section 2.1.6.4.1.
- 25 The nonradioactive process annual emissions are shown in Table 4-18. The combined
- estimated annual fluoride releases, including HF (52.6 kg [116 lb]), SiF<sub>4</sub> (3.7 kg [8.2 lb]), BF<sub>3</sub> 26
- (64.1 kg [141 lb]), and CaF<sub>2</sub> (3.55 kg [7.82 lb]), are 124 kg (273 lbs). The annual total 27
- 28 expressed as an hourly rate is 0.014 kg/hr (0.031 lb/hr). This pound per hour rate is well below
- the New Mexico threshold of 0.167 lb/hr for fluoride emissions. 29

1 Table 4-18. Annual Nonradioactive Gaseous Emissions from the Operation of the

### 2 **Proposed IIFP Facility**

			Estima	ated Relea	ses Total I	Emissions		
Emission	Plant KOH Scrubbing System Stack	DUF <sub>4</sub> Dust Collector Stack	FEP Dust Collector	DUF₄ Vacuum Transfer Dust Collector	CaF <sub>2</sub> Dust Collector	Lime Silo Dust Collector	B <sub>2</sub> O <sub>3</sub> Silo	Total Emission
				kg/y	r (lb/yr)			
HF	3.03 (6.69)	41.54 (91.59)	0.35 (0.77)	7.77 (17.13)	-	-	-	52.6 (116.18)
SiF <sub>4</sub>	0.0 (0.01)	-	3.71 (8.19)	-	-	-	-	3.7 (8.20)
$BF_3$	1.28 (2.83)	-	62.48 (137.75)	-	-	-	-	64 (140.58)
U	-	0.03 (0.07)	0.03 (0.06)	0.25 (0.55)	-	-	-	0.31 (0.68)
CaF <sub>2</sub>	-	-	-	-	3.55 (7.82)	-	-	3.55 (7.82)
Ca(OH) <sub>2</sub>	-	-	-	-	-	60.78 (134.00)	-	60.78 (134.00)
B <sub>2</sub> O <sub>3</sub>	-	-	-	-	-	-	4.93 (10.87)	4.93 (10.87)
Totals	4.50 (9.93)	41.58 (91.66)	66.57 (146.77)	8.02 (17.68)	3.55 (7.82)	60.78 (134.00)	4.93 (10.87)	189.75 (418.33)

3 4

## 5 4.1.2.4.2.3 Summary

As discussed above, the estimated criteria pollutant emissions for Phase 1 operation of the
proposed IIFP facility represent a very small fraction of the current emissions in Lea County.
Because conservative assumptions that tend to overestimate impacts were used, actual
emissions from operations would be less. In addition, pollutant emissions, including
nonradioactive process effluents, would not change the existing ambient air quality in the vicinity
of the IIFP facility. The NRC staff, therefore, concludes that air quality impacts during operation
of the proposed IIFP facility would be SMALL to MODERATE.

## 13 4.1.2.5 Geology, Minerals, and Soil

14 No impact to the underlying bedrock, mineral resources, or soil is expected during facility

15 operations. As discussed in Section 3.6.2, the site is in an area of limited seismic and volcanic

16 activity, therefore, the statistical probability of fault rupture near the site is very low and the NRC

- 17 staff finds that any associated impact due to seismic activity would be SMALL. Additionally,
- 18 operation of the proposed IIFP facility is not expected to cause seismic or fault-related impacts.

- 1 Seismic risks to the facility would be mitigated by incorporation of seismic criteria in the facility
- 2 design to prevent spills or releases to the environment (IIFP, 2009a).

3 Consequently, the NRC staff concludes that impacts of operation of the proposed IIFP facility to

geology, minerals, seismicity, and soils are expected to be SMALL, and that impacts to the
 facility from any seismic activity would be SMALL.

## 6 4.1.2.6 Water Resources

- 7 All facility water systems for potable, process and fire protection water -- would use
- 8 groundwater. Groundwater pumped from the site well(s) would be a consumptive use because 9 the groundwater would either be consumed or evaporated.

#### 10 4.1.2.6.1 Groundwater Use

- 11 As discussed in Section 4.1.1.6.1.1, groundwater would be supplied from up to two onsite
- 12 production wells. These wells would meet an estimated operations demand from 7.9 L/min
- 13 (2.1 gpm) to 11.8 L/min (3.1 gpm) (normal) up to 26.3 L/min (6.95 gpm) (maximum). The
- 14 operation of the facility would require relatively low volumes of water because it would recycle
- 15 process water and re-circulate cooling water. The project is projected to use less than 38,000 L
- 16 (10,000 gal) of groundwater per day (IIFP, 2011a).
- 17 As discussed in Section 3.7.1.2.1, because current pumping is in excess of the Ogallala's
- 18 recharge rate, the aquifer has experienced significant drawdown in the last several decades. In
- 19 2009, the NM OSE prepared guidelines on the procedures for processing water rights
- 20 applications filed with the Lea County UWB. The NM OSE developed administrative guidelines
- in order to promote the orderly development of water resources in the Lea County UWB, while
- 22 meeting statutory obligations regarding existing water rights, availability of unappropriated
- water, conservation of water with the State, and public welfare of the State through a 40-year
   planning period beginning on January 1, 2005 and ending on January 1, 2045.
- 25 On March 10, 2009, the NM OSE issued an order closing the Lea County UWB to the filing of 26 groundwater applications (NMOSE, 2009a). In 1999, in order to meet the projected
- 27 groundwater demands of Lea County, 138 applications were filed by the Lea County Water
- 28 Users Association to appropriate 6,389 ha-m (51,797 ac-ft) per year of groundwater, which was
- essentially all the unappropriated groundwater in the Lea County UWB (Leadshill-Herkenhoff
- 30 et al., 2000).
- A portion of the applications to appropriate groundwater, totaling 4,215.2 ha-m (34,173 ac-ft)
- 32 per year, have been assigned to Lea County during (at least) the 40-year planning period to
- allow the County to hold the subject water rights unused until the rights can be put to beneficial
- 34 use at projects currently under construction, select future projects, and homes and businesses
- 35 in unincorporated areas. The proposed IIFP site has been included in Lea County's 40-Year
- Water Development Plan as an area of proposed development where up to 21.6 ha-m (175 acft) per year of the Lea County's water rights would be put to beneficial use. The estimated
- 38 quantity of groundwater that Lea County would need by the end of the 40-year planning period
- 39 for all projects that currently exist, are being constructed, or have a high likelihood of being
- 40 constructed in the near future is 1,173.5 ha-m (9,514 ac-ft) per year (Leadshill-Herkenhoff et al.,
- 41 2000).

- 1 Groundwater rights for the facility would be obtained from the Lea County unallocated water
- 2 rights under State Engineer Office Water Right File No. L-04719-A, for industrial water use. The
- 3 proposed facility would obtain a joint Lea County and New Mexico Office of State Engineer
- 4 Water Rights Agreement for 6.2 ha-m (50 ac-ft) per year (far less than the 21.6 ha-m [175 ac-ft]
- 5 per year estimation in the Lea County Water Development Plan).
- 6 Operation of the proposed IIFP facility would use approximately 0.50 percent of the estimated 7 additional annual 40-year planning period groundwater demand of 1.173.5 ha-m (9.514 ac-ft)
- per vear for Lea County, and only 0.15 percent of the 4,215.2 ha-m (34,173 ac-ft) per year of
- 9 unappropriated water rights that have been assigned to Lea County.
- 10 As part of NM OSE's guidelines on the procedures for processing water rights applications filed
- 11 with the Lea County UWB, the basin was divided into blocks corresponding to township and
- 12 range. No permits were granted to appropriate water in a block unless one-third or more of the
- 13 original groundwater storage in the block would be available at the end of the 40-year period.
- 14 Blocks with an estimated saturated thickness of 16.8 m (55 ft) or less by 2045 are designated a
- 15 CMA. The proposed IIFP site is not located in a CMA.
- 16 For wells installed in a non-CMA, the Lea County Water Users Association recommends a
- drawdown limit of 2.4 m (7.9 ft) over 40 years, or 0.06 m/yr (0.20 ft/yr). Groundwater model
- 18 simulations run by the NM OSE Hydrology Bureau to provide estimated drawdowns for a range
- 19 of pumping scenarios in different hydraulic conductivity zones indicates that using a high
- 20 hydraulic conductivity value for the Ogallala aquifer of 12.5 to 18.3 m (41 to 60 ft) per day for a
- 21 single well pumping 6.2 ha-m (50 ac-ft) per year in an area of the aquifer with a saturated
- thickness of 61 m (200 ft) results in an estimated drawdown of 0.11 m (0.36 ft) in 40 years
   (NMOSE, 2009b). Considering that (1) the permeability of the Ogallala aguifer is guite variable
- (ranging as low as 0.61 m [2 ft/day]), and (2) the two site wells would never independently pump
- 25 6.2 ha-m (50 ac-ft) per year, a drawdown of 0.11 m (0.36 ft) in 40 years is very conservative. It
- is highly unlikely that the wells would ever exceed the Lea County Water Users Association
   drawdown limit of 2.4 m (8 ft) over 40 years.
- The NRC staff finds that adverse impacts on groundwater quantity (availability) due to pumping
   from the site's potential of two production wells during operation would be SMALL based on the
   following findings:
- The proposed IIFP site has been included in Lea County's 40-Year Water Development Plan as an area of proposed development where up to 21.6 ha-m (175 ac-ft) of the Lea County's water rights would be put to beneficial use.
- Groundwater rights for the proposed facility would be obtained from the Lea County unallocated water rights under State Engineer Office Water Right File No. L-04719-A for industrial water use. The facility would obtain a joint Lea County and New Mexico Office of State Engineer Water Rights Agreement for 6.2 ha-m (50 ac-ft) per year (far less than the 21.6 ha-m [175 ac-ft] per year estimation in the Lea County Water Development Plan).
- Operation of the proposed facility would use approximately 5 percent of the estimated annual 40-year planning period groundwater demand of 1,173.5 ha-m (9,514 ac-ft) per year for Lea County, and only 0.15 percent of the 4,215.2 ha-m (34,173 ac-ft) per year of unappropriated water rights that have been assigned to Lea County.

- Based on comparing the site wells to the most conservative NM OSE groundwater
   model scenario, it is highly unlikely that the wells would ever exceed the Lea County
   Water Users Association drawdown limit of 2.4 m (8 ft) over 40 years.
- The site production wells would be installed in accordance with all NM OSE and Lea
   County Water Users Association well permit regulations.

#### 6 4.1.2.6.2 Groundwater Quality

7 During IIFP operation, stormwater from the site would be collected in two runoff 8 retention/evaporation basins. No wastes from facility process systems would be discharged to 9 stormwater. In addition, stormwater discharges during facility operation would be controlled by a Stormwater Pollution Prevention Plan. Water discharged from the site sanitary waste 10 11 treatment system would meet required concentrations of all contaminants stipulated in any 12 permit or license required for that activity, including 10 CFR 20 and a Groundwater Discharge Permit/Liquid Waste Permit (IIFP, 2011a). An application for the Groundwater Discharge Permit 13 14 has been submitted by IIFP to the NMED Groundwater Quality Bureau, which has issued a 15 conceptual groundwater monitoring plan that is subject to change as more information becomes available during the discharge permit application process. NMED will require that total 16 17 dissolved solids, sulfate, chloride, nitrate as nitrogen, total Kjeldahl nitrogen, fluoride, and 18 isotopic uranium be monitored quarterly (IIFP 2011a).

19 Treated process water from the sanitary waste treatment system would be used for irrigation at

the facility. Because of high evaporation rates, and the presence of the 9.1-m (30-ft) indurate

21 caliche unit that underlies the site, the irrigation water is not expected to migrate to groundwater.

There would be no onsite disposal of solid, hazardous, radioactive, or mixed waste at the

23 proposed IIFP site.

24 The existing groundwater monitoring program at the site would be supplemented with the

25 installation of at least four additional monitoring wells. Three of these monitoring wells are

26 proposed to be located hydraulically downgradient (south) from the DUF<sub>6</sub> Cylinder Storage Pad,

27 the Cylinder Pad Stormwater Retention Basin, and the Stormwater Retention/Evaporation

Basin. The fourth monitoring well is proposed hydraulically upgradient (north) from the primary

production facility, just within the site's security fence (IIFP, 2011a). The wells would be

30 installed per the requirements of the NMED and sampled quarterly.

31 Any spills of chemicals, diesel fuel, or other contaminants during operations would be cleaned

32 up quickly in accordance with the proposed facility's Spill Prevention Control and

33 Countermeasure Plan, to prevent a pathway for the contaminant to enter the groundwater,

34 thereby mitigating impacts to groundwater such that any inadvertent releases would result in

35 localized and temporary impacts. Due to limited liquid effluent discharge from the facility

36 operations (which would be treated prior to discharge as necessary); the lack of groundwater in

the caliche, sand and gravel layer above the Ogallala aquifer; the quarterly groundwater

38 monitoring plan; permanent waste disposal off site; the proposed facility's Spill Prevention

39 Control and Countermeasure Plan; and the 9.1-m (30-ft) depth to groundwater

40 (GL Environmental, 2010) at the proposed IIFP site, the NRC staff concludes that the impacts to

41 groundwater quality from operations would be SMALL.

#### 1 4.1.2.6.3 Surface Water

As discussed in Section 3.7.2, no permanent surface water or jurisdictional waters are present
on the proposed IIFP site and, therefore, the operation of the proposed facility would not affect
surface water.

#### 5 4.1.2.7 Ecological Resources

6 No additional land beyond the approximately 16 ha (40 ac) footprint would be disturbed during

- operations. The remaining portion of the IIFP site is expected to be left undeveloped for the
   duration of the license.
- 9 Maintenance practices such as the use of chemical herbicides and roadway maintenance would 10 be implemented during plant operation (IIFP, 2009a).
- 11 The tallest proposed building would be 21.3 m (70 ft) high and emission stacks would be less
- 12 than 30.5 m (100 ft) tall (IIFP, 2009a); well under the 61 m (200 ft) threshold that requires lights
- 13 for aviation safety (FAA, 1992). Security lighting and equipment would be directed downward to
- 14 help to minimize light pollution and reduce the potential for adverse impacts to wildlife
- 15 (IIFP, 2009a). This minimization of lights, which attract nocturnal insects and their predator
- species, and the low height of the structures, reduce the potential for adverse impacts on night-
- 17 migrating birds.
- 18 No unique or critical habitats or threatened or endangered species occur on the site or in the
- 19 vicinity. Commercially and recreationally important species would not be adversely affected by
- 20 plant operations. The NRC staff finds that adverse impacts during operations to ecological
- 21 resources would be SMALL.

#### 22 **4.1.2.8** Socioeconomic Resources and Environmental Justice

23 This section provides analyses of the socioeconomic impacts associated with operation of the 24 proposed IIFP facility. Phase 1 operation would begin during the fourth guarter of 2013; after 25 Phase 2 is completed. Phase 1 and Phase 2 operate concurrently. Wage and salary spending 26 and expenditures associated with materials, equipment, and supplies would produce income 27 and employment and local and State tax revenue, while the in migration of workers and their families into the area would affect the availability of housing, public utilities and community 28 29 services such as education, fire protection, law enforcement and medical resources. 30 Socioeconomic impacts of the proposed IIFP would occur within the two-county ROI (Lea and 31 Eddy Counties, New Mexico), where the operations workforce will likely live and spend most of 32 their incomes.

- 33 These analyses are based on the peak number of workers (140) employed at the IIFP facility for 34 Phase 1 operation (IIFP, 2011a). The location of the IIFP facility was selected in part because 35 local colleges and universities have existing training programs in partnership with the nearby 36 URENCO USA centrifuge facility. These institutions, particularly the New Mexico Junior 37 College, have the capability and are committed to provide training to ensure a skilled nuclear 38 workforce (IIFP, 2009a). The New Mexico Junior College Workforce Training Program is designed to offer training requested by area employers, including specialized training for the 39 nuclear service industry. Enrollment in the Workforce Training Program has increased to over 40 4,251 total trainees through 2009 (NMJC, 2011). Therefore, this analysis assumes that 41
- 42 80 percent of the IIFP worker force would be filled by residents within the ROI. Table 4-19

- 1 depicts the workforce in-migration, based on the assumption that 80 percent of the operation
- 2 employees would be current ROI residents and that each in-migrating operation employee
- 3 would move his family into the ROI. These projections are used throughout this analysis.

#### 4 Table 4-19. Assumptions for Workforce Characterization During Phase 1 Operation

Workforce characterization	
Peak number of workers onsite during Phase 1 operation <sup>1</sup>	140
Workforce migration	
Percent of operation workforce migrating into ROI	20%
Number of workers migrating into ROI during peak operation <sup>2</sup>	28
Families	
Percent of operation workers who bring families <sup>2</sup>	100%
Average New Mexico family size (2009) <sup>3</sup>	3.23
Number of operation workers who would move into ROI and bring families <sup>2</sup>	28
Number of In-migrating workers' family members <sup>2</sup>	62
Number of operation workers and family members migrating into ROI (new	
population in ROI) <sup>2</sup>	90
School-age children	
Number of school-age children per family <sup>4</sup>	0.8
Number of school-age children migrating into ROI <sup>2</sup>	22
Number of school-age children migrating into ROI <sup>2</sup>	22

Source:

IIFP, 2011a

2 For supporting analyses, see Appendix D

3 USCB, 2010a

5 6 7 8 9 10 BMI, 1981. This study is an analysis of nuclear construction workforces, however, it included information about nuclear plant non-construction workers [i.e., managers, engineers, supervisors, clerical, security, and medical

11 personnel who were on the site during construction].

12

#### 13 4.1.2.8.1 Population

14 As shown in Section 3.9.1.2, the population within the ROI was 112,938 in 2009. The IIFP 15 Phase 1 operation would employ 140 people, of which 80 percent would be current ROI residents. The other 20 percent of the operations workforce (28 workers) and their families 16 17 would migrate into the ROI (see Table 4-19). Using the 2009 New Mexico average family size 18 of 3.23, the in-migration would result in 90 new residents (Table 4-19). An increase of 90 19 residents would result in less than a 0.1 percent increase in the 2009 population of the ROI.

#### 20 4.1.2.8.2 Employment and Income

21 Approximately 80 percent, or 112, of the IIFP Phase 1 operation positions ( $140 \times 0.8 = 112$  jobs)

22 would be filled by people currently residing in the ROI (Table 4-19). Those 112 workers would

23 represent 0.2 percent of the June 2010 ROI labor force. If all 112 of these jobs were filled by

24 unemployed workers in the ROI, the unemployment rate would decrease by 0.2 percent.

25 Approximately 20 percent of the IIFP Phase 1 operation positions (28 jobs) would be filled by 26 people migrating into the ROI from outside the region (Table 4-19). The in-migrating workers

27 would represent 0.2 percent of the June 2010 labor force.

- 1 The in-migration of 28 workers would create indirect jobs within the ROI because of the
- 2 multiplier effect (described in Section 4.1.1.8.2). In this analysis, the NRC staff used the BEA
- 3 direct effect employment multiplier for the "All Other Basic Inorganic Chemical Manufacturing"
- 4 classification to estimate the number of indirect jobs that would be created as a result of the in-
- 5 migration of the project-related workers. Table 4-20 provides information about direct and
- 6 indirect employment for Phase 1 operation. Indirect jobs are often non-technical, non-
- 7 professional positions in the retail and service sectors and would likely be filled by unemployed
- 8 workers already residing in the ROI. The 51 indirect jobs represent 1.3 percent of the
- 9 unemployed labor force in June 2010.

#### 10 **Table 4-20.** Direct and Indirect Employment during IIFP Phase 1 Operation

Phase 1 operations workforce peak (Table 4-19)	140
Number of Phase 1 operations workers who migrate into ROI (20 percent of operation workforce peak) (Table 4-19)	28
Employment multiplier for Phase 1 operations workers (indirect portion only) (BEA, 2010)	1.8173
Indirect jobs resulting from in-migrating Phase 1 operations workers (See Appendix D)	51

11

- 12 The regional economy would benefit from the capital investment expenditures and recurring 13 costs associated with the operation of the IIFP facility. IIFP has provided estimates for some of
- 14 these costs. The payroll associated with Phase 1 would be between \$7,900,000 and
- 15 \$9,100,000 annually (IIFP, 2009a). IIFP employees and indirect workers would spend earnings
- 16 on goods and services with the ROI. Additional costs associated with operations include
- 17 replacement capital; waste disposal; insurance premiums and taxes; utilities; and maintenance
- 18 materials and supplies. These expenditures would range from \$17,315,000 to \$23,727,000
- 19 annually.
- 20 The NRC staff finds that due to the size of the available workforce in the ROI, the effect of IIFP
- 21 Phase 1 operations on employment and income within the ROI would be SMALL and beneficial.

## 22 4.1.2.8.3 Taxes

- 23 Phase 1 operations-related wages and purchases would generate several types of taxes,
- 24 including corporate income taxes, individual income taxes, gross receipts taxes, and property
- 25 taxes. Increased tax collections are viewed as a benefit to the State of New Mexico, Lea and
- 26 Eddy Counties, the Hobbs Municipal School District, the New Mexico Junior College, the
- 27 communities in Lea and Eddy Counties, and other locales where plant-related spending would
- 28 occur.

## 29 Income and Gross Receipts Taxes

- 30 IIFP has estimated the income and gross receipts tax impacts of Phase 1 operation in
- Table 4-21. The NRC staff finds that the increase in tax revenues to the State and county would be SMALL and beneficial.

#### 1 Table 4-21. Estimated Gross Receipts and Income Tax Payments to New Mexico and 2 Lea County for the Phase 1 Operation Period, 2009 Dollars<sup>a</sup>

	New Mexico	Lea County			
Gross Re	ceipts Tax	I			
High Estimate	\$118,100,000	\$8,800,000			
Low Estimate	\$87,100,000	\$6,500,000			
NM Corporate Income Tax <sup>b</sup>					
High Estimate	\$77,200,000	None <sup>c</sup>			
Low Estimate	\$57,100,000	None <sup>c</sup>			

3 4 5 6 Source: IIFP, 2011a

<sup>a</sup> Tax values based on 2009 tax rates

<sup>b</sup> Based on average annual earnings for the Phase 1 increment

<sup>c</sup> Allocation would be made to the State of New Mexico

7

8 In addition to IIFP's corporate income and gross receipts tax payments, plant employees would

9 pay State individual income and State and county gross receipts taxes. The NRC staff finds 10

that these tax payments would have a SMALL, beneficial impact on New Mexico's and the 11 counties' income tax revenues. Regional spending on goods and services by IIFP employees

12 would generate gross receipts tax revenues for Lea and Eddy County municipalities, Lea and

Eddy Counties, New Mexico, and other locales. The NRC staff finds that these additional tax 13

14 revenues would create a SMALL, beneficial impact

#### 15 **Property Taxes**

16 As stated in Sections 3.9.3, International Isotopes, Incorporated, the parent corporation of IIFP,

17 has an IRB agreement with Lea County and is generally exempt from property taxes. However,

18 two taxing entities are not part of the IRB agreement. For Phase 1 operation, IIFP would pay an

19 amount in lieu of property tax to the Hobbs Municipal School District and to the New Mexico

20 Junior College. Table 3-28 presents total revenue data for the Hobbs Municipal School District 21 and the New Mexico Junior College, IIFP's estimated average annual tax payments to those

22 schools, and those payments as a percentage of the schools' revenues. As shown in

23 Table 3-28, the Hobbs Municipal School District's total 2007-2008 revenues were about

24 \$71 million and the New Mexico Junior College's total 2008-2009 revenues were about

25 \$37 million. IIFP's payments would represent a very small percentage of the school district and

26 college's revenues. The NRC staff finds that the impact of the payment in lieu of taxes to each

27 jurisdiction would be SMALL, and beneficial.

28 Therefore, the NRC staff concludes that operation of the proposed IIFP facility would have a 29 SMALL beneficial impact on tax revenues.

#### 30 4.1.2.8.4 Housing

31 In 2008, about 46,971 housing units were in the ROI, and 5,823 of them were vacant

32 (Section 3.9.4). The Phase 1 operation of the IIFP facility would result in an influx of

33 approximately 28 workers (Table 4-19), all of whom would need housing. Housing the 28

in-migrating workers would require 0.5 percent of the vacant housing units within the ROI. The 34

35 in-migrating workers would not exhaust the existing housing inventory. Therefore, the NRC staff concludes that operation of the proposed IIFP facility on the existing
 housing inventory would be SMALL.

3 4.1.2.8.5 Public Utilities

## 4 Public Water

5 All onsite potable, process, and fire water needed for the operation of the IIFP Phase 1 facility 6 would be provided by no more than two wells installed in the Ogallala aquifer. The facility will

6 would be provided by no more than7 not use public water (IIFP, 2011a).

8 Phase 1 operation will result in 90 people migrating into the ROI (Section 4.1.2.8.1). These new 9 residents would likely select housing within areas that rely on a public water supplier. The major 10 public water suppliers serve approximately 88,643 people (Table 3-30) and most, if not all, have 11 excess capacity. The 90 new residents would result in a 0.1 percent increase in customers who 12 rely on the public water suppliers. The NRC staff finds that the impact of Phase 1 operations on 13 public water supplies would be SMALL, because the excess capacity of water suppliers in the 14 ROI is sufficient to support the in-migrating workforce.

#### 15 **Public Wastewater**

16 The IIFP facility would not be connected to any public wastewater or sewage system (IIFP,

17 2011a). The project will result in 90 people migrating into the ROI. These new residents would

18 likely elect to reside within areas that rely on a public wastewater system. The major public

19 wastewater treatment facilities serve approximately 78,917 people (Table 3-31) and have

20 excess capacity. The 90 new residents would result in a 0.1 percent increase in customers who

21 rely on the public wastewater systems. Therefore, because the increase in households is a

small percentage of the existing public wastewater users, and the public wastewater facilities

have excess capacity, the NRC staff concludes that impact of the proposed IIFP operation on

24 public wastewater treatment systems would be SMALL.

## 25 4.1.2.8.6 Community Services

## 26 Education

27 During the 2008 school year, there were 8 public school districts, containing 64 schools

educating 22,847 students in the ROI (Section 3.9.6.1). The operation of the IIFP facility would

result in an influx of approximately 28 employees and their families (Table 4-18). Each in-

30 migrating family is estimated to have 0.8 school aged children (Table 4-18); therefore,

31 22 additional children would be eligible for public school as a result of Phase 1 operation

32 (Table 4-18). The new student enrollment would represent an increase of 0.1 percent of the

33 2008 enrollment. Therefore, the NRC staff concludes that the impact of the proposed Phase 1

34 operation on education would be SMALL.

## 35 Fire Protection

36 As discussed in Section 4.1.2.8.1, the population increase in the ROI associated with the

37 operation of the IIFP Phase 1 facility would be less than 0.1 percent and would result in filling

38 0.5 percent of the available housing. Therefore, there would not be a detectable increase in the

39 demand for fire protection. Existing fire protection personnel, facilities, and equipment would be

- 1 sufficient to support the population increase. Therefore, the NRC staff concludes that impact of
- 2 operation of the proposed facility on fire protection would be SMALL.

### 3 Law Enforcement

- 4 The in migrating workforce would increase the ROI population less than 0.1 percent
- 5 (Section 4.2.1.8) and would not affect the ability of existing law enforcement services to meet
- 6 the needs of the population. Existing law enforcement personnel, facilities, and equipment
- 7 would be sufficient to support the population increase; therefore, the NRC staff finds that the
- 8 impact of Phase 1 operation of would be SMALL.

#### 9 Hospitals and Physicians

- An ROI population increase of less than 0.1 percent (Section 4.2.1.8) would not measurably
   increase the demand for hospital and physician services. The NRC staff finds that the impact of
- 12 operation on hospitals and physician services would be SMALL.

#### 13 4.1.2.8.7 Environmental Justice

- 14 The primary environmental resources that could be affected by the operation of the proposed
- 15 IIFP facility are soil, groundwater quality, groundwater quantity, air quality, ecology,
- 16 socioeconomics and human health. Section 3.9.1.2 defines and identifies the minority and low-
- 17 income populations within the 80 km (50-mi) radius of the proposed IIFP facility. There are
- 18 96 block groups that fall completely or partially within the 80 km (50-mi) radius. Of the 96 block
- 19 groups, one has a significant African American population, 15 have significant "Some Other
- 20 Races" populations, 32 have significant Hispanic populations, and 10 have significant low-
- income populations. Figures 3-22, 3-23, 3-24 and 3-25 locate these block groups. The
   following is a summary of the impacts on the resources area and addresses whether minority or
   low-income populations would experience disproportionately high and adverse impacts from the
- low-income populations would experience disproportionately high and adverse in
   IIFP Phase 1 operation:
- Land Use The NRC staff finds that operation of the facility would not affect land use
   beyond those impacts attributed to construction. Accordingly, the NRC staff finds that
   impacts to land use would be SMALL.
- Soils The NRC staff finds that impact to soils during IIFP operation would be SMALL.
- Groundwater quality During IIFP operation, stormwater from the site would be collected in two runoff retention/evaporation basins. No wastes from facility process systems would be discharged to stormwater. Furthermore, any stormwater discharges would be controlled by a Stormwater Pollution Prevention Plan. Treated process water would be used for irrigation at the facility but is not expected to migrate to groundwater. The NRC staff finds that effects to groundwater quality would be SMALL, localized, and temporary.
- Groundwater quantity No municipal water line runs near the proposed IIFP facility. No more than two groundwater wells would supply all of the water for the facility. The operation of the facility would require relatively low volumes of water because it would recycle process water and re-circulate cooling water; groundwater use is estimated to be less than 37,854 (10,000 gal) per day. The proposed IIFP site has been included in Lea County's 40 Year Water Development Plan and would use approximately 5 percent of the estimates 40-year planning period demand. The NRC staff finds that it is highly

- unlikely that the two wells would ever exceed the Lea County UWB drawdown limit. The 1 2 NRC staff finds that impacts to groundwater quantity during operation would be SMALL.
- 3 Air guality - The estimated criteria pollutant emissions from Phase 1 operation represent 4 a very small fraction of the current emissions in Lea County. Pollutant emissions, 5 including nonradioactive process effluents, would not change the existing ambient air quality in the vicinity of the IIFP facility. The NRC staff finds that the air quality impacts 6 7 would be SMALL to MODERATE.
- 8 Public and Occupational Health - Operation of the IIFP facility would require shipment of • 9 DUF<sub>6</sub> cylinders to and from the facility and hazardous, mixed and LLW to disposal facilities. The transportation risk associated with IIFP transportation operations is 0.03 10 additional latent cancer fatalities (LCF) per year. The NRC staff finds that impacts from 11 the proposed action on Public and Occupational health would be SMALL. 12
- Ecology More than 90 percent of the IIFP site would be undisturbed by operations, no 13 14 threatened or endangered species or critical or unique habitats occur on the site, and the site does not provide extensive habitat for any commercial or recreational species. 15 16 Therefore, the NRC staff finds that operation of the IIFP facility would have a SMALL 17 effect on ecological resources.
- 18 Socioeconomics - Phase 1 IIFP operations would employ 140 employees, 28 of whom • would migrate into the ROI with their families. The in-migrating workers and their 19 20 families would increase the population within the ROI by 0.1 percent. The NRC staff concludes that these workers and their families would have a SMALL effect on housing, 21 community services, and public utilities and a SMALL and beneficial effect on 22 23 employment and taxes.

24 The NRC staff finds that the impacts of IIFP operation on the resources evaluated would be SMALL for most resources and SMALL to MODERATE for air quality and in some cases, 25 26 beneficial. Furthermore, the nearest minority or low-income population is 22.5 km (14 mi) from 27 the proposed facility. Therefore, because all resource area impacts are SMALL and the 28 identified minority and low income populations are not in close proximity to the proposed site. 29 the NRC staff finds that impacts would not be considered disproportionately high and adverse 30 impacts to any population, including low-income or minority populations.

#### 31 4.1.2.9 **Traffic and Transportation**

32 4.1.2.9.1 Traffic

Operations impacts would occur from commuting personnel and the transport of nonradiological 33

34 and radiological materials to and from the proposed IIFP site. The impacts from each are 35 discussed below.

The principal highway routes that would handle this traffic include NM 483, which borders the 36 37 site to the west, and US 62/180, which provides an east-west route to the nearest population centers. All traffic would access the site via NM 483, and most traffic would use US 62/180 to 38 NM 483 to access the site. Some portion of the workforce may access the site from the north, 39 using NM 83 to access NM 483 north of the site. At the junction of NM 483 and US 62/180, 40 41 traffic would go east to Hobbs, Eunice and other Lea County municipalities or southwest to 42 Eddy County. After the intersection of NM 483 and US 62/180 traffic associated with the site

would be increasingly dispersed. 43

- 1 IIFP operations would use 140 workers working three shifts per day (IIFP, 2011a) or 47 people
- 2 per shift. Therefore, if each employee commutes alone, there would be an increase of
- 3 94 vehicles (47 ending a shift plus 47 starting a shift) on NM 483 for each shift change.
- 4 Additionally, IIFP estimated 10 delivery or waste disposal trucks each day.

5 The Highway Capacity Manual 2000 (TRB 2000) indicates that the capacity of a two-lane 6 highway is 1,700 passenger cars per hour for a single direction and 3,400 passenger cars per 7 hour for both directions. The AADT on NM 483, a two-lane highway, at Arkansas Junction in 2008 was 955 vehicles per day (NMDOT, 2009). If all the vehicles on NM 483 in one day used 8 9 the road in a single hour, including the anticipated 10 truck trips per day (IIFP, 2011a), and if 10 two operations workforce shifts used the road to the site during that same hour, a maximum of 1,059 vehicles would be on the road. This is less than the design capacity of a two-lane 11 12 highway. The impact of traffic increases due to facility operations on US 62/180, which is a four-lane highway, would be smaller than the impact on NM 483. Therefore, the NRC staff 13 14 concludes that impacts to traffic from operations would be SMALL.

- 15 Using the same assumptions for operations as for construction, 140 operation employees would
- 16 commute approximately 2,300,000 km (1,400,000 mi) per year of facility operation. The New
- 17 Mexico 2010 vehicle accident rates result in 51.73 injuries and 1.73 fatal accidents per
- 18 160 million vehicle km (100 million vehicle mi) traveled (UNM, 2010). Based on these rates,
- 19 statistically there would be one injury (risk of less than 0.7 injury crashes) per year and no
- 20 fatalities (risk of less than 0.02 fatal crashes) per year due to the Phase 1 operations traffic.
- 21 The transportation of nonradiological materials would include the delivery of routine supplies
- 22 and equipment and the removal of nonradiological wastes (including hazardous wastes). The
- transport of hazardous waste is subject to EPA and DOT regulations. Nonradiological deliveries
- and waste removal would require an estimated 1,950 truck round-trips per year, or
- approximately 8 round-trips per day (IIFP, 2011a). As with the commuter traffic, the NRC staff
   finds that this increase in traffic volume would have a SMALL impact on the current traffic and
- finds that this increase in traffic volume would have a SMALL impact on the current traffic the carrying capacity of the affected roads would not be challenged.
- Assuming a round-trip distance of 113 km (70 mi), the round-trip distance to the furthest
- 29 nonradiological waste disposal facility likely to be used by IIFP, these trucks would travel
- 30 approximately 220,480 km (137,000 mi) per year of operation, therefore, no injuries (risk <0.07),
- 31 and no fatalities (risk <0.002) would be expected per year of Phase 1 operation. The NRC staff
- 32 concludes that impacts from accidents involving the shipment of nonradiological materials would
- 33 be SMALL.
- 34 4.1.2.9.2 Incident-free Radiological Transportation
- 35 Operation of the proposed IIFP facility would require shipment of full DUF<sub>6</sub> cylinders from
- 36 commercial enrichment facilities, empty DUF<sub>6</sub> cylinders back to the commercial enrichment
- 37 facilities, DUO<sub>2</sub> to waste disposal facilities, and other process and miscellaneous LLW to waste
- disposal facilities. Data for the analysis came from IIFP (IIFP 2011a; IIFP, 2011b) unless
- 39 specified otherwise. More detail on the analysis can be found in Appendix E.
- 40 Full DUF<sub>6</sub> Cylinders: The NRC staff selected all current or proposed U.S. commercial
- 41 enrichment facilities as representative origins for shipments of DUF<sub>6</sub>. These are (1) URENCO
- 42 USA, just east of Eunice, New Mexico, (2) the GE-Hitachi Global Laser Enrichment Facility
- 43 north of Wilmington, North Carolina, and (3) the AREVA Eagle Rock Enrichment Facility west of
- 44 Idaho Falls, Idaho. The cylinders would be shipped one per 18-wheel truck. The radiation dose

- 1 rate at 1 m (3.28 ft) from a cylinder is 0.0046 mSv per hour (0.46 mrem per hour) (Biwer et al.,
- 2 2001). There would be 293 shipments per year of full  $DUF_6$  cylinders for Phase 1 operations.

3 Empty  $DUF_{6}$  Cylinders: Although it is possible that some cylinders would not be shipped back 4 to their origin, NRC staff has assumed, for purposes of analysis, that all cylinders would be 5 returned. In the event that cylinders are not returned, they could be disposed empty as LLW or 6 filled with DUO<sub>2</sub> and disposed as LLW. The returned cylinders would have a heel of less than 7 23 kg (50 lb) and, thus, contain radioactive material. The cylinders are conservatively assumed 8 to be shipped one per truck, consistent with IIFP data; however, two per truck is a likely 9 scenario. Radiation dose rates from empty cylinders are slightly higher than from full cylinders 10 due to the concentration of uranium daughter products and loss of self-shielding. The estimated 11 radiation dose rate 1 m (3.28 ft) from an empty cylinder is 0.01 mSv per hour (1 mrem per hour). 12 Conservatively, there would be 293 shipments per year of empty cylinders.  $DUO_2$  Waste: The  $DUO_2$  is assumed to be waste and not sold. It would be packaged into

- 13  $DUO_2$  Waste: The  $DUO_2$  is assumed to be waste and not sold. It would be packaged into 14 55-gallon drums and loaded 40 per truck (subject to weight limitations). Shipment destinations 15 selected for analysis are the Energy *Solutions* Clive, Utah facility and the WCS facility on the
- 16 Texas-New Mexico border west of Andrews, Texas (immediately east of the URENCO USA 17 facility). Less probable destinations, such as the U.S. Ecology Washington disposal facility on
- the Hanford Site near Richland, Washington and the Nevada National Security Site, are
- represented by these analyses. The radiation dose rate 1 m (3.28 ft) from a drum would be
- 20 approximately  $6 \times 10^{-4}$  mSv per hour (0.06 mrem per hour). IIFP estimates that there would be
- as many as 155 DUO<sub>2</sub> waste shipments per year.
- Process and Miscellaneous LLW: This volume of LLW would be small compared to the DUO<sub>2</sub>
- 23 waste. The radioactivity in most of this waste would likely be less concentrated than the DUO<sub>2</sub>
- waste. There would be 31 shipments per year, each with 40 55-gal drums. The dose rate is
- conservatively selected to be the same as the  $DUO_2$  shipments, 6 x 10<sup>-4</sup> mSv per hour (0.06 mrem per hour).
- 27 NRC staff used the TRAGIS (Johnson and Michelhaugh, 2003) transportation routing computer
- 28 modeling code and the RADTRAN5 (Neuhauser and Kanipe, 2003) transportation risk
- 29 assessment computer modeling code to calculate radiological impacts (collective dose) to
- 30 members of the public living near the transportation route, drivers and passengers sharing the
- 31 highways, persons at fueling or rest stops, the truck drivers, and package handlers. Results of
- 32 that analysis are provided in Table 4-22.
- Assuming a scenario in which  $DUF_6$  shipped from the enrichment facility results in the greatest
- 34 collective dose and DUO<sub>2</sub> waste shipped to the disposal facility results in the greatest collective
- dose, and summing for all receptors (Appendix E), one arrives at 0.18 person-sievert per year
- (18 person-rem per year). This is for receipt and return of cylinders to the GLE facility in
   Wilmington, North Carolina and disposal of low-level waste at the Energy Solutions Clive, Utah
- 38 facility. Multiplying the collective dose by the Interagency Steering Committee on Radiation
- 39 Standards conversion factor of  $6 \times 10^{-4}$  latent cancer fatalities (LCFs) per person-rem (ISCORS,
- 40 2002), estimates the transportation-related latent cancer fatalities for one year of incident-free
- 41 exposure as 0.01 LCF.
- 42 The Centers for Disease Control and Prevention (CDC, 2010) estimated the age-adjusted
- 43 cancer death rate in the U.S. was 178.4 deaths per 100,000 people in 2007. Similarly,
- 44 23.2 percent (23,200 per 100,000) of all deaths in the U.S. in 2007 were cancer related.
- 45 Although these results are from two different studies and difficult to compare, both studies show

Table 4-22. Annual	Collective	Doses to /	/arious Rec	Annual Collective Doses to Various Receptors from Radiological Transportation	n Radiolog	ical Trans	portation			
Description	Genera	General Public	Driver Passe	Drivers and Passengers	Persons at Stops	at Stops	Truck Drivers	Irivers	Package Handlers	landlers
	Person- Sv	Person- Rem	Person- Sv	Person- Rem	Person- Sv	Person- Rem	Person- Sv	Person- Rem	Person- Sv	Person- Rem
Full DUF <sub>6</sub> cylinders from URENCO USA	2.3 x 10 <sup>-5</sup>	2.3 x 10 <sup>-3</sup>	2.6 x 10 <sup>-4</sup>	0.02.6	IJ	IJ	4.3 x 10 <sup>-4</sup>	0.043	3.9 x 10 <sup>-3</sup>	0.39
Full DUF <sub>6</sub> cylinders from GLE Facility	6.8 x 10 <sup>-3</sup>	0.68	0.07	4.7	0.075	7.5	0.029	2.9	3.9 x 10 <sup>-3</sup>	0.39
Full DUF <sub>6</sub> cylinders from AREVA Eagle Rock	3.9 x 10 <sup>-3</sup>	0.39	0.039	3.9	0.075	7.5	0.026	2.6	3.9 x 10 <sup>-3</sup>	0.3
Empty DUF <sub>6</sub> cylinders to URENCO	5.1 x 10 <sup>-5</sup>	5.1 x 10 <sup>-3</sup>	5.6 x 10 <sup>-4</sup>	0.056	Ø	Ø	9.3 x 10 <sup>-4</sup>	0.093	8.4 x 10 <sup>-3</sup>	0.84
Empty DUF <sub>6</sub> cylinders to GLE Facility	0.015	1.5	0.10	10	0.16	16	0.06.3	6.3	8.4 x 10 <sup>-3</sup>	0.84
Empty DUF <sub>6</sub> cylinders to AREVA Eagle Rock	8.5 x 10 <sup>-3</sup>	0.85	0.084	8.4	0.16	16	0.056	5.6	8.4 x 10 <sup>-3</sup>	0.84
DUO <sub>2</sub> and Miscellaneous LLW to Energy Solutions	3.0 x 10 <sup>-4</sup>	0.03	3.3 x 10 <sup>-3</sup>	0.33	5.3 x 10 <sup>-3</sup>	0.53	2.0 × 10 <sup>-3</sup>	0.20	5.8 x 10 <sup>-3</sup>	0.5
DUO <sub>2</sub> and Miscellaneous LLW to Waste Control Specialists	2.0 x 10 <sup>-6</sup>	2.0 x 10 <sup>-4</sup>	2.1 x 10 <sup>-5</sup>	2.1 x 10 <sup>.3</sup>	Ø	Ø	3.6 x 10 <sup>.5</sup>	3.6 x 10 <sup>-3</sup>	5.8 x 10 <sup>-3</sup>	0.5
Source: See Appendix E <sup>a</sup> A stop was not assumed because the route was short	because the ro	ute was short								

from Radiological Transportation to Various Recentors Annual Collective Doces Table 4-22

~

00 <del>4</del>

4-43

- 1 that cancer fatalities are significant in normal life. Given these cancer fatality rates, the addition
- 2 of 0.01 LCF from the proposed action is considered by NRC staff to be a SMALL impact. While
- 3 mitigation measures are not required, IIFP would be required by NRC regulation 10 CFR 20 to
- 4 maintain all radiation doses As Low As Reasonably Achievable (ALARA).
- 5 Estimates of radiological exposure to the workforce and public from facility operations other than 6 radiological transport are discussed in Section 4.1.2.12.

## 7 4.1.2.10 Noise Impacts

As discussed in Section 3.11, noise from the operation of the proposed facility would be
minimal, occur mostly inside the buildings, and be attenuated by distance. The proposed facility
is in a relatively remote location, surrounded by other industrial facilities, and far from lands
uses that could be adversely affected by increases in noise levels. Noise at the nearest
residences and recreational areas would not increase due to operation of the proposed IIFP
facility. Therefore, the NRC staff concludes that impacts from noise of operations would be
SMALL.

## 15 4.1.2.11 Public and Occupational Health Impacts

16 Normal operations at the proposed IIFP facility have the potential to impact the health of

17 workers and the public due to exposures from permitted chemical and radiological gaseous

18 emissions and liquid effluents. Additionally, workers could be impacted from direct radiation

19 exposures and occupational hazards. This section discusses these potential impacts. Although

20 normal operations at the proposed IIFP facility create the potential for radiological and

21 nonradiological impacts, plant design would incorporate features to minimize gaseous and liquid

22 effluent releases and to keep them well below regulatory limits. These features include the

23 following (IIFP, 2011a):

- DUF<sub>6</sub> cylinders would be moved only when cool and when DUF<sub>6</sub> is in solid form, which
   minimizes the risk of inadvertent release due to mishandling.
- Process off-gas from DUF<sub>6</sub> purification and other
   operations would be solidified to reclaim as much
   DUF<sub>6</sub> as possible. Remaining gases pass through
   high-efficiency filters and chemical absorbers, which
   remove HF and uranium compounds.
- Liquid and solid waste handling systems and
  techniques would be used to control wastes and
  effluent concentrations.
- Gaseous emissions would pass through pre-filters,
  high efficiency filters, and carbon filters, all of which
  greatly reduce the radioactivity in the final
  discharged emission to very low concentrations.
- Uranium-bearing liquid waste would be routed to the
   Decontamination Building for removal of uranium
   and the treated water would be evaporated or
   reused in the Decontamination Building.

#### 10 CFR 20 Exposure Limits

The NRC exposure limits place annual restrictions on the total dose equivalent exposure (1 mSv [100 mrem]), which includes external plus internal radiation exposures, and the dose equivalent rate (0.02 mSv [2 mrem]) in any 1 hour in unrestricted areas that are accessible by members of the public who are not employees, but who may be present during the year at the facility.

Source: 10 CFR 20.1301

Effluent paths would be monitored and sampled to assure compliance with regulatory discharge limits.

#### 3 Radiological Impacts

4 The general public could be impacted by radiation and radioactive material from the IIFP facility

- 5 via controlled releases of gas associated with the uranium process lines during routine
- 6 operations and from decontamination and maintenance of equipment, or direct radiation
- 7 exposure associated with transportation and storage of DUF<sub>6</sub> cylinders and wastes.
- 8 The radiation exposure limits for the general public have been established by the NRC in
- 9 10 CFR 20. Routine operations would be conducted to ensure that public exposure at off-site
- 10 locations would be within these limits. Annual exposure to the public would be maintained
- 11 \ALARA through effluent controls and monitoring.

12 The potential radiological impacts to the public from operations at the proposed IIFP facility are those associated with chronic exposure to low levels of radiation and not the immediate health 13 14 effects associated with acute radiation exposure. The major sources of potential radiation 15 exposure (chronic or acute) are the gaseous discharges from the plant scrubber systems for the 16 DUF<sub>4</sub> and fluorine extraction processes and the dust collector scrubber system. It is estimated 17 that the total amount of uranium released to the air from the proposed IIFP facility would be less 18 than 0.5 kg (1.1 lb) per year. Due to the low volume of contaminated liquid waste anticipated by 19 the applicant, no liquid effluent discharges are expected to contain radiological waste. 20 Therefore, there would be no dose pathway and no significant radiological impact to the public or the environment from liquid effluent discharges. The radiological impacts associated with 21 22 direct radiation from indoor operations are not expected to be a significant contributor to dose to 23 the public because the low-energy gamma-rays associated with the uranium would be absorbed 24 almost completely by the process lines, equipment, cylinders, and building structures (IIFP, 2011a). Routine radiological gaseous releases from the proposed IIFP facility are listed in 25

26 Table 4-23.

Radionuclide	DUF <sub>6</sub> to	DUF <sub>4</sub> Stack	SiF <sub>4</sub> and BF <sub>3</sub> P	roduction Stack
Radionuciide	kBq/yr	Ci/yr	kBq/yr	Ci/yr
	E	stimated Releases		
<sup>234</sup> U	461	1.25 x 10 <sup>-5</sup>	42.2	1.14 x 10 <sup>-6</sup>
<sup>235</sup> U	44.5	1.20 x 10 <sup>-6</sup>	4.08	1.10 x 10 <sup>-7</sup>
<sup>238</sup> U	3,500	9.46 x 10 <sup>-5</sup>	321	8.66 x 10 <sup>-6</sup>
Total	21,600	5.83 x 10 <sup>-4</sup>	9,490	2.56 x 10 <sup>-4</sup>
	E	Bounding Releases	•	
<sup>234</sup> U	922	2.49 x 10 <sup>-5</sup>	84.5	2.28 x 10 <sup>-6</sup>
<sup>235</sup> U	89.1	2.41 x 10 <sup>-6</sup>	8.16	2.21 x 10 <sup>-7</sup>
<sup>238</sup> U	7,000	1.89 x 10 <sup>-4</sup>	641	1.73 x 10 <sup>-5</sup>
Total	8,010	2.16 x 10 <sup>-4</sup>	734	1.98 x 10 <sup>-5</sup>

27 Table 4-23. Estimated and Bounding Radiological Releases from the Stacks

28 29

kBq = kilobecquerel (2.7 X  $10^{-7}$  curies)

30

1 There are three primary exposure pathways associated with plant effluent: inhalation; direct

2 radiation due to deposited radioactivity on the ground surface ("ground plane exposure"); and

- 3 ingestion of contaminated food products. Of these three exposure pathways, inhalation
- 4 exposures are expected to be the predominant pathways at site boundary locations and also at
- off-site locations that are relatively close to the site boundary. Because airborne concentrations
   decrease with the distance from the discharge point, for gaseous releases from the proposed
- 7 IIFP facility, the highest off-site airborne concentrations (and, hence, the greatest radiological
- 8 impacts) are expected at locations near the site boundary. Beyond those locations, the
- 9 concentrations of airborne radioactive material would decrease continuously because of
- 10 dispersion of the material and depletion processes.
- 11 The critical populations for determining dose impacts include the resident nearest to the
- 12 proposed IIFP facility (at the northwest boundary) and the maximally exposed individual (MEI).
- 13 The MEI is a hypothetical person living at the point of highest projected total uranium
- 14 concentrations. The impact due to gaseous releases was evaluated for the dose from the three
- 15 primary exposure pathways identified above. Because there is no pathway for contamination of
- 16 drinking water, no radiological contamination of drinking water was considered in the analysis.
- 17 The analysis included dose equivalent assessments for four age groups (i.e., adults, teens,
- 18 children, and infants) for these pathways.
- 19 IIFP calculated doses using GENII (version 2.08), which
- 20 is a dose assessment model developed for EPA for
- 21 calculating radiation dose and risk from radionuclides
- 22 released to the environment. Dose equivalents for the
- MEI and the nearest resident due to gaseous releases
   were calculated by pathway for the total body in adults.
- were calculated by pathway for the total body in adults,teens, children, and infants, and are presented in Tables
- 26 4-24 and 4-25, respectively. For the MEI, the highest
- 27 committed effective dose equivalent (CEDE) from the
- 28 proposed IIFP facility emissions was calculated to be
- 29  $1.40 \times 10^{-7}$  Sv (1.40 x 10<sup>-5</sup> rem) per year. For the adult
- 30 fulltime resident nearest to the facility, the highest CEDE
- 31 from the IIFP facility was calculated to be  $9.46 \times 10^{-8}$  Sv
- 32 (9.46 x  $10^{-6}$  rem) per year.
- 33 In its environmental report (IIFP, 2009a), IIFP calculated
- 34 direct dose rates for the MEI and the nearest resident.
- 35 These doses rates were extremely small (e.g., less than
- $1.04 \times 10^{-2} \text{ mSv per year } [1.04 \text{ mrem per year}]$ ). The
- 37 CEDE and the direct dose equivalent were totaled to
- determine the total effective dose equivalent (TEDE) for
   the MEI. The highest TEDE was determined to be 0.21
- 40 mSv per year (20.8 mrem per year), which is
- 41 approximately one-fifth of the NRC exposure limit of 1
- 42 mSv (100 mrem). Doses for public receptors at other
- 43 sites of interest (e.g., schools and hospitals) would be
- 44 lower than those of the MEI because the airborne

#### Committed Effective Dose Equivalent (CEDE)

Committed effective dose equivalent is the sum of the products of the weighting factors applicable to each of the body organs or tissues that are irradiated and the committed dose equivalent to these organs or tissues.

Source: 10 CFR 20.1003.

#### Total Effective Dose Equivalent (TEDE)

Total effective dose equivalent is the sum of the effective dose equivalent or the deep-dose equivalent (for external exposures) and the committed effective dose equivalent (for internal exposures).

Source: 10 CFR 20.1003.

- 45 concentrations of uranium would be lower at these more distant locations. Therefore, NRC staff
- 46 anticipates that radiological impacts to off-site receptors from routine combined effluent releases
- 47 and direct radiation would to be SMALL.

## 1 Table 4-24. Annual and Committed Dose Equivalents for Exposures to the MEI from

#### 2 Gaseous Effluents

Source	Units	Adult EDE	Teen EDE	Child EDE	Infant EDE
Claud Immersion	Sv	5.77 x 10 <sup>-16</sup>			
Cloud Immersion	rem	5.77 x 10 <sup>-14</sup>			
Inhalation	Sv	3.06 x 10 <sup>-8</sup>	3.67 x 10 <sup>-8</sup>	6.19 x 10 <sup>-8</sup>	1.30 x 10 <sup>-7</sup>
mnaiation	rem	3.06 x 10 <sup>-6</sup>	3.76 x 10 <sup>-6</sup>	6.19 x 10 <sup>-6</sup>	1.30 x 10 <sup>-5</sup>
Induction	Sv	1.30 x 10 <sup>-9</sup>	1.96 x 10 <sup>-9</sup>	2.35 x 10 <sup>-9</sup>	9.79 x 10 <sup>-9</sup>
Ingestion	rem	1.30 x 10 <sup>-7</sup>	1.96 x 10 <sup>-7</sup>	2.35 x 10 <sup>-7</sup>	9.79 x 10 <sup>-7</sup>
Ground Plane	Sv	2.08 x 10 <sup>-10</sup>			
Exposure	rem	2.08 x 10 <sup>-8</sup>			
Total Daga	Sv	3.21 x 10 <sup>-8</sup>	3.88 x 10 <sup>-8</sup>	6.45 x 10 <sup>-8</sup>	1.40 x 10 <sup>-7</sup>
Total Dose	rem	3.21 x 10 <sup>-6</sup>	3.88 x 10 <sup>-6</sup>	6.45 x 10 <sup>-6</sup>	1.40 x 10 <sup>-5</sup>
Source: IIFP, 2011a	-	•	•	•	

3 4

#### 5 **Table 4-25.** Annual and Committed Dose Equivalents for Exposure to the Nearest 6 Resident from Gaseous Effluents

Source	Units	Adult EDE	Teen EDE	Child EDE	Infant EDE
Claud Immersion	Sv	4.40 x 10 <sup>-17</sup>			
Cloud Immersion	rem	4.40 x 10 <sup>-15</sup>			
Inholation	Sv	2.20 x 10 <sup>-8</sup>	2.65 x 10 <sup>-8</sup>	4.44 x 10 <sup>-8</sup>	9.38 x 10 <sup>-6</sup>
Inhalation	rem	2.20 x 10 <sup>-6</sup>	2.65 x 10 <sup>-6</sup>	4.44 x 10 <sup>-6</sup>	9.38 x 10 <sup>-6</sup>
Indection	Sv	9.91 x 10 <sup>-11</sup>	1.49 x 10 <sup>-10</sup>	1.79 x 10 <sup>-10</sup>	7.43 x 10 <sup>-10</sup>
Ingestion	rem	9.91 x 10 <sup>-9</sup>	1.49 x 10 <sup>-8</sup>	1.79 x 10 <sup>-8</sup>	7.43 x 10 <sup>-8</sup>
Ground Plane	Sv	1.59 x 10 <sup>-11</sup>			
Exposure	rem	1.59 x 10 <sup>-9</sup>			
Total Daga	Sv	2.21 x 10 <sup>-8</sup>	2.66 x 10 <sup>-8</sup>	4.46 x 10 <sup>-8</sup>	9.46 x 10 <sup>-8</sup>
Total Dose	rem	2.21 x 10 <sup>-6</sup>	2.66 x 10 <sup>-6</sup>	4.46 x 10 <sup>-6</sup>	9.46 x 10 <sup>-6</sup>

7 8

9 Potential doses to the total population within an 80-km (50-mi) radius of the proposed IIFP 10 facility were also determined. The local area population distribution was derived from U.S. Census Bureau 2000 data for counties in New Mexico and Texas (IIFP, 2011a) that fall all or in 11 part within the 80-km (50-mi) radius of the proposed IIFP site. A standard 16-sector compass 12 rose was centered on the IIFP site and divided into annular rings out to a distance of 80 km 13 14 (50 mi) (see Figure 4-1). Using census data, significant population groups, typically towns or 15 cities, within the 80-km (50-mi) area were identified in those sectors. Table 4-26 and Table 4-27 16 present the total population doses expected in units of person-sieverts and person-rem,

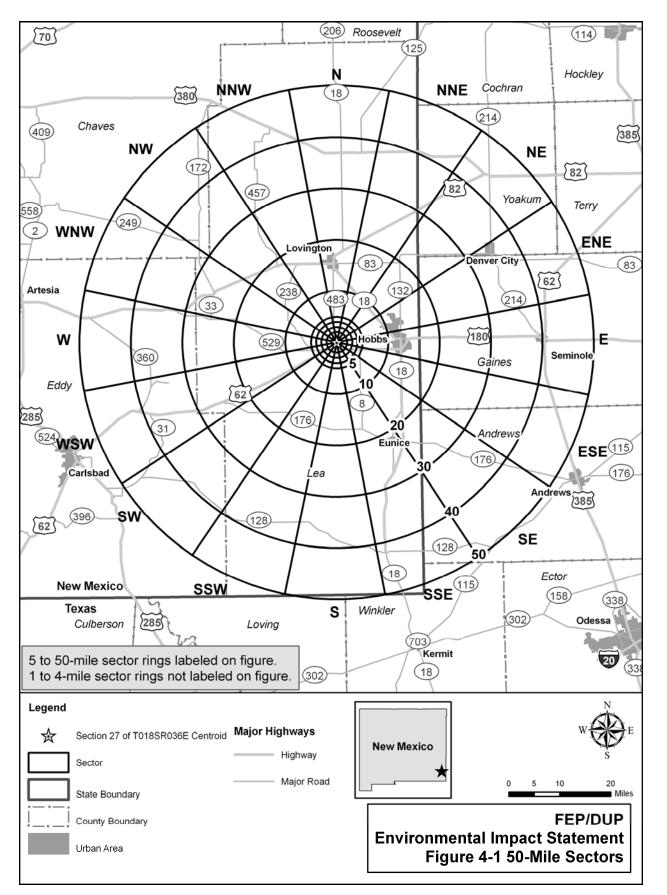


Table 4-26.	Collec	tive Dose	e Equival	ents to A	All Ages I	Collective Dose Equivalents to All Ages Population (person-Sv) (gas release pathways)	person-Sv)	(gas release	pathways)		
Vector	0-1 mi	1-2 mi	2-3 mi	3-4 mi	4-5 mi	5-10 mi	10-20mi	20-30 mi	30-40 mi	40-50 mi	Total
ш	0.00	0.00	0.00	0.00	0.00	00.0	1.82 x 10 <sup>-4</sup>	4.03 x 10 <sup>-6</sup>	9.53 x 10 <sup>-6</sup>	5.15 x 10 <sup>-6</sup>	2.01 x 10 <sup>-4</sup>
ENE	0.00	0.00	0.00	0.00	0.00	3.72 x 10 <sup>-5</sup>	4.08 x 10 <sup>-5</sup>	0.00	1.16 x 10 <sup>-5</sup>	4.77 x 10 <sup>-5</sup>	9.44 x 10 <sup>-5</sup>
NE	0.00	0.00	0.00	0.00	0.00	0.00	0.00	0.00	0.00	3.25 x 10 <sup>-6</sup>	3.25 x 10 <sup>-6</sup>
NNE	0.00	0.00	00.0	00.00	00.00	0.00	6.54 x 10 <sup>-6</sup>	00.0	0.00	0.00	6.54 x 10 <sup>-6</sup>
z	0.00	0.00	0.00	0.00	0.00	00.0	9.55 x 10 <sup>-5</sup>	3.56 x 10 <sup>-6</sup>	3.56 x 10 <sup>-6</sup>	0.00	1.03 x 10 <sup>-4</sup>
NNN	0.00	0.00	0.00	0.00	0.00	0.00	9.89 x 10 <sup>-6</sup>	0.00	0.00	0.00	9.89 x 10 <sup>-6</sup>
MN	0.00	0.00	0.00	0.00	00.00	0.00	0.00	0.00	0.00	0.00	0.00
MNM	0.00	0.00	0.00	00.0	0.00	0.00	0.00	0.00	0.00	0.00	0.00
M	0.00	0.00	0.00	00.0	0.00	0.00	0.00	0.00	0.00	0.00	0.00
MSW	0.00	0.00	0.00	0.00	0.00	0.00	0.00	0.00	0.00	0.00	0.00
SW	0.00	0.00	0.00	0.00	0.00	0.00	0.00	0.00	0.00	0.00	0.00
SSW	0.00	0.00	0.00	0.00	0.00	0.00	0.00	0.00	0.00	0.00	0.00
S	0.00	0.00	0.00	0.00	0.00	0.00	0.00	0.00	0.00	3.28 x 10 <sup>-6</sup>	3.28 x 10 <sup>-6</sup>
SSE	0.00	0.00	0.00	0.00	0.00	0.00	0.00	8.68 x 10 <sup>-6</sup>	0.00	0.00	8.68 x 10 <sup>-6</sup>
SE	0.00	0.00	0.00	0.00	0.00	0.00	0.00	0.00	0.00	0.00	0.00
ESE	0.00	0.00	0.00	0.00	0.00	0.00	4.43 x 10 <sup>-6</sup>	0.00	0.00	6.05 x 10 <sup>-7</sup>	5.03 x 10 <sup>-6</sup>
Ring	0.00	0.00	0.00	0.00	0.00	3.72 x 10 <sup>-5</sup>	3.39 x 10 <sup>-4</sup>	1.63 x 10 <sup>-5</sup>	2.47 x 10 <sup>-5</sup>	1.71 x 10 <sup>-5</sup>	4.34 x 10 <sup>-4</sup>
Cumulative	00.0	0.00	0.00	0.00	0.00	3.72 x 10 <sup>-5</sup>	3.76 x 10 <sup>-4</sup>	3.92 x 10 <sup>-4</sup>	$4.17 \times 10^{-4}$	4.34 x 10 <sup>-4</sup>	
	0110										

Source: IIFP, 2011a

0 N

Table 4-27.		stive Do	se Equiva	alents to	All Age	s Population	person-rer) ו	n) (gas relea:	Collective Dose Equivalents to All Ages Population (person-rem) (gas release pathways).		
Vector	0-1 mi	1-2 mi	2-3 mi	3-4 mi	4-5 mi	5-10 mi	10-20 mi	20-30 mi	30-40 mi	40-50 mi	Total
ш	0.00	0.00	00.00	0.00	0.00	0.00	0.0182	4.03 x 10 <sup>-4</sup>	9.53 x 10 <sup>-4</sup>	5.15 x 10 <sup>-4</sup>	0.0201
ENE	0.00	0.00	0.00	0.00	0.00	3.72 x 10 <sup>-3</sup>	4.08 x 10 <sup>-3</sup>	0.00	1.16 x 10 <sup>-3</sup>	4.77 x 10 <sup>-4</sup>	9.44 x 10 <sup>-3</sup>
NE	0.00	00.0	00.00	0.00	0.00	0.00	0.00	0.00	0.00	3.25 x 10 <sup>-4</sup>	3.25 x 10 <sup>-4</sup>
NNE	0.00	0.00	00.00	0.00	0.00	0.00	6.54 x 10 <sup>-4</sup>	0.00	0.00	0.00	6.54 x 10 <sup>-4</sup>
z	0.00	0.00	0.00	0.00	0.00	0.00	9.55 x 10 <sup>-3</sup>	3.56 x 10 <sup>-4</sup>	3.56 x 10 <sup>-4</sup>	0.00	0.0103
NNN	0.00	0.00	00.00	0.00	0.00	0.00	9.89 x 10 <sup>-4</sup>	0.00	0.00	0.00	9.89 x 10 <sup>-4</sup>
NN	0.00	0.00	0.00	0.00	0.00	0.00	0.00	0.00	0.00	0.00	0.00
WNW	0.00	0.00	00.00	0.00	0.00	0.00	0.00	0.00	0.00	0.00	0.00
N	0.00	0.00	00.0	0.00	0.00	0.00	0.00	0.00	0.00	0.00	0.00
MSW	0.00	0.00	0.00	0.00	0.00	0.00	0.00	0.00	0.00	0.00	0.00
SW	0.00	0.00	00.00	0.00	0.00	0.00	0.00	0.00	0.00	0.00	0.00
SSW	0.00	0.00	00.00	0.00	0.00	0.00	0.00	0.00	0.00	0.00	0.00
S	0.00	0.00	00.00	0.00	0.00	0.00	0.00	0.00	0.00	3.28 x 10 <sup>-4</sup>	3.28 x 10 <sup>-4</sup>
SSE	0.00	0.00	0.00	0.00	0.00	0.00	0.00	8.68 x 10 <sup>-4</sup>	0.00	0.00	8.68 x 10 <sup>-4</sup>
SE	0.00	0.00	0.00	0.00	0.00	0.00	0.00	0.00	0.00	0.00	0.00
ESE	0.00	0.00	00.00	0.00	0.00	0.00	4.43 x 10 <sup>-4</sup>	0.00	0.00	6.05 x 10 <sup>-7</sup>	5.03 x 10 <sup>-4</sup>
Ring	0.00	0.00	0.00	0.00	0.00	3.72 x 10 <sup>-3</sup>	0.0339	1.63 x 10 <sup>-3</sup>	2.47 x 10 <sup>-3</sup>	1.71 x 10 <sup>-3</sup>	0.0434
Cumulative	0.00	0.00	00.00	0.00	0.00	3.72 x 10 <sup>-3</sup>	0.0376	0.0376	0.0417	0.0434	
Source: IIFP, 2011a	2011a			-							

1 respectively. As shown on those tables, the total population dose would be  $4.34 \times 10^{-4}$  person-

2 Sv/yr (4.34 x  $10^{-2}$  person-rem/yr). Multiplying the total population dose by the Interagency

3 Steering Committee on Radiation Standards conversion factor of  $6 \times 10^{-4}$  LCFs per person-rem

4 (ISCORS, 2002), yields approximately 2.6 x 10<sup>-5</sup> LCFs expected in the 80-km (50-mi) population

5 for every for one year of operation of the IIFP facility. To put this population dose into 6 perspective, based on statistics, the proposed IIFP facility would need to operate for

perspective, based on statistics, the proposed IIFP facility would need to operate for
 approximately 38,400 years to produce 1 LCF in the 80-km (50-mi) population. Therefore, NRC

8 staff anticipates that radiological impacts to the 80-km (50-mi) population would be SMALL.

9 Workers at the IIFP plant would be subject to higher potential exposures than members of the

10 public because they would be involved directly with handling uranium cylinders, uranium

11 processes, and decontamination and maintenance of equipment. During routine operations,

12 workers at the plant potentially could be exposed to radiation from uranium via inhalation of

13 airborne particles and direct exposure to equipment and components containing uranic

14 materials. The radiation protection program at the IIFP facility would require routine radiation 15 surveys and air sampling to ensure that worker exposures are maintained ALARA. Exposure-

surveys and air sampling to ensure that worker exposures are maintained ALARA. Exposure
 monitoring techniques at the plant would include personal dosimeters worn by workers,

17 personnel breathing zone air sampling, and annual whole-body counting.

18 Potential doses to workers were estimated based on analyses conducted for similar DUF<sub>6</sub>

19 deconversion operations at the DOE Piketon (Portsmouth) Ohio and Paducah, Kentucky

20 facilities. For those facilities, the TEDE for workers was conservatively estimated to be about

21 0.75 mSv per year (75 mrem per year) for involved workers in the deconversion facility. The

average TEDE for workers at the cylinder yards was estimated to range from 4.3 mSv per year

23 (430 mrem per year) to 6.9 mSv per year (690 mrem per year) (DOE, 2004a; DOE, 2004b).

These doses would be well below the regulatory limit of 50 mSv (5 rem) codified in 10 CFR 25 20.1201.

26 Annual radiation exposure for an employee would be controlled, monitored, and maintained

27 ALARA through the Radiation Protection Program at the IIFP plant. The Radiation Protection

28 Program would comply with all applicable NRC requirements established in 10 CFR 20,

29 Subpart B. The radiation exposure of involved workers is estimated to be well within public

30 health standards and the NRC staff finds that radiological impacts to facility workers would be

31 SMALL. Section 4.1.2.9.2 discusses the potential impacts to workers associated with

32 radiological transportation.

# 33 Nonradiological Impacts

34 Routine nonradiological gaseous fluoride effluents from the plant are listed in Table 4-28. For 35 Phase 1 operations, approximately 52.7 kg/yr (116 lb/yr) of HF would be released from the IIFP process stacks. Additionally, approximately 64 kg (141 lb) of  $BF_3$  and 3.7 kg (8.2 lb) of  $SiF_4$ 36 would be released through the stack annually. Emissions of regulated air pollutants would 37 come predominately from the operating natural gas-fired boiler that would be used to provide 38 39 steam for the plant heating and autoclave feed systems (the facility would have two boilers for 40 redundancy, but only one would operate at any given time. Emission data estimated for the 41 boiler indicates that it would not emit more than 13.2 metric tons (14.5 tons) per year of any 42 regulated air pollutants. At 100 percent power, the boiler would emit 0.93 metric tons (1.03 tons) per year of CO, and 0.11 metric tons (0.12 tons) per year of NO<sub>x</sub>. IIFP would 43 determine if the boilers would require an air quality permit from the State of New Mexico 44

45 (IIFP, 2011a).

#### 1 Table 4-28. Estimated Annual Nonradiological Gaseous Fluoride Emissions

	Estimate	ed Releases
Emission	DUF <sub>6</sub> Dust Collector Stack	SiF₄ & BF₃ Dust Collector Stack
SiF <sub>4</sub>	N/A	3.7 kg/yr (8.19 lb/yr)
BF <sub>3</sub>	N/A	62.5 kg/yr (137.75 lb/yr)
HF	49.3 kg/yr (108.72 lb/yr)	0.3 kg/yr (0.77 lb/yr)
Source: IIFP, 2011a		

2 3

4 Nonradiological effluents would not exceed criteria in 40 CFR 50, 59, 60, 61, 122, 129, or 141

5 (IIFP, 2009a). The primary chemical hazard is HF. HF is a clear, colorless, corrosive, fuming

6 liquid with a very acrid odor. A release can form dense white vapor clouds. Both liquid and

7 vapor can cause severe burns to all parts of the body. Exposure to skin, eyes and inhalation or

8 ingestion can cause severe health consequences, including death.

9 The facility would not discharge any industrial effluents to natural surface waters or soil, and

10 there is no plant facility tie-in to a public waste water treatment facility. All effluents would be

11 contained on the IIFP site via collection tanks. No routine liquid effluent discharge is expected;

12 therefore, there would be no public impact.

The NRC staff finds that impacts from routine releases (Phase 1 operations) to the public wouldbe SMALL.

15 No worker exposures exceeding the OSHA Standards for Toxic and Hazardous Substances

16 (29 CFR 1910, Subpart Z) are anticipated (IIFP, 2011a). Additionally, handling of all chemicals

17 and wastes would be conducted in accordance with the site Environment, Health, and Safety

18 Program which would conform to 29 CFR 1910 OSHA standards and specify the use of

appropriate engineered controls, as well as personnel protective equipment, to minimize

20 potential chemical exposures (IIFP, 2011a).

In addition to the radiological hazards associated with uranium, workers may be potentially
 exposed to the chemical hazards associated with uranium. UF<sub>6</sub> is hygroscopic (moisture)

23 absorbing) and, in contact with water, would chemically breakdown into UO<sub>2</sub>F<sub>2</sub> and HF. When

released to the atmosphere, gaseous UF<sub>6</sub> combines with humidity to form a cloud of particulate

 $UO_2F_2$  and HF fumes. The reaction is very fast and is dependent on the availability of water

26 vapor. Consequently, an inhalation of UF<sub>6</sub> is typically an internal exposure to HF and UO<sub>2</sub>F<sub>2</sub>. In

27 addition to the radiation dose, a worker would be subjected to two other primary toxic effects:

the uranium in the uranyl complex acts as a heavy metal poison that can affect the kidneys, and

29 the HF can cause acid burns to the skin and lungs if concentrated. Because of low specific

activity values, the radiotoxicity of  $UF_6$  and its products are smaller than their chemical toxicity (IIFP, 2011a).

32 Because of the containment systems for gasses used or created in the plant process, and the 33 personal protective equipment that would be used in areas where exposure could occur, worker 1 exposure to in-plant gaseous releases would be minimal, and no exposures exceeding

2 29 CFR 1910, Subpart Z are anticipated (IIFP, 2009a). Laboratory and maintenance operations

involving hazardous gaseous or respirable effluents would be conducted with ventilation control 3

4 (i.e., fume hoods, local exhaust, or similar) and with the use of respiratory protection, as

5 required. All regulated gaseous effluents would be below regulatory limits as specified by the

New Mexico Air Quality Bureau (IIFP, 2011a). The NRC staff finds that impacts from routine 6 7

releases within the facility (Phase 1 operations) to workers would be SMALL.

8 The proposed action involves a major industrial activity with the potential to cause temporary

9 injuries, long-term injuries and/or disabilities, and even fatalities to workers. Common

occupational accidents at facilities similar to the proposed IIFP plant typically involve hand and 10

finger injuries, tripping accidents, minor burns and impacts due to striking objects or falling 11

12 objects. To estimate the number of potential fatal and nonfatal occupational injuries from operation of the proposed IIFP facility, data on fatal and nonfatal occupational injuries per 13

14 worker per year were collected from the U.S. Department of Labor's Bureau of Labor Statistics.

15 Nonfatal and fatal occupational injury rates for the manufacturing industry were used to

16 calculate the estimated fatal and nonfatal injuries associated with operation of the proposed IIFP

17 facility. As shown in Table 4-29, less than four nonfatal injuries and less than one fatality are

expected annually during operation of the proposed IIFP facility. The NRC staff finds that the 18

19 impacts to human health from occupational injuries during operation would be SMALL.

#### 20 Table 4-29. Annual Nonfatal and Fatal Occupational Injuries Projected for Operation of the IIFP Facility 21

Category	Injury Rate	Expected Occurrences
Nonfatal Injuries	2.3 per 100 workers <sup>a</sup>	3.2
Fatal Injuries	2.2 per 100,000 workers <sup>b</sup>	less than 1 (3.1 x 10 <sup>-3</sup> )

The expected nonfatal injury rate (total recordable cases) is from BLS (2010a).

b The fatal injury rate is from BLS (2010b).

22 23 24 <sup>c</sup> Expected occurrences are based on 140 workers during Phase 1 operations.

25

26 Worker health and safety at the proposed IIFP facility would be protected by its Chemical Safety

Program, the Radiation Protection Program, and the Industrial Safety Program. These 27

28 programs would comply with applicable State, NRC (10 CFR 20), and OSHA (29 CFR 1910)

29 requirements. Work environments that present the potential for exposure to chemical,

30 biological, or physical agents (e.g., radiation, noise, heat/cold, vibration) would be evaluated.

31 and appropriate safety controls would be implemented and/or safety equipment would be

32 assigned to workers. Personal protective equipment requirements would be based on the

33 nature of the work and chemical and/or radiological hazards present and would be a key

34 component to minimizing exposure to chemical and radiological agents. Exposure monitoring

35 would be conducted on radiation workers to evaluate their personal exposure; if personal

36 monitoring is not feasible, work area monitoring would be used to represent personal exposure.

37 The NRC staff finds that the impacts to human health from occupational injuries during

38 operation would be SMALL.

#### 39 4.1.2.12 Waste Management Impacts

40 Waste generation during facility operation would be minimized through reduction, reuse, and

41 recycling, as applicable to specific waste streams. The proposed IIFP facility would incorporate

42 waste minimization systems in its operational procedures and design with the goal of conserving

- 1 materials, recycling important compounds, and preventing the spread of contamination. Good
- 2 work practices would be used to collect and sort the wastes generated during operation for
- 3 recycling or disposal (e.g., using designated roll-off containers and collection areas for different
- 4 types of wastes) (IIFP, 2011a).
- 5 There would be no permanent onsite disposal of any waste; only temporary storage. Wastes
- 6 generated at the proposed IIFP facility would be disposed of at licensed facilities designed to
- 7 accept the various waste types. The management of stormwater and wastewater at the
- 8 proposed IIFP facility is discussed in Section 4.1.2.6.
- 9 Solid waste, including sanitary waste, miscellaneous trash, vehicle air filters, empty cutting oil
- 10 cans, miscellaneous scrap metal, and paper would be shipped offsite for recycling or
- 11 minimization, if appropriate, or transported offsite to an approved local landfill (IIFP, 2011a).
- 12 The radioactive DUO<sub>2</sub> waste from the deconversion process would be shipped to an offsite LLW
- 13 disposal facility licensed to accept DUO<sub>2</sub>. Other LLW, including dust collector bags, ion
- 14 exchange resin, crushed contaminated drums, contaminated trash, contaminated coke, and
- 15 carbon trap material, would be collected in labeled containers in each Restricted Area and
- 16 transferred to the Radioactive Waste Storage Area for inspection. Waste would be volume-
- 17 reduced, if appropriate, and disposed of at a licensed LLW disposal facility.
- 18 Hazardous wastes and some mixed wastes would be collected at the point of generation in
- 19 approved containers, transferred to the onsite Waste Storage Area, inspected, classified, and
- shipped by a licensed transporter to a hazardous waste treatment or disposal facility. The
- 21 majority of the projected hazardous waste is the potential waste CaF<sub>2</sub>. As described in
- Section 2.1.6.4.2, the KOH regeneration process results in  $CaF_2$  that would be packaged and
- stored for sale. If a market for this material is not identified, the  $CaF_2$  would be sent to a
- 24 licensed hazardous waste disposal facility. Any mixed waste would be treated in its original
- collection container prior to shipment for offsite disposal, or shipped directly to a mixed waste
- 26 processor (IIFP, 2011a).
- Tables 4-30, 4-31, and 4-32 provide information on the types and estimated annual quantities of
  solid, hazardous, and LLW, respectively, generated from Phase 1 operations at the proposed
  IIFP facility.
- 30 As described in Section 4.1.1.12, nonhazardous solid wastes from the proposed IIFP facility
- 31 would likely be transported to the Lea County landfill for disposal. The Lea County landfill
- 32 receives approximately 82,500 tons of solid waste annually (NMED, 2009). Nonhazardous,
- industrial waste generated from operation of the proposed facility (up to 46 tons per year as
- 34 shown in Table 4-30) would result in an increase of approximately 0.06 percent in the waste that
- 35 the Lea County Landfill receives annually from all other sources. The NRC staff finds that this
- 36 quantity of nonhazardous waste material would result in SMALL impacts that could be managed
- 37 effectively.
- 38 Hazardous wastes would be packaged and shipped offsite to licensed hazardous waste
- 39 treatment and disposal facilities in accordance with Federal and State regulations (IIFP, 2011a).
- 40 Table 4-31 shows that the quantity of hazardous waste generated by operations could be as
- 41 much as 154 tons per year if a market for the CaF<sub>2</sub> cannot be identified. The projected annual
- 42 hazardous waste generation would likely classify the proposed IIFP facility as large quantity
- 43 generator (over 1,000 kg/mo [2,200 lb/mo]). As discussed in Section 4.1.1.12, hazardous waste
- 44 generators in New Mexico produced 1,078,672 tons of hazardous waste in 2009 (EPA, 2010b).

1 The maximum IIFP generation rate would result in an increase of less than 0.02 percent in the

2 hazardous waste generated annually in the State of New Mexico. Therefore, the NRC staff

3 finds that the quantity of operations hazardous waste material would result in SMALL impacts

4 that could be managed effectively.

#### 5 Table 4-30. Solid Waste Generation – Operations

Estimated Annual Amount
45 – 90 kg
(100 – 200 lbs)
140 – 230 kg
(300– 500 lbs)
27,000 – 41,000 kg
(60,000 – 90,000 lbs)
90 – 180 kg
(200 – 400 lbs)
23 – 90 kg
(50 – 200 lbs)
27,500 – 41,400 kg
(60,650 – 91,300 lbs)

6 7

#### Source: IIFP, 2011a

#### 7 8

#### Table 4-31. Hazardous Waste Generation – Operations

Material	Estimated Annual Amount
Aerosol cans, paints cans, bulbs	450 – 1400 kg (1,000 – 3,000 lbs)
CaF <sub>2</sub> <sup>a</sup>	90,000 – 136,000 kg (200,000 – 300,000 lbs)
Lab chemicals	90 – 180 kg (200 – 400 lbs)
Oil sorbent	900 – 2,300 kg (2,000 – 5,000 lbs)
Total <sup>a</sup>	92,000 – 140,000 kg (203,200 – 308,400 lbs)

9 Source: IIFP, 2011a 10 <sup>a</sup> Includes CaF<sub>2</sub> that v

<sup>a</sup> Includes CaF<sub>2</sub> that would not be waste if sold.

## 12 **Table 4-32.** Low Level Radioactive Waste Generation – Operations

Material	Estimated Annual Amount
Activated alumina	900 – 1,800 kg
	(2,000 – 4,000 lbs)
Air ventilation filters	23 – 45 kg
	(50 – 100 lbs)
Carbon	11,000 – 14,000 kg
	(25,000 – 30,000 lbs)
DUF₄ clinkers	2,300 – 4,500 kg
	(5,000 – 10,000 lbs)
Coke	3,600 – 5,400 kg
	(8,000 – 12,000 lbs)

13

<sup>11</sup> 

Material	Estimated Annual Amount
Crushed drums	450 – 1,400 kg
	(1,000 – 3,000 lbs)
Dust collector bags	230 – 1,400 kg
	(500 – 3,000 lbs)
Ion exchange resin	450 – 900 kg
	(1,000 – 2,000 lbs)
Oxide for burial (plus drums)	1,270,000 – 2,800,000 kg
	(2,800,000 – 6,200,000 lbs)
Radioactive waste trash	16,000 – 25,000 kg
	(35,000 – 55,000 lbs)
Scrap metal	1,800 – 3,600 kg
	(4,000 – 8,000 lbs)
Sintered metal tubes	450 – 900 kg
	(1,000 – 2,000 lbs)
Sodium fluoride	900 – 1,800 kg
	(2,000 – 4,000 lbs)
Spent blasting sand	45 – 90 kg
	(100 – 200 lbs)
Wood trash (pallets)	450 – 1,800 kg
	(1,000 – 4,000 lbs)
Total	1,309,000 – 2,875,000 kg
	(2,885,650 – 6,337,300 lbs)

1	Table 4-32.	Low Level Radioactive Waste Generation – Operations (Continued)
		Een Eerer Rudiedenre Maste Generation - Operations (Gentinaed)

2 3 Source: IIFP, 2011a

4 Depleted uranium is classified as Class A low level waste; however, a specific disposal site may 5 place additional limits on concentration, volume or waste form. Disposal options, including 6 waste form, would be determined after licensing and may change over the operating life of the 7 facility; however, licensed LLW disposal facilities, including the U.S. Ecology site in Richland, 8 Washington; Energy Solutions site in Clive, Utah, DOE's site in Area 5 of the Nevada National 9 Security Site (formerly known as the Nevada Test Site), and the WCS facility in Andrews, Texas 10 are potentially viable options, provided regulatory and contractual conditions can be satisfied. The U.S. Ecology facility is in the Pacific Northwest Compact, which has an agreement with 11 12 Rocky Mountain Compact, of which New Mexico is a member, to dispose of waste but the U.S. Ecology facility would need a revision in the allowable total uranium inventory. Energy Solutions 13 14 accepts shipments from all states. Shipment to the Nevada National Security Site would require DOE to accept possession of the LLW (consistent with Section 13 of the USEC Privatization Act 15 16 of 1996).

17 The WCS facility is 42 km (26 mi) southeast of the proposed site but is currently limited to waste 18 from the Texas Compact and therefore, would have to establish approval mechanisms for out-19 of-compact waste to be disposed. Furthermore, the Rocky Mountain Compact would have to

20 approve shipment outside the compact. The analysis in this draft EIS is not intended to support

21 selection of the LLW disposal facility for the DUO<sub>2</sub>.

22 Decisions regarding the disposal location for DUO<sub>2</sub> and other LLW would be made based on

23 economic and other considerations. For analysis purposes, the radioactive wastes were

assumed to be shipped to the Energy Solutions site in Clive, Utah. As shown in Table 4-32, up

to 3,170 tons per year of LLW could be sent for disposal. Most of the LLW generated

1 (approximately 97 percent) would be the  $DUO_2$  produced by the deconversion process. The 2 DUO<sub>2</sub> and other LLW generated would be Class A waste (IIFP, 2009a). The projected 3 quantities of DUO<sub>2</sub> and other Class A LLW generated by the proposed IIFP facility operations 4 would have little effect on the available disposal capacity for such material. The projected 5 volume of DUO<sub>2</sub> waste (up to 6,200 55-gal drums or 1,300  $m^3/yr$ ) represents approximately 0.04 percent of the 3.1 million  $m^3$  disposal volume of the Class A cell at the Clive facility (DOE, 6 7 2000). The Clive facility accepts most of the United States' Class A waste and is estimated to 8 have capacity to accept this waste at current volume levels for more than 20 years (GAO, 9 2004). The NRC staff finds that the potential impact of proposed IIFP facility operations on LLW 10 disposal capacity would be SMALL.

#### 11 4.1.2.13 Impacts of Postulated Accidents

12 4.1.2.13.1 Facility Accidents

13 The operation of the proposed IIFP facility would 14 involve risks to workers, the public, and the environment from potential accidents. The facility 15 16 would be licensed under 10 CFR 40, Domestic 17 Licensing of Source Material, and would also be subject 18 to consideration of 10 CFR 70, Subpart H, Additional 19 Requirements for Certain Licensees Authorized to 20 Possess a Critical Mass of Special Nuclear Material, as 21 part of the licensing basis for the application review of 22 certain new source material facilities as an interim 23 measure pending the completion of 10 CFR 40 24 rulemaking. NRC regulation 10 CFR 70 requires that 25 each applicant or licensee evaluate, in an Integrated Safety Analysis (ISA), its compliance with certain 26 27 performance requirements. As part of the safety 28 review, the NRC staff would conduct a confirmatory 29 analysis, which independently evaluates the 30 consequences of potential accidents identified in IIFP's ISA plans. The accidents evaluated are a 31 32 representative selection of the types of accidents that 33 are possible at the proposed facility. 34 The analytical methods used in the NRC staff's 35 consequence assessment are based on NRC guidance 36 for analysis of nuclear fuel-cycle facility accidents 37 (NRC, 1990; NRC, 1991; NRC, 1998) and regulatory

38 guidance cited by IIFP (EPA, 1999). The consequence
 39 assessment considered the available information

40 regarding the facility prior to final design. The NRC

41 staff analyzed accidents involving the release of HF,

42 the primary chemical hazard at the facility. HF is a

43 clear, colorless, corrosive, fuming liquid. In high

44 concentrations, a release could form dense white vapor

45 clouds. HF releases pose a chemical risk to workers,

- the public, and the environment. Both direct releases
- 47 of HF and releases from a byproduct reaction involving

#### Acute Exposure Guideline Levels (AEGLs)

AEGLs represent threshold exposure limits for the general public and are applicable to five emergency exposure periods (10 minutes, 30 minutes, 1 hour, 4 hours, and 8 hours) and are distinguished by varying degrees of severity of toxic effects. It is believed that the recommended exposure levels are applicable to the general population including infants and children, and other individuals who may be susceptible. The three AEGLs have been defined as follows:

**AEGL-1** is the airborne concentration of a substance, expressed as parts per million or milligrams per cubic meter (ppm or mg/m<sup>3</sup>) above which it is estimated that the general population, including susceptible individuals, could experience notable discomfort, irritation, or certain asymptomatic nonsensory effects. However, the effects are not disabling and are transient and reversible upon cessation of exposure.

**AEGL-2** is the airborne concentration (expressed as ppm or mg/m<sup>3</sup>) of a substance above which it is estimated that the general population, including susceptible individuals, could experience irreversible or other serious, long-lasting adverse health effects or an impaired ability to escape.

**AEGL-3** is the airborne concentration (expressed as ppm or mg/m<sup>3</sup>) of a substance above which it is estimated that the general population, including susceptible individuals, could experience life-threatening health effects or death.

- 1 other fluoride species ( $DUF_6$ ,  $DUF_4$ ,  $SiF_4$  and  $BF_3$ ) could pose accident risks. NRC staff also
- 2 evaluated accidents involving radioactive materials (depleted uranium bound with fluoride
- 3 and/or oxide) for radiation and chemical (heavy metal toxicity) impacts.

## 4 4.1.2.13.1.1 Accidents Considered

- 5 A number of potential accidents could occur at the proposed facility. The NRC staff selected,
- 6 for detailed evaluation, a subset of the potential accident scenarios that is intended to
- 7 encompass the range of possible accidents. The accident sequences the staff selected vary in
- 8 severity from high- to low-consequence events, and include accidents initiated by natural
- 9 phenomena (seismic event), operator error, and equipment failure.
- 10 The accident scenarios evaluated were as follows:
- Seismic event causing multiple process containment failures: This scenario would occur across multiple processes. The staff evaluation of acute effects was limited to cylinder breaches in the cylinder storage area which IIFP identified as resulting in high consequences. The staff evaluation of collective effects utilized an estimate of the total facility source term.
- Liquid DUF<sub>6</sub> cylinder drop: This scenario would include a breach and release of liquid DUF<sub>6</sub>.
- SiF<sub>4</sub> release: This scenario could be caused by over-pressurization of a nitrogen loop with secondary cold trap breach.
- UF<sub>4</sub> collection drum spill.
- UF<sub>4</sub> vacuum transfer line rupture: This scenario would occur outside of the building.

IIFP's ISA attributes "likelihood categories" (highly unlikely, unlikely, or not unlikely) to each accident sequence. The staff's analysis described in this section does not include an estimate of the probability of occurrence of accidents, which, in combination with consequences, would reflect the overall risk from an accident. Instead, analyzed accidents are assumed to occur and consequences of each accident reported.

27 4.1.2.13.1.2 Accident Consequences

28 The performance requirements in 10 CFR 70, Subpart H, define acceptable levels of risk of 29 accidents at nuclear fuel cycle facilities such as the proposed facility. The regulations in 30 Subpart H require that IIFP reduce the risks of credible high-consequence and intermediateconsequence events, with all nuclear processes being subcritical. Table 4-33 defines the 31 32 accident consequence categories used for the accident analysis. Table 4-34 defines exposure 33 thresholds, by receptor and for intermediate- and high- consequence accidents, for each chemical species analyzed, as interpreted by IIFP. Subcritical conditions are assured because 34 35 the facility would work exclusively with depleted uranium materials, and the incoming materials 36 would be assayed to ensure this condition.

- The staff evaluated the consequences of the selected accidents against the threshold values fora facility worker, a site worker 100 m (328 ft) from the release point, an individual at the site
- boundary, and the environment at the site boundary. Table 4-35 summarizes these results.
- 40

lable 4-35. Accid	lable 4-33. Accident Consequence Categories		
Category	Workers	Off-Site Public	Environment
Category 3	<ul> <li>Individual Radiation Dose ≥100 rem</li> </ul>	<ul> <li>Individual Radiation Dose ≥25 rem</li> </ul>	
High Consequences	<ul> <li>Individual Chemical Dose = endanger</li> </ul>	<ul> <li>Chemical Dose = long-lasting health</li> </ul>	
	life (> than AEGL-3, 10 min exposure)	effects (> AEGL-2, 30 min exposure)	
	<ul> <li>75 mg soluble uranium intake</li> </ul>	<ul> <li>30 mg soluble uranium intake</li> </ul>	
Category 2	<ul> <li>Individual Radiation Dose &gt;25 rem</li> </ul>	<ul> <li>Individual Radiation Dose ≥5 rem</li> </ul>	Radiological release
Intermediate	<ul> <li>Individual Chemical Dose = long-lasting</li> </ul>	<ul> <li>Chemical Dose = mild transient health</li> </ul>	>5000 times values in
Consequences	health effects (>AEGL-2 but <aegl-3,< td=""><td>effects (&gt;AEGL-1 but <aegl-2, 30="" min<="" td=""><td>Table 2 of 10 CFR 20</td></aegl-2,></td></aegl-3,<>	effects (>AEGL-1 but <aegl-2, 30="" min<="" td=""><td>Table 2 of 10 CFR 20</td></aegl-2,>	Table 2 of 10 CFR 20
	10 min exposure)	exposure)	
Category 1	Accidents of lower radiological and	Accidents of lower radiological and chemical	Radiological releases
Low Consequences	chemical exposures than Category 2	exposures than Category 2	lower than Category 2
Source HEP 2009h			

Accident Consequence Categories **Table 4-33**.

~

Source: IIFP, 2009b 2

# **Chemical Consequence Exposure Thresholds** Table 4-34. ო

	-	Intermediate Consequences	sedneuces	10		High Consequences	equences	
·	Worker	Worker Exposure	Public	Public Exposure	Worker	Worker Exposure	Public	Public Exposure
<u>.</u>	Level of	Concentration,	Level of	Concentration,	Level of	Concentration,	Level of	Concentration,
Chemical	Concern	mg/m³	Concern	mg/m³	Concern	mg/m³	Concern	mg/m³
Hydrogen fluoride	AEGL-2	77.8	AEGL-1	0.82	AEGL-3	139	AEGL-2	28
(HF)	10 min		30 min		10 min		30 min	
Silicon tetrafluoride	AEGL-2	20	AEGL-1		AEGL-3	0	AEGL-2	01
(SiF <sub>4</sub> )	10 min	17	30 min	0.41	10 min	0	30 min	0
Boron trifluoride (BF <sub>3</sub> )	AEGL-2	77	AEGL-1	2 E	AEGL-3	077	AEGL-2	77
	10 min	+	30 min	C.2	10 min	0+-	30 min	4
Uranium hexafluoride	AEGL-2	36	AEGL-1	36	AEGL-3	216	AEGL-2	10
(UF <sub>6</sub> )	10 min	07	30 min	0.0	10 min	710	30 min	2
Uranyl fluoride	AEGL-2	00	AEGL-1	30	AEGL-3	310	AEGL-2	0
$(UO_2F_2)$	10 min	07	30 min	0.0	10 min	210	30 min	13
Uranium tetrafluoride	AEGL-2	00	AEGL-1	36	AEGL-3	316	AEGL-2	01
(UF <sub>4</sub> )	10 min	07	30 min	0.0	10 min	210	30 min	13
Uranium dioxide	ERPG-2	201	ERPG-1	0 68	ERPG-3	180	ERPG-2	37
(UO <sub>2</sub> )	10 min	107	30 min	0.00	10 min	001	30 min	77
4 Source: IIFP, 2009b				-		•		

ERPG = Emergency Response Planning Guideline – Concentration values established by the American Industrial Hygiene Association that meet certain human response criteria similar to those for Acute exposure guideline levels (AEGLs).

Table 4-55.	Summary of AC					,
Receptor	Parameter	Worst Case DUF <sub>6</sub> Release	Seismic event causing multiple process containment failures	Fluorine Compounds Release	UF₄ Spill	Transfer Line Rupture
	HF concentration (mg/m <sup>3</sup> )	1.34 x 10 <sup>6</sup>		56.5		
	UO <sub>2</sub> F <sub>2</sub> concentration (mg/m <sup>3</sup> )	5.14 x 10 <sup>6</sup>				
Worker (inside room,	Soluble U intake (mg)	7.94 x 10 <sup>5</sup>				
10 min	Dose (rem)	686			0.052	
exposure)	SiF <sub>4</sub> concentration (mg/m <sup>3</sup> )			73.5		
	UF <sub>4</sub> concentration (mg/m <sup>3</sup> )				121	
	HF concentration (mg/m <sup>3</sup> )	1.64 x 10 <sup>4</sup>	47.3	0.452		
Worker (outside building, 10 min exposure)	UO <sub>2</sub> F <sub>2</sub> concentration (mg/m <sup>3</sup> )	6.05 x 10 <sup>4</sup>	179			
	Soluble U intake (mg)	9,340	27.6			
	Dose (rem)	8.07	0.02		$4.05_{4} \times 10^{-1}$	3.48 x 10 <sup>-4</sup>
	SiF <sub>4</sub> concentration (mg/m <sup>3</sup> )			0.588		
	UF <sub>4</sub> concentration (mg/m <sup>3</sup> )				0.953	0.817
	HF concentration (mg/m <sup>3</sup> )	7,800	15.7	0.367		
Public (at Site	UO <sub>2</sub> F <sub>2</sub> concentration (mg/m <sup>3</sup> )	2.93 x 10 <sup>4</sup>	59.4			
	Soluble U intake (mg)	1.36 x 10 <sup>4</sup>	27.4			
Boundary, 30 min	Dose (rem)	11.7	0.02		0.0017	3.45 x 10 <sup>-4</sup>
exposure)	SiF <sub>4</sub> concentration (mg/m <sup>3</sup> )			0.478		
	UF₄ concentration (mg/m³)				1.33	0.27

1 Table 4-35. Summary of Accident Analysis Results

Receptor	Parameter	Worst Case DUF <sub>6</sub> Release	Seismic event causing multiple process containment failures	Fluorine Compounds Release	UF₄ Spill	Transfer Line Rupture
Environment (at Site Boundary, 24 hr avg)	Activity Concentration (uCi/mL)	2.7 2 x 10 <sup>-7</sup>	4.96 x 10 <sup>-10</sup>		6.67 x 10 <sup>-</sup>	2.17 x 10 <sup>-12</sup>
Public collective	Dose (person- rem)	16.1	135		0.00317	0.00192
exposure	LCF	0.00351	0.0297		2.63 x 10 <sup>-6</sup>	1.59 x 10 <sup>-6</sup>

#### 1 Table 4-35. Summary of Accident Analysis Results (Continued)

2 3 4

Note: Not all accident sequences resulted in datum for the categories listed in this table. This could be because the sequence was postulated to occur outside of a building or did not involve all the chemicals or radioactive materials listed.

5 The most significant accident consequences are those associated with the release of liquefied

6  $UF_6$  caused by rupturing a cylinder. The facility emergency plan addresses this type of event,

7 as well as all other lower-risk, high- and intermediate-consequence events. IIFP would reduce

8 the likelihood of this type of event by requiring a robust cylinder design that maintains its

9 integrity during credible drops, shocks, collisions, and thermal events, and an interlock on the

10 autoclave which would prevent the removal of liquid or partially full cylinders during heating/feed

11 cycles. The NRC staff concludes that through the combination of plant design, passive and

12 active engineered controls, and administrative controls, accidents at the facility would pose an

13 acceptably SMALL risk to workers, the environment, and the public.

14 NRC regulations and IIFP's operating procedures for the proposed facility would be designed to

15 ensure that the high and intermediate accident scenarios would be highly unlikely and unlikely,

16 respectively. The combination of responses by Items Relied on for Safety, which mitigate or

17 prevent emergency conditions, and the implementation of emergency procedures and protective

18 actions in accordance with the facility emergency plan would limit the consequences and reduce

19 the likelihood of accidents that could otherwise extend beyond the proposed facility site and

20 property boundaries.

21 4.1.2.13.2 Transportation Accidents

22 Operation of the IIFP facility would require shipment of full DUF<sub>6</sub> cylinders from commercial

23 enrichment facilities, empty DUF<sub>6</sub> cylinders back to the commercial enrichment facilities, DUO<sub>2</sub>

to waste disposal facilities, and other process and miscellaneous LLW to waste disposal

facilities. Section 4.1.2.9.2 describes these shipments, which are summarized here in

26 Table 4-36.

27 NRC staff used the TRAGIS (Johnson and Michelhaugh, 2003) transportation routing computer

28 modeling code and the RADTRAN5 (Neuhauser and Kanipe, 2003) transportation risk

assessment computer modeling code to calculate the radiological transportation dose-risk to the

30 exposed population along the transportation route. Dose-risk is the product of dose and

31 probability for small segments along the route and summed over the entire route. Accident

32 frequencies were taken from Saricks and Tompkins (1999). Severity fractions and

33 package/contents response characteristics were taken from NUREG-0170 (NRC, 1977).

- 1 Results of that analysis are provided in Table 4-37, with more details on the analysis provided in
- 2 Appendix E. LCF risk is the product of dose-risk times the Interagency Steering Committee on
- 3 Radiation Standards conversion factor of 6 x  $10^{-4}$  LCFs per person-rem (ISCORS, 2002).

Description	Origin	Destination	Number of Shipments	Packaging
Full DUF <sub>6</sub> cylinders	URENCO USA	IIFP	293	1 cylinder per truck
Full DUF <sub>6</sub> cylinders	GLE	IIFP	293	1 cylinder per truck
Full DUF <sub>6</sub> cylinders from AREVA Eagle Rock	Eagle Rock	IIFP	293	1 cylinder per truck
Empty DUF <sub>6</sub> cylinders	IIFP	URENCO USA	293	1 cylinder per truck
Empty DUF <sub>6</sub> cylinders	IIFP	GLE	293	1 cylinder per truck
Empty DUF <sub>6</sub> cylinders	IIFP	Eagle Rock	293	1 cylinder per truck
DUO <sub>2</sub>	lifp	Energy <i>Solutions</i> , Clive Facility	155	55-gal drums, 40 per truck
DUO <sub>2</sub>	lifp	Waste Control Specialists	155	55-gal drums, 40 per truck
Miscellaneous LLW	lifp	Energy <i>Solutions</i> , Clive Facility	31	55-gal drums, 40 per truck
Miscellaneous LLW	lifp	Waste Control Specialists	31	55-gal drums, 40 per truck
Source: IIFP, 2011a	•		•	

#### 4 Table 4-36. Summary of Annual Radiological Transportation Shipments

5 6

#### 7 Table 4-37. Annual Accident Dose-Risk and LCF-Risk from Radiological Transportation

		_	_
Description	Dose-Risk (person-Sv)	Dose-Risk (person-rem)	LCF Risk
Full DUF <sub>6</sub> cylinders from URENCO USA	4.0 x 10 <sup>-5</sup>	0.0040	2.4 x 10 <sup>-6</sup>
Full DUF <sub>6</sub> cylinders from GLE Facility	0.14	14	0.0081
Full DUF <sub>6</sub> cylinders from AREVA Eagle Rock	0.10	10	0.0060
Empty DUF <sub>6</sub> cylinders to URENCO USA	1.5 x 10 <sup>-7</sup>	1.5 x 10 <sup>-5</sup>	8.7 x 10 <sup>-9</sup>
Empty DUF <sub>6</sub> cylinders to GLE Facility	4.9 x 10 <sup>-4</sup>	0.049	2.9 x 10 <sup>-5</sup>
Empty DUF <sub>6</sub> cylinders to AREVA Eagle Rock	3.7 x 10 <sup>-4</sup>	0.037	2.2 x 10 <sup>-5</sup>
DUO <sub>2</sub> to Energy Solutions, Clive	0.10	10	0.0063
DUO <sub>2</sub> to Waste Control Specialists	3.9 x 10 <sup>-5</sup>	0.0039	2.3 x 10 <sup>-6</sup>
Miscellaneous LLW to Energy Solutions, Clive	5.5 x 10 <sup>-5</sup>	0.0055 E	3.3 x 10 <sup>-6</sup>
Miscellaneous LLW to Waste Control Specialists	2.0 x 10 <sup>-8</sup>	2.0 x 10 <sup>-6</sup>	1.2 x 10 <sup>-9</sup>
Source: See Appendix E	•	•	

8 9

10 Assuming a scenario in which  $DUF_6$  is shipped from the enrichment facility and the  $DUO_2$  waste

11 is shipped to the waste disposal facility as the greatest transportation risks, one arrives at

12 0.24 person-sievert (24 person-rem) of accident risk annually. This is for receipt and return of

13 cylinders to the GLE facility in Wilmington, North Carolina and disposal of low-level waste at

1 Energy Solutions Clive, Utah facility. The equivalent number of latent cancer fatalities is 2 0.014 LCF.

According to the Centers for Disease Control and Prevention (CDC, 2010), there were 178.4 cancer deaths per 100,000 people in 2007 with a probability of occurrence of 100 percent. Given the high rate of cancer fatalities in the U.S. from all causes, the addition of 0.014 LCF from the risk of a radiological transportation accident from the proposed facility is considered by the NRC staff to be a SMALL impact. While mitigation measures are not required, IIFP would be required by NRC and DOT regulations to package and manage the transported waste to minimize the probability of accidental release of radioactive material.

## 10 **4.1.3 Decommissioning Impacts**

This section summarizes the potential environmental impacts of the decommissioning of the proposed IIFP facility. Decommissioning as described in Chapter 10 of the License Application (IIFP, 2009a), would involve the decontamination of equipment and buildings and the removal and disposal of all operating fuel-cycle facility equipment. Decommissioning would be funded in accordance with a decommissioning funding plan for the proposed IIFP facility, which will be prepared by IIFP in accordance with 10 CFR 70.25(a) and NUREG-1757 (NRC, 2006).

A complete description of the actions to be taken to decommission the proposed IIFP facility at
 the expiration of the plant's NRC license period (if the license is granted) cannot be provided at

this time. In accordance with 10 CFR 70.38, IIFP must prepare and submit a decommissioning plan (different from the decommissioning funding plan) to the NRC for review and comment at

21 least 12 months prior to the expiration of the proposed facility's NRC license. IIFP would submit

a final decommissioning plan to the NRC for review prior to the start of decommissioning. This

23 plan would include more detail than is available at this time. All decommissioning activities

would comply with the applicable Federal, State, and local regulations in effect at the time of the

- 25 decontamination and decommissioning activities.
- 26 It is reasonable to expect that decommissioning would occur over the course of three years and

that it would be expected to employ 40 workers for the three-year period (IIFP, 2009a).

28 Two possibilities exist for decommissioning the facility. One is to leave the structures and most

29 (non-uranium-processing) support equipment in place after they are decontaminated to

appropriate (unrestricted release) levels, in accordance with 10 CFR 20, for ultimate use by

another industrial tenant or owner. The second is to decontaminate and raze the entire facility,

32 restoring the site to its current use as open range land (e.g., grazing and wildlife habitat). The

final disposition of the property would be determined at the time of decommissioning. The ER
 assumes that "...decommissioning...will involve the removal of the internal equipment, utilities,

35 and products from the building(s); however the physical structure, associated foundations,

36 access roads, and utility lines will likely remain intact," (IIFP, 2009a). Therefore, this section

37 evaluates leaving structures for industrial re-use as the likely decommissioning option.

38 Decontamination and decommissioning of the proposed facility is described in Section 2.1.7.

39 Regardless of the end use of the facility, decommissioning would begin with the

40 decontamination and removal of uranium-processing equipment and other materials to be

shipped offsite for licensed disposal. The number of daily truck shipments is anticipated to be

42 similar to the average daily shipments during operations, and the total number of shipments

43 would depend upon the volume of demolition debris and materials packaged for disposal.

44 Radioactively-contaminated equipment and materials would be disposed of by shipping them to

- 1 a licensed treatment or disposal facility in compliance with applicable NRC and DOT
- 2 requirements.
- 3 Discussions of issue- and resource-specific impacts of decommissioning include the following:

4 <u>LAND USE</u>: The chain-link perimeter security fence surrounding the facility compound could be

- 5 removed following decommissioning. If decommissioning included the removal of all facilities,
- 6 the land could revert to its current use for grazing and wildlife habitat. If buildings are not
- 7 removed, another industry could move into the facility; and the 16 ha (40 ac) would not be
- available for grazing; however, the undeveloped land (240 ha, or 600 ac) could be available for
   grazing. Land use plans and land uses surrounding the site would be unaffected by
- 10 decommissioning. The NRC staff concludes that regardless of the condition (option with
- 11 structures remaining for alternate uses or option with all structures removed/site restored), the
- 12 impacts to local land use due to decommissioning would be SMALL.
- 13 <u>HISTORIC AND CULTURAL RESOURCES</u>: Decommissioning of the facility would not involve
- 14 land disturbance which could affect historic properties, districts, resources or significant
- 15 historic/precontact archaeological sites. No historic resources were identified within the cultural
- 16 resources APEs and three isolated artifacts that are not NRHP-eligible were identified during the
- 17 cultural resource survey. No Native American Tribes expressed concerns to the NRC regarding
- 18 the project.
- 19 Therefore, the NRC staff concludes that any impacts to historic properties, districts, resources
- 20 or significant historic/precontact archaeological sites during facility decommissioning would be 21 SMALL.
- 22 <u>CLIMATE, METEOROLOGY, AND AIR QUALITY</u>: GHG emissions associated with
- 23 decommissioning would result primarily from three activities: (1) the onsite consumption of
- 24 fossil fuels in vehicles and equipment used to dismantle and possibly demolish existing
- 25 structures or excavate buried utilities and components, (2) the transportation of waste materials
- and salvage materials from the proposed site to appropriate offsite disposal or recycling
- 27 facilities, and (3) the commuting decommissioning workforce.
- 28 The following are conservative assumptions that can be made relative to the proposed IIFP
- facility decommissioning and that can be used to estimate GHG impacts associated with decommissioning activities (IIFP, 2011a):
- CO<sub>2</sub> emissions from shipments of DUF<sub>6</sub> feed materials and operational waste shipments
   still occurring during the initial period of decommissioning are treated as operational
   GHG impacts.
- Shipments of wastes or recycling materials would occur by diesel-fueled trucks averaging 23.5 liters of fuel per100 km (10 mpg).
- LLW resulting from decontamination activities would be substantially greater in volume
   than LLW resulting from routine IIFP facility operation.
- All non-radioactive and non-hazardous solid wastes would be delivered to the same area landfills and treatment facilities that received wastes of similar nature during IIFP facility operation. Assuming successful decontamination of the majority of IIFP facility equipment and structures, a significantly higher number of annual trips would occur throughout the 3-year decommissioning phase than would have occurred annually

- during IIFP facility operation, and the resulting CO<sub>2</sub> emissions would be at least an order
   of magnitude greater than the values for such waste shipments appearing in
   Section 4.1.2.4.1, "Greenhouse Gases".
- 4 All non-radioactive hazardous waste generated during IIFP facility operations would • 5 already have been transported to permitted disposal facilities. The CO<sub>2</sub> emissions of 6 such deliveries would be credited to the IIFP facility operational phase. The amount of 7 non-radioactive hazardous waste generated as a result of decommissioning is expected to be small and would likely be transported to the same disposal facilities that received 8 similar waste during IIFP facility operation. It is further assumed that an appropriately 9 10 permitted disposal facility will be located within a reasonable distance from the proposed 11 IIFP facility, resulting in limited amounts of GHG emissions from transport.
- Except for the period at the beginning of decommissioning when some operations would still be ongoing, the decommissioning workforce would decrease from 140 to
   40 employees. Therefore annual releases of CO<sub>2</sub> related to workforce commuting would be approximately one-third of the values shown in Table 4-13 for operations. Releases of CO<sub>2</sub> related to workforce commuting during the time that operations are continuing as decommissioning is beginning would be approximately one-third higher than the values shown in Table 4-13.
- 19 Therefore, the NRC staff concludes that impacts to climate and air quality would be SMALL.

<u>GEOLOGY, MINERALS, AND SOIL</u>: The general condition of the site geologic resources would
 not change during or after decommissioning activities. Minerals at the site and vicinity would
 not be affected by decommissioning. As with construction, demolition of structures and
 disturbed areas would be subject to BMPs to prevent adverse impacts to soils. As a final step in
 decommissioning, soil testing would demonstrate that site soils meet NRC, EPA, and NMED
 regulations and guidelines for free release. Accordingly, the NRC staff concludes that impacts
 to geology, minerals, and soil during decommissioning would be SMALL.

- <u>WATER RESOURCES</u>: No surface water is present on the site, so decommissioning would not
   affect surface water. The management of stormwater is not expected to change during or after
   decommissioning activities, unless the site is restored to its original open range conditions.
   Groundwater would be used during decommissioning for the potable water system, and
   decommissioning needs such as dust suppression. Water for facility processes would no longer
   be used; therefore, water withdrawal during decommissioning would be less than during
   operations.
- Accordingly, the NRC staff concludes that impacts to water resources during decommissioningwould be SMALL.
- 36 <u>SOCIOECONOMICS</u>: Decommissioning is expected to employ 40 workers over three years.
   37 The workers would be IIFP employees or work in the construction trades. All would be
- residents of the ROI. No workers would migrate into the area; however, some former IIFP staff
- 39 could migrate out of the area. The NRC staff finds that impacts to socioeconomic resource
- 40 would be SMALL. The NRC staff finds that no disproportionately high or adverse impacts would
- 41 be incurred by any minority or low-income population.
- 42 <u>TRAFFIC AND TRANSPORTATION</u>: Impacts to traffic would be similar to the impacts during
   43 construction and operations. The Phase 2 construction and operations workforces and the
   44 number of trucks transporting materials to/from the facility on a daily basis would be similar to

- 1 the number during Phase 1 construction and operation. IIFP would ensure that all
- 2 transportation of materials met NRC and DOT regulations.
- 3 Therefore, the NRC staff concludes that impacts to traffic and transportation would be SMALL.

4 <u>NOISE</u>: Impacts from noise during decommissioning would be very similar to impacts during 5 construction. Therefore, the NRC staff concludes that impacts would be SMALL.

OCCUPATIONAL AND PUBLIC HEALTH: Impacts to occupational and public health would be
 similar to impacts during construction. Therefore, the NRC staff concludes that impacts would
 be SMALL.

9 <u>WASTE MANAGEMENT</u>: The overall strategy for decommissioning would be to remove all 10 radioactively contaminated materials, hazardous materials and chemicals from the site.

11 Decommissioning programs and procedures would focus on minimizing waste volumes. For

12 example, as described in Chapter 10 of the License Application (IIFP, 2009a), IIFP would

13 incorporate design features that would result in minimizing the radioactive waste volumes

- 14 including the following:
- A washable coating on floors and walls in the Restricted Areas, which have the potential to become radioactively contaminated during operation would lower waste volumes during decontamination and simplify the decontamination process.
- Sealed, nonporous pipe insulation in areas with higher potential to become
   contaminated would facilitate cleaning in event of a spill and reduce the waste volume
   during decommissioning.
- Tanks would have access for entry and decontamination. Design provisions would be made to allow complete draining of the wastes contained in the tanks.
- Connections in the process systems would provide access during operation and
   maintenance and to allow for thorough purging at plant shutdown which would remove
   some radioactive contamination prior to disassembly.

Decommissioning activities would include cleaning to remove radioactive and hazardous contamination that could be present on materials, equipment, and structures. Wastes produced during decommissioning would be collected, handled, and disposed of in a manner similar to that described for the wastes produced during operation. These wastes would consist of industrial trash, nonhazardous chemicals and fluids, small amounts of hazardous materials, and radioactive wastes. The radioactive waste would consist primarily of piping, tanks, hoppers, and compactable trash generated during the dismantling process.

- 33 Solid wastes would be generated by decontamination activities and by the removal of used 34 process equipment. Decontaminated used equipment would be shipped offsite to salvage or disposal facilities, as appropriate. In the event that structures would be demolished as part of 35 36 the decommissioning activities, the demolition material would be shipped offsite for disposal in 37 permitted disposal facilities. Radioactively- contaminated equipment and materials would be shipped to a licensed treatment or disposal facility (as appropriate for the material type) or 38 39 disposed of in a manner authorized by the NRC. Similarly, materials constituting hazardous 40 wastes would be shipped to a RCRA-permitted treatment and/or disposal facility or an
- 41 appropriate licensed recovery facility.

1 A detailed estimate of the wastes produced during decommissioning would be provided in the

2 decommissioning plan that would be submitted to the NRC prior to initiating the

3 decommissioning of the plant (IIFP, 2009a). Approximately 56,000,000 L (2 million ft<sup>3</sup>) of

4 commercial LLW were disposed of in the United States in 2008 (NRC, 2010). The estimated

5 decommissioning LLW generation from decommissioning represents less than 1 percent of the

national annual disposal volume. The LLWs from the decommissioning are expected to be 6

7 Class A waste. In its analysis of LLW disposal capacity, the U.S. Government Accountability 8 Office concluded that the availability of disposal capacity in the United States for Class A LLW is

9 not considered to be a problem for the short or long term (GAO, 2004). The NRC staff

concludes that the waste management impacts resulting from decommissioning of the IIFP 10

11 facility, decontamination, disposal, and closure activities would be SMALL.

#### 12 4.2 **Cumulative Impacts**

13 The CEQ regulations implementing NEPA define cumulative impacts, or effects, as "the impact

on the environment which results from the action when added to other past, present, and 14

15 reasonably foreseeable future actions regardless of what agency (Federal or non-Federal) or

16 person undertakes such other actions" (40 CFR 1508.7). In the following analysis, cumulative

17 impacts are assessed from the anticipated impacts of the proposed construction, operation, and

18 decommissioning of the proposed IIFP facility when added to other identified projects, facilities,

19 or activities in the region that have impacts that affect the same resources or human

20 populations. Effects from the various sources may be direct or indirect and they may be

21 additive or interactive. Such effects are assessed that, when on their own, may be minor, but in

22 combination with other effects may produce a cumulative effect that is of greater concern.

23 To identify the activities in the region that could contribute to cumulative impacts, NRC staff 24 defined an ROI for each resource that is expected to be affected by the proposed IIFP facility. 25 An ROI for a particular resource is the size of the surrounding area within which impacts from multiple sources may be additive or interactive. The sizes of the ROIs may be different for 26 27 various resources, and some resources may be remote from the proposed site, such as a waste 28 disposal facility. Still others might cover large areas, such as a watershed or airshed. NUREG-1748 (NRC. 2003) states that the surrounding area of the proposed action can range 29 30 from less than 1.6 km to 80 km (1 mi to 50 mi). Consistent with NUREG-1748, for the proposed 31 IIFP facility, an ROI radius of 16 km (10 mi) was identified for the majority of resources. The 32 exceptions include socioeconomics, for which an ROI radius of 80 km (50 mi) was identified 33 (Section 3.9); and cultural and historic resources and visual resources, for which an ROI radius of 10 km (6 mi) was identified (Section 3.3.4). Additionally, in order to assess the potential 34 35 cumulative impacts of radiological transportation, the analysis includes consideration of the 36 URENCO USA/LES uranium enrichment facility and the DOE WIPP, both of which are more

37 than 16 km (10 mi) from the proposed IIFP facility.

38 In order to identify projects or activities in the region that could contribute to cumulative effects,

the NRC staff conducted Internet searches, reviewed news media (local newspapers and local 39

40 television), and reviewed other relevant NEPA documents (such as the Environmental Impact

41 Statement for the Proposed National Enrichment Facility in Lea County, New Mexico

42 [NUREG-1790; NRC, 2005a], the Final Complex Transformation Supplemental Programmatic

Environmental Impact Statement [DOE/EIS-0236-S4; DOE, 2008], and the Supplement 43

Analysis for the Waste Isolation Pilot Plant Site-Wide Operations [DOE/EIS-0026-SA-07, 44 45 DOE, 2009]). This cumulative impacts analysis included review of existing activities in the

region that would affect the same resources as the proposed IIFP facility, known past impacts 46

- 1 on these resources, and reasonably foreseeable proposed new projects, activities, or facilities
- 2 that could impact these resources. Section 4.2.1 discusses these projects or activities.

# 3 4.2.1 Past, Present, and Reasonably Foreseeable Future Actions

- 4 Five other projects or actions are identified and described in this section:
- Preconstruction activities on the proposed IIFP site that could occur prior to NRC issuing a license for construction, operation, and decommissioning of the proposed IIFP facility.
- 7 2. Construction, operation, and decommissioning of Phase 2 of the IIFP facility.
- Construction, operation, and decommissioning of the URENCO USA/LES uranium
   enrichment facility (formerly known as the National Enrichment Facility) in Lea County, New
   Mexico.
- 11 4. Operation of the DOE WIPP near Carlsbad, New Mexico.
- 12 5. Construction and operations related to energy production facilities in the region.

# 13 **4.2.1.1 Proposed IIFP Facility Preconstruction Activities**

- 14 The preconstruction activities would be preparatory in nature and would not involve any
- 15 radiological process or safety related equipment or systems. Required Federal and State
- permits would be obtained prior to the start of preconstruction, and preoperational baseline
   environmental samples would be collected. Preconstruction activities for the proposed IIFP
- 18 project would include (IIFP, 2011a):
- 19 Clearing land
- Site grading and erosion control
- Installing temporary fencing
- Installing main entrance roadbed and drainage to highway
- 23 Installing construction trailer
- Preparing preliminary site roadways and gravel parking area
- Drilling water wells
- Constructing power substation and electric utility lines
- Stubbing in gas line to the meter
- Beginning administration building construction
- Beginning maintenance and stores building construction
- 30 Beginning warehouse building construction
- 31 Installing geothermal heating/cooling loops
- 32 Installing firewater tanks
- Installing truck washing station

Based on the characteristics of the proposed IIFP site, major grading would not be required.
 Excavation would be required for sewer systems, roads, pads, and structure foundations. Less

than 10 percent of the total 259-ha (640-ac) area would be disturbed. The area of clearing would include locations of buildings, process structures, storage pads and roads. During this pre-licensing, preconstruction phase, conventional earthmoving and grading equipment would be used. The removal of very dense soil (caliche) may require the use of heavy equipment with ripping tools. Soil removal work for foundations would be controlled to minimize excavation. In addition, loose soil and/or damaged caliche would be removed prior to installation of foundations for seismically-designed structures. Temporary silt fencing and sediment straw

- 8 bales would be installed around the areas of construction to entrap silt and to prevent its
- 9 migration off site. Drainage trenches and ditch checks would be installed along the entrance
- 10 road to prevent run-off and silt from the site moving onto NM 483 right-of-way. Site sloping,
- earth berms, underground drainage pipe, and wet sediment retention basins would be installed
- 12 to entrap storm water run-off from construction areas (IIFP, 2011a).

The natural gas line feeding the site would be connected to an existing, nearby line. This would minimize impacts of short-term disturbances related to the placement of the tie-in line. A new electrical distribution line is proposed for providing electrical service to the IIFP facility. There are currently 115 and 230 kV transmission lines along US 62/180 and NM 483 and crossing the site. IIFP anticipates that the additional line would be erected in an existing right(s)-of-way. In conjunction with the new electrical lines serving the site, the local electrical utility company would install an independent substation within the 16-ha (40-ac) facility to ensure service

20 (IIFP, 2011a).

The Clean Water Act NPDES requires an NPDES(s) permit for discharges to surface waters, for stormwater from construction projects and industrial pollutant discharges. This could include construction and operation of a facility such as the proposed IIFP. A Spill Prevention, Control, and Countermasource (SPCC) plan would also be implemented to prevent and if paceagent.

and Countermeasures (SPCC) plan would also be implemented to prevent and, if necessary,
 respond to oil spills. An SPCC plan would be completed and an NPDES Construction

26 Stormwater Permit with the General Construction Permit would be obtained by IIFP prior to the

27 implementation of preconstruction activities (IIFP, 2011a), if necessary.

## 28 **4.2.1.2 Proposed Phase 2 of the IIFP Facility**

29 The proposed Phase 2 project would add additional deconversion capacity at the facility and a

- 30 process for the direct deconversion of  $DUF_6$  to uranium oxide. Phase 2 construction activities
- 31 are proposed to begin in early 2015 and would be completed to support operations by mid-2016
- 32 and require a maximum of 180 additional workers (IIFP, 2011a).

Prior to the proposed Phase 2 expansion, IIFP would prepare and submit an amended license application to the NRC for the Phase 2 facility, including possession of up to 2,200,000 kg (4,850,120 lb) of  $DUF_6$  (compared to the 750,000 kg [1,653,450 lb] of  $DUF_6$  that were requested in the Phase 1 application). IIFP plans to submit a license amendment for this plant expansion in 2013 (IIFP, 2011a).

38 During Phase 2 construction, additions are planned for the DUF<sub>6</sub> Autoclave Building, the Oxide 39 Process Building, Direct Oxide Staging Building, and the HF Distillation Annex. The entire site 40 clearing would occur during preconstruction and Phase 1 construction. No roads would need to 41 be added. Minor revisions during Phase 2 construction to paved or concrete areas may be 42 required. Hence, no major earth grading or movement would be necessary, but excavation 43 would be required for sewer and building foundations and floors and for tie-ins for water, natural 44 gas, and utilities. Excavation for foundations would be minimized. Loose soil and/or damaged 45 caliche would be removed prior to installation of foundations for seismically designed structures.

- 1 Approximately 20 percent more building space would be added to the existing Phase 1 facility.
- 2 Considering the total 259-ha (640-ac) area, minimal soil disturbance would occur. Silt fences
- 3 and straw bales would be used to control erosion and to protect undisturbed areas (IIFP,
- 4 2009a). As part of the Phase 2 plant expansion, another major stack would be added for
- 5 venting filtered exhaust gas from the oxide process dust collector system. Phase 2 construction
- 6 would be accomplished with an average construction crew of 150 to 180 workers (IIFP, 2011a).
- 7 Once the Phase 2 facility is operational in mid-2016, all of the fluorides in the  $DUF_6$  could be
- 8 directly converted to AHF, and  $SiF_4$  and  $BF_3$  would not be produced unless warranted by market
- 9 conditions for these products. Despite different internal operations, many aspects of the Phase 10 2 operations that would give rise to potential environmental impacts would be very similar to
- 2 operations that would give rise to potential environmental impacts would be very similar to
   those in Phase 1 (IIFP, 2011a). Upon completion of Phase 2, the integrated facility would have
- an overall total deconversion capacity of nearly 800 DUF<sub>6</sub> cylinders per year; about 9.8 million
- 13 kg/yr (21.7 million lb/yr) of DUF<sub>6</sub>. Nearly 2.6 million kg/yr (5.7 million lb/yr) of AHF product is
- 14 projected to be produced and sold (IIFP, 2009a).
- 15 The utilities needed to support the Phase 2 facility would be the same as those for the Phase 1
- 16 facility, although there would be an increase in overall utility usage (especially electricity and
- 17 steam) with the addition of the Phase 2 facility. For example, when the Phase 2 facility
- 18 becomes operational, the total steam load would increase to about 2,722 to 3,629 kg/hr
- 19 (6,000 to 8,000 lb/hr) compared to 1,134 to 1,588 kg/hr (2,500 to 3,500 lb/hr) for Phase 1
- 20 operations (IIFP, 2009a). At the end of its useful life, the IIFP facility would be decommissioned
- 21 consistent with the decommissioning plan that is developed.

## 22 **4.2.1.3 URENCO USA/LES Uranium Enrichment Facility**

- 23 In December 2003, the LES submitted a license application to the NRC to construct, operate, 24 and decommission a facility to produce enriched U-235, up to 5 percent weight, by the gas 25 centrifuge process. The enriched uranium would be used as fuel in commercial nuclear power 26 plants. The NRC staff issued a Final EIS (NUREG-1790) (NRC, 2005a) and SER 27 (NUREG-1827) (NRC, 2005b) for the facility in June 2005. In June 2006, the NRC issued LES 28 a 30-year license to construct and operate the facility with a nominal production capacity of 3 million separative work units (SWUs) per year. On November 21, 2008, LES announced 29 plans to expand the facility capacity to 5.7 million SWUs per year (NRC, 2010); although a 30 31 license application for the facility expansion has not yet been submitted to the NRC.
- 32 The URENCO USA/LES Uranium Enrichment facility commenced initial operations on June 11, 33 2010. Construction of the project will continue until the plant reaches the planned 5.7 million 34 SWU capacity and full operations are expected in 2015 (assuming a license for the additional 35 2.7 million SWU is granted by the NRC). The facility is located approximately 32 km (20 mi) 36 south of Hobbs, New Mexico, 8 km (5 mi) east of Eunice, and approximately 40 km (25 mi) south of the proposed IIFP site. DUF<sub>6</sub> is a waste product of the uranium enrichment process, 37 and the URENCO USA/LES Uranium Enrichment facility would be one of the likely  $DUF_{6}$ 38 39 suppliers to the IIFP facility.
- 40 This cumulative impacts analysis is based on information in the Final EIS (NUREG-1790)
  41 (NRC, 2005a).
- 42

## 1 4.2.1.4 DOE Waste Isolation Pilot Plant (WIPP)

2 The WIPP facility is the nation's first underground repository 3 permitted to safely and permanently dispose of transuranic 4 radioactive waste generated by defense-related activities. 5 Waste generated at DOE sites is shipped to the WIPP and 6 permanently disposed in an ancient salt formation 655 m 7 (2.150 ft) below the surface. Over the planned 35-year operational lifetime ending in 2034, the WIPP is expected to 8 9 receive approximately 37,000 shipments of waste from 10 locations across the United States (DOE, 2008). The WIPP disposal site is 42 km (26 mi) east of Carlsbad, in Eddy County 11 12 in the Chihuahuan Desert of southeastern New Mexico, and approximately 87 km (54 mi) from the proposed IIFP facility 13 14 site.

**Transuranic Waste** 

Transuranic waste is waste that contains alphaemitting radionuclides with atomic numbers greater than uranium (92) and half-lives greater than 20 years, in concentrations greater than 100 nanocuries per gram of waste.

15 Waste disposal operations began at the WIPP in March 1999. As of August 2010, the WIPP

has received 8,812 transuranic waste shipments, totaling more than 16.1 million km (10 million

17 mi) of transport on U.S. highways of approximately  $69,240 \text{ m}^3$  ( $90,566 \text{ yd}^3$ ) of transuranic waste.

Based on the most recent transuranic waste inventory data, DOE estimates that approximately  $440.000 \text{ m}^3$  (400.770 ml<sup>3</sup>) of transuranic waste either has been dispessed of an exactle has a limit be

19 140,000  $\text{m}^3$  (182,779 yd<sup>3</sup>) of transuranic waste either has been disposed of or could be eligible

20 for disposal at the WIPP (DOE, 2010).

## 21 4.2.1.5 Regional Energy Production Facilities

As shown on Figure 3-2 and described in this section, there are four energy production facilities in the vicinity of the IIFP facility that could contribute to cumulative impacts:

- 24 1. Xcel Energy Cunningham Station
- 25 2. Xcel Energy Maddox Station
- 26 3. Colorado Energy Station
- 27 4. DCP Midstream Linam Ranch Natural Gas Processing Facility

28 The cumulative impacts analysis is based on information in Section 4.1 of this draft EIS, the

29 Environmental Report submitted by IIFP (IIFP, 2009a), Official Responses to the Environmental

30 Report Requests for Additional Information (IIFP, 2011a), and the other references identified in

31 Section 4.2.2.

## 32 4.2.2 Cumulative Impacts to Environmental Resources

33 The potential cumulative impacts are presented for each resource presented in Section 4.1.

#### 34 4.2.2.1 Land Use

35 As described in Section 3.2, the proposed IIFP facility would be located in a sparsely populated

area on undeveloped land and near four power and gas industry plants. Present land uses in

37 the vicinity include cattle grazing and oil and gas development. The preconstruction,

38 construction, and operation of Phase 1 would disturb less than 10 percent of the total 259-ha

39 (640-ac) site (IIFP, 2011a). Because approximately 93 percent of Lea County (approximately
40 1.0 million ha [2.6 million ac]) is used as range land for grazing, the impacts resulting from

1 restricting the current land use would be negligible due to the abundance of other nearby

2 grazing land. There are no zoning restrictions on the property. As described in Section 4.2.1.2,

3 during the Phase 2 expansion, no roads would be added and only minor revisions to paved or

4 concrete areas may be required. Hence, no major earth grading and land disturbance would

5 occur. Therefore, the NRC staff concludes that cumulative impacts on land use from the

6 preconstruction of the proposed facility, the proposed action, and Phase 2 construction,

7 operation, and decommissioning would be SMALL.

# 8 4.2.2.2 Historic and Cultural Resources

As described in Section 3.3, an archaeological survey of the site conducted in May 2009
identified three isolated artifacts and no archaeological sites. A review of the current listings for
the New Mexico State Register of Cultural Resource Properties and the National Register of
Historic Places indicate no NRHP-listed or eligible historic properties within 10 km (6 mi) of the
proposed site and one State-listed property just less than 10 km (6 mi) south of the IIFP site.

14 The archaeological consultant recommended no further work based on the survey results. The

15 NM SHPO concurred with this determination (Appendix B). Preconstruction activities at the

16 proposed IIFP site and Phase 2 expansion, which would occur within the same footprint as the

17 proposed action, would have no impact on historic properties, districts, resources or significant

historic/precontact archaeological sites. Therefore, the NRC staff concludes that cumulative
 impacts on historic and cultural resources from the proposed action, preconstruction of the

20 proposed facility, and Phase 2 construction, operation, and decommissioning would be SMALL.

# 21 4.2.2.3 Visual Resources

As discussed in Section 3.4, the construction of the proposed facility would occur in a sparsely populated area with an existing low-quality viewshed. No regionally or locally important high quality views occur in the vicinity of the proposed IIFP facility. Consequently, the NRC staff concludes that cumulative impacts would be SMALL.

# 26 4.2.2.4 Climatology/Meteorology/Air Quality

# 27 4.2.2.4.1 Greenhouse Gases

Greenhouse gas emissions from construction vehicles and equipment were taken into account in the analysis for Phase 2. During the Phase 2 construction, it was assumed that the workforce of 180 would commute 2,900,000 km (1,800,000 mi) over the 1-year construction period (250 days). Over the course of the construction period, it was also estimated that there would be 20 deliveries each day each also traveling a distance of 64 km (40 mi). NRC staff used EPA

33 MOVES to calculate the resulting CO<sub>2</sub> emissions associated with workforce commuting and

construction deliveries during Phase 2 construction. The total  $CO_2$  equivalent emissions,

expected during the Phase 2 construction period would be 1,303 metric tons (1,435 tons), which
 are substantially less than those expected from the Phase 1 construction period.

- 37 Using calendar year 2000 as a reference point (the latest year for which New Mexico
- Using calendar year 2000 as a reference point (the latest year for which New Mexico
   greenhouse gas emission data are available), and as shown in Table 3-1, total net CO<sub>2</sub>
- 39 emissions for New Mexico for the year 2000 were 62 million metric tons (68 million tons) of CO<sub>2</sub>
- 40 equivalents. For the United States for that same year, total net  $CO_2$  emissions were

41 5,977 million metric tons (6,588 million tons) (EPA, 2010a). By comparison, during the Phase 2

- 42 construction phase,  $CO_2$  emissions are projected to be 1,303 metric tons (1,435 tons),
- 43 approximately 0.002 percent of the New Mexico statewide output or 0.00002 percent of the

- nationwide emissions for calendar year 2000. Consequently, the NRC staff concludes that
   potential cumulative impacts on greenhouse gas emissions would be SMALL
- 3 4.2.2.4.2 Air Quality
- 4 4.2.2.4.2.1 Air Quality (pre-construction)

5 Air quality impacts from the operation of construction equipment and support vehicles during the 6 preconstruction stage were evaluated based on the construction schedules and parameters 7 provided by IIFP (IIFP, 2011a). The proposed IIFP facility site is 16 ha (40 ac).

- 8 Activities that would take place during preconstruction are described in Section 4.2.1.1. IIFP
- 9 estimates preconstruction would last for a period of approximately three months, and would be
   10 followed by approximately 40 months of Phase 4 construction (UED, 2014b)

10 followed by approximately 12 months of Phase 1 construction (IIFP, 2011b).

- 11 During preconstruction, criteria pollutants (e.g., CO, NO<sub>2</sub>, PM<sub>10</sub>, PM<sub>2.5</sub>, and SO<sub>2</sub>), HAPs, and
- 12 VOCs would be generated by the operation of construction vehicles and equipment (operating
- 13 at 10 hours a day, 5 days a week), delivery vehicles (estimated at 20 trips a day), and workforce
- 14 transport vehicles (estimated at 140 trips per day) traveling to and from the site. These
- 15 emissions would include (1) fugitive dust emissions from the disturbance of unpaved surfaces,
- 16 (2) combustion emissions from the operation of diesel-fired vehicles and equipment, (3) tailpipe
- 17 emissions from the operation of gasoline and diesel-fired commuter and delivery vehicles, and
- 18 (4) fugitive HAP and VOC emissions due to evaporative losses from diesel fuel tanks and diesel
- 19 fuel transfers.
- 20 The quantities of air pollutants that would be generated from preconstruction activities at the
- 21 IIFP site were estimated using the equipment list and description of planned activities provided
- by IIFP (2011b); and emission factors from the EPA MOVES Model (EPA, 2009a), the EPA
- 23 NONROAD model (EPA, 2005), and EPA AP-42 emission factors (EPA, 1995a). Air quality
- impacts were evaluated using the EPA SCREEN3 (EPA, 1995b) air dispersion model.

25 IIFP anticipates that most of the earth moving activities would take place during preconstruction.

- 26 Consequently, fugitive dust emission rates would be greater during preconstruction than during
- the Phase 1 construction period, however, the 3-month preconstruction period is relatively short.
- 28 The estimated pollutant emissions during preconstruction would represent a very small fraction
- 29 of the current emissions in Lea County.
- 30 Dispersion modeling results show that air pollutant concentrations at the IIFP site boundary
- 31 during preconstruction would be similar to the concentrations during Phase 1 construction (See
- 32 Appendix C). The estimated incremental increases in ambient background concentrations due
- to the proposed preconstruction activities would be above the NAAQS for NO<sub>2</sub>,  $PM_{2.5}$  and  $PM_{10}$
- emissions. Pollutant emissions from preconstruction activities potentially could change the
- 35 existing ambient air quality in the vicinity of the proposed IIFP facility temporarily. Because
- 36 conservative assumptions that tend to overestimate impacts were used to produce these
- 37 estimates, actual emissions from the construction activities are expected to be lower. Overall,
- the preconstruction impacts would be localized and short-term.
- 39 Because preconstruction and Phase 1 construction would not occur simultaneously, the impacts
- 40 would not be cumulative. As discussed in Section 3.5.3, Lea County is in attainment for all
- 41 criteria pollutants. The cumulative air impacts of preconstruction and other projects in the
- 42 region of influence are not expected to change this attainment status. Therefore, the NRC staff

- 1 concludes that the air quality impacts resulting from the preconstruction of the proposed IIFP
- 2 facility would be MODERATE for NO<sub>2</sub>, PM<sub>2.5</sub>, and PM<sub>10</sub> emissions and SMALL for other
- 3 emissions. BMPs during preconstruction and construction as described in Chapter 5, Mitigation

4 Measures and Commitments, would reduce impacts to air quality. NRC staff considers the use

5 of BMPs to minimize impacts to air quality as an environmental commitment. Furthermore, the

6 NRC staff finds that the BMPs committed to by IIFP would be sufficient to ensure that pre-

7 construction impacts of the proposed IIFP facility to air quality would be MODERATE for NO<sub>2</sub>

- 8 and particulate emissions; and SMALL for other emissions.
- 9 4.2.2.4.2.2 Air Quality (Phase 2 Construction and Operation)
- 10 During Phase 2 construction, the process area would be expanded approximately 28 percent to
- add a 33.5 m x 33.5 m (110 ft x 110 ft) area next to the Phase 1 process buildings. Less than
- 12 1 percent of the 16-ha (40-ac) site area would be disturbed during the Phase 2 construction
- 13 period of approximately 1 year (IIFP, 2011a).
- 14 Pollutant emissions and diesel fuel consumption attributable to Phase 2 construction activities
- 15 were estimated using the equipment list and description of planned activities provided by IIFP

16 (2011b); and emission factors from the EPA MOVES Model (EPA, 2009a), the EPA NONROAD

17 model (EPA, 2005), and EPA AP-42 emission factors (EPA, 1995a). Air quality impacts were

18 evaluated using the EPA SCREEN3 (EPA, 1995b) air dispersion model.

19 Heavy earth-moving equipment (e.g. dozers, excavators, and graders) would not be required for

20 Phase 2 construction, so annualized Phase 2 emissions would be approximately 25 percent

- 21 less than annualized Phase 1 construction emissions (See Appendix C). The estimated
- 22 pollutant emissions during Phase 2 construction represent a very small fraction of the current

23 emissions in Lea County.

24 Dispersion modeling results show that air pollutant concentrations at the IIFP site boundary

during Phase 2 construction would be much lower than the concentrations during Phase 1
 construction (See Appendix C). The estimated incremental increases in ambient background

27 concentrations due to the proposed preconstruction activities would be above the NAAQS for

NO<sub>2</sub> emissions over a 1-hr averaging time. All other pollutant concentrations were estimated to

- 29 be below NAAQS. Pollutant emissions from Phase 2 construction activities potentially could
- 30 change temporarily the existing ambient air quality in the vicinity of the IIFP facility with respect
- to NO<sub>2</sub>. Because conservative assumptions that tend to overestimate impacts were used to
- 32 produce these estimates, actual emissions from the construction activities are expected to be
- 33 lower. Overall, the Phase 2 construction impacts would be localized and short-term.

34 Because Phase 2 and Phase 1 construction would not occur simultaneously, the impacts would not be cumulative. As discussed in Section 3.5.3, Lea County is in attainment for all criteria 35 36 pollutants. The cumulative air impacts of Phase 2 construction and other projects in the region of influence are not expected to change this attainment status. Therefore, the NRC staff finds 37 38 that the air quality impacts resulting from the construction of the IIFP Phase 2 facility would be 39 MODERATE for NO<sub>2</sub> emissions and SMALL for other air emissions. BMPs used during 40 construction would reduce the impact of construction activities on air quality. These BMPs are 41 described in Chapter 5, Mitigation Measures and Commitments. The NRC staff finds that the BMPs committed to by IIFP for the proposed facility would be sufficient to maintain impacts to 42 43 air quality from Phase 2 construction as MODERATE to SMALL.

- 1 Greenhouse gas emissions from construction vehicles and equipment were taken into account
- 2 in the analysis for Phase 2. During the Phase 2 construction, it was assumed that the workforce
- 3 of 180 would commute 2,900,000 km (1,800,000 mi) over the 1-year construction period (250
- 4 days). Over the course of the construction period, it was also estimated that there would be 20
- 5 deliveries each day each also traveling a distance of 64 km (40 mi). NRC staff used EPA
- 6 MOVES to calculate the resulting  $CO_2$  emissions associated with workforce commuting and
- construction deliveries during Phase 2 construction. The total CO<sub>2</sub> equivalent emissions,
   expected during the Phase 2 construction period would be 1,303 metric tons (1,435 tons), which
- 9 are substantially less than those expected from the Phase 1 construction period.
- 10 Greenhouse gas emissions from operation of the IIFP facility would be insignificant (less than
- 11 0.1 percent) when compared to the greenhouse gas emissions from the regional energy
- 12 facilities. In 2008, the total  $CO_2$  emissions from the Cunningham Station, Maddox Station,
- 13 Colorado Energy Station, and DCP Midstream Linam Ranch Natural Gas Processing Facility
- 14 were more than 1.3 million metric tons (1.43 million tons) (NMED, 2010).
- 15 For Phase 2 operations, criteria pollutant emissions attributable to operations are well below
- 16 Title V and Class II PSD thresholds. IIFP evaluated regional impacts with SCREEN3 based on
- 17 frequency-weighted site-specific meteorological data. Pollutant concentrations at the site
- boundary were determined to be well below the NAAQS (IIFP, 2011a). The cumulative air
- 19 impacts of Phase 2 operations of the IIFP facility and other projects in the region of influence,
- 20 including IIFP Phase 1 operations, are not expected to change the attainment status of Lea
- 21 County. Consequently, the NRC staff concludes that potential cumulative impacts on air quality
- 22 would be SMALL.

## 23 4.2.2.5 Geology, Minerals, and Soil

- Preconstruction would occur within about 16 ha (40 ac) of the 259-ha (640-ac) proposed site (IIFP 2009a; IIFP 2011a); and construction, operation, and decommissioning for Phase 2 would
- 26 occur within the previously disturbed 16-ha (40-ac) footprint of the Phase 1 IIFP facility.
- 27 Therefore, these actions would have little or no additional impacts on geology, minerals,
- 28 seismology, and soil beyond those of the proposed action.
- During all preconstruction and Phase 2 construction activities, BMPs would be employed to limit
   soil loss and mitigate these impacts. These would include:
- Soil stabilization (e.g. temporary and permanent seeding),
- Structural controls (e.g. hay bales and sediment fences),
- Drainage trenches and ditch checks would be installed along the entrance road to
   prevent run-off and silt from the site onto NM 483 right-of-way, and
- Management practices (e.g. construction sequencing, materials delivery sequencing, physical delineation of disturbed areas) (IIFP, 2011a).
- 37 Once the Phase 2 facility is constructed, no additional impacts to geology, minerals, seismicity,
- 38 and soil are expected. Thus, the NRC staff concludes that cumulative impacts from
- 39 preconstruction of the proposed IIFP facility, the proposed action, and Phase 2 construction,
- 40 operation, and decommissioning would be SMALL.

#### 1 4.2.2.6 Water Resources

2 Preconstruction activities are not expected to require any use of on-site of groundwater. During 3 the preconstruction period, up to two new wells would be installed, and capped at the wellheads 4 for connections to the facility water distribution systems after possible NRC license approval. 5 For dust control during preconstruction activities, IIFP would bring in tanker trucks of water from 6 the City of Hobbs municipal system. The City of Hobbs groundwater allocation is included as 7 part of Lea County's 40-Year Water Development Plan and preconstruction activities would not 8 result in cumulative impacts to groundwater use. Site sloping, earth berms, underground 9 drainage pipe, and wet sediment retention basins would be installed to entrap storm water run-10 off from construction areas. As discussed in Section 3.7.2, no permanent surface water or 11 jurisdictional waters are present on the proposed IIFP site and, therefore, there would not be 12 any cumulative impacts to surface water.

- 13 Approximately 3.79 m<sup>3</sup>/day (1,000 gal/day) of groundwater would be required during Phase 2
- 14 construction, mainly for dust suppression control, fill compaction, and concrete formation.
- 15 Average and peak site water requirements for Phase 2 operations are expected to be
- 16 approximately 11.36 m<sup>3</sup>/day (3,000 gal/day) and 37.85 m<sup>3</sup>/day (10,000 gal/day), respectively.
- 17 Phase 2 facility operation would require relatively low volumes of water because it would recycle
- 18 process water and re-circulate cooling water. Groundwater use during operation is projected to
- be less than 37,854 L (10,000 gal) per day (IIFP, 2011a), and would be below the water
- 20 allotment set aside by Lea County. Therefore, the NRC staff concludes that cumulative impacts
- 21 to groundwater use from preconstruction of the proposed IIFP facility, the proposed action and
- 22 Phase 2 construction and operation would be SMALL.

23 As summarized in Section 3.13.5, there are four energy production facilities in the vicinity of the proposed IIFP facility. Each of these facilities uses groundwater from the Ogallala aquifer, as 24 25 would the proposed action. The Xcel Energy Cunningham Station, which is adjacent to the IIFP 26 site, is a zero discharge plant, meaning no process waters are discharged from the plant site. 27 The cooling water from the Cunningham Station is reused to irrigate pecan orchards. The 28 groundwater rights and use for the four facilities were allocated prior to the development of the 29 Lea County 40-Year Water Development Plan and, thus, are not reliant on Lea County's 30 assigned unappropriated 4,215.2 ha-m (34,173 ac-ft) per year of water rights. In 2005, the four 31 energy plants were factored into the Lea County annual groundwater withdrawals of 2,293,700 ha-m/yr (185,952 ac-ft/yr) (McCoy and Perry, 2004). The Lea County 40-Year Water 32 33 Development Plan includes an assessment of groundwater use impacts from existing and future 34 beneficial uses of groundwater.

The National Enrichment Facility operations are expected to use on an average approximately
87,600 million m<sup>3</sup> (23.1 million gal) of water annually. For the life of the facility, the National
Enrichment Facility could use up to 263,000 m<sup>3</sup> (695 million gal) of the Ogallala waters,
encompassing both construction and operations use. This constitutes a small portion, 0.004
percent, of the 60 billion m<sup>3</sup> (49 million ac-ft or 16 trillion gal) of Ogallala reserves in the State of
New Mexico territory. Water use during decontamination and decommissioning would be less

- 41 than or equal to the water consumption during operations (NRC 2005a).
- 42 As discussed in Section 4.1.2.6, Lea County has allocated up to 175 ac-ft/yr of water rights to
- 43 the proposed IIFP site in their 40-year plan, which takes into account existing groundwater
- 44 users. As discussed above, the IIFP site's groundwater use would be much less than this
- 45 allotment. In accordance with regulations of the New Mexico Office of the State Engineer for

- 1 wells installed in a non-Critical Management Area, the two site wells are not expected to create
- 2 drawdowns that exceed the limit of 2.4 m (8 ft) over 40 years, or 0.06 m/yr (0.20 ft/yr).
- 3 Therefore, the NRC staff concludes that the cumulative groundwater use impact related to the
- 4 Lea County unappropriated water rights from the operation of the four existing energy
- 5 production facilities, the National Enrichment Facility, and the activities associated with the
- 6 proposed IIFP facility would be SMALL.
- 7 With respect to groundwater quality, the Xcel Energy Cunningham Station, which is the closest
- 8 energy facility to the proposed IIFP Facility, operated with an unlined cooling tower and boiler
- 9 cleanout pond for a number of years. The pond has recently been lined. Xcel Energy
- 10 monitoring wells along the western boundary of the proposed IIFP site were installed to monitor
- 11 contaminants in groundwater that potentially originated from cooling water pond and/or
- agricultural fields. Data since 2004 from these monitoring wells indicate that concentrations of
- 13 sulfate, chloride, and total dissolved solids have exceeded New Mexico Water Quality Control
- 14 Commission Standards for Groundwater (IIFP, 2011a).
- 15 During preconstruction, operations, and decommissioning of the proposed IIFP facility, control
- 16 of surface water runoff would be required by the NPDES permit. As a result, no impacts are
- 17 expected to surface or groundwater bodies. Stormwater and effluent sampling would be
- 18 conducted as required by the NPDES permit to protect surface water quality. In addition, site-
- 19 wide groundwater levels would continue to be monitored routinely, and samples from the
- groundwater monitoring-well and pumping-well networks would continue to be analyzed to
- 21 confirm that cumulative impacts to groundwater quality would be SMALL (IIFP, 2011a).
- 22 Therefore, the NRC staff finds that groundwater quality impacts would be SMALL.

#### 23 4.2.2.7 Ecological Resources

- 24 Most of the impacts to ecological resources would occur during the preconstruction activities. 25 Land clearing would occur within the 16 ha (40 ac) facility area and would destroy the Western 26 Great Plains Shortgrass Prairie and Apacherian-Chihuahuan Mesquite Upland Scrub vegetation communities. The amount of vegetation cleared would be limited, to the extent practicable, to 27 28 the land area needed for the proposed IIFP facility's operational, security, and utility 29 requirements (IIFP, 2011a). However, neither of these vegetation communities provides unique 30 habitat in the area. The existing natural habitats on the proposed IIFP site and the region 31 surrounding the proposed site have been previously impacted by domestic livestock grazing, 32 wildfires, oil/gas pipeline rights-of-way and access roads (IIFP, 2011a). The total area to be 33 disturbed for the facility (16 ha [40 ac]) represents less than one-tenth of the total site area. 34 Therefore, the NRC staff finds that the loss of 16 ha (40 ac) of either habitat type, for both direct 35 and onsite cumulative impacts, would have a SMALL impact on native vegetation in the vicinity 36 of proposed action.
- During preconstruction, an access roadway off of northbound NM 483 would be built to support
   construction and delivery of materials to the site during construction. Roadway preconstruction
   activities would have a SMALL effect on ecological resources, due to the limited amount of area
- 40 involved.
- 41 Noise, dust, and air emissions associated with site clearing would be short-lived and represent
- 42 only a temporary adverse impact to the biota of the IIFP site (IIFP, 2011a). Removal of the
- 43 vegetation and the soil disturbance that would occur during preconstruction activities would
- 44 likely destroy nesting substrates for many of the potential breeding bird species found in this
- 45 area (see Table 3-17). However, the impacts are not likely to have population-level impacts to

- 1 the affected species (SORA, 2011). NMGF has suggested a minimization measure, for
- 2 preconstruction to take place outside of the nesting season of migratory birds, which, if
- 3 instituted, would impact few nesting activities in the affected habitat. Accordingly,
- 4 preconstruction site clearing activities would have a SMALL effect on ecological resources.
- 5 Construction of Phase 2, which will occur on recently disturbed land adjacent to the Phase 1
- 6 facility, would not affect ecological resources. Accordingly, Phase 2 construction would have a
   7 SMALL effect on ecological resources.
- 8 Therefore, the NRC staff concludes that cumulative impacts to ecological resources would be 9 SMALL.

#### 10 **4.2.2.8 Socioeconomic Resources**

- 11 Preconstruction activities are assumed to begin in 2011 and to conclude prior to the end of 12 2011. Initially 35 and later as many as 70 workers would be involved in preconstruction activities. During preconstruction, the work force would consist of heavy equipment operators 13 14 and structural crafts, most of which are expected to come from the ROI. Preconstruction 15 activities are expected to result in impacts that would be approximately one-fourth to one-half the impacts presented in Section 4.1.8 for Phase 1 construction. As such, the NRC staff finds 16 17 that there would be a correspondingly SMALL impact on housing, taxes, infrastructure and 18 community services (IIFP, 2011a).
- 19 Phase 2 would use a construction crew of 150 to 180 workers. IIFP estimates approximately
- 20 27 workers of the construction work force are expected to move into the vicinity as new
- residents (15 percent of 180 workers). The increases in area population during Phase 2
- construction, therefore, would be approximately the same as Phase 1 construction and the NRC
- 23 staff finds that those increases would have SMALL impacts to socioeconomic resources.
- 24 The Phase 2 operations of the IIFP facility would require a maximum of 40 additional workers
- 25 (IIFP, 2009). Using the same assumptions for the Phase 1 operations workforce, the NRC staff
- assumed that 32 workers would already reside in the area, and that 8 would in-migrate. Given
   the excess housing, public utilities and capacity in local schools, as described in Section 3.9, the
- NRC staff concludes that socioeconomic impacts from Phase 2 operations would be SMALL.
- No disproportionately high or adverse impacts would occur to environmental justice populations in the ROI. The NRC staff finds that the cumulative impacts of preconstruction, the proposed action and Phase 2 construction and operation on socioeconomic resources would be SMALL.
- The URENCO USA/LES Uranium Enrichment facility is expected to employ a maximum of expected to employ a maximum of people annually and would indirectly create an additional 173 jobs (NRC, 2005a).
- Overall, the NRC staff concludes that the cumulative impacts from the proposed IIFP project
   and the UNENCO facility Phase 2 construction and operation are expected to be SMALL.

## 36 **4.2.2.9 Traffic and Transportation**

- 37 The peak preconstruction workforce is estimated to be 70 employees (INIS, 2011). The
- 38 construction work force would predominantly use NM 483 and US 62/180 to access the IIFP
- 39 site. The existing AADT of both of these roadways is within the general capacity of
- 40 3,400 personal cars per hour for two-lane highways. There would be an increase of a maximum

- 1 of 140 trips per day, two trips per potential employee,
- 2 plus up to 40 additional trips associated with
- 3 preconstruction equipment or supply deliveries (IIFP,
- 4 2009a). During preconstruction, the roadways would
- 5 still operate well within their capacity. There would be
- 6 no radiological transportation during preconstruction.
- 7 The NRC staff finds that the impacts from increased
- 8 traffic during preconstruction would be SMALL and
- 9 temporary; therefore, the NRC staff concludes that no
- 10 cumulative impacts would occur.

#### Latent Cancer Fatality (LCF)

A latent cancer fatality (LCF) is a fatality associated with acute or chronic environmental exposures to chemicals or radiation. The fatality may occur many years after the exposure.

- 11 An average construction crew of 150 to 180 workers would be required during the approximately
- 12 15-month Phase 2 construction period. Once operational, the workforce at the IIFP facility
- 13 would increase from approximately 120-138 for Phase 1 operations to 145-160 for Phase 2
- operations. If all the construction traffic used the access road off NM 483 this would result in a
- 15 75 percent increase during Phase 2 construction (including construction and operations traffic).
- 16 The vast majority of this increase is expected to be on the 2.4 km (1.5 mi) section between the
- 17 access road and US 62/180. Compared with the traffic count for the various highways from
- 18 2006 through 2008 and the transportation commuting statistics in Lea County from the 2000
- 19 census data, the impact of this temporary increase in traffic during Phase 2 construction is
- considered to be MODERATE for the peak construction period on NM 483. During construction
   of Phase 2 mitigation could include staggering the construction and operations shifts,
- 21 or Fhase 2 milligation could include staggering the construction and operations shifts,
   22 encouraging carpooling or providing vans to transport construction workers from remote
- 23 locations. Mitigation would reduce the impacts from MODERATE to SMALL.
- After Phase 2 is operational, there would be a maximum of 40 additional round trips per day due
- to operation workers, resulting in an additional 80 vehicles on the area highways per day which
- 26 would not exceed the design capacity of the roadways. The NRC staff finds that operational
- 27 traffic would have a SMALL impact on the local transportation pattern.
- During Phase 2 operations, the number of radiological shipments (including  $DUO_2$  and LLW) per year would increase from 145 -155 shipments of  $DUO_2$  (IIFP, 2011b) during Phase 1 with a total of approximately 700 radiological shipments (IIFP, 2011b) total, to 450 500 shipments of DUO
- of approximately 700 radiological shipments (IIFP, 2011b) total, to 450-500 shipments of DUO<sub>2</sub>
   (IIFP, 2011b) during Phase 2 with a total of approximately 2,150 radiological shipments (IIFP,
- 32 2011b). The number of non-radiological shipments is not expected to change from 1,950
- 33 shipments. Therefore during Phase 2 operations, a total of 4,100 shipments are estimated
- 34 annually or approximately 16 round trips per day. Compared with the transportation commuting
- 35 statistics in Lea County from the 2000 census data and the AADT on the specific highways, the
- 36 NRC staff finds that this increase in traffic from operational deliveries and waste removal would
- be SMALL for Phase 2 operations. One mitigation measure to be considered by IIFP is to
- 38 schedule operations worker shift changes and truck shipments for off-peak traffic periods, when
- 39 practical.
- The URENCO USA/LES Uranium Enrichment facility truck shipments of feed, product, and
  waste materials (including DUF<sub>6</sub>) could result in 2 LCFs to the general population over the life of
  the facility due to vehicle emissions and fewer than 0.03 LCF due to direct radiation. All rail
  shipments of feed, product, waste materials, and empty cylinders were estimated to result in
  fewer than 0.08 LCF to the general population over the life of the facility, and 0.1 LCF from
- 45 direct radiation (NRC, 2005a).

- 1 Some adverse transportation impacts are expected as a result of moving the transuranic wastes
- 2 from sites across the country to the WIPP. One of the official WIPP routes is US 62/180, which
- 3 runs along the southern boundary of the proposed IIFP facility site. DOE estimated that the
- 4 non-radiological impacts of transportation related to WIPP operations would result in
- 5 approximately one traffic fatality and less than one death from pollution health effects.
- Radiological impacts associated with WIPP-related accident-free transportation are expected to 6
- 7 be much less than 1 LCF (DOE, 2009).

8 The radiological impacts associated with combined Phase 1 and Phase 2 operations would

9 result in a total population dose of 1.7 person-Sv (170 person-rem) annually. Statistically, this

10 dose could result in 0.10 LCFs annually. When combined with the radiological transportation

impacts from operation of the LES (0.1 LCFs over the facility life) and radiological transportation 11

- 12 impacts from the WIPP (less than 1 LCF annually), the NRC staff finds that the cumulative radiological impacts from transportation would be SMALL (less than 1 LCF annually) 13
- 14 (IIFP, 2009a).

#### 15 4.2.2.10 Noise

16 As discussed in Section 3.11.2, there are no noise sensitive receptors in close proximity to the

17 proposed IIFP facility. The nearest commercial facility is the Xcel Energy Cunningham

Generating Station, approximately 1.6 km (1 mi) west of the proposed site. The nearest 18

19 residence is approximately 2.6 km (1.6 mi) northwest of the site and there are no recreational

20 facilities areas within 8.0 km (5.0 mi) of the proposed site. Because of the absence of any

21 sensitive noise receptors, no noise impacts are anticipated during preconstruction activities and

22 Phase 2 construction activities and no cumulative impacts would occur.

23 Cumulative impacts from all site noise sources would remain at or below HUD guidelines of

65 dBA Ldn (24 CFR 51), and the EPA guidelines of 55 dBA Ldn, (EPA, 1974) at the site 24

25 boundary during IIFP facility construction and operation. Therefore, the NRC staff concludes

26 that the cumulative noise of all site construction and operation activities, even when considered 27 in conjunction with surrounding regional energy production facilities would have a SMALL

28 impact and to only those receptors closest to the site boundary.

#### 29 4.2.2.11 Public and Occupational Health

30 The preconstruction activities have the potential to cause industrial accidents, material-handling

accidents, falls, etc., that could result in temporary injuries, long-term injuries and/or disabilities, 31

32 and even fatalities. The proposed activities are not anticipated to be any more hazardous than

33 the construction activities discussed in Section 4.1.1.11. The preconstruction workforce would

34 be smaller than the construction workforce and the duration of preconstruction would be less than that of construction. Less than six nonfatal injuries and no fatalities (less than one fatality)

35

36 are expected during preconstruction activities. Therefore, the NRC staff concludes that

preconstruction health and safety impacts would be SMALL. 37

38 The Phase 2 construction activities have the potential to cause industrial accidents, material-

39 handling accidents, falls, etc., that could result in temporary injuries, long-term injuries and/or

40 disabilities, and even fatalities. The proposed activities are not anticipated to be any more

41 hazardous than the construction activities discussed in Section 4.1.1.11. The Phase 2

42 construction workforce would be slightly larger than the Phase 1 construction workforce, and

43 less than 13 nonfatal injuries and no fatalities (less than 1 fatality) are expected during Phase 2

44 construction activities.

- 1 Once operational, the workforce at the IIFP facility would increase from 140 for Phase 1
- 2 operations to 180 for Phase 1 and Phase 2 operations. Statistically, this would increase the
- 3 potential number of both nonfatal and fatal occupational injuries by approximately 10 -
- 4 15 percent. Overall, less than seven nonfatal injuries and no fatalities (less than 1 fatality) are
- 5 expected annually during the proposed operation of Phase 1 and Phase 2.

6 The NRC staff finds that radiological impacts associated with operation of the Phase 2 facility

- 7 would be SMALL. The differential in the total population dose between the integrated Phase 1
- 8 and Phase 2 operations and Phase 1 operations alone would be an increase of  $2.33 \times 10^{-4}$
- 9 person-Sv/yr (2.33 ×10<sup>-2</sup> person-rem/year). The differential in the dose to the MEI would be 10  $1.62 \times 10^{-8}$  person-Sv/yr (1.62 ×10<sup>-6</sup> rem/yr). The differential between the two operational
- 10 1.62 ×10<sup>-1</sup> person-SV/yr (1.62 ×10<sup>-1</sup> rem/yr). The differential between the two operational 11 phases for the dose to the nearest resident would be  $1.18 \times 10^{-8}$  Sv/yr (1.18 ×10<sup>-6</sup> rem/year)
- 12 (IIFP, 2011a). The difference, therefore, between operational phases is very low.
- 13 The types of postulated accidents and release scenarios for the Phase 2 facility would not differ
- 14 from those already addressed in Phase 1 operations because Phase 2 operations only add
- 15 inventory and capacity; no new types of chemical or radiological risks would be added. As
- 16 such, the types of accidents and the description of postulated accidents for the Phase 1 facility
- 17 would be representative of the range of credible accidents associated with the Phase 2 facility.

18 Therefore, the NRC staff concludes that the cumulative impacts to occupational and public

- 19 health from preconstruction, the proposed action, and Phase 2 construction and operations
   20 would be SMALL
- 20 would be SMALL.

## 21 4.2.2.12 Waste Management

As discussed in Section 4.1.1.12, the NRC staff finds that the quantities of wastes generated during construction of the proposed IIFP facility would result in SMALL impacts that could be managed effectively. Approximately 300-500 kg (650-1,100 lbs) of solid waste and 270–820 kg (600-1,800 lbs) of hazardous waste would be generated (INIS, 2011). Preconstruction activities are expected to generate waste types similar to and with volumes less than those estimated for construction (IIFP, 2011a). No radiological wastes would be generated during preconstruction.

- As a point of comparison, the operation of the National Enrichment Facility would generate
- 29 approximately 172,500 kg (380,400 lbs) of solid nonradioactive waste annually, including
- 30 approximately 1,900 L (500 gal) of hazardous liquid wastes (NRC, 2005a). Approximately
- 31 87,000 kg (191,800 lbs) of radiological and mixed waste would be generated annually, of which
- 32 approximately 50 kg (110 lbs) would be mixed waste. When added to the wastes from other
- 33 waste generators, such as the National Enrichment Facility, the NRC staff finds that the impacts
- 34 and cumulative impacts of disposal of hazardous and solid (nonhazardous) wastes from
- 35 preconstruction activities of the proposed IIFP facility would be SMALL.
- Phase 2 construction would necessitate connections to existing Phase 1 facilities and installation of additional autoclaves (IIFP, 2011b). Radiological materials would not be used in the construction of the Phase 2 facility. However, Phase 2 construction involving connections to Phase 1 facilities could result in generation of radioactive wastes. The construction waste types and volumes would be similar to those during Phase 1 construction. Tables 4-38 through 4-40 provide the estimated annual quantities of solid, hazardous, and radioactive wastes generated during Phase 2 construction.

#### 1 Table 4-38. Phase 2 Construction Solid Waste Generation

Waste Type	Estimated Annual Amount		
Air filters(vehicle)	23 – 45 kg		
	(50 – 100 lbs)		
Cardboard / packing	136 – 227kg		
	(300 – 500 lbs)		
Fiber drums	136 – 318 kg		
	(300 – 700 lbs)		
	295 – 590 kg		
Total	(650 – 1,300 lbs)		
Source: IIFP, 2011a			

2

#### 3 4

#### Table 4-39. Phase 2 Construction Hazardous Waste Generation

Waste Type	Estimated Annual Amount		
Adhesives, resins, caulking residues	54 – 109 kg		
	(120 – 240 lbs)		
Lead (batteries)	45 –113 kg		
	(100 – 250 lbs)		
Oil filters	45 – 91 kg		
	(100 – 200 lbs)		
Paints, thinners, solvents, organic residues	45 – 227 kg		
-	(100 – 500 lbs)		
Pesticides	45 – 68 kg		
	(100 – 150 lbs)		
Petroleum products, oils, lubricants residues	45 – 227 kg		
	(100 – 500 lbs)		
Total	281 – 835 kg		
	(620 – 1,840 lbs)		

5 6 7

#### Table 4-40. Phase 2 Construction Radioactive Waste Generation

Material	Estimated Annual Amount		
Scrap metal	1,800 – 2,700 kg		
	(4,000 – 6,000 lbs)		
Spent blasting sand	45 kg		
	(100 lbs)		
Wood trash (pallets)	450 – 680 kg		
	(1,000 – 1,500 lbs)		
Total	2,300 – 3,400 kg		
	(5,100 – 7,600 lbs)		

#### 8 Source: IIFP, 2011a.

- 9
- As described in Section 4.1.1.12, all construction wastes would be transferred offsite to licensed waste disposal facilities with adequate disposal capacity for the estimated volumes. Thus, it is

also anticipated by NRC staff that the waste management impacts from Phase 2 construction

13 would be SMALL.

14 The URENCO USA/LES Uranium Enrichment facility commenced initial operations on June 11,

15 2010 and full operations are expected in 2015. Projected waste volumes from the enrichment

16 facility operations include 173,000 kg/yr (380,400 lb/yr) of solid waste; 1,890 kg/yr (4,165 lb/yr)

17 of hazardous and mixed waste; and 87,000 kg/yr (191,800 lb/yr) of LLW (NRC, 2005b).  $DUF_6$  is

18 a waste product of the uranium enrichment process, and the URENCO USA/LES Uranium

1 Enrichment facility would be one of the likely  $DUF_6$  suppliers to the proposed IIFP facility. The

enrichment facility will produce depleted uranium at a rate of 627 cylinders or 7,800 metric
 tons/yr (NRC, 2005b). During Phase 1, the proposed IIFP facility would process 266 cylinders

3 tons/yr (NRC, 2005b). During Phase 1, the proposed IIFP facility would process 266 cylinder

4 annually of  $DUF_6$  as feed to the deconversion process.

5 Solid waste from the enrichment facility would be disposed of at the Lea County Landfill along 6 with waste from the proposed IIFP facility. The solid waste generated by the enrichment facility 7 would potentially increase the volume of wastes received at the landfill by less than 0.03 percent 8 (NRC, 2005b). That increase in combination with the highest IIFP annual solid waste 9 generation rate (during Phase 1 and Phase 2 operations) would result in less than 0.1 percent change in the waste received by the Lea County Landfill. Hazardous waste generated by the 10 enrichment facility (less than 1, 814 kg [2 tons] per year) and the proposed IIFP facility (up to 11 12 154 tons/yr during Phase 1 operations) represents less than 0.02 percent of the hazardous waste managed in the state of New Mexico (more than 1 million tons in 2009). The NRC staff 13 14 finds that the combined impacts of managing the solid and hazardous wastes generated by both 15 facilities on the available capacity would be SMALL.

16 In the final EIS for the URENCO USA/LES Uranium Enrichment facility (NUREG-1790; NRC,

17 2005a), NRC staff considered the impacts of conversion of the  $DUF_6$  from the enrichment

18 process (up to 15,727 cylinders over the operating life) to depleted  $U_3O_8$  and disposal of the

19 resulting Class A LLW in a licensed disposal facility. The NRC staff concluded that both the

environmental impacts of shallow land disposal such as the Energy Solutions site in Clive, Utah,
 and the effect on national disposal capacity for Class A LLW would be SMALL. The

21 and the effect of hational disposal capacity for Class A LLW would be SMALL. The 22 deconversion of DUF<sub>6</sub> by the proposed IIFP facility and disposal of the resulting DUO<sub>2</sub> as Class

A LLW represents a subset of the impacts previously considered in NUREG-1790 (NRC, 2005a)

24 (the oxide form of the converted depleted uranium waste, whether U<sub>3</sub>O<sub>8</sub> or UO<sub>2</sub>, would not

25 materially change the consequences). Therefore, the NRC staff concludes that the cumulative

26 effects of the management of depleted uranium wastes from the proposed IIFP facility and the

27 URENCO USA/LES Uranium Enrichment facility would be SMALL.

28 The wastes from Phase 2 construction would generate much less than 1 percent of the annual

wastes from the National Enrichment Facility (172,500 kg [380,400 lbs] of solid nonradioactive

waste and approximately 87,000 kg [191,800 lbs] of radiological and mixed waste). Based on
 available capacities at hazardous, solid, and radioactive waste treatment and disposal sites, and

32 the expectation that there would be no large developments in the Hobbs area that would cause

33 a significant increase in municipal waste disposal volume, the NRC staff finds that the

34 cumulative impacts from hazardous, solid, and radioactive waste generation would be SMALL.

35 As described in Section 4.1.2.12, the NRC staff finds that the impact of disposal of hazardous,

36 solid, and radioactive wastes from operation of the proposed Phase 1 IIFP facility at the

37 appropriate offsite facilities would be SMALL. Phase 2 operations would generate waste types

38 similar to those during Phase 1 operations. The hazardous waste volumes are expected to be

39 lower and LLW volumes higher than from the Phase 1 facility.

40 The cumulative LLW generation rate during combined Phase 1 and 2 operations would be about

41 three times higher than from Phase 1 alone. Most of that increase would result from tripling the

42 production of DUO<sub>2</sub>. The generation rate of other LLW streams (e.g., trash, waste drums and

43 pallets) would also increase with the expanded Phase 2 facility. Tables 4-41 through 4-43

44 provide the estimated annual waste quantities generated during combined Phase 1 and 2

45 operations, for solid, hazardous, and radioactive wastes, respectively.

The cumulative solid waste generation (up to 49,900 kg [55 tons] per year) would be 20 percent greater than during Phase 1 operations. Cumulative Phase 1 and 2 operations would result in an increase of approximately 0.07 percent in the waste that the Lea County landfill receives annually from all other sources. The NRC staff finds that this quantity of nonhazardous waste

5 material would result in SMALL impacts that could be managed effectively.

6 The quantity of cumulative hazardous waste could be as much as 46,300 kg (51 tons) per year

7 if a market for the  $CaF_2$  cannot be identified. As discussed in Section 4.1.1.12, hazardous

8 waste generators in New Mexico accounted for 978,554,778 kg (1,078,672 tons) of hazardous

9 waste in 2009 (EPA, 2010b). The maximum cumulative generation rate would result in an 10 increase of less than 0.005 percent in the hazardous waste generated in the State of New

11 Mexico.

12 DUO<sub>2</sub> and other radiological waste would be shipped offsite to licensed disposal facilities. As 13 shown in Table 4-43, up to 9,168,009 kg (10,106 tons) per year of LLW could be sent for disposal each year. Most of the estimated annual LLW generation (approximately 99 percent) 14 15 would be the DUO<sub>2</sub> produced by the deconversion process. Assuming 450 kg (1,000 lbs) per oxide drum, Phase 1 and 2 operations would result in 8,700 to 20,000 drums of material being 16 17 sent for disposal. This uranium oxide waste volume represents 3.1 percent to 7.2 percent of the 18 annual commercial waste volume currently received at the Energy Solutions facility in Clive, 19 Utah (NRC, 2010). The Clive facility accepts the majority of the United States' Class A waste 20 and is estimated to have capacity to accept this waste at current volume levels for more than 20 21 years (GAO, 2004). The NRC staff finds that the estimated generation of depleted uranium 22 oxide and other LLW from the Phase 2 deconversion process would result in SMALL impacts to 23 LLW disposal capacity.

24 The wastes generated during cumulative Phase 1 and 2 operations would be transferred offsite

to licensed waste facilities with adequate disposal capacity for the estimated volumes. Thus,

26 the NRC staff anticipates that the waste management impacts from cumulative operations

27 would be SMALL.

28 Table 4-41. Cumulative Solid Waste Generation – Phase 1 and 2 IIFP Facility

Material	Estimated Annual Amount
Clothing	68 – 136 kg
	(150 – 300 lbs)
Molecular sieve	136 – 227 kg
	(300– 500 lbs)
Municipal trash waste	32,659 – 48,988 kg
	(72,000 – 108,000 lbs)
Safety gear	181 – 363 kg
	(400 – 800 lbs)
Waste Glass	34 – 136 kg
	(75 – 300 lbs)
Total	33,078 – 49,850 kg
	(72,925 – 109,900 lbs)

29 Source: IIFP, 2011a

#### 1 Table 4-42. Cumulative Hazardous Waste Generation --- Phase 1 and 2 IIFP Facility

Material	Estimated Annual Amount
Aerosol cans, paints cans, bulbs	907 – 1,814 kg
	(2,000 – 4,000 lbs)
Calcium fluoride*	27,216 – 40,823 kg
	(60,000 – 90,000 lbs)
Lab chemicals	91 – 182 kg
	(200 – 400 lbs)
Oil sorb	1,361 – 3,175 kg
	(3,000 – 7,000 lbs)
Total*	29,574 – 45,994 kg
	(65,200 – 101,400 lbs)

2 3

Source: IIFP, 2011a

\*Includes calcium fluoride which would not be waste if sold.

#### Table 4-43. Cumulative Radioactive Waste Generation – Phase 1 and 2 IIFP Facility

Material	Estimated Annual Amount
Activated alumina	907 – 1,814 kg
	(2,000 – 4,000 lbs)
Air ventilation filters	29 – 45 kg
	(65 – 100 lbs)
Carbon	11,340 – 13,608 kg
	(25,000 – 30,000 lbs)
DUF <sub>4</sub> clinkers	2,268 – 4,536 kg
	(5,000 – 10,000 lbs)
Coke	3,629 – 5,443 kg
	(8,000 – 12,000 lbs)
Crushed drums	907 – 3,629 kg
	(2,000 – 8,000 lbs)
Dust collector bags	454 – 1,361 kg
	(1,000 – 3,000 lbs)
Ion exchange resin	907 – 1,814 kg
	(2,000 – 4,000 lbs)
Oxide for burial (plus drums)	3,946,258 – 9,071,858 kg
	(8,700,000 – 20,000,000 lbs)
Radioactive waste trash	31,752 – 45,359 kg
	(70,000 – 100,000 lbs)
Scrap metal	5,443 – 7,257 kg
	(12,000 – 16,000 lbs)
Sintered metal tubes	907 – 1,361 kg
	(2,000 – 3,000 lbs)
Sodium fluoride	907 – 1,814 kg
	(2,000 – 4,000 lbs)
Spent blasting sand	45 – 91 kg
	(100 – 200 lbs)
Wood trash (pallets)	1,361 – 5,443 kg
	(3,000 – 12,000 lbs)
Total	4,007,115 – 9,167,702 kg
	(8,834,165 – 20,211,300 lbs)

6 7

<sup>4</sup> 5

#### 1 4.3 No-Action Alternative

As presented in Section 2.2 of this draft EIS, the no-action alternative would be to not construct,
operate, and decommission the proposed IIFP facility in Lea County, near Hobbs, New Mexico.
As discussed in Section 2.1, IIFP expects to carry out preconstruction activities (i.e., site
preparation and non-safety related construction activities) prior to issuance of a license by NRC.
If NRC does not ultimately grant IIFP a license for the proposed plant, these would be activities
associated with the no-action alternative.

8 Preconstruction would be overseen by the NMED and Lea County, pursuant to applicable 9 permit requirements. NMED state permits would include those listed in Section 1.4, including stormwater controls, and erosion and sedimentation controls. A New Mexico Department of 10 11 Transportation right-of-way permit would be required in order to construct access to NM 483. 12 Lea County ordinances would require adherence to applicable building codes and fire code 13 standards. There could be additional activities at the proposed site in the future under the no-14 action alternative that could have (adverse or beneficial) impacts on the environment and 15 community. The impacts associated with these activities would depend on what IIFP would 16 decide to do with the proposed site or the improvements (e.g., access roads, buildings, etc.) 17 already constructed on the site, should the license not be granted. The conclusions presented 18 in this section for the no-action alternative address the impacts of denying the license, but do 19 not include the impacts of the NRC-approved preconstruction activities, which have been 20 discussed in Section 4.2.2. Cumulative Impacts.

21 Under the no-action alternative, as discussed in Section 2.2.1, commercial uranium enrichment 22 facilities would continue to store depleted uranium. DOE, which operated three gaseous diffusion plants near Oak Ridge, Tennessee, Piketon, Ohio, and Paducah, Kentucky, as part of 23 24 the process of enriching uranium for civilian and defense applications, and would continue to 25 deconvert its stockpiles of DUF<sub>6</sub>. In the future, DOE deconversion technology and recently constructed deconversion plants at Paducah and Piketon would become available to deconvert 26 commercial DUF<sub>6</sub>. However, this would only occur when all of the DOE's DUF<sub>6</sub> stockpiles at 27 28 Oak Ridge, Portsmouth, and Paducah are deconverted which is projected to take 25 years. 29 Therefore, the no-action alternative would involve long term storage of depleted uranium at 30 commercial enrichment facilities until such time as DOE could accept DUF<sub>6</sub> from facilities other 31 than its own.

32 As discussed in Section 2.2.2, other alternatives, including Alternative Sites, Alternative 33 Technologies, Overseas Shipment, Indefinite Storage, or deconversion at the commercial 34 enrichment plants, have been dismissed for various reasons, and it is, therefore, assumed that 35 none of those alternatives would occur. The environmental impacts of deconversion 36 alternatives involving other sites and technologies would have impacts similar to or greater than 37 the impacts from the Proposed Action. Alternatives involving overseas shipment would involve 38 unreasonable shipment costs, increased potential for adverse transportation-related impacts, 39 and potentially unacceptable risks. Indefinite storage is not practical or reasonable compared to the benefits of added commercial fluoride product and increased safety afforded by the 40 41 deconversion process. Deconversion onsite at commercial uranium enrichment facilities is not 42 feasible, considering technological and marketing advantages of using existing DOE facilities 43 and/or the proposed IIFP facility. Therefore, the no-action alternative is limited to the Proposed 44 Action, and its affiliated positive or adverse effects, not occurring.

- 1 The no-action alternative assumes that preconstruction occurred within the 16-ha (40-ac) facility
- and that fencing was erected around the 259-ha (640-ac) proposed IIFP site. Impacts from the
- 3 no-action alternative to affected resources are as follows:

LAND USE: If the fencing was not removed, it would restrict cattle grazing. Other land uses in
the vicinity of the site would be unaffected. A Site Redress Plan (SRP) could be required by
NRC. The SRP could require the site to be restored to original grade and condition, including
removal of fencing. The NRC staff finds that impacts to local land use would be SMALL,
because of the amount of land adversely affected compared to the large amount of land

- 9 available in the vicinity.
- HISTORIC AND CULTURAL RESOURCES: For the same reasons as described for the
   proposed action, the NRC staff finds that impacts to historic and cultural resources would be
   SMALL and would result in no effect on historic properties, districts, resources or significant
- 13 historic/precontact archaeological sites.
- 14 VISUAL RESOURCES: The existing character of the area would be altered only within the
- 15 preconstruction area perimeter and access road. This disturbance would be limited to less than
- 16 ten percent of the Section 27 (IIFP) site, and the NRC could require that all structures be
- 17 removed. Therefore, the NRC staff finds that impacts would be SMALL.

18 CLIMATE, METEOROLOGY, AND AIR QUALITY: Impacts to air quality from preconstruction

- activities would be small, localized, and temporary. Local and global atmospheric conditions
   would not be altered noticeably, and the NRC staff finds that impacts to air quality would be
   SMALL.
- GEOLOGY, MINERALS, AND SOILS: Land disturbance from preconstruction clearing, grading,
   and excavation would have occurred. For reasons discussed in Section 4.2.2.5, the NRC staff
   finds that the impacts would be SMALL.
- WATER RESOURCES: Consumptive use of water for preconstruction is anticipated (dust suppression and domestic use for workers). Water would be brought to the IIFP site by tanker trucks from the Hobbs municipal water system, which has adequate capacity. No surface water is present on the site, and so no impacts to surface water quality, including from sedimentation are expected. Water tanker trucks used for preconstruction would likely obtain water from groundwater wells within the region, near to, but not within the IIFP site. As indicated in Section 4.1.2.6.1, the NRC staff finds that impacts to surface water and groundwater would be SMALL.
- 32 ECOLOGICAL RESOURCES: Preconstruction would result in the loss of vegetation and 33 terrestrial habitat. Some wildlife may be destroyed. This disturbance would be limited to less 34 than 10 percent of the 259-ha (640-ac) site. If NRC requires an SRP, the site could be restored 35 to near original grade and condition, including replanting or re-seeding to allow vegetation to 36 reclaim the facility location. The NRC staff finds that impacts to ecological resources would be 37 SMALL.
- 38 SOCIOECONOMICS AND ENVIRONMENTAL JUSTICE: Any consequences of the
- 39 construction, operation, and decommissioning of the proposed IIFP facility (positive or adverse)
- 40 would not occur and socioeconomic conditions in the ROI would remain unchanged. Population
- 41 in the ROI would grow in accordance with current projections. The socioeconomic
- 42 characteristics of the region, including housing availability, school enrollment, availability of
- 43 health service resources, and law enforcement and firefighting resources, would not be affected

- 1 by the proposed action. The no-action alternative would not cause any high and adverse
- 2 impacts, including to low-income and minority populations. Therefore, there would not be any
- 3 environmental justice concerns. The NRC staff finds that impacts of no action on
- 4 socioeconomic conditions, including those of low-income and minority populations, in the region
- 5 would be SMALL.
- 6 TRAFFIC AND TRANSPORTATION: There would be no increased traffic as a result of the no-7 action alternative. The NRC staff finds that impacts to the regional and national traffic and 8 transportation system would be SMALL.
- NOISE: Temporary, slight increases in ambient noise levels in the immediate area of the facility
  would occur during preconstruction, however, other than those temporary increases in local
  noise, the no-action alternative would not affect ambient noise levels. No changes in land use
  plans or traffic are expected. Therefore, based on all of these considerations, the NRC staff
  finds that impacts to noise would be SMALL.
- 14 PUBLIC AND OCCUPATIONAL HEALTH: Except for the potential for construction-related
- 15 injuries during preconstruction, the no-action alternative would not affect public or occupational
- 16 health. Therefore, the NRC staff finds that impacts to public and occupational health would be
- 17 SMALL.
- 18 WASTE MANAGEMENT: The no-action alternative would not be expected to cause changes in
- 19 management of solid, hazardous, or mixed waste in the region. No radiologically contaminated 20 waste would be generated during preconstruction or to meet the requirements of the SRP, and,
- 21 therefore, the NRC staff finds that impacts to waste management, would be SMALL.
- ACCIDENTS: The no-action alternative would not cause accidents to occur within the IIFP facility. Therefore, the NRC staff finds that impacts from accidents would be SMALL.

#### 24 4.4 References

- (BEA, 2010) U.S. Department of Commerce, Bureau of Economic Analysis. 2010. RIMS II
   Multipliers (2002/2007) Table 1.5 Total Multipliers for Output, Earnings, Employment, and Value
- Multipliers (2002/2007) Table 1.5 Total Multipliers for Output, Earnings, Employment, and Value Added by Detailed Industry IIFP Socioeconomic Site (Type II). Economic and Statistics
- Administration, Washington, D.C. September, 2010. ADAMS Accession No. ML112720418.
- 29 (Biwer et al., 2001) Biwer, B. M., F. A. Monette, L.A. Nieves, and N. L. Ranek. 2001.
- 30 Transportation Impact Assessment for Shipment of Uranium Hexafluoride (UF<sub>6</sub>) Cylinders from
- 31 the East Tennessee Technology Park to the Portsmouth and Paducah Gaseous Diffusion
- 32 Plants, ANL/EAD/TM-112, Environmental Assessment Division, Argonne National Laboratory,
- 33 Argonne, II. October, 2001. Available at http://web.ead.anl.gov/uranium/pdf/ANL-EAD-TM-
- 34 112.pdf.
- (BLS, 2010a) U. S. Department of Labor, Bureau of Labor Statistics. 2010. "Workplace Injuries
  and Illnesses 2009;" October 21, 2010. Available at http://www.bls.gov/news.release/archives/
  osh 10212010.pdf. Accessed on March 15, 2011. ADAMS Accession No. ML112720427.
- 38 (BLS, 2010b) U. S. Department of Labor, Bureau of Labor Statistics. 2010. National Census of
- 39 Fatal Occupational Injuries, in 2010 (preliminary results). August 19, 2010. Available at
- 40 http://www.bls.gov/news.release/pdf/cfoi.pdf. Accessed on March 3, 2011. ADAMS Accession
- 41 No. ML 112720434.

1 (BMI, 1981) Battelle Memorial Institute. 1981. Migration and Residential Location of Workers at

2 Nuclear Power Plant Construction Sites; Forecasting Methodology (Volume 1) and Profile

3 Analysis of Worker Surveys (Volume 2), NUREG/CR-2002, PNL-3757, prepared by Pacific

- 4 Northwest Laboratory for U. S. Nuclear Regulatory Commission. April 1981. ADAMS
- 5 Accession No. ML 112840173.
- 6 (CDC, 2010) Centers for Disease Control and Prevention. 2010. "Deaths: Final Data for 7 2007," National Vital Statistics Reports, Volume 58, Number 19. May 20, 2010. ADAMS
- 8 Accession No. ML112720451.
- 9 (Crone and Wheeler, 2000) Crone, A. J. and Wheeler, R. L. 2000. Data for Quaternary Faults,
- 10 Liquefaction Features, and Possible Tectonic Features in the Central and Eastern United
- 11 States, East of the Rocky Mountain Front. U.S. Geological Survey Open File Report 00-0260.
- 12 Available at http://pubs.usgs.gov/of/2000/ofr-00-0260/ofr-00-0260.pdf. ADAMS Accession No.
- 13 ML103080519.
- 14 (DOE, 2000) U.S. Department of Energy. 2000. Evaluation of the Acceptability of Potential
- 15 Depleted Uranium Hexafluoride Conversion Products at the Envirocare Disposal Site.
- 16 ORNL/TM-2000/355. December 2000. ADAMS Accession No. ML071130404
- 17 (DOE 2004a) U.S. Department of Energy. 2004. Final Environmental Impact Statement for
- 18 Construction and Operation of a Depleted Uranium Hexafluoride Conversion Facility at the
- 19 Paducah, Kentucky Site, DOE/EIS-0359. Washington, D.C., June 2004. ADAMS Accession
- 20 No. ML050380331.
- 21 (DOE 2004b) U.S. Department of Energy. 2004. Final Environmental Impact Statement for
- 22 Construction and Operation of a Depleted Uranium Hexafluoride Conversion Facility at the
- 23 Portsmouth, Ohio Site, DOE/EIS-0360, Washington, D.C., June 2004. ADAMS Accession No.
- 24 ML050380334
- 25 (DOE, 2008) U. S. Department of Energy. 2008. Final Complex Transformation Supplemental
- 26 Programmatic Environmental Impact Statement, Volume II, Chapter 6 (DOE/EIS-0236-S4).
- 27 Washington, D.C. Available at http://nepa.energy.gov/1017.htm. Accessed on August 16,
- 28 2010. ADAMS Accession No. ML 103430383.
- 29 (DOE, 2009) U.S. Department of Energy. 2009. Supplemental Analysis for the Waste Isolation
- 30 Pilot Plant Site-Wide Operations (DOE/EIS-0026-SA-07). Washington, D.C. Available at
- 31 http://www.wipp.energy/gov/libraryseis/DOE\_EIS-0026-SA-07\_May\_29\_2009.pdf. Accessed
- 32 August 16, 2010. ADAMS Accession No. ML 103430391.
- 33 (DOE, 2010) U.S. Department of Energy. 2010. WIPP Shipment and Disposal Information.
- Available at http://www.wipp.energy.gov/shipments.htm. Accessed August 16, 2010 and
- 35 October 29, 2010. ADAMS Accession No. ML 103430396.
- 36 (EPA, 1974) U. S. Environmental Protection Agency. 1974. Information on Levels of
- Environmental Noise Requisite to Protect Public Health and Welfare with an Adequate Margin of
   Safety," EPA/ONAC 550/9-74-004. March 1974. Available online at
- 39 http://www.nonoise.org/library/levels74/levels74.htm. Accessed on December 13, 2010.
- 40 ADAMS Accession No. ML110110692.

- 1 (EPA, 1995a) U.S. Environmental Protection Agency. 1995. Compilation of Air Pollutant
- 2 Emissions Factors, Fifth Edition and Supplements, AP-42. Office of Air Quality Planning and
- 3 Standards, Research Triangle Park, North Carolina. January 1995. . Available at
- 4 http://www.epa.gov/ttn/chief/ap42/index.html. Accessed May 18, 2011. ADAMS Accession No.
- 5 ML112720457.
- 6 (EPA, 1995b) U.S. Environmental Protection Agency. 1995. SCREEN3 Model User's Guide,
- 7 EPA-454/B-95-004, Office of Air Quality Planning and Standards, Research Triangle Park,
- 8 North Carolina. September 1995. Available at http://www.epa.gov/ttn/scram/userg/screen/
- 9 screen3d.pdf. Accessed May 18, 2011. ADAMS Accession No. ML071930125.
- 10 (EPA, 1999) U.S. Environmental Protection Agency. 1999. Risk Management Program
- 11 Guidance for Off-Site Consequence Analysis, EPA-550-B-99-009. Washington, D.C. April
- 12 1999. Available at http://www.epa.gov/oem/docs/chem/oca-all.pdf. ADAMS Accession No.
- 13 ML112720461.
- 14 (EPA, 2005) U.S. Environmental Protection Agency. 2005. EPA NONROAD Emissions Model
- 15 User's Guide. EPA420-R-05-013, Office of Transportation and Air Quality. December 2005.
- Available at http://www.epa.gov/otaq/models/nonrdmdl/nonrdmdl2005/420r05013.pdf.
- 17 Accessed May 18, 2011. ADAMS Accession No. ML112720500 and ML112720491.
- 18 (EPA, 2009a) U.S. Environmental Protection Agency. 2009. Motor Vehicle Emission Simulator
- 19 (MOVES) 2010 User Guide, EPA-420-B-09-041, Office of Transportation and Air Quality.
- 20 December 2009. Available at http://www.epa.gov/otaq/models/moves/420b09041.pdf.
- 21 Accessed May 18, 2011.
- 22 (EPA, 2009b) U.S. Environmental Protection Agency. 2009. U.S. Environmental Protection
- 23 Agency. 2009. County Air Quality Report Criteria Air Pollutants for Eddy, Lea, and Sandoval
- Counties, New Mexico, and El Paso County, Texas. Washington, D.C., January 10, 2009.
- Available at http://www.epa.gov/oar/data/geosel.html. Accessed on May 31, 2011.
- 26 (EPA, 2010a) U.S. Environmental Protection Agency. 2010. Inventory of U.S. Greenhouse Gas
- 27 Emissions and Sinks: 1990–2008. Executive Summary. April 15, 2010.
- http://www.epa.gov/climatechange/emissions/usgginv\_archive.html. Accessed March 10, 2011.
   ADAMS Accession No. ML112710366.
- 30 (EPA, 2010b) U.S. Environmental Protection Agency. 2010. "The National Biennial RCRA
- 31 Hazardous Waste Report (Based on 2009 Data)". Available at:
- 32 http://www.epa.gov/wastes/inforesources/data/br09/index.htm. ADAMS Accession No.
- 33 ML112720562.
- 34 (FAA, 1992) U.S. Department of Transportation, Federal Aviation Administration. 1992.
- 35 Change 2 to Obstruction Marking and Lighting. Advisory Circular. AC No. 70/7460-1H. July 15,
- 36 1992. Available online: http://wireless.fcc.gov//antenna/documentation/faadocs/7460-1H.pdf.
- 37 Accessed March 2, 2011. ADAMS Accession No. ML112720574.
- 38 (GAO, 2004) U.S. Government Accountability Office. 2004. Low-Level Radioactive Waste:
- 39 Disposal Availability Adequate in the Short Term, But Oversight Needed to Identify Any Future
- 40 Shortfalls. Report to the Chairman, Committee on Energy and Natural Resources, U.S.
- 41 Senate.GAO-04-604. June 2004. Available at http://www.gao.gov/new.items/d04604.pdf.
- 42 ADAMS Accession No. ML042010144.

- 1 (GL Environmental, 2010) GL Environmental, Inc. 2010. Existing Groundwater Condition in
- 2 Section 27, Range 18 South, Township 36 East. Prepared for International Isotopes Fluorine
- 3 Products. ADAMS Accession No. ML112720073.
- 4 (IIFP, 2009a) International Isotopes Fluorine Products. 2009. Fluorine Extraction Process and
- 5 Depleted Uranium De-conversion Plant (FEP/DUP) Environmental Report. ER-IFP-001,
- 6 Revision A. December 27, 2009. ADAMS Accession No. ML100120758.
- 7 (IIFP, 2009b) International Isotopes Fluorine Products, Inc. 2009. Fluorine Extraction Process
- 8 & Depleted Uranium De-conversion Plant (FEP/DUP) Integrated Safety Analysis Summary,
- 9 Revision A. December 23, 2009. ADAMS Accession No. ML100630501.
- 10 (IIFP, 2011a) International Isotopes Fluorine Products. 2011. Fluorine Extraction Process and
- 11 Depleted Uranium De-conversion Plant (FEP/DUP) Official Responses to Environmental Report
- 12 RAIs, Revision A. March 31, 2011. ADAMS Accession No. ML100970481.
- 13 (IIFP, 2011b) International Isotopes Fluorine Products. 2011. Fluorine Extraction Process and
- 14 Depleted Uranium De-conversion Plant (FEP/DUP) Official Responses to Talking Points
- 15 Regarding the Environmental Report. May 24, 2011. ADAMS Accession No. ML111530402.
- 16 (INIS, 2011) International Isotopes, Inc. 2011. "International Isotopes Inc. Provides an Update
- 17 Summary on the Progress of the Uranium Deconversion and Fluorine Extraction Processing
- 18 Facility" Press Release. Idaho Falls, ID, February 7, 2011. Available online:
- 19 http://www.intisoid.com/wp-content/uploads/2010/08/INISAnnouncesContinuedProgress
- TowardstheLicensingand-Construction.pdf. Accessed March 28, 2011. ADAMS Accession No.
   ML112710381.
- 22 (ISCORS, 2002) Interagency Steering Committee on Radiation Standards. 2002. Estimating
- 23 Radiation Risk from Total Effective Dose Equivalent (TEDE). ISCORS Technical Report 2002-
- 24 02, Final Report. Washington, D. C. ADAMS Accession No. ML112720579.
- 25 (Johnson and Michelhaugh, 2003) Johnson, P. E. and R. D. Michelhaugh. 2003.
- Transportation Routing Analysis Geographic Information System (TRAGIS) User's Manual. Oak
   Ridge National Laboratory, Oak Ridge, Tennessee. June, 2003.
- 28 (Leedshill-Herkenhoff et.al., 2000) Leedshill-Herkenhoff, Inc., John Shomaker & Associates,
- 29 Inc., and Montgomery and Andrews. 2000. Region 16: Lea County Regional Water Plan.
- 30 Prepared for the Lea County Water User's Association. Available at
- 31 http://www.ose.state.nm.us/isc\_regional\_plans16.html. Accessed July 25, 2010.
- 32 (Machette et al., 2000) Machette, M.N., Personius, S.F., Kelson, K.I., Haller, K.M., and R.L.
- 33 Dart. 1998. Map of Quaternary Faults and Folds in New Mexico and Adjacent Areas. U.S.
- 34 Geological Survey Open File Report 98-521 (Revised 2000). ADAMS Accession No.
- 35 ML103080536.
- 36 (McCoy and Perry, 2004) McCoy, A.M., and R.L. Perry. 2004. Second Draft, Lea County Deep
- Aquifer Study. Prepared for Lea County Water Users Association. John Shomaker &
   Associates, Inc. ADAMS Accession No. ML103080447.
- 39 (Neuhauser and Kanipe, 2003) Neuhauser, K. S. and F. L. Kanipe. 2003. RADTRAN 5 User
- 40 Guide. SAND2000-2354. Sandia National Laboratory, Albuquerque, New Mexico. July 7,
- 41 2003.

- 1 (NMDOT, 2009) New Mexico Department of Transportation. Consolidated Highway Database
- 2 (CHDB). Website no longer accessible online. Accessed April, 10, 2009. ADAMS Accession
- 3 No. ML112860287.
- 4 (NMED, 2009) New Mexico Environment Department, Solid Waste Bureau. 2009. New Mexico
  5 Solid Waste Annual Report, 2009. Available at http://www.nmenv.state.nm.us/swb/documents/
  2009FinalAR.pdf. Accessed September 23, 2009. ADAMS Accession No. ML112720586.
- 7 (NMED, 2010) New Mexico Environment Department. 2010. Frequently Asked Questions,
- 8 Proposed Greenhouse Gas Cap-and-Trade Rule, Updated June 8, 2010. Available at
- 9 http://www,nmenv.state.nm.us/aqb/ghg/documents/FAQ\_Rev06082010.pdf. Accessed August
- 10 17, 2010. ADAMS Accession No. ML 103430404.
- 11 (NMJC, 2011) New Mexico Junior College. 2011. NMJC State of the College Report. Available
- 12 at http://www.nmjc.edu/assets/documents/NMJC State of the College Report 2011.pdf.
- Accessed March 10, 2011. ADAMS Accession No. ML112720596. (NMOSE, 2009a) New
- 14 Mexico Office of the State Engineer. 2009. Lea County Underground Water Basin Guidelines
- 15 for Review of Water Right Applications. Adopted September 16, 2009. Available at
- 16 http://www.ose.state.nm.us/PDF/RulesRegsGuidelines/LeaCounty/ LeaCountyGuidelines-2009-
- 17 09-16.pdf. Accessed July 29, 2010. ADAMS Accession No. ML103080986.
- 18 (NMOSE, 2009b) New Mexico Office of the State Engineer. 2009. Documentation of the Lea
- 19 County Underground Basin Guidelines for the Review of Water Right Applications. December
- 20 1, 2009. Available at http://www.ose.state.nm.us/PDF/RulesRegsGuidelines/LeaCounty/
- 21 GuidelineBasis-LeaCo-Report-2009-12-01.pdf. Accessed March 1, 2011. ADAMS Accession
- 22 No. ML112720601.
- (NMOSE, 2010) New Mexico Office of State Engineer. 2010. Lea County Wells with Well Logs.
   Available at http://nmwrrs.ose.state.nm.us/nmwrrs/index.html. Accessed July 29, 2010.
- 25 (NRC, 1977) U. S. Nuclear Regulatory Commission. 1977. Final Environmental Impact
- 26 Statement on the Transportation of Radioactive Material by Air and Other Modes, NUREG/CR-27 0170. Office of Standards Development. Washington, D.C. December 1977.
- 28 (NRC, 1990) U.S. Nuclear Regulatory Commission. 1990. Control Room Habitability System
  29 Review Methods, NUREG/CR-5659. Division of Safety Resolution. Washington, D.C.
  30 December, 1990.
- (NRC, 1991) U.S. Nuclear Regulatory Commission. 1991. Chemical Toxicity of Uranium
   Hexafluoride Compared to Acute Effects of Radiation, Final Report, NUREG-1391. Office of
   Nuclear Regulatory Research. Washington, D.C. February 1991.
- 34 (NRC, 1998) U.S. Nuclear Regulatory Commission. 1998. Nuclear Fuel Cycle Facility Accident
   35 Analysis Handbook, NUREG/CR-6410. Office of Nuclear Regulatory Research. Washington,
   36 D.C., March 1998.
- (NRC, 2003) U.S. Nuclear Regulatory Commission. 2003. Environmental Review Guidance for
   Licensing Actions Associated with NMSS Programs, Final Report, NUREG-1748. Division of
   Waste Management, Office of Nuclear Material Safety and Safeguards. Washington, D.C.,
- 40 August 2003. ADAMS Accession No. ML032450279.

- 1 (NRC, 2005a) U. S. Nuclear Regulatory Commission. 2005. Final Environmental Impact
- 2 Statement for the National Enrichment Facility in Lea County, New Mexico NUREG-1790.
- 3 Office of Nuclear Materials Safety and Safeguards. Washington, D. C. June 2005. ADAMS
- 4 Accession No. ML051730238 and ML051730292.
- 5 (NRC 2005b) U. S. Nuclear Regulatory Commission. 2005. Safety Evaluation Report for the 6 National Enrichment Facility in Lea County, New Mexico, Louisiana Energy Services NUREG-
- 7 1827. Office of Nuclear Materials Safety and Safeguards. Washington D.C. June 2005,
- 8 (NRC, 2006) U.S. Nuclear Regulatory Commission. 2006. Consolidated Decommissioning
- 9 Guidance, NUREG-1757. Office of Nuclear Material Safety and Safeguards. Washington, D.C.,
- 10 September 2006.
- 11 (NRC, 2010) U.S. Nuclear Regulatory Commission. 2010. Low-Level Waste Disposal
- 12 Statistics. Ávailable at http://www.nrc.gov/waste/llw-disposal/licensing/statistics.html. Accessed 13 February 26, 2011.
- 14 (NRC, 2011) U.S. Nuclear Regulatory Commission 2011, "Revised Table 4-35." Personal
- 15 communication between A. Malliakos, NRC and T. Harvey, et al., Straughan Environmental.
- 16 August 9, 2011.
- 17 (Saricks and Tompkins, 1999) Saricks, C. L. and M. M. Tompkins. 1999. State-level Accident
- 18 Rates of Surface Freight Transportation: a Re-examination, ANL/ESD/TM-150. Argonne
- 19 National Laboratory, Argonne, Illinois. April, 1999. ADAMS Accession No. ML112720605.
- 20 (SORA, 2011) SORA. 2011. Lesser Prairie-Chicken Survey on the International Isotopes
- Fluorine Products Project Site-2011. Prepared for: International Isotopes, Inc. May 24, 2011.
   ADAMS Accession No. ML112720317.
- (TRB, 2000) Transportation Research Board. 2000. Highway Capacity Manual 2000, 3<sup>rd</sup>. Ed.
   National Academy of Sciences Research Council. Washington, D.C., 2000.
- 25 (UNM, 2010) University of New Mexico. 2010. Lea County Crash History for the New Mexico
- Traffic Safety Bureau, August 19, 2010. Available at http://www.unm.edu/~dgrint/CountyCrash
   History/cny0609/LeaCounty.html. Accessed March 11, 2011. ADAMS Accession No.
- 28 ML112720608.
- 29 (USCB, 2010a). U.S. Census Bureau. 2010. American Factfinder. New Mexico Fact Sheet.
- 30 2005-2009 American Community Survey 5-Year Estimates. Available online at
- 31 http://factfinder.census.gov. Accessed April 11, 2011. ADAMS Accession No. ML112720609.
- 32 (Yarger, 2009) Yarger, F. 2009. Seismic Probability in Lea County, NM: A Brief Analysis, New
- 33 Mexico Institute of Mining and Technology, New Mexico Center for Energy Policy. ADAMS
- 34 Accession No. ML103080942.

# 5.0 MITIGATION MEASURES AND COMMITMENTS

2 This chapter identifies possible measures to mitigate potential environmental impacts from the 3 proposed action, as required by Appendix A to Subpart A of 10 CFR 51. CEQ's regulation for 4 implementing NEPA at 40 CFR 1500.2 (f) requires Federal agencies to "[u]se all practicable 5 means consistent with the requirements of the NEPA and other essential considerations of 6 national policy to restore and enhance the quality of the human environment and avoid or 7 minimize any possible adverse effects of their actions on the quality of the human environment." 8 The CEQ regulations (40 CFR 1508.20) note that mitigation activities include those that 9 "(1) avoid the impact altogether by not taking a certain action or parts of an action; (2) minimize 10 impacts by limiting the degree or magnitude of the action and its implementation; (3) repair, 11 rehabilitate, or restore the affected environment: (4) reduce or eliminate impacts over time by 12 preservation or maintenance operations during the life of the action; or (5) compensate for the 13 impact by replacing or substituting resources or environments." As such, mitigation measures are those actions or processes (e.g., process controls and management plans) that would be 14 15 implemented to control and minimize potential impacts associated with the proposed IIFP 16 facility.

17 IIFP must comply with applicable laws and regulations, including obtaining all required

18 construction and operating permits, and decommissioning requirements. Chapter 5

19 summarizes the mitigation measures that were proposed by IIFP (IIFP, 2009). The proposed

20 mitigation measures do not include environmental monitoring activities. Environmental

21 monitoring activities are described in Chapter 6 (Environmental Measurements and Monitoring

Programs). The NRC staff has reviewed the mitigation measures proposed by IIFP and has
 concluded that the mitigation measures would reduce or minimize impacts.

24 IIFP identified measures in its Environmental Report and in responses to Requests for Additional Information that would mitigate environmental impacts associated with the proposed 25 26 action (IIFP, 2009; IIFP, 2011). Table 5-1 lists measures proposed to mitigate the impacts of 27 construction. Table 5-2 lists measures proposed to mitigate the impacts of operations. These 28 measures do not preclude additional mitigation that may be considered by IIFP based upon 29 consultations with regulatory agencies other than NRC. In a letter to the NRC dated June 21, 30 2011, the NMGF recommended additional mitigation measures such as a noxious weed 31 management plan, protective screening of all open stacks and vents to exclude birds or bats, 32 and designing stormwater retention ponds to exclude wildlife or to provide a means of escape 33 from the ponds. A copy of this letter is included in Appendix B Consultation / Coordination) of 34 this EIS.

35

1

Summary of Potential Mitigation Measures Proposed by IIFP for Construction (including preconstruction Table 5-1. activities)

Impact Area	Activity	Mitigation Measures
Land Use	Land disturbance	<ul> <li>The construction footprint would be minimized to the extent possible.</li> <li>After construction is complete, disturbed areas of the site would be stabilized with native, drought-resistant landscaping; and areas expected to handle regular vehicular and pedestrian traffic would be stabilized with pavement or gravel.</li> <li>To the extent possible utilities would be placed within existing rights-of-way.</li> </ul>
Historic and Cultural Resources	Disturbance of historic and cultural resources eligible for listing on the National Register of Historic Places (NRHP)	<ul> <li>In the event that human remains or items of archaeological significance were discovered during construction, IIFP would cease work in the area around the discovery and notify the NM SHPO and Native American Tribes, so that they could determine the appropriate measures to identify, evaluate, and treat these discoveries.</li> <li>Avoidance and data collection are the two most common forms of mitigation for sites considered eligible based on NRHP. When possible, avoidance is the preferred alternative because the site is preserved in place and mitigation costs are minimized. When avoidance is not possible, data collection becomes the preferred alternative. Data collection proceeds is not possible, data collection becomes the preferred alternative. Data collection proceeds appropriate regulatory agencies. The plan would describe the expected data content of the sites and how data would be collected, analyzed, and reported. A treatment/mitigation plan would be developed by IIFP, if necessary.</li> </ul>
Visual Resources	Change in visual character	<ul> <li>Native, drought-resistant landscaping would be used to limit visual impacts.</li> <li>Disturbed areas would be promptly re-vegetated or covered</li> </ul>
Water Resources	Runoff	<ul> <li>Stormwater would be controlled at the proposed facility during preconstruction and construction by complying with the NPDES Construction General Permit requirements and by applying BMPs as detailed in the Stormwater Pollution Prevention Plan.</li> <li>Construction equipment would be in good repair and without visible leaks of oil, grease, or hydraulic fluid, and would be periodically maintained and inspected.</li> <li>BMPs would be used for dust control associated with excavation and fill operations during construction. Water conservation would be considered when deciding how often dust suppression sprays would be placed at entrance/exits where an unpaved construction access road intersects a publicly maintained road.</li> <li>Stormwater basins would be designed to facilitate the prompt, systematic sampling of runoff in the event of any special needs.</li> </ul>

 Table 5-1.
 Summary of Potential Mitigation Measures Proposed by IIFP for Construction (including preconstruction activities) (Continued)

	1	
Impact Area	Activity	Mitigation Measures
Water Resources (continued		<ul> <li>A spill control program would be implemented for accidental oil spills. An SPCC Plan would be prepared prior to the start of construction or prior to the storage of oil on site in excess of <i>de minimis</i> quantities and would contain the following information:</li> <li>Identification of potential significant sources of spills and a prediction of the direction and quantity of flow that would result from a spill from each source</li> <li>Identification of the containment-type or diversionary structures such as dikes, berms, culverts, booms, sumps, and diversion basins used at the facility to prevent discharged oil from reaching the surrounding environment</li> <li>Procedures for inspection of potential sources of spills and spill containment/diversion structures</li> <li>As part of the SPCC Plan, other measures would include control of drainage of rain water from dike areas, containment of oil and diesel fuel in bulk storage tanks, above-ground tank integrity testing, and oil and diesel fuel in bulk storage tanks, as appropriate.</li> <li>Sanitary wastes generated during site construction would be handled by portable systems until the plant sanitary waste treatment facility was available for use.</li> </ul>
Air Quality	Fugitive dust and point-source releases of criteria pollutants	<ul> <li>Construction BMPs would minimize fugitive dust: Water or dust suppressants would be used to control dust on dirt roads. Water conservation will be considered when deciding how often dust suppression sprays would be applied.</li> <li>Designate personnel to monitor dust emissions and direct increased watering where necessary.</li> <li>Implement monitoring and inspection programs to identify equipment malfunction so that corrective action can be taken promptly.</li> <li>Work practices would prevent or reduce air emissions releases.</li> <li>Beds of open-bodied trucks transporting materials likely to give rise to airborne dust would be covered when in motion.</li> <li>Construction equipment and related vehicles would be equipped with standard pollution control devices and maintained in good working order.</li> </ul>
Geology, Minerals, and Soil	Soil disturbance	<ul> <li>Erosion impacts due to site clearing and grading would be mitigated by use of construction and erosion control BMPs.</li> <li>The construction footprint would be minimized to the extent possible.</li> <li>Disturbed soils would be stabilized by placing crushed stone on areas of concentrated runoff to reduce potential for erosion and sedimentation.</li> </ul>

Table 5-1. Summary of Potential Mitigation Measures Proposed by IIFP for Construction (including preconstruction

activities) (Continued)	(þe	
Impact Area	Activity	Mitigation Measures
Geology, Minerals, and Soil (Continued)		<ul> <li>Earthen berms, dikes, and sediment fences would be installed as necessary to limit suspended solids in runoff.</li> </ul>
		<ul> <li>Cleared areas not covered by structures or pavement would be stabilized by acceptable means as soon as practical.</li> </ul>
		<ul> <li>Watering or dust suppressants would be used to control fugitive dust and prevent loss of topsoil.</li> </ul>
		<ul> <li>The facility would be designed and constructed to collect surface runoff in temporary detention basins.</li> </ul>
		<ul> <li>Standard drilling and blasting techniques, if required, would be used to minimize impacts to bedrock, reducing the potential for over-excavation and thereby minimizing damage to the surrounding rock.</li> </ul>
		<ul> <li>Drainage culverts and ditches would be stabilized and lined with rock aggregate to reduce flow velocity and trap sediments.</li> </ul>
		<ul> <li>Soil stockpiles would be constructed in a manner to reduce erosion.</li> </ul>
		<ul> <li>Site slopes would be limited to a horizontal-to-vertical ratio of three to one.</li> </ul>
		<ul> <li>Excavated materials would be reused whenever possible.</li> </ul>
		<ul> <li>An SPCC Plan would be implemented.</li> </ul>
Waste Management	Waste generation and management	<ul> <li>The quantities of waste generated would be minimized by collecting and sorting waste for recycling or disposal.</li> </ul>
		<ul> <li>An assessment for each onsite waste storage area would be performed to identify and prevent potential accidental releases to the environment.</li> </ul>
		<ul> <li>Onsite waste storage facilities would be monitored and inspected on an established schedule to detect any leaks or releases to the environment, so that corrective action could be taken promptly.</li> </ul>
		<ul> <li>Waste that requires offsite storage, treatment, or disposal would be shipped to a licensed facility appropriate for the waste type and in compliance with State and Federal requirements.</li> </ul>
Ecological Resources	Disturbance to	<ul> <li>The construction footprint would be minimized to the extent possible.</li> </ul>
	plant and animal habitat	<ul> <li>Site stabilization practices would be implemented to reduce the potential for soil erosion and deposition of sediment into down slope wildlife and aquatic habitats.</li> <li>Unused open areas would be left undisturbed and managed for the benefit of wildlife.</li> </ul>

 Table 5-1.
 Summary of Potential Mitigation Measures Proposed by IIFP for Construction (including preconstruction activities) (Continued)

activities) (Continued)	ed)	
Impact Area	Activity	Mitigation Measures
Ecological Resources	Disturbance to plant and animal habitat (continued)	<ul> <li>Security lighting for all ground level facilities and equipment would be directed downward.</li> <li>The use of native plant species in disturbed areas for revegetation would enhance and maximize the opportunity for native wildlife habitat to be reestablished at the site.</li> <li>No herbicides would be used during construction</li> </ul>
Transportation	Dust deposition on roadways	<ul> <li>To control fugitive dust production, reasonable precautions would be taken to prevent particulate matter from becoming airborne, including the following actions:</li> <li>Use water or dust-suppressants to control dust on dirt roads and in clearing and grading operations and construction activities. Water conservation would be considered when deciding how often dust suppression sprays would be applied.</li> <li>Adequate containment methods would be used during excavation.</li> <li>Open-bodied trucks transporting materials likely to give rise to airborne dust would be considered.</li> <li>Disturbed areas would be stabilized or covered promptly once earth moving activities are completed.</li> <li>Construction equipment and related vehicles would be operated with standard pollution control devices maintained in good working order.</li> <li>Designated personnel would be assigned to monitor dust emissions and increase watering of dust suppression of dust suppressions are control devices maintained in good working order.</li> </ul>
	Traffic	<ul> <li>During the course of construction, short-duration activities (e.g., concrete and other construction material deliveries) would be scheduled to minimize traffic impacts.</li> <li>Work shifts would be implemented during construction to minimize impacts to traffic.</li> </ul>
Noise	Operation of construction vehicles	<ul> <li>Heavy truck and earth moving equipment usage would be prohibited after twilight and during early morning hours.</li> <li>Noise suppression systems (mufflers) on construction vehicles would be kept in proper operation.</li> <li>When possible, quiet equipment or methods to minimize noise emissions would be utilized during an activity.</li> <li>When possible and practical, equipment with internal combustion engines would be operated at the lowest operating speed to minimize noise emissions.</li> <li>Engine housing doors would be closed during operation of the equipment to reduce noise emissions from the engine.</li> <li>Equipment engine.</li> </ul>

	activities) (Continued)	d)	
	Impact Area	Activity	Mitigation Measures
	Public and Occupational Health	Hazardous materials	<ul> <li>Integrated Safety Management System program and procedures would be adhered to.</li> <li>All construction personnel would be required to take safety training and IIFP and all</li> </ul>
		worker safety	construction contractors would ensure that OSHA practices for construction are implemented and followed.
<del>.</del>	Source: IIFP, 2009; IFP 2011	11	
- ~	Table 5-2. Summ	Summary of Potential Mitig	igation Measures Proposed by IIFP for Operations
	Impact Area	Activity	Mitigation Measures
	Land Use		No mitigation measures necessary
	Geology, Minerals, and Soil	Materials storage	<ul> <li>Aboveground storage tanks would be constructed of appropriate materials according to industry standards and applicable regulations and appropriate measures for spill containment would be installed.</li> </ul>
			<ul> <li>Tanks storing petroleum products and hazardous chemicals would be equipped with secondary containment.</li> </ul>
			<ul> <li>Routine visual inspections and preventive maintenance would be conducted.</li> </ul>
			<ul> <li>Spill cleanup materials would be stored in the areas of fuel line and tank hose connections and maintained in good working order.</li> </ul>
			<ul> <li>Contaminated soils would be sampled, analyzed, and managed in accordance with NRC, State, and other Federal requirements.</li> </ul>
			<ul> <li>An SPCC plan would be developed and implemented.</li> </ul>
	Water Resources	Runoff	<ul> <li>All aboveground petroleum storage tanks would be surrounded by berms to contain spills or leaks.</li> </ul>
			<ul> <li>Routine visual inspections and preventive maintenance would be conducted.</li> </ul>
			<ul> <li>Any hazardous materials would be handled by approved methods and hazardous wastes would be shipped offsite to licensed disposal sites.</li> </ul>
			The facility's liquid effluent collection and treatment system would provide a means to control liquid waste within the plant, including the collection, evaporation, and minimization of liquid
			wastes for disposal.
			<ul> <li>Radioactive liquid effluent releases to the evaporative tank would be maintained at concentrations below 10 CFR 20 uncontrolled release limits.</li> </ul>
ć			

Table 5-1. Summary of Potential Mitigation Measures Proposed by IIFP for Construction (including preconstruction

s (Continued)	
tions	
ures Proposed by IIFP for Operat	
tigation Measu	
ary of Potential M	
Summ	
Table 5-2.	

Water Resources		Mitigation Measures
(Continued)		<ul> <li>Control of surface water runoff would be required for activities as required by the NPDES General Permit.</li> </ul>
		<ul> <li>Stormwater and effluent sampling would be conducted as required by the NPDES permit to protect surface water quality. In addition, groundwater would be monitored to confirm that the impacts to groundwater from the IIFP facility were minimal.</li> </ul>
		<ul> <li>An SPCC plan would be implemented which would include:</li> </ul>
		<ul> <li>Identification of potential significant sources of spills and a prediction of the direction and quantity of flow that would result from a spill from each source.</li> </ul>
	Water use	<ul> <li>Identification of containment-type or diversionary structures such as dikes, berms, culverts, booms, sumps, and diversion basins used at the facility to prevent discharged oil</li> </ul>
		from reaching the surrounding environment.
		<ul> <li>Procedures for inspection of potential sources of spills and spill containment/diversion structures.</li> </ul>
		<ul> <li>Assigned responsibilities for implementing the plan, inspections, and reporting.</li> </ul>
		<ul> <li>Control of drainage of rain water from dike areas.</li> </ul>
		<ul> <li>Containment of oil and diesel fuel in bulk storage tanks.</li> </ul>
		<ul> <li>Aboveground tank integrity testing.</li> </ul>
		<ul> <li>Oil and diesel fuel transfer operational safeguards.</li> </ul>
		<ul> <li>Native, drought-resistant vegetation would be planted.</li> </ul>
		<ul> <li>Floor washing using mops and self-contained cleaning machines would be used to reduce water usage, as opposed to conventional washing with a hose.</li> </ul>
		<ul> <li>High-efficiency washing machines would be installed.</li> </ul>
		<ul> <li>Closed-loop cooling systems would be incorporated where possible.</li> </ul>
		Process waste water would be treated and recycled. Any small amounts of excess water
		from miscellaneous processes would be retained in a storage tank and sent to an evaporator.
Waste Management	Waste generation	Minimize the quantities of waste by collecting and sorting waste for recycling or disposal.
	and management	<ul> <li>Perform an assessment for each onsite waste storage area to identify and prevent potential accidental releases to the environment.</li> </ul>
		Monitor and inspect onsite waste storage facilities on an established schedule to detect any
		leaks or releases to the environment due to equipment mairunctions, so that corrective action could be taken promptly.
Waste Management		Ship waste that requires offsite storage, treatment, or disposal to a licensed facility

Table 5-2. Summ	ary of Potential Mi	Summary of Potential Mitigation Measures Proposed by IIFP for Operations (Continued)
Impact Area	Activity	Mitigation Measures
(Continued)		appropriate for the waste type and in compliance with State and Federal requirements.
Air Quality	Emissions	<ul> <li>Process design features would be developed to lower the potential for air emissions.</li> <li>Implement monitoring and inspection programs to detect any air emissions from equipment malfunction during operations, so that corrective action can be taken promotiv.</li> </ul>
		<ul> <li>Work practices would be employed to prevent or reduce air emissions releases.</li> </ul>
		<ul> <li>Air emissions control systems (i.e., scrubber systems and dust collectors) would be designed to collect and strip potentially hazardous gases from plant effluents prior to release into the atmosphere.</li> </ul>
		<ul> <li>Emission stacks would be sampled continuously and routinely analyzed.</li> </ul>
Ecological Resources	Removal of plant	A raptor perch would be placed in an unused open area.
	and animal habitat	<ul> <li>Bird feeders would be installed at the visitor's center and quail feeders would be placed in unused open areas away from buildings.</li> </ul>
		<ul> <li>Unused open areas, including areas of native grasses and shrubs, would be managed for the benefit of wildlife.</li> </ul>
		<ul> <li>Drought-resistant native plant species would be used to revegetate disturbed areas and to enhance wildlife habitat.</li> </ul>
		<ul> <li>Netting or other suitable material would be used to ensure birds are excluded from retention (evaporation) basins that do not meet New Mexico Water Quality Control Commission surface water standards for wildlife usage.</li> </ul>
		<ul> <li>Animal-friendly fencing would be used within the site so that wildlife would not be injured or entangled.</li> </ul>
		<ul> <li>The number of open trenches would be minimized at any given time.</li> </ul>
		<ul> <li>Air-scrubbers system liquids would be treated prior to disposal or recycled.</li> <li>Security lighting for all ground level facilities and equipment would be directed downward.</li> </ul>
		<ul> <li>Herbicides would be used in limited amounts according to government regulations and manufacturer's instructions to control unwanted noxious vegetation.</li> </ul>
Transportation	Traffic	<ul> <li>Shift changes and truck shipments would be scheduled for off-peak traffic periods, when practical.</li> </ul>
Noise	Operation of Equipment and Vehicles	<ul> <li>The facility would be designed so that the reaction vessel systems, valves, transformers, pumps, generators, and other equipment would generally be located inside structures; the buildings themselves would limit noise outside the facility</li> </ul>
		<ul> <li>Distance, vegetation, and site buildings and structures would mitigate noise from equipment located outside of structures.</li> </ul>

contir
sr (C
ratior
r Ope
P fo
y IIFP
g pe
ropos
easures F
ž
litigatio
tial N
oten
of
Summary
ble 5-2.

lable 5-2. Summ	Summary of Potential Miti	itigation Measures Proposed by IIFP for Operations (Continued)
Impact Area	Activity	Mitigation Measures
Public and	Hazardous	• To protect the public and workers, the plant design would incorporate features to minimize
Occupational Health	materials	gaseous and liquid effluent releases and to keep them well below regulatory limits.
	processing	<ul> <li>The radiation protection program would require routine radiation surveys and air sampling to</li> </ul>
		assure that worker exposures are maintained ALARA. Exposure-monitoring techniques at
		the plant would include use of personal dosimeters by workers, personnel breathing zone air
		sampling, and annual whole-body counting.
		<ul> <li>Annual radiation exposure for an employee would be controlled, monitored, and maintained</li> </ul>
		ALARA through the IIFP Radiation Protection Program.
		<ul> <li>Worker health and safety would be protected by a Chemical Safety Program, a Radiation</li> </ul>
		Protection Program, and an Industrial Safety Program.
		<ul> <li>Handling of all chemicals and wastes would be conducted in accordance with an</li> </ul>
		Environment, Health, and Safety Program which would conform to 29 CFR 1910 and specify
		the use of appropriate engineered controls, and personnel protective equipment to minimize
		potential chemical exposures.
		<ul> <li>Laboratory and maintenance operations activities involving hazardous gaseous or respirable</li> </ul>
		emissions would be conducted with ventilation control (i.e., fume hoods, local exhaust or
		similar) and/or with the use of respiratory protection.

Summary of Potential Mitigation Measures Proposed by IIFP for Operations (Continued) Table 5-2.

Source: IIFP, 2009; IIFP 2011

#### 1 5.1 References

(IIFP, 2009) International Isotopes Fluorine Products, Inc. 2009. Fluorine Extraction Process
 and Depleted Uranium De-conversion Plant (FEP/DUP) Environmental Report, Revision A, ER IFP-001. December 27, 2009. ADAMS Accession No. ML100120758.

5 (IIFP, 2011) International Isotopes Fluorine Products, Inc. 2011. Fluorine Extraction Process

- 6 and Depleted Uranium De-conversion Plant (FEP/DUP) Official Responses to Environmental
- 7 Report RAI's. Revision A. March 31, 2011. ADAMS Accession No. ML110970481.

# 6.0 ENVIRONMENTAL MEASUREMENTS AND MONITORING PROGRAMS

This chapter describes programs that would be used to measure and monitor radiation, radiological materials, and chemicals associated with operation of the proposed IIFP facility. It also provides data on principal pathways of exposure to the public and biota. This chapter is organized as follows: Section 6.1 describes the radiological monitoring program; Section 6.2 describes the physicochemical (i.e., chemical and meteorological properties that affect measurements) monitoring program; and Section 6.3 describes the ecological monitoring program.

- 10 These monitoring programs would comprise soil and vegetation sampling, water/sediment
- sampling, continuous airborne emission particulate monitoring and measuring, groundwater
- 12 monitoring, direct radiation measuring, and sampling of stack emissions and air vents within the
- 13 facility. Exact sampling locations would be determined at a later date based on site information
- 14 (IIFP, 2009).

1

2

- 15 The facility would have an onsite analytical environmental monitoring laboratory equipped with
- analytical instruments necessary to ensure that the operation of the plant activities complies
- 17 with Federal, State and local regulations and requirements. Compliance would be
- 18 demonstrated by monitoring/sampling at various plant and process locations, and in the
- 19 environment surrounding the facility, analyzing the samples and reporting the results of these 20 analyses to the appropriate agencies. The environmental sampling/monitoring locations would
- analyses to the appropriate agencies. The environmental sampling/monitoring locations would
   be selected by the Health, Safety and Environmental staff in accordance with facility permits
- 21 be selected by the Health, Salety and Environmental start in accordance with facility 22 and good sampling practices
- 22 and good sampling practices.
- 23 The onsite laboratory would perform analyses on air, water, soil, flora, and fauna samples
- 24 obtained from designated release points and areas around the plant. In addition to its
- 25 environmental and radiological capabilities, the environmental monitoring laboratory also would
- be capable of performing bioassay analyses when necessary. Commercial, offsite laboratories
- 27 may also be contracted to perform bioassay analyses.

#### 28 6.1 Radiological Monitoring Program

- 29 The proposed IIFP facility would address radiological monitoring through two programs: the
- 30 Effluent Monitoring Program and the Radiological Environmental Monitoring Program. The
- 31 Effluent Monitoring Program would monitor, record, and report data for radiological
- 32 contaminants being discharged from specific emission points such as an airborne release stack.
- 33 Radiological Environmental Monitoring Program would monitor radioactivity in environmental
- 34 media (i.e., soil, sediment, groundwater, biota, and air) within and outside the proposed IIFP
- 35 facility site boundary. The following subsections provide information on the two radiological
- 36 monitoring programs.

# 37 6.1.1 Effluent Monitoring Program

- 38 The NRC requires nuclear fuel cycle facilities such as the proposed IIFP facility to monitor and
- 39 report the release of radiological airborne and liquid effluents to the environment in accordance
- 40 with Title 10, "Energy," of the U.S. Code of Federal Regulations (10 CFR), 20.1501(a) and (b).
- 41 Table 6-1 lists the guidance documents that apply to the radiological monitoring program.

#### 1 Table 6-1. Guidance Documents Applicable to Radiological Monitoring Program

Document	Applicable Guidelines
Regulatory Guide 4.15 <sup>1</sup>	Quality Assurance for Radiological Monitoring Programs (Inception to Normal Operations to License Termination) - Effluent Streams and the Environment. This guide describes a method acceptable to the NRC for designing a program to ensure the quality of the results of measurements for radioactive materials in the effluents and the environment outside of nuclear facilities during normal operations.
Regulatory Guide 4.16 <sup>2</sup>	Monitoring and Reporting Radioactive Materials in Liquid and Gaseous Effluents from Nuclear Fuel Cycle Facilities. This guide describes a method acceptable to the NRC for submitting semiannual reports that specify the quantity of each principal radionuclide released to unrestricted areas to estimate the maximum potential annual dose to the public resulting from effluent releases.

2 3

<sup>1</sup> NRC, 2007 <sup>2</sup> NRC, 2010

4

5 Public exposure to radiation from routine operations at the proposed IIFP facility may occur as

6 the result of the discharge of liquid and gaseous effluents, including controlled releases from the

ranium deconversion process lines during decontamination and maintenance of equipment. In
 addition, radiation exposure to the public may result from the transportation and storage of DUF<sub>6</sub>

addition, radiation exposure to the public may result from the transportation and storage of DUF<sub>6</sub>
 feed cylinders. Of these potential pathways, discharge of gaseous effluent has the highest

10 potential to introduce uranium into the environment (IIFP, 2009). Section 4.1.2.11 of this draft

11 EIS presents the potential impacts from the potential release pathways.

Compliance with 10 CFR 20.1301, Dose limits for individual members of the public, would be
demonstrated using a calculation of the total effective dose equivalent (TEDE) to the individual
likely to receive the highest dose in accordance with 10 CFR 20.1302(b)(1) (IIFP, 2009). The

15 determination of the TEDE pathway analysis is supported by appropriate models, codes, and

16 assumptions that accurately represent the facility, site, and the surrounding area. The computer

17 codes used to calculate dose associated with potential gaseous and liquid effluent from the

18 plant follow the methodology for pathway modeling, as described in Regulatory Guide 1.109

19 (NRC, 1977), and have undergone validation and verification by NRC.

20 Administrative action levels are established for effluent samples and monitoring instrumentation 21 as an additional check in the effluent control process. These action levels are well below 22 regulatory limits: their purpose is to support implementation of corrective actions before releases 23 approach regulatory limits. Effluent samples that exceed the action level are cause for an 24 investigation into the source of elevated radioactivity. For example, radiological analyses would 25 be performed more frequently on ventilation air filters if there is an unexplained increase in gross radioactivity, or when a process change or other circumstance change radioactivity 26 27 concentrations in the effluent stream. Progressively more rigorous corrective actions would be implemented based on the radioactivity level, through means of automatic shutdown 28 29 programming and operating procedures to be developed in the detailed alarm design (IIFP, 30 2009).

31 Under routine operating conditions, radioactive material in effluent discharged from the facility

32 would comply with regulatory release criteria. Compliance would be demonstrated through

33 effluent and environmental sampling data. Processes are designed to include, when practical,

34 provision for automatic shutdown in the event action levels are exceeded. Appropriate action

levels and actions to be taken are specified for liquid effluents and gaseous releases (IIFP, 2009).

3 The effluent monitoring program would be overseen by IIFP Radiation Safety Program, Quality 4 Assurance (QA) personnel and would be subject to periodic audits. Written procedures would 5 specify the collection of representative samples, use of appropriate sampling methods and 6 equipment, appropriate locations for sampling points, and proper handling, storage, transport, 7 and analyses of effluent samples. In addition, IIFP would develop written procedures for 8 maintaining and calibrating sampling and measuring equipment, including ancillary equipment 9 such as airflow meters, to ensure that all radiological monitoring equipment is properly 10 maintained and calibrated at regular intervals. The effluent monitoring program procedures would include functional testing and routine checks to demonstrate that monitoring and 11 measuring instruments are in working condition. Employees involved in implementation of this 12 program would be trained in the program procedures (IIFP, 2009). 13

### 14 6.1.1.1 Gaseous Effluent Monitoring

15 To ensure compliance with regulatory requirements, potentially radioactive effluents from the

16 facility would be discharged only through monitored pathways. The effluent sampling program

17 would measure the quantities and concentrations of radionuclides discharged to the

18 environment. Uranium isotopes and daughter products are expected to be the most common

19 radionuclides in the gaseous effluent.

20 Effluents would be sampled as shown in Table 6-2. Representative samples would be collected

from each release point. Because uranium in gaseous effluents may exist in a variety of

compounds (e.g., UF<sub>6</sub>, uranium oxide, UF<sub>4</sub>, and uranyl fluoride), effluent data would be

23 maintained, reviewed, and assessed by the facility's Radiation Protection Manager to ensure

that all gaseous effluent discharges comply with regulatory release criteria for uranium.

However, the gaseous effluent monitoring program for the IIFP plant would be designed to

determine the quantities and concentrations of all gaseous discharges to the environment, not

just uranium. The process exhaust stacks would be equipped with monitors for particulates, HF,

and gross radioactivity (IIFP, 2009).

29	Table 6-2.	Gaseous Effluent Sampling Program
----	------------	-----------------------------------

Area	Type Sample	Type of Analysis	Frequency
Dust Collector Stacks	Continuous Air Filter	Gross Alpha/Beta Isotopic	Weekly/Composite/ Quarterly
Process Stacks	Continuous Air Filter	Gross Alpha/Beta Isotopic/Fluoride	Weekly/Composite/ Quarterly
Air Vents	Continuous Air Filter	Gross Alpha/Beta Isotopic	Weekly/Composite/ Quarterly

30 Source: IIFP, 2009

31

32 Monitoring for uranium isotopes would be performed continuously and samples would be

analyzed at least once per operating shift. If an unacceptable level of uranium is detected

34 (i.e., if it exceeded the administrative action level), IIFP would investigate the cause and

35 corrective action would be taken. The gaseous effluent sampling program would support the

36 determination of quantity and concentration of radionuclides discharged from the facility and

37 support the collection of other information required for 10 CFR 20.1501(a) and (b) (IIFP, 2009).

## 1 6.1.1.2 Liquid Effluent Monitoring

2 Liquids potentially contaminated with low concentrations of uranium could be generated from

- 3 equipment decontamination, floor washings, and laundry. Except for discharges from the
- 4 Sanitary Treatment System, liquid effluents would be contained on the proposed IIFP site via
- 5 collection tanks and retention basins (IIFP, 2009).

6 Potentially contaminated liquid effluent would be routed to the Decontamination Area for

7 treatment. In the Decontamination Area, radioactive material would be removed from waste

8 water through a combination of clean-up processes that would include precipitation, filtration,

9 and ion exchange. Representative sampling would be ensured through the use of tank agitators

and recirculation lines. Collection tanks would be sampled before the contents were sent
 through any treatment process. Treated water would then be collected in other tanks, which

12 would be sampled. Concentrated radioactive solids generated by the liquid treatment

13 processes would be disposed of as LLW at an off-site licensed disposal facility (IIFP, 2009).

## 14 6.1.2 Radiological Environmental Monitoring Program

The primary objective of the Radiological Environmental Monitoring Program (REMP) would be to provide verification that IIFP operations do not result in detrimental radiological impacts to the environment. The REMP data would confirm the effectiveness of effluent controls and provide additional verification of the power of the effluent monitoring program to produce results. The REMP would establish a process for collecting data for assessing radiological concentrations in the environment, estimate the potential impacts on the public, and support the demonstration of compliance with applicable radiation protection standards and guidelines.

## 22 6.1.2.1 Sampling Program

To meet the REMP objectives, representative samples from various environmental media would be collected and analyzed for radioactivity. The types and frequency of sampling and analyses are summarized in Table 6-3. Environmental media identified for sampling consist of ambient air, groundwater, soil/sediment, and vegetation.

27 Environmental samples would generally be analyzed at the on-site analytical laboratory.

However, samples could be shipped to a qualified independent laboratory for analyses.

29 Monitoring and sampling activities, laboratory analyses, and reporting of radioactivity in the

- 30 environment would be conducted in accordance with industry-accepted and agency-approved
- 31 methodologies.

32 The REMP would include the collection of data during pre-operational years in order to establish

baseline radiological information that would be used in determining and evaluating releases

34 from plant operations to the local environment. The REMP would be initiated at least 12 months 35 prior to initiation of plant operations in order to develop a sufficient database before the arrival of

35 prior to initiation of plant operations in order to develop a sufficient database before the arrival of 36 the first uranium hexafluoride shipment. Radionuclides in environmental media would be

- 37 identified using technically appropriate, accurate, and sensitive analytical instruments.
- 38 Data collected during the operational years would be compared to the baseline generated by
- 39 the pre-operational data. Such comparisons would provide a means of assessing the
- 40 magnitude of potential radiological impacts on members of the public and in demonstrating
- 41 compliance with applicable radiation protection standards.

Sample Type	Location	Sampling	Collection Frequency	Type of Analysis
Continuous Airborne particulate	Six locations along fence line and in the region of influence, including the location of the nearest resident	Continuous operation of air sampler with sample collection as necessary based on dust loading, but at least biweekly	Quarterly composite samples by location	Gross beta/gross alpha analyses each filter change. Quarterly isotopic analysis on composite sample
Vegetation/Soil Analyses	Five (including four locations along fence line and a control at an offsite location some distance away)	For each vegetation and soil sample, 1 to 2 kg (2.2 to 4.4 lbs)	Quarterly pre- operation/semi- annual during operation	Isotopic analyses/fluoride
Groundwater	Four wells	Samples [4 L (1.1 gal)]	Semiannually	Isotopic analyses
Thermoluminescent Dosimeters (TLDs)	Eight locations along fence line	Samples collected quarterly	Quarterly	Gamma and neutron equivalent
Stormwater	Site Stormwater Retention Basin, DUF <sub>6</sub> Cylinder Storage Pads, Stormwater Retention Basins	Water sample 4 L (1.1 gal). Sediment samples 1 to 2 kg (2.2 to 4.4 lbs)	Semiannually	Isotopic analyses

1 Table 6-3. Radiological Sampling and Analysis Program

2 3

4

5

Over time, revisions to the REMP may be necessary and appropriate to assure reliable sampling and collection of environmental data. The rationale and actions behind such revisions to the program would be documented and reported to the appropriate regulatory agency, as

6 7 required. REMP sampling focuses on locations within 1.6 km (1 mi) of the facility, but may also

8 include distant locations as control sites. The sampling locations may be subject to change, as

determined from the results of periodic review of land use. 9

10 The concentrations of radioactive material in gaseous effluent from the proposed IIFP facility are 11

expected to be very low because of process and effluent controls. Consequently, air samples

12 collected at locations that are close to the facility would provide the best opportunity to detect 13

and identify plant-related radioactivity in the ambient air. Therefore, air monitoring activities 14 would concentrate on locations close to the plant, such as the plant perimeter fence or the plant

property line. Air monitoring stations would be situated along the fence perimeter, at the 15

16 nearest residence, and at "control comparative" locations. In addition, an air monitoring station

17 would be located next to the Stormwater Retention Basins to measure for particulate

radioactivity that may be resuspended into the air from sediment when the basin is dry. 18

19 Environmental air samplers would operate on a continuous basis with sample retrieval for a

20 gross alpha and beta analysis occurring weekly (or more often if dust loads are heavy)

(IIFP, 2009). 21

1 Vegetation and soil samples, from on and offsite locations would be collected guarterly in each 2 compass sector during the pre-operational REMP. This would ensure the development of an

3 adequate baseline. During the operational years, vegetation and soil sampling would be

4 performed semiannually in five compass sectors, including the three with the highest predicted

- 5 atmospheric deposition (based on the prevailing wind direction). Vegetation samples may
- include garden vegetables or grass, depending on availability. Soil samples would be collected 6
- 7 in the same vicinity as the vegetation samples (IIFP, 2009).

8 On October 15, 2010, soil and vegetation samples were collected and shipped to analytical

9 laboratories for analysis (GL Environmental, 2010) to establish baseline conditions. Table 6-4

presents the results of these samples. 10

	<u> </u>	•
	Soil Sample Bq/g (μCi/g)	Vegetation Sample
U-234	0.016 to 0.022 (4.42 x $10^{-7}$ to 5.95 x $10^{-7}$ )	Less than minimum detectable concentrations
U-235/U-236	2.06 x 10 <sup>-4</sup> to 9.62 x 10 <sup>-4</sup> (5.58 x 10 <sup>-9</sup> to 2.60 x 10 <sup>-8</sup> )	Less than minimum detectable concentrations
U-238	0.0217 to 0.0220 (5.86 x 10 <sup>-7</sup> to 5.95 x 10 <sup>-7</sup> )	3.85 x 10 <sup>-4</sup> (1.04 x 10 <sup>-8</sup> )
Other Isotopic Uranium	Less than minimum detectable concentrations	Less than minimum detectable concentrations

#### 11 Table 6-4. **Baseline Radiological Soil and Vegetation Samples**

Source: GL Environmental, 2010 Bq/g = becquerel/gram

12 13

14  $\mu Ci/g = microcurie/gram$ 

15

16 Groundwater samples from onsite monitoring wells would be collected semiannually for

17 radiological analysis. Two monitoring wells would be downgradient of the proposed IIFP site,

one would be located downgradient of the DUF<sub>6</sub> Cylinder Storage Pads, and one (background 18

monitoring well) would be upgradient of the site. Sediment samples would be collected 19

semiannually from the stormwater runoff retention basins on site to analyze for any buildup of 20

21 uranic material being deposited (IIFP, 2009).

22 Direct radiation in offsite areas from processes inside the facility buildings is expected to be 23 minimal because the low-energy radiation associated with the uranium would be shielded by 24 process piping, equipment, and cylinders. Because the offsite dose equivalent rate from stored 25  $DUF_{6}$  cylinders is expected to be very low and difficult to distinguish from the variance in normal 26 background radiation beyond the site boundary, demonstration of compliance would rely on a 27 system that combines direct dose equivalent measurements and computer modeling to 28 extrapolate the measurements. Environmental TLDs would be placed at the plant perimeter fence line or other location(s) close to the DUF<sub>6</sub> cylinders to provide quarterly direct dose 29 30 equivalent information. The direct dose equivalent at offsite locations would be estimated 31 through extrapolation of the guarterly TLD data using computer programs (IIFP, 2009).

#### 32 6.1.2.2 Procedures

33 Monitoring procedures would employ approved analytical methods and instrumentation. The

34 instrument maintenance and calibration program would comply with manufacturers

- 1 recommendations. The onsite laboratory and any contract laboratory used to analyze the IIFP
- 2 facility samples would participate in third-party laboratory intercomparison programs appropriate
- 3 to the media and analyses being measured. The following are examples of these third-party
- 4 programs:
- The DOE Mixed Analyte Performance Evaluation Program and DOE Quality Assurance
   Program
- Analytics, Inc., Environmental Radiochemistry Cross-Check Program
- 8 IIFP would require that all radiological and nonradiological laboratory vendors are certified by
- 9 the National Environmental Laboratory Accreditation Program or an equivalent State laboratory
   10 accreditation agency for the analytes being tested (IIFP, 2009).
- 11 The REMP would fall under the oversight of IIFP's Quality Assurance Program. Quality 12 assurance procedures would be implemented to ensure representative sampling, proper use of 13 appropriate sampling methods and equipment, proper locations for sampling points, and proper handling, storage, transport, and analyses of effluent samples. In addition, written procedures 14 15 would ensure that sampling and measuring equipment, including ancillary equipment such as 16 airflow meters, would be properly maintained and calibrated at regular intervals according to 17 manufacturer recommendations. The implementing procedures would include functional testing 18 and routine checks to demonstrate that monitoring and measuring instruments were in working 19 condition.
- IIFP would periodically conducted as part of its Quality Assurance Program (IIFP, 2009). The
   quality control procedures used by the analytical laboratories would conform to the guidance in
   Regulatory Guide 4.15 (NRC, 2007). These quality control procedures would include the use of
   established standards such as those provided by the National Institute of Standards and
   Technology and the use of standard analytical procedures such as those established by the
   National Environmental Laboratory Accreditation Conference (IIFP, 2009).

# 26 6.1.2.3 Reporting

27 Reporting procedures would comply with the requirements of 10 CFR 70.59 and the guidance 28 specified in Regulatory Guide 4.16 (NRC, 2010). Reports of the concentrations of principal radionuclides released to unrestricted areas in effluents would be provided and would include 29 30 the minimum detectable concentration (MDC) for the analysis and the error for each data point. 31 Each year, IIFP would submit a summary report of the environmental sampling program to the 32 NRC, including all associated data, as required by 10 CFR 70. The report also would include 33 the types, numbers, and frequencies of environmental measurements and the identity and concentrations of nuclides found in the environmental samples. Significant positive trends 34 35 would also be noted in the report, along with any adjustment to the program, unavailable 36 samples, and deviations from the sampling program.

## 37 6.2 Physicochemical Monitoring

#### 38 6.2.1 Introduction

- 39 The primary objective of physicochemical monitoring would be to provide verification that the
- 40 operations at the IIFP plant do not result in detrimental chemical impacts on the environment.
- 41 Effluent controls would be in place to ensure that chemical concentrations in gaseous and liquid

1 effluents are maintained ALARA. In addition, physicochemical monitoring would provide data to 2 confirm the effectiveness of effluent controls.

3 Administrative action levels would ensure that chemical discharges remain below the limits

4 specified in the facility discharge permits: the EPA Region 6 NPDES General Discharge

5 Permits and the New Mexico Environment Department / Water Quality Bureau WQB)

6 Groundwater Discharge Permit/Plan. Physicochemical monitoring would be performed for

7 routine operations with provisions for additional evaluation in response to potential accidental

8 releases.

9 Physicochemical monitoring would sample stormwater, soil, sediment, vegetation, and

aroundwater (Table 6-5) to confirm that chemical discharges are below regulatory limits. There 10

11 are no surface waters on the site; therefore, no surface water monitoring program would be

12 implemented. However, soil sampling would include outfall/overflow areas such as the outfall at

13 the Site Stormwater Retention Basins. In the event of any accidental release from the facility,

these sampling protocols would be initiated immediately and on a continuing basis to document 14

15 the extent/impact of the release until conditions have been abated and mitigated (IIFP, 2009).

Sample Type	Sample Location	Frequency	Sampling and Collections <sup>2</sup>
Stormwater	Stormwater Detention Basins	Quarterly	Analytes as determined by baseline program
Vegetation	5 minimum <sup>1</sup>	Quarterly/ Semiannually <sup>3</sup>	Fluoride Uptake (growing seasons)
Soils	5 minimum <sup>1</sup>	Quarterly/ Semiannually <sup>3</sup>	Metals, Organics, Pesticides, and Fluoride Uptake
Water/Sediment	2 minimum <sup>1</sup>	Quarterly/ Semiannually <sup>3</sup>	Analytes as determined by baseline program
Groundwater	Selected Groundwater Wells	Semiannually	Metals, Organics, and Pesticides

#### 16 Table 6-5. Physicochemical Sampling

Source: IIFP, 2009 17

Locations to be established by Health Safety & Environmental organization.

18 19 2 Analyses will meet EPA Lower Limits of Detection (LLD), as applicable, and will be based on the baseline surveys 20 and the sample type. 21

3 Quarterly during pre-operations; semiannual during operations.

22

23 Waste liquids, solids and gases from related processes and decontamination operations would 24 be analyzed and/or monitored for chemical contamination to determine safe disposal methods 25 or further treatment requirements.

#### 26 6.2.2 **Evaluation and Analysis of Samples**

27 Samples of liquid effluents, solids and gaseous effluents from plant processes would be

28 analyzed in the environmental monitoring laboratory. Results of process sample analyses

29 would be used to verify that process parameters were operating within expected performance

ranges. Results of liquid effluent sample analyses would be characterized to determine if 30

31 treatment is required prior to discharge or disposal.

#### 1 6.2.3 Quality Assurance

2 Quality assurance would be achieved by following a set of formalized and controlled procedures

- that IIFP would create, implement and periodically review for sample collection, lab analysis,
   chain of custody, reporting of results, and corrective actions. Corrective actions would be
- 5 instituted if an action level is exceeded for any of the measured parameters. IIFP would
- 6 establish three action levels: the sample parameter is three times the normal background level,
- 7 the sample parameter exceeds any existing administrative limits, or the sample parameter
- 8 exceeds any regulatory limit. The third scenario represents the worst case, which is not
- 9 expected, however, triggering any of the three action levels would initiate an action plan.
- 10 Corrective actions would be implemented to ensure that the cause for the action level
- 11 exceedance is identified and immediately corrected; applicable regulatory agencies are notified,
- 12 if required; communications to address lessons learned are dispersed to appropriate personnel;
- 13 and applicable procedures are revised accordingly, if needed. Action plans would be
- 14 commensurate with the severity of the exceedance.
- 15 IIFP would ensure that the onsite laboratory and any contract laboratory used to analyze IIFP
- 16 samples participates in third-party laboratory intercomparison programs appropriate to the
- 17 media and analytes being measured. The IIFP facility would require all radiological and non-
- 18 radiological laboratory vendors to be certified by the National Environmental Laboratory
- 19 Accreditation Conference or an equivalent State laboratory accreditation agency for the analytes
- 20 being tested.

#### 21 6.2.4 Lower Limits of Detection

- 22 Lower limits of detection (LLDs) for the parameters sampled for in the Stormwater Monitoring
- 23 Program are listed in Section 6.2.6. LLDs for the non-radiological parameters would be based
- on the results of the baseline surveys and the sampled media. Minimum detectable
- 25 concentrations for environmental samples are listed in Table 6-6.

# Table 6-6. Required Minimum Detectable Concentrations for Environmental Sample Analyses

Medium	Analysis	Minimum Detectable Concentrations Bq/ml (µCi/ml)
Ambient Air	gross alpha	3.7 x 10 <sup>-14</sup> (1.0 x 10 <sup>-18</sup> )
Vegetation	isotopic uranium	3.7 x 10 <sup>-6</sup> (1.0 x 10 <sup>-10</sup> )
Soil/Sediment	isotopic uranium	1.1 x 10 <sup>-2</sup> (3.0 x 10 <sup>-7</sup> )
Groundwater	isotopic uranium	3.7 x 10 <sup>-8</sup> (1.0 x 10 <sup>-12</sup> )

28 Source: IIFP, 2009.

- 29 Bq/ml = becquerel/milliliter
- 30 µCi/ml = microcurie/milliliter
- 31

#### 32 6.2.5 Effluent Monitoring

- 33 Chemical constituents that may be discharged to the environment would be below
- 34 concentrations established by State and Federal regulatory agencies as protective of the public
- 35 health and the natural environment. Under routine operating conditions, no significant quantities
- of contaminants would be released from the facility. This would be confirmed through

1 monitoring and collection and analysis of environmental data. The facility would not directly

2 discharge any industrial effluents to surface waters or to offsite locations, and there would be no

3 plant tie-in to a publicly owned wastewater treatment works. Except for discharges from the

- 4 sanitary treatment system, liquid effluents would be contained in the IIFP facility in collection
- 5 tanks and retention basins.
- No chemical sampling is planned for sanitary wastes because no plant process related effluents
  would be introduced into that system.

#### 8 6.2.6 Stormwater Monitoring Program

A stormwater monitoring program would be initiated during construction. Data collected from
the program would be used to evaluate the effectiveness of measures taken to prevent the
contamination of stormwater and to retain sediments within site boundaries. A temporary
detention basin would be used as a sediment control basin during construction as part of the
overall sedimentation erosion control plan.

14 Stormwater monitoring would continue with the same frequency upon initiation of facility

15 operation. During plant operation, samples would be collected from the DUF<sub>6</sub> Cylinders Storage

16 Pad Stormwater Retention Basin and the Site Stormwater Detention Basin to demonstrate that

17 runoff does not contain contaminants. A list of parameters to be monitored and monitoring

18 frequencies is presented in Table 6-7.

19	Table 6-7.	Stormwater Monitoring Program
----	------------	-------------------------------

Parameter	Frequency	Sampling Method	Lower Limit of Detection
Oil & Grease	Quarterly	Grab	0.5 ppm
Total Suspended Solids	Quarterly	Grab	0.5 ppm
5-Day Biological Oxygen Demand	Quarterly	Grab	2 ppm
Chemical Oxygen Demand	Quarterly	Grab	1 ppm
Total Phosphorous	Quarterly	Grab	0.1 ppm
Total Kjeldahl Nitrogen	Quarterly	Grab	0.1 ppm
рН	Quarterly	Grab	0.01 units
Nitrate plus Nitrite Nitrogen	Quarterly	Grab	0.2 ppm
Metals	Quarterly	Grab	Varies <sup>1</sup>

20 Source: IIFP, 2009.

21 <sup>1</sup> Analyses will meet EPA LLD, as applicable, and will be based on the baseline surveys and the sample type.

22 ppm = parts per million

23

24 The monitoring program would be refined to reflect applicable requirements as determined

25 during the NPDES permit application process. Additionally, the Site Stormwater Retention

26 Basin would adhere to the requirements of the Groundwater Discharge Permit/Plan from the

27 New Mexico Water Quality Board.

### 1 6.2.7 Environmental Monitoring

2 The purpose of this section is to describe the surveillance monitoring program, which would be

- 3 implemented to measure non-radiological chemical impacts on the environment. The ability to
- detect and contain any potentially adverse chemical releases from the facility to the environment
   would depend on chemistry data collected as part of the effluent and stormwater monitoring
- 6 programs described in the preceding sections. Data acquisition from these programs
- 7 encompasses both onsite and offsite sample collections. Final constituent analysis
- 8 requirements would be in accordance with permit mandates. Sampling locations would be
- 9 determined based on meteorological information and current land use. The sampling locations
- 10 may be subject to change as determined from the results or any significant changes in land use.
- 11 The chemical monitoring program is designed to identify chemical concentrations in the
- 12 environment that could be attributed to plant operations.

13 Vegetation samples would include grasses and shrub brush. Soil would be collected in the

- 14 same vicinity as the vegetation sample. The samples would be collected from sectors chosen
- 15 based on predicted direction of the prevailing winds. Sediment samples would be collected
- 16 from the discharge points of the stormwater collection basins. Groundwater samples would be
- 17 collected from the series of wells described in Section 6.1.2.1. Stormwater samples collected in
- 18 the DUF<sub>6</sub> Cylinder Storage Pad Stormwater Retention Basin would be sampled to ensure no
- 19 contaminants are present.
- 20 Operational sample results would be compared to baseline data collected during preoperational
- 21 sampling to identify any positive trends. On October 15, 2010, two soil and two vegetation
- baseline samples were collected for analysis. Tables 6-8 and 6-9 present the results of thesesamples.
- 24 Operational monitoring surveys would be conducted at locations and frequencies established

25 from baseline sampling data and as determined by requirements in EPA Region 6 NPDES

- 26 General Discharge Permits and the New Mexico Water Quality Board Groundwater Discharge
- 27 Permit/Plan.

28 Annually IIFP would submit a summary of the environmental sampling program results to

29 regulatory authorities, as required. This summary would include the types, numbers and

30 frequencies of samples collected, analytical results, and a discussion of any observed trends.

31 Significant positive trends would be discussed, along with any adjustments to the program,

32 unavailable samples, or deviations from the sampling protocol.

#### 33 **Table 6-8. Baseline Physicochemical Soil Sample Results**

	Soil Sample 1 (mg/kg)	Soil Sample 2 (mg/kg)
Barium	88.5	109
Cadmium	0.27	0.42
Chromium	10.0	12.2
Lead	11.7	14.7
All other Resource Conservation and Recovery Act Metal Concentrations	Less than minimum detectable concentrations	Less than minimum detectable concentrations

34 Source: GL Environmental, 2010

35 mg/kg = milligrams/kilogram

	Vegetation Sample 1 (mg/kg)	Vegetation Sample 2 (mg/kg)
Resource Conservation and Recovery Act Metal Concentrations	Less than minimum detectable concentrations	Less than minimum detectable concentrations
Barium	10.6	10.9
Benzoic acid	0.48	0.46
Bis(2-ethylhexyl) phthalate	0.26	0.19
Phenol	0.40	Less than minimum detectable concentrations

#### **Baseline Physicochemical Vegetation Sample Results** 1 Table 6-9.

Source: GL Environmental, 2010

2 3 mg/kg = milligrams/kilogram

4

#### 5 6.2.8 Meteorological Monitoring

6 Atmospheric conditions (e.g., wind speed, wind direction, temperature, precipitation, relative 7 humidity) would be monitored by electronic sensors mounted on a 40 m (131 ft) tower located 8 on site. Data from this monitoring program would be used to characterize the site's meteorological conditions (both normal and extreme) in order to predict patterns of radionuclide 9 10 and chemical dispersion and deposition. The meteorological tower would be at the same elevation as the finished facility grade. The tower would be located at a distance at least ten 11 times the height of any obstruction to ensure that wind flow around structures would interfere 12

13 with meteorological sampling. IIFP would establish instrument maintenance and calibration

schedules, keep back-up monitoring equipment on hand, and deploy redundant data recorders 14

15 to ensure at least 90 percent data recovery.

#### 16 6.3 **Ecological Monitoring**

17 The ecological monitoring program would be designed to characterize changes that may occur

in the composition of biotic communities as a result of site preparation, construction, operation, 18

19 and decommissioning of the proposed IIFP facility. The program would focus on observable

20 changes in habitat characteristics and wildlife populations.

21 The ecological monitoring program would be carried out in accordance with generally accepted 22 monitoring practices and the requirements of the USFWS and NMGF. Under the program, data 23 would be collected and analyzed. Procedures would be established, as appropriate, for data

24 collection, storage, analysis, reporting, and corrective actions.

#### **General Ecological Conditions of the Site** 25 6.3.1

26 Section 3.8 describes the natural environment of the proposed site and vicinity. The area is a transitional zone between the shortgrass prairie north of the Mescalero Ridge (Western Great 27 28 Plains Shortgrass Prairie) and the desert communities south of the Mescalero Ridge 29 (Apacherian-Chihuahuan Mesquite Upland Scrub). These habitat types commonly occur in the vicinity of the IIFP site (Figure 3-19). The vegetation in this area is dominated by deep sand 30 31 tolerant- and extreme drought- and grazing-tolerant plant species. The natural habitats on the 32 IIFP site and the region surrounding the site have been degraded by livestock grazing, oil and gas pipeline rights-of-way and access roads. As described in Section 3.7.2 of this draft EIS, 33

- there are no wetlands or stream systems on the facility footprint, and therefore, no riparianhabitat.
- 3 There are no important ecological communities on site that are vulnerable to change or that
- 4 contain important species habitats, such as breeding areas, nursery, feeding, or other areas
- 5 important to important species (Section 3.8).

# 6 6.3.2 Monitoring Program Elements

Several ecological elements would be monitored vegetation, birds, mammals, reptiles and
amphibians. Currently there are no known actions or reporting levels for any of these elements.
However, discussions with the responsible agencies (NMGF and USFWS) would continue and
agency recommendations would be considered when developing action and/or reporting levels
for each element.

- 12 IIFP would periodically monitor the proposed site property during the construction phases,
- 13 operation phases, and decommissioning to ensure the risk to wildlife is minimized.

# 14 6.3.3 Observations and Sampling Design

15 The monitoring program would establish site baseline data collected before commencement of

- 16 preconstruction activities. The procedures to characterize the baseline plant and animal
- 17 populations would also be used for the construction and operations monitoring programs.
- 18 Monitoring surveys during operations would be conducted annually for vegetation and
- semiannually for animals using the same sampling sites established during the baseline
- 20 monitoring program (IIFP, 2009).
- These surveys are intended to be sufficient to characterize broad changes in the composition of the ecological community in the vicinity of the facility that could be attributed to activities at the facility.
- The analyses would comprise descriptive statistics (sample size, mean, standard deviation, standard error, and confidence interval for the mean). For these studies, a significance level of
- 5 percent would be used, resulting in a 95 percent confidence level (IIFP, 2009).
- The data collected would be analyzed by the Environment, Health, and Safety staff. Annually report summarizing the results would be prepared (IIFP, 2009). The monitoring program for each of the ecological elements described below would be used for the duration stipulated in the terms of the NRC license agreement, if granted. The anticipated duration would most likely be the first three years of operation of the proposed IIFP facility. Following that initial monitoring period, program changes could be initiated based on operational experience and the results of the initial monitoring.

# 34 6.3.3.1 Vegetation

The following vegetation parameters would be monitored: species composition, percent ground cover, stem frequency, woody plant density, and production data. Sampling from 16 permanent sampling locations on the IIFP site would occur annually in September or October. Annual sampling is scheduled to coincide with the mature flowering stages of the dominant perennial species.

- 1 The sampling locations would be selected in areas outside of the proposed footprint of the IIFP
- 2 facility. The selected sampling locations would be clearly marked (i.e., staked or flagged) on
- 3 site, and the Global Positioning System (GPS) coordinates recorded. Permanent sampling
- 4 locations would facilitate a long-term monitoring system designed to evaluate vegetation trends
- 5 and characteristics.
- 6 Transects used for data collection would extend out 30-m (98-ft) in a given compass direction at 7 each sampling location. Ground cover and stem occurrence frequency would be determined
- each sampling location. Ground cover and stem occurrence frequency would be determined
   utilizing the line intercept method. Cover measurements would be read to the nearest 0.03-m
- 9 (0.1-ft). Woody plant densities would be determined using the belt transect method. All
- 10 individual shrubs and trees within 2-m (6.6-ft) of the 30-m (98-ft) transect would be counted.
- 11 Productivity would be determined by estimating the production within three 0.25-m<sup>2</sup> (2.7-ft<sup>2</sup>)
- 12 plots and harvesting each species in one  $0.25 \text{-m}^2$  (2.7-ft<sup>2</sup>) plot along the transect and converting
- 13 the dry weight of the plot vegetation into kg of forage per ha (lbs/ac).

## 14 6.3.3.2 Birds

- 15 Site-specific avian surveys would be conducted in both the wintering and breeding seasons to
- 16 verify the presence of particular bird species. For the winter survey, the distinct habitats at the
- 17 site would be identified and the bird species composition within each of the habitats described.
- 18 Transects, 100-m (328-ft) in length, would be established within each distinct homogenous
- 19 habitat, and data would be collected along each transect. Species composition and relative
- 20 abundance would be determined based on visual observations and call counts. The spring
- survey would also determine the nesting and migratory status of the species observed and (as a
- 22 measure of the nesting potential of the site) the occurrence and number of male territories. The
- area would be surveyed using the standard point count method.
- All birds seen or heard by a qualified observer at each point would be recorded. Surveys would begin 15 minutes prior to sunrise and conclude by 10:00 am (or earlier on warm days) to coincide with the territorial males' peak singing times. The points would be recorded using a
- 27 GPS, enabling return visits. Data would be compared with species known to exist in the area.

## 28 6.3.3.3 Mammals

All mammals observed during other ecological sampling will be noted and results compared to the species list compiled for the area.

# 31 6.3.3.4 Reptiles and Amphibians

- 32 A combination of pitfall trapping and walking transects (at trap sites) would provide data in
- 33 sufficient quantity to allow statistical measurements of population trends, community
- 34 composition, body size distributions and sex ratios that would reflect environmental conditions
- 35 and changes at the site over time.
- 36 Each sample site would be located to maximize the total catch of reptile and amphibian species,
- 37 rather than data on each individual caught. Each animal caught would be identified, sexed,
- 38 snout-vent length measured, examined for morphological anomalies and released (sample with
- replacement design). There would be two sample periods, at the same time each year, in May
- 40 and late June/early July, which would coincide with breeding activity for lizards; most snakes;
- 41 and depending on rainfall, amphibians.

- 1 Because reptile and amphibian species are sensitive to climatic conditions, and to account for
- 2 the spotty effects of rainfall, each sampling event would also record rainfall, relative humidity
- 3 and temperatures. The rainfall and temperature data would act as a covariant in the analysis.
- 4 In addition to the monitoring plan described above, general observations would be gathered and
- 5 recorded concurrently with other wildlife monitoring. The data would be compared to all the
- 6 species known to exist in the area.

### 7 6.4 References

- 8 (GL Environmental, 2010) GL Environmental, Inc. 2010. 2010 Soil and Vegetation
- 9 Characterization Report. Prepared for International Isotopes Fluorine Products. ADAMS
   10 Accession No. ML112140543
- (IIFP, 2009) International Isotopes Fluorine Products, Inc. 2009. Fluorine Extraction Process &
   Depleted Uranium De-conversion Plant (FEP/DUP) Environmental Report, Revision A.
- 13 December 27, 2009. ADAMS Accession No. ML100120758.
- (NRC, 1977) U. S. Nuclear Regulatory Commission. 1977. Calculation of Annual Doses to Man
   from Routine Releases of Reactor Effluents for the Purpose of Evaluating Compliance with
- 16 10 CFR 50, Appendix I. Regulatory Guide 1.109, Revision 1. October, 1977.
- 17 (NRC, 2007) U.S. Nuclear Regulatory Commission. 2007. Quality Assurance for Radiological
- 18 Monitoring Programs (Inception Through Normal Operations to License Termination)-Effluent
- 19 Streams and the Environment. Regulatory Guide 4.15. Revision 2. 2007.
- 20 (NRC, 2010) U.S. Nuclear Regulatory Commission. 2010. Monitoring and Reporting
- 21 Radioactive Materials in Liquid and Gaseous Effluents from Nuclear Fuel Cycle Facilities.
- 22 Regulatory Guide 4.16. Revision 2. 2010.

# 7.0 COST-BENEFIT ANALYSIS SUMMARY

This chapter summarizes benefits and costs associated with the proposed action and the noaction alternative. Chapter 4 (Environmental Impacts) of this draft EIS discusses the potential
impacts of the construction, operation, and decommissioning of the proposed IIFP facility.

5 Implementation of the proposed action would generate national, regional, and local benefits and 6 costs. The primary national benefit of the proposed IIFP facility would be a benefit to the 7 national uranium fuel cycle by ensuring that commercial enrichment facilities throughout the 8 nation do not have to rely on long-term storage of DUF<sub>6</sub>. The regional benefits of the proposed 9 project would be increased employment, economic activity, and tax revenues in the region around the proposed site. Some of these regional benefits, such as tax revenues, would accrue 10 11 specifically to Lea County and the City of Hobbs. Other benefits may extend to neighboring 12 Eddy County. Environmental costs associated with the proposed IIFP facility are, for the most 13 part, limited to the area immediately surrounding or on the site.

14 The data for this analysis are drawn largely from Chapter 4, the assessment of environmental

impacts. Monetary cost data is taken from IIFP's environmental report prepared for the license
 application (IIFP, 2009) and subsequent responses to NRC staff's requests for additional

17 information (IIFP, 2011). The analysis separately covers both the construction (including

18 preconstruction) and operations phases. As described in Section 4.1.3, NRC regulation

19 10 CFR 40.36 requires IIFP to have a decommissioning plan and provide for funding of the

20 decommissioning. Decommissioning costs are evaluated in this analysis only in terms of

21 payments to a decommissioning fund.

22 Section 7.1 presents the costs and benefits of the no-action alternative. Section 7.2 presents

costs of the proposed action. Section 7.3 presents benefits of the proposed action. Section 7.4
 presents a summary of the cost-benefit analysis, including NRC staff's determination of cost-

25 effectiveness.

1

#### 26 **7.1 Costs and Benefits of the No-Action Alternative**

27 Under the no-action alternative, NRC would not grant a license to IIFP to construct, operate and 28 decommission the facility. No DUF<sub>6</sub> would be deconverted into fluoride products (for commercial resale) and depleted uranium oxides (for disposal). Without a deconversion facility 29 30 such as the proposed facility, DUF<sub>6</sub> would continue to be stored, primarily at commercial 31 uranium enrichment facilities in the United States. Fluoride products would not be 32 manufactured and sold to end users. Planned or existing commercial enrichment facilities would not be able to send their DUF<sub>6</sub> to the IIFP facility for deconversion. As a result, the 33 proposed site would not be disturbed by the proposed project activities. Ecological, natural, and 34 socioeconomic resources would remain unaffected by the proposed action, except for what 35 36 occurred during preconstruction. All potential environmental impacts from the proposed action 37 (that is, not including preconstruction) would be avoided. Similarly, all project-specific 38 socioeconomic impacts (e.g., related to employment, economic activity, population, housing, 39 local finance) would be avoided.

- 40 Table 2.5 of Section 2.3 summarizes and compares the external environmental costs and
- 41 benefits of both the proposed action and the no-action alternatives. Section 4.1 provides details

42 on these external environmental and socioeconomic costs and benefits for the proposed action.

43 Section 4.3 provides details for the no-action alternative.

#### 1 7.2 Costs of the Proposed Action

2 The costs for a project are usually presented as internal and external costs. Internal costs are 3 those that are borne by the owner, IIFP in this instance. These costs are most easily expressed 4 as monetary costs. External costs are those borne by others or by the environment. Such 5 costs can be monetary, but most often include both quantitative and qualitative environmental 6 impacts. As described in Sections 2.1 and 2.2.2.2.1, IIFP intends to develop this project in two phases, with the Phase 1 component the subject of the current license application. Because 7 Phase 2 is closely related to Phase 1 and is a reasonably foreseeable action for which analysis 8 of cumulative impacts is required, this section presents both Phase 1 and Phase 2 costs. 9 Section 7.2.1 discusses costs during the construction phase, and Section 7.2.2 discusses costs 10 during the operations phase. 11

#### 12 7.2.1 Construction Costs

#### 13 **7.2.1.1** Internal Costs

14 Internal construction costs include capital costs and labor costs. All costs are presented in 200915 dollars.

16 IIFP's environmental report provides cost estimates based on the assumptions presented there.

17 Table 7-1 of this section presents the capital costs and labor costs. Both capital and labor costs

18 are spread out over the years of construction (2012 through 2013 for Phase 1 and 2015 through

19 2016 for Phase 2).

# Table 7-1. Construction Capital and Labor Costs for the IIFP Facility (millions of 2009 dollars)

Cost Category	Phase 1 Costs <sup>ª</sup> (in millions of dollars)	Phase 2 Costs <sup>a</sup> (in millions of dollars)	Total Phases 1 and 2 Costs (in millions of dollars)
	Capital Costs		
Fixed Capital			
DUF₄ plant	\$9 - \$12	0	\$9 - \$12
FEP plant	\$15 – \$19	0	\$15 – \$19
Oxide add-on plant	0	\$26 - \$34	\$26 – \$34
Balance of Plant	\$15 – \$20	\$1 - \$1.5	\$16 – \$21.5
Engineering, procurement, and construction management	\$7 – \$11	\$7 – \$9	\$14 – \$20
Project management and programs	\$2 - \$3	\$1 – \$1.5	\$3 - \$4.5
Contractor fees	\$2 - \$3	\$1 – \$2	\$3 – \$5
Contingency	\$5 - \$6	\$3 - \$4	\$8 – \$10
Subtotal Fixed Capital	\$55 – \$74	\$39 - \$52	\$94 – \$126
Development/Startup Capital			
Regulatory, licenses, permits	\$3 - \$4	\$1 – \$1.5	\$4 - \$5.5
Pre-startup working capital	\$9-\$12	\$1 - \$2	\$10 - \$14

#### 1 Table 7-1. Construction Capital and Labor Costs for the IIFP Facility (millions of 2009

#### 2 dollars) (Continued)

Cost Category	Phase 1 Costs <sup>a</sup> (in millions of dollars)	Phase 2 Costs <sup>a</sup> (in millions of dollars)	Total Phases 1 and 2 Costs (in millions of dollars)
Spare parts and startup inventories	\$3 - \$4	\$1 - \$1.5	\$4 - \$5.5
Subtotal Development/Startup	\$15 – \$20	\$3 - \$5	\$18 – \$25
Total Capital Costs	\$70 - \$94	\$42 - \$57	\$112 – \$151
	Labor Costs		
Construction and installation	\$22.3 - \$34.1	\$13.7 – \$20.9	\$36 – \$55
Engineering, procurement, and construction management	\$6.1 - \$9.2	\$3.7 – \$5.7	\$9.8 – \$14.9
Project management	\$1.6 - \$2.3	\$0.9-\$1.4	\$2.5 - \$3.7
Total Labor Costs	\$29.9 - \$45.6	\$18.4 - \$28.0	\$48.3 - \$73.6
Total Capital and Labor costs	\$99.9 - \$139.6	\$60.4 - \$85.0	\$160.3 - \$224.6

3 4 5 Source: IIFP, 2009

Phase 1 and Phase 2 labor costs are estimated from the cumulative costs, based on the 62 percent-38 percent cost split for capital costs as found in the capital costs.

6

#### 7 7.2.1.2 External Costs

- 8 External construction costs are summarized here.
- 9 Land Use: 259 ha (640 ac) of grazing land converted to industrial use
- 10 Historic and Cultural Resources: no resources expected to be affected
- 11 Visual Resources: no adverse impact expected
- Climatology, Meteorology, and Air Quality: small, temporary, and local impacts to air quality; 12
- 13 some small amount of CO<sub>2</sub> and other GHGs, criteria pollutants, and HAPs released
- 14 Geology, Mineral, and Soils: no prime farmland affected; 16 ha (40 ac) cleared
- 15 Water Resources: groundwater withdrawal a small percentage of that available; groundwater quality not expected to be adversely impacted: no surface water use or discharge 16
- Ecological Resources: 16 ha (40 ac) of grassland removed; no threatened or endangered 17 18 species expected to be affected
- 19 Socioeconomic Resources and Local Community Services: small decrease in available public
- 20 service capacities; small increases in local tax revenues; small influx of money to the local economy; small improvement in employment rate 21
- 22 Traffic and Transportation: small increase in traffic near the intersection of NM 483 and
- 23 US 62/180, but not sufficient to warrant mitigation

- 1 <u>Noise:</u> no adverse impact expected
- 2 <u>Public and Occupational Health Impacts:</u> construction injuries typical for industrial construction;
- 3 no fatalities expected statistically
- 4 <u>Waste Management:</u> waste generation a small percentage of existing disposal capacities

#### 5 7.2.2 Operations Costs

#### 6 7.2.2.1 Internal Costs

Internal operations costs include raw materials, utilities, marketing and distribution, operations
and maintenance, labor, waste disposal, and replacement capital costs. All costs are presented
in 2009 dollars. The annual costs presented were estimated based on a 40-year plant operating
life. The data presented here are from IIFP's environmental report (IIFP, 2009) and subsequent
responses to NRC staff's requests for additional information (IIFP, 2011), and based on the
assumptions presented in these documents.

#### 13 Raw Materials

14 IIFP states (IIFP, 2009) that the proposed plant would use relatively small amounts of raw

15 materials. This is because the primary input to the plant is a waste product from existing and

16 proposed commercial enrichment facilities. The primary raw materials, other than the DUF<sub>6</sub>

17 feedstock, are  $SiO_2$ ,  $B_2O_3$ ,  $Ca(OH)_2$ , KOH, and hydrogen gas. These materials are not

18 expected to be procured in the region of influence (Lea and Eddy counties). The annual costs

19 (in 2009 dollars) for raw materials are as follows:

20 Phase 1: \$1.89 million

21 Phase 2 (incremental): \$0.82 million

22 Cumulative: \$2.71 million

#### 23 Utilities

Utilities include electricity, natural gas, water, nitrogen, steam, and compressed air. Some of these utilities would be produced on site. However, approximately \$1.5 million (2009 dollars)

26 per year of utilities would be procured during the Phase 1 only facility operations between 2013

and the beginning of 2017. An additional \$1.7 million per year of utilities for Phase 2 would be

procured each year from 2017 through 2050 as a result of the expansion to the Phase 2 facility.

29 Beginning in 2017, the cumulative utilities procured from utility companies located in the region

30 or State would cost approximately \$3.2 million each year, thereby benefiting the local and state

31 economies.

#### 32 Marketing and Distribution

33 IIFP reports that the marketing and distribution of FEP products would likely amount to

34 8 percent of the SiF<sub>4</sub> cost or approximately \$200,000 to \$250,000 annually (2009 dollars). Only

35 SiF<sub>4</sub> is accompanied by any marketing and distribution costs because the other products are

36 sold to only a few customers under contracts. This is an annual cost that would be incurred

37 irrespective of the startup of Phase 2, because  $SiF_4$  is generated in the Phase 1 process.

#### 1 **Operations and Maintenance**

Operations and maintenance (O&M) costs would be those associated with purchasing materials
 for repair and replacement of equipment or infrastructure, and operating supplies such as office
 supplies, safety equipment, or laboratory chemicals. IIFP estimates that the annual O&M costs
 (2009 dollars) would be:

- 6 Phase 1: \$2.7 million
- 7 Phase 2 (incremental): \$1.6 million
- 8 Cumulative O&M cost: \$4.3 million
- 9 Not all of these monies would be spent in the region of influence.

#### 10 *Labor*

- 11 Section 4.1.2.8 presents the workforce requirements for the IIFP facility operations. In
- 12 Tables 7-8 and 7-9 of IIFP's environmental report (IIFP, 2009), IIFP projects the annual labor
- 13 costs for both Phase 1 and Phase 2. These are as follows, in 2009 dollars:

14	Phase 1:	\$7.9 million	to	\$9.1 million
15	Phase 2 (incremental):	\$1.4 million	to	\$1.7 million
16	Cumulative labor cost:	\$9.6 million	to	\$10.5 million

#### 17 Waste Disposal

- 18 The types and quantities of waste for disposal are reported in Section 4.1.2.12. The largest
- 19 disposal costs would be associated with depleted uranium oxide; however, other LLW, RCRA
- 20 waste, and sanitary waste would be disposed as well. The costs for Phase 1 and Phase 2
- waste disposal are presented in Table 7-10 of the IIFP's environmental report (IIFP, 2009 as
- 22 modified by IIFP [2011]) and are reproduced in Table 7-2.

#### 23 Table 7-2. Estimated Annual Waste Disposal Costs (millions of 2009 dollars)

Waste Type	Phase 1 (in millions of dollars)	Phase 2 (in millions of dollars)	Cumulative (in millions of dollars)
Depleted uranium oxide	\$2.6 - \$7.0	\$5.4 - \$15.5	\$8.0 - \$22.5
Other process low-level waste	\$0.25 - \$0.40	\$0.01 - \$0.05	\$0.26 - \$0.45
Miscellaneous low-level waste	\$0.23 - \$0.35	\$0.22 - \$0.30	\$0.45 - \$0.65
RCRA waste	\$0.009 - \$0.035	\$0.005 - \$0.010	\$0.014 - \$0.045
Sanitary waste	\$0.002 - \$0.003	negligible	\$0.002 - \$0.003
Total <sup>1</sup>	\$3.1 – \$7.8	\$5.6 – \$16	\$8.7 – \$24

24 25

#### 26 **Replacement Capital**

Totals rounded to two significant digits.

- 27 Replacement capital would be required to replace infrastructure and equipment over the life of
- the facility. IIFP estimates that replacement costs over the 40-year assumed life of the facility
- would be approximately \$60 million to \$85 million (2009 dollars); however, no replacement

- 1 capital expenditures are expected for the first 7 years. The costs accumulate more heavily as
- 2 the facility ages. The NRC staff calculated an average annual replacement capital cost of
- 3 \$1.8 million to \$2.8 million over the 13 years of maximum replacement expenditures.
- 4 Table 7-3 reports the values reported by IIFP in Chapter 7 of the environmental report
- (IIFP, 2009) and the subsequent response to NRC staff's requests for additional information
   (IIFP, 2011).

#### 7 Table 7-3. Estimated Replacement Capital Expenditures (millions of 2009 dollars)

Time Period	Phase 1 <sup>1</sup> (in millions of dollars)	Phase 2 <sup>1</sup> (in millions of dollars)	Cumulative (in millions of dollars)
2011 – 2016	0	0	0
2017 – 2027	\$4.6 - \$5.6	\$4.4 - \$5.4	\$9 — \$11
2028 – 2037	\$17.9 – \$21.9	\$17.2 – \$21.1	\$35 – \$43
2038 – 2050	\$16.3 – \$19.9	\$15.7 – \$19.1	\$32 - \$39
Total 40-year period	\$38.8 - \$47.4	\$37.3 - \$45.6	\$76 – \$93

8 9 <sup>1</sup> IIFP (2011) states that 51 percent and 49 percent of the replacement capital costs would be associated

- 9 with Phase 1 equipment and Phase 2 equipment, respectively.
- 10

#### 11 Summary of Internal Operations Costs

12 Table 7-4 provides the total internal operations costs per year.

#### 13 Table 7-4. Total Annual Internal Operations Costs (millions of 2009 dollars)

Type of Internal Cost	Phase 1 (in millions of dollars)	Phase 2 (in millions of dollars)	Cumulative (in millions of dollars)
Raw materials	\$1.89	\$0.82	\$2.71
Utilities	\$1.5	\$1.7	\$3.2
Marketing and distribution	\$0.20 - \$0.25	0.0	\$0.20 - \$0.25
O&M	\$2.7	\$1.6	\$4.3
Labor	\$7.9 – \$9.1	\$1.4 – \$1.6	\$9.6 – \$10.5
Waste disposal	\$3.1 – \$7.8	\$5.6 – \$16	\$8.7 - \$24
Replacement capital	\$38.8 - \$47.4	\$37.3 - \$45.6	\$76 – \$93
Total <sup>1</sup>	\$56 – \$71	\$48 - \$67	\$100 - \$140

14

4 <sup>1</sup> Totals rounded to two significant digits.

## 16 7.2.2.2 External Costs

- 17 External operations costs are summarized here.
- 18 Land Use: Land use would be consistent with other uses in the area
- 19 <u>Historic and Cultural Resources:</u> no resources expected to be affected

<sup>15</sup> 

- 1 <u>Visual Resources:</u> no adverse impact expected
- 2 <u>Climatology, Meteorology, and Air Quality:</u> small and local impacts to air quality
- 3 <u>Geology, Mineral, and Soils:</u> no adverse impact
- 4 <u>Water Resources:</u> groundwater withdrawal a small percentage of that available; groundwater 5 quality not expected to be adversely impacted; no surface water use or discharge
- 6 Ecological Resources: no adverse impact expected
- Socioeconomic Resources and Local Community Services: small decreases in public service
   capacities; small increases in local tax revenues; small influx of money to the local economy;
   small improvement in employment rate
- 10 Traffic and Transportation: small increase in traffic near the intersection of NM 483 and
- 11 US 62/180, but not sufficient to warrant mitigation; radiation doses to members of the public
- 12 from transport of radioactive wastes and depleted uranium far less than normal background
- 13 <u>Noise:</u> no adverse impact expected
- 14 <u>Public and Occupational Health Impacts:</u> operation injuries typical for industrial plant operation;
- 15 no fatalities expected statistically; radiological emissions produce immeasurably small impacts;
- 16 chemical emissions small and localized
- 17 <u>Waste Management:</u> waste generation a small percentage of existing disposal capacities
- 18 **7.3 Benefits of the Proposed Action**
- 19 7.3.1 Construction
- 20 **Taxes**
- 21 Phase 1 construction-related activities, purchases, and workforce expenditures would require
- several types of tax payments, including individual income taxes, gross receipts taxes, and
- 23 property taxes. Increased tax revenues are considered a benefit to the State of New Mexico,
- Lea County, the Hobbs Municipal School District, the New Mexico Junior College, the
- 25 communities in Lea County, and other locales where plant-related spending would occur.
- IIFP (2011) estimates that approximately \$554,400 of fee in lieu of property taxes would be paid
   to the Hobbs Municipal School District and the New Mexico Junior College during the Phase 1
- 28 construction period. IIFP is exempt from any other property tax.
- 29 IIFP estimates (in 2009 dollars) that Phase 1 construction costs would be between \$70 million
- 30 and \$94 million (Section 4.1.1.8). Some portion of those expenditures would occur within the
- 31 ROI and other counties nearby. The expenditures would generate gross receipts tax revenues
- 32 for both the affected counties and for the State of New Mexico (IIFP, 2011b). Because IIFP
- 33 would have an industrial revenue bond with Lea County, some facility-related expenditures
- 34 would be exempt from gross receipts taxes.

- 1 Regional spending on goods and services by IIFP employees would generate gross receipts tax
- 2 revenues for Lea and Eddy County municipalities, Lea County, Eddy County, New Mexico, and
- 3 other locales where spending occurs.

# 4 Employment

During Phase 1 construction of the IIFP facility, 80 percent of the 140 IIFP construction jobs are 5 6 expected to be filled by workers that already reside within the two-county ROI (Section 4.1.1.8). The 112 residents that would fill the construction jobs would represent 0.2 percent of the June 7 8 2010 labor force within the region. If all 112 of the jobs were filled by unemployed workers, the 9 unemployment rate in the region of influence would decrease by 0.2 percent. The remaining 10 28 jobs would be filled by workers that would migrate into the ROI. The in-migrating workers 11 would increase the labor force by 0.05 percent (Section 4.1.1.8). The 12 indirect jobs that would 12 be created during Phase 1 construction of the IIFP facility would likely be filled by regional 13 residents. If all 12 jobs were filled by unemployed workers, those workers would represent 14 0.3 percent of the unemployed labor force in June 2010 (Section 4.1.1.8).

# 15 **Economy**

- 16 IIFP (2011b) estimates that between \$9,140,000 and \$13,900,000 (2009 dollars) would be
- 17 infused into the economy annually during the construction period for labor and materials. Most
- 18 of these values would be spent within the ROI.

# 19 7.3.2 Operations

## 20 **Taxes**

21 Phase 1 operations-related activities, purchases, and workforce expenditures would require

several types of tax payments, including corporate income taxes, individual income taxes, gross

23 receipts taxes, and property taxes. Increased tax revenues are viewed as a benefit to the State

of New Mexico, Lea County, the Hobbs Municipal School District, the New Mexico Junior
 College, the communities in Lea County, and other locales where plant-related spending would

26 occur.

27 Table 4-21 presents the estimated corporate income and gross receipts taxes that would be

28 paid to the State of New Mexico and Lea County entities. The low estimate of corporate income

- and gross receipt taxes paid to the State is \$144,200,000 and \$6,500,000 to Lea County. The
- 30 low estimate on property taxes is \$8,700,000 to Lea County (IIFP, 2011b).
- 31 In addition to IIFP's income and gross receipts tax payments, plant employees would contribute
- 32 state individual income and state and county gross receipts tax revenues. IIFP facility employee
- arrings would be taxed as individual income. Regional spending on goods and services by
- 34 IIFP employees would generate gross receipts tax revenues for Lea County, Eddy County, the
- 35 State of New Mexico, and other locales where their spending would occur.

# 36 Employment

- 37 Approximately 80 percent of the IIFP operation positions would be filled by people currently
- residing in the two-county ROI (Table 4-19). Those 112 workers would represent 0.2 percent of
- the June 2010 two-county labor force (Section 4.1.2.8). If all 112 of these jobs were filled by
- 40 unemployed workers in the region, the unemployment rate would decrease by 0.2 percent.

- 1 Approximately 20 percent of the IIFP operation positions (28 jobs) would be filled by people
- 2 migrating into the region of influence from outside the region (Section 4.1.2.8). The in-migrating
- 3 workers would represent a 0.2 percent increase of the June 2010 labor force (Section 4.1.2.8).
- 4 The in-migration of 28 workers to fill operation positions would also create 51 new indirect jobs
- 5 within the ROI because of the multiplier effect (Section 4.1.2.8). If unemployed workers fill the
- 6 51 indirect jobs that would be created during the Phase 1 operation of the IIFP facility, they
- 7 would represent 1.3 percent of the unemployed labor force in June 2010.

#### 8 Economy

- 9 The regional economy would benefit from the capital investment expenditures and recurring
- 10 costs associated with the operation of the IIFP facility. IIFP has provided estimates for some of
- 11 these costs. The payroll associated with Phase 1 operating wages is within the range of
- 12 \$7,900,000 to \$9,100,000 annually (Section 4.1.2.8). Operations employees and workers in
- 13 indirect positions would spend earnings on goods and services within the region of influence.
- 14 Additional costs associated with operations include replacement capital, waste disposal,
- 15 insurance premiums, taxes, utilities, and maintenance materials and supplies. These
- 16 expenditures would range from \$17,315,000 to \$23,727,000 annually (Section 4.1.2.8).

#### 17 National Benefits

- 18 Long-term storage of DUF<sub>6</sub> poses potential health risks because of the physical and chemical
- 19 characteristics of DUF<sub>6</sub>. If DUF<sub>6</sub> is released to the atmosphere, it reacts with water vapor in the
- 20 air, forming HF fumes and a uranium-fluoride compound,  $UO_2F_2$ . These products are
- 21 chemically toxic. HF is an extremely corrosive gas that can damage the lungs and cause death
- if inhaled.
- 23 DUF<sub>6</sub> has been stored at DOE sites for approximately 40 years. The Defense Nuclear Facilities
- 24 Safety Board, in 1995, issued a Technical Report (DNFSB, 1995) calling for improved safety
- analysis, inspections, and handling procedures to ensure safe storage of  $DUF_6$ . DOE has since
- 26 embarked on a program of creating deconversion capability at two locations where uranium
- 27 enrichment has been performed.
- 28 The proposed IIFP facility would provide a benefit to the national uranium fuel cycle by ensuring
- that commercial enrichment facilities throughout the nation do not have to rely on long-termstorage.
- 31 Silicon tetrafluoride is used in the electronics industry. Boron trifluoride is used for ion
- 32 implantation, as a catalyst for polymer reactions, and as a gas in neutron radiation detectors.
- 33 Anhydrous hydrogen fluoride has many industrial uses. These byproducts of IIFP's
- 34 deconversion process are marketable. The benefit to the nation is that the IIFP plant would be
- an alternate source of inexpensive (because it is the byproduct of the main process) fluoride
- 36 products.

## 37 **7.4** Evaluation Summary of the Proposed IIFP Facility

- 38 The internal construction and operations costs for the IIFP facility are based on proprietary
- 39 business analyses performed by IIFP. Given that company investors are willing to pursue the
- 40 license in light of these costs, the NRC staff's concern is primarily evaluation of costs to the
- 41 communities around the facility and the State of New Mexico. Implementation of the proposed

- 1 action would have a SMALL positive overall economic impact on the region of influence. The
- 2 implementation of the proposed action would generate national, regional, and local benefits and3 costs.
- 4 The primary national benefit of building the proposed IIFP facility would be improved
- 5 management of the  $DUF_6$  part of the uranium fuel cycle. The regional benefits of building the
- 6 proposed IIFP facility would be increased employment, economic activity, and tax revenues in 7 the region around the site. Some of these regional benefits, such as tax revenues, accrue
- 8 specifically to Lea County. Other benefits may extend to neighboring counties in the state of
- 9 New Mexico.
- 10 Costs associated with the proposed IIFP facility are, for the most part, limited to the area 11 surrounding the site and the communities within commuting distance. These include monetary 12 and environmental costs. As summarized above, the environmental costs are SMALL to 13 MODERATE (for air quality). The influx of money into the State and local economies from the 14 proposed action would appear to more than offset the small financial burdens placed on 15 community services. The benefits to Lea County, Eddy County, the State of New Mexico, and 16 the nation's capacity to maintain the uranium fuel cycle weigh somewhat favorably for the 17 benefit side of this comparison.

## 18 7.5 References

- (DNFSB, 1995) U.S. Defense Nuclear Facilities Safety Board. 1995. Integrity of Uranium
   Hexafluoride Cylinders. Technical Report DNFSB/TECH-4. May 5, 1995.
- (IIFP, 2009) International Isotopes Fluorine Products. Inc. 2009. Fluorine Extraction Process
   and Depleted Uranium De-conversion Plant (FEP/DUP) Environmental Report, Revision A, ER-
- IFP-001. December 27, 2009. ADAMS Accession No. ML100120758.
- 24 (IIFP, 2011) International Isotopes Fluorine Products. 2011. Fluorine Extraction Process and
- 25 Depleted Uranium De-conversion Plant (FEP/DUP) Official Responses to Environmental Report
- 26 RAIs, Revision A. March 31, 2011. ADAMS Accession No. ML110970481.

## 8.0 SUMMARY OF ENVIRONMENTAL CONSEQUENCES

On December 30, 2009, IIFP submitted an application to the NRC for a license to construct,
operate, and decommission the proposed IIFP facility (IIFP, 2009). IIFP proposes to locate the
facility in Lea County, New Mexico, approximately 22.5 km (14 mi) west of Hobbs, New Mexico.
If licensed, the proposed facility would deconvert DUF<sub>6</sub> into fluoride products (for commercial
resale) and depleted uranium oxides (for disposal).

Source material licenses, such as the one requested for the proposed IIFP facility, are regulated under Title 10, Code of Federal Regulations, Part 40 (10 CFR 40), in accordance with the *Atomic Energy Act of 1954*. Section 102 of the *National Environmental Policy Act of 1969*, as amended (NEPA) (Public Law 91-190; Title 42, Section 4321 et seq., United States Code
[42 U.S.C. 4321 et seq.]), directs that an Environmental Impact Statement (EIS) is required for major Federal actions that significantly affect the quality of the human environment. Section 102(2)(C) of NEPA requires that an EIS include information about the following:

- environmental impacts of the proposed action,
- any adverse environmental effects that cannot be avoided, should the proposal be implemented,
- alternatives to the proposed action,

1

- the relationship between local short-term uses of the environment and the maintenance and enhancement of long-term productivity, and
- any irreversible and irretrievable commitments of resources that would be involved if the proposed action is implemented.

NRC's regulations under 10 CFR 51 implement the requirements of NEPA. Because the NRC is responsible for licensing this facility, the licensing action is a Federal action, and must meet the requirements of NEPA. Based on the EIS and other information [including the original license application and responses to Requests for Additional Information (RAIs) received by NRC from the applicant] and analysis of the magnitude of potential impacts, the NRC staff will determine whether to issue a license to IIFP for the construction, operation, and decommissioning of the proposed IIFP facility.

IIFP anticipates two phases to the project, but the current license application is for the first
phase only. Phase 2, under NEPA, is considered a "reasonably foreseeable future action"
(40 CFR 1508.7). Therefore, Phase 2 impacts are considered cumulative impacts, and have
been addressed in Section 4.2 of this draft EIS. IIFP expects to begin preconstruction activities
in late 2011. If the license application is approved, IIFP expects to begin facility construction in
2012, which would continue for one year. Phase 2 construction would begin in 2015 and
continue for one year.

As part of its license application, IIFP submitted an Environmental Report (ER). Information in the ER and supplemental environmental documentation provided by IIFP has been reviewed and independently verified by the NRC staff and used, in part, by the NRC staff in preparing this draft EIS. Upon acceptance of the ER, the NRC staff began the environmental review process described in 10 CFR 51 by publishing, on July 15, 2010, in the Federal Register (75 FR 42142) a Notice of Intent to prepare an EIS and conduct scoping. The purpose of the EIS scoping process was to assist in determining the range of actions, alternatives to the proposed action, 1 and potential impacts to be considered in the EIS, and to identify significant issues related to the

2 proposed action. Comments and information from the public and government agencies were

3 received during the scoping period. As part of the scoping process, the NRC staff held a public

- 4 scoping meeting on July 29, 2010, in Hobbs, New Mexico. NRC staff considered the public
- 5 comments received during the scoping process for preparation of this EIS; the summary of the
- 6 EIS scoping process is provided in Appendix A.
- In addition to reviewing IIFP's ER and supplemental documentation, the NRC staff consulted
   with appropriate Federal, State, and local agencies and Native American Tribes.
- 9 Included in this draft EIS are (1) the results of the NRC staff's analyses, which consider and
- 10 weigh the environmental effects of the proposed action; (2) mitigation measures for reducing or
- 11 avoiding adverse effects; (3) the environmental impacts of alternatives to the proposed action; 12 and (4) the NRC staff's assessment regarding the proposed action based on its environmental
- 13 review.
- 14 Potential environmental impacts are evaluated in this draft EIS using the three-level standard of
- 15 significance SMALL, MODERATE, or LARGE developed by the NRC using guidelines from
- the Council on Environmental Quality (CEQ) (40 CFR 1508.27). Table B-1 of 10 CFR 51,
- 17 Subpart A, Appendix B provides the following definitions of the three significance levels:
- SMALL Environmental effects are not detectable or are so minor that they would neither destabilize nor noticeably alter any important attribute of the resource.
- MODERATE Environmental effects are sufficient to alter noticeably, but not to destabilize, important attributes of the resource.
- LARGE Environmental effects are clearly noticeable and are sufficient to destabilize
   important attributes of the resource.

#### 24 8.1 Unavoidable Adverse Environmental Impacts

- 25 Section 102(2)(c)(ii) of NEPA requires that an EIS include information on any adverse
- 26 environmental effects that cannot be avoided, should the proposed action be implemented.
- Unavoidable adverse environmental impacts are those potential impacts that cannot be avoidedand for which no practical means of mitigation are available.
- 29 This section summarizes the environmental consequences for the proposed action that cannot 30 be avoided and for which no practical means of mitigation are available. Identification and 31 description of the environmental impacts for the proposed action that would result from construction, operation, and decommissioning of the proposed IIFP facility are presented in 32 33 Chapter 4, "Environmental Impacts." The mitigation measures that would be incorporated into 34 the proposed action to control and minimize potential adverse environmental impacts are 35 summarized in Chapter 5, "Mitigation Measures and Commitments." The monitoring programs 36 that would be incorporated into the proposed action are listed in Chapter 6, "Environmental 37 Measurements and Monitoring Programs."
- 38 Implementing the proposed action would result in unavoidable adverse impacts to land use,
- 39 ecological resources, groundwater quantity, and air quality. Unavoidable adverse impacts to
- 40 land use would occur at the initiation of the project, commencing with restricting the current land
- 41 use, grazing, from the property and committing it, for the duration of the facility license, to
- 42 industrial purposes. Site preparation will destroy up to 16 ha (40 ac) of Western Shortgrass

- 1 Prairie or Apacherian-Chihuhuan Mesquite Upland Scrub habitat. However, both habitats are
- 2 common throughout the region. Some topsoil would be lost during the grading and clearing, but
- 3 this loss would be minimized with BMPs. Animal habitats would be destroyed and some
- 4 mortality of individuals would occur during construction. The presence of the facility could
- 5 prevent some animals from foraging or nesting in the vicinity of the facility.
- 6 During construction and operation, facility operations will consume small amounts of
- 7 groundwater; the greatest groundwater use would occur during operations. The facility would
- 8 use a small amount (approximately 0.5 percent) of the estimated annual 40-year planning
- 9 period groundwater demand for Lea County, and 0.15 percent annually of the unappropriated
- 10 water rights assigned to Lea County by the New Mexico Office of the State Engineer.
- 11 Construction and operation would release small quantities of pollutants, including radionuclides
- 12 to the atmosphere. Emissions of  $CO_2$  and other greenhouse gases, and CO and  $SO_2$  during
- 13 construction would be SMALL, however, construction could result in MODERATE impacts from
- 14 NO<sub>2</sub>, PM<sub>2.5</sub> and PM<sub>10</sub> emissions. Construction impact to air quality would be localized and
- 15 temporary. BMPs would minimize impacts to air quality during construction. Plant design would
- 16 minimize emissions of radiological and chemical pollutants to levels well below regulatory limits;
- 17 concentrations higher than background will not be detectable beyond the site boundary, and the
- 18 releases will not adversely affect local or regional air quality.

### 198.2Irreversible and Irretrievable Commitments of Resources

- Environmental Review Guidance for Licensing Actions Associated with NMSS Programs
   [NUREG-1748 (NRC, 2003)], defines an "irreversible" commitment and an "irretrievable"
   commitment as follows:
- "Irreversible" refers to the commitment of environmental resources that cannot be restored.
- "Irretrievable" refers to the commitment of material resources that once used cannot be recycled or restored for other uses by practical means.
- The implementation of the proposed action as described in Section 2.1 would include the
  commitment of land, water, energy, raw materials, and other natural and manmade resources.
  Approximately 16 ha (40 ac) on the 259-ha (640-ac) site would be affected by the construction,
  operation, and decommissioning of the proposed IIFP facility.
- It is likely that, once the land has been committed to an industrial use, it will remain in industrial
   use in perpetuity, so this should be considered an irreversible commitment.
- 33 Groundwater use by the facility during both construction and operation would be consumptive.
- 34 Groundwater withdrawn from the Ogallala aquifer will not be returned to the aquifer. Some will
- 35 be lost to evaporation in the process, and the treated sanitary wastewater used to irrigate
- 36 landscaping will transpire to the atmosphere through the process of photosynthesis. The depth
- to groundwater at the site is approximately 30 ft, so it is unlikely any landscape water will returnto the groundwater.
- 39 Energy consumption will be in the form of gasoline and diesel fuel for construction equipment
- 40 and generators, and coal or natural gas to generate electricity to power the facility. Some
- 41 natural gas will be consumed in the production of hydrogen at the facility. These represent
- 42 irretrievable uses of those resources.

1 The construction and operation of the proposed IIFP facility would require commitments of 2 significant quantities of concrete, steel, nonferrous metals, plastics, and other material 3 resources. At decommissioning, certain building materials and equipment could be recycled, 4 however some materials would not be recyclable, and some materials would have been 5 consumed by the deconversion process. Resources used in the construction and operation of the facility that could not be reused or recycled at the end of their useful life would represent an 6 7 irreversible commitment. Materials consumed during the deconversion process would be 8 irreversible commitments of resources. Hazardous and radioactive waste streams would be 9 irreversible commitments of resources, as would the land needed to properly dispose of those 10 waste streams.

11 No other irreversible or irretrievable commitments of resources were identified for the 12 construction, operation, and decommissioning of the proposed IIFP facility.

# 138.3Relationship between Local Short-Term Uses of the Environment and the14Maintenance and Enhancement of Long-Term Productivity

Consistent with the CEQ definition in 40 CFR 1502.16 and the definition provided in NUREG 1748 (NRC, 2003), this draft EIS defines short-term uses and long-term productivity as follows:

- Short-term uses generally affect the present quality of life for the public (i.e., the 40-year license period for the proposed IIFP facility).
- Long-term productivity affects the quality of life for future generations on the basis of
   environmental sustainability (i.e., long-term is the period after license termination for the
   proposed IIFP facility).

Construction, operation, and decommissioning of the proposed IIFP facility would necessitate short-term commitments of resources. The short-term commitment of resources would include land, water and energy sources, and materials which could be recovered or recycled. Impacts would be minimized by mitigation measures and resource management. The short-term use of these resources would result in potential long-term socioeconomic benefits to the local area and the region, such as improvements to the local economy and infrastructure supported by worker income and tax revenues and the maintenance and enhancement of a skilled worker base.

- 29 Workers, the public, and the environment would be exposed to slightly elevated concentrations
- of radioactive and hazardous materials over the short term from the operation of the proposed
   IIFP facility due to process emissions and the transport and disposal of hazardous and
- 31 IIFP facility due to process emissions and the transport and disposal or
   32 radioactive waste.
- 33 Upon expiration of the license, IIFP would decommission the facility, recycle some equipment
  - 34 and restore the facility for another use. The use of the site and the buildings for other industrial
  - 35 purposes would constitute a long-term benefit to the community and would increase long-term
  - productivity. Continued employment, expenditures, and tax revenues generated during
     preconstruction, construction, and operation of the proposed IIFP facility and from future site
  - 37 preconstruction, construction, and operation of the proposed IFP facility and from future site 38 uses after the facility is decommissioned would directly benefit the local, regional, and State
  - 39 economies and would be considered a long-term benefit.

#### 1 8.4 References

2 (IIFP, 2009) International Isotopes Fluorine Products, Inc. 2009. Fluorine Extraction Process &
 3 Depleted Uranium De-conversion Plant (FEP/DUP) Environmental Report, Revision A, ER-IFP 4 001. December 27, 2009. ADAMS Accession No. ML100120758.

5 (NRC, 2003) U.S. Nuclear Regulatory Commission. 2003. Environmental Review Guidance for

6 Licensing Actions Associated with NMSS Programs, NUREG-1748, Washington D.C., 2003.

7 ADAMS Accession No. ML032450279.

1

## 9.0 LIST OF PREPARERS

#### 2 9.1 U.S. Nuclear Regulatory Commission Contributors

- 3 Matt Bartlett; NMSS Project Manager
- 4 BS, Physics, Bob Jones University, Greenville, SC, 1997
- 5 MS, Physics, Clemson University, Clemson, SC, 2000
- 6 PhD, Physics, Clemson University, Clemson, SC, 2004
- 7 Years of Relevant Experience: 6
- 8
- 9 Greg Chapman P.E., C.H.P; Analyst, Accidents
- 10 BEE, Georgia Tech 1987
- 11 ME, University of Florida, 1993
- 12 Graduate Certificate, University of Tennessee, 2010
- 13 Years of Relevant Experience: 18
- 14
- 15 Diana Diaz-Toro; Chief, Environmental Review Branch-A; General Reviewer
- 16 BS, Chemical Engineering, University of Puerto Rico, 2002
- 17 MBA, American University, 2008
- 18 Years of Relevant Experience: 9
- 19
- 20 Nathan Goodman; Reviewer, Ecological Resources
- 21 BS, Biology, Muhlenberg College, 1998
- 22 MS, Environmental Science, Johns Hopkins University, 2000
- 23 Years of Relevant Experience: 12
- 24
- 25 Christopher Grossman; Reviewer, Waste Management
- 26 BS, Civil Engineering, Purdue University, 1998
- 27 MS, Environmental Engineering & Science, Clemson University, 2001
- 28 Years of Relevant Experience: 9
- 29
- 30 Kellee L. Jamerson; Reviewer, Environmental Measurements and Monitoring Programs
- 31 BS, Environmental Science, Tuskegee University, 2006
- 32 Years of Relevant Experience: 3
- 33
- 34 Stephen Lemont, Ph.D.; Technical Reviewer, Statutory and Regulatory Requirements,
- 35 Alternatives, Reasonably Foreseeable Actions, Land Use, Historic and Cultural Resources,
- 36 Water Resources, Waste Management, and Geology, Minerals, and Soil
- BS, Chemistry, Brooklyn College of the City University of New York, 1971
- 38 PhD, Physical Chemistry, Columbia University, 1976
- 39 Years of Relevant Experience: 30
- 40
- 41 Asimios Malliakos, Ph.D.; EIS Project Manager; General EIS Reviewer
- 42 BS, Physics, University of Thessaloniki, Greece, 1975
- 43 MS, Nuclear Engineering, Polytechnic Institute of New York, 1977
- 44 PhD, Nuclear Engineering with a Minor Degree in Probability and Statistics, University of
- 45 Missouri-Columbia, 1980
- 46 Years of Relevant Experience: 30

47

- 1 Christepher A. McKenney; Contributor and Technical Reviewer, Waste Management
- 2 BS, Nuclear Engineering, Oregon State University, 1991
- 3 Years of Relevant Experience: 20
- 4
- 5 Johari Moore; Reviewer, Public and Occupational Health, Traffic and Transportation
- 6 BS, Physics, Florida A & M University, 2003
- 7 MSE, Nuclear Engineering and Radiological Sciences, University of Michigan, 2005
- 8 Years of Relevant Experience: 3
- 9
- 10 Ashley Riffle; Reviewer, Ecological Resources, Air Quality and Environmental Monitoring
- 11 BS, Biology, Frostburg State University, 2009
- 12 Years of Relevant Experience: 3
- 13
- 14 Jean Trefethen; Reviewer, Traffic and Transportation, Noise, and Public and
- 15 Occupational Health
- 16 BA, Biology, Carroll College, 1987
- 17 Years of Relevant Experience: 2

## 1819 9.2 Straughan Environmental and Tetra Tech Contributors

- 20 Lawson Bailey; Contributing Author, Affected Environment
- 21 BS, Biology, Virginia Polytechnic Institute & State University, 1979
- 22 Years of Relevant Experience: 32
- 23
- 24 Greg M. Beachley, Ph.D.; Contributor, Air Quality
- BS, Chemistry and BS, Biology, James Madison University, 2001
- 26 PhD, Analytical & Environmental Chemistry, University of Maryland, 2009
- 27 Years of Relevant Experience: 6
- 28
- 29 Jacqueline K. Boltz; Technical Editor, Public Outreach Manager
- 30 BA, French Language and Literature, Boston University, 1991
- 31 MBA, General Business, Boston University, 1991
- 32 Years of Relevant Experience: 19
- 33
- 34 Steven J. Connor; Analyst, Proposed Action and Alternatives and Cost-Benefit Analysis
- 35 Summary; Technical Reviewer
- BS, Physics, Georgia Institute of Technology, 1973
- 37 MS, Physics, Georgia Institute of Technology, 1974
- 38 Years of Relevant Experience: 34
- 39
- 40 Charles Conrad; Analyst, Air Quality and Traffic
- 41 BS, Chemical Engineering, University of Wisconsin Madison, 2002
- 42 Years of Relevant Experience: 5
- 43
- 44 Krista Dearing; Analyst, Geology, Minerals, Soils and Groundwater
- 45 BS, Geology, University of Cincinnati, 1991
- 46 MS, Geology, University of Cincinnati, 1993
- 47 Years of Relevant Experience: 16

48

- 1 Amanda J. Deering; Contributor and Technical Reviewer
- 2 BS, Environmental Studies, Towson University, 2010
- 3 Years of Relevant Experience: 1
- 4
- 5 Eric T. Duce; Contributor and Technical Reviewer, Land Use and Ecology
- 6 BS, Natural Resources Management, University of Maryland, 1998
- 7 MS, Environmental Science and Policy, Johns Hopkins University, 2005
- 8 Years of Relevant Experience: 11
- 9
- 10 Alverna R. (A.J.) Durham, Jr.; Analyst and Technical Reviewer, Air Quality
- 11 BS, Industrial Technology, North Carolina Agricultural and Technical State University, 1999
- 12 Years of Relevant Experience: 6
- 13
- 14 Kristin Fusco Rowe, P.E.; Analyst, Noise Abatement Specialist
- 15 BS, Engineering Science, Loyola College, 2002
- 16 Years of Relevant Experience: 9
- 17
- 18 Kristi Hagood; Analyst, Climatology, Meteorology, and Air Quality
- 19 BS, Chemistry, Converse College, 1998
- 20 MS, Astrophysical, Planetary and Atmospheric Sciences, University of Colorado, 2000
- 21 Years of Relevant Experience: 9
- 22
- 23 Tim J. Harvey, PMP; Program Manager
- 24 BS, Natural Resources, Cornell University, 1983
- 25 Years of Relevant Experience: 25
- 26
- 27 Justin M. Haynes; Technical Reviewer
- 28 BS, Integrated Science & Technology, Environmental Concentration, James Madison
- 29 University, 2003
- 30 Years of Relevant Experience: 7
- 31
- 32 Richard L. Heimbach, II, AICP; Project Manager
- 33 BS, Environmental Resource Management, Pennsylvania State University, 1989
- 34 Years of Relevant Experience: 20
- 35
- 36 Chimere M. Lesane-Matthews; Analyst, Land Use, Socioeconomics, Traffic and Transportation
- BS, Civil Engineering, Morgan State University, 2001
- 38 Years of Relevant Experience: 10
- 39
- 40 Anne Lovell; Contributor, Air Quality
- 41 BS, Chemical and Petroleum Refining Engineering, Colorado School of Mines, 1985
- 42 Years of Relevant Experience: 25
- 43
- 44 Lisa Matis; Analyst, Waste Management
- 45 MS, Mechanical Engineering, Stevens Institute of Technology, 1989
- 46 BS, Chemical Engineering, Stanford University, 1984
- 47 Years of Relevant Experience: 26

48

- 1 Sarah M. Michailof; Analyst, Historic and Cultural Resources 2 BA, Anthropology and Biology, University of North Carolina, Chapel Hill, 1994 3 MA, Historic Preservation, Goucher College, 2007 4 Years of Relevant Experience: 16 5 Phil Moore; Technical Editor 6 7 BA, English, University of South Carolina, 1975 MS, Wildlife Biology (Fisheries Emphasis), Clemson University, 1983 8 9 Post Graduate Study, Zoology, Clemson University, 1977 1979 10 Years of Relevant Experience: 25 11 12 Ellen K. Mussman; Analyst, Land Use, Ecology, Mitigation and Monitoring 13 BS, Conservation of Soil, Water, and the Environment, University of Maryland, College Park, 2002 14 15 MS, Forest Resources, University of Washington, 2006 Years of Relevant Experience: 6 16 17 18 Karen Patterson: Task Manager and Senior Reviewer BA, Biology, Randolph-Macon Woman's College, 1973 19 20 MA, Biology, Wake Forest University, 1977 21 MLIS, University of South Carolina, 1999 Years of Relevant Experience: 37 22 23 24 Nikki J. Radke; Contributor, Graphics 25 BS, Biology and Wildlife Management, University of Wisconsin-Stevens Point, 1999 MS, Wildlife Management, Texas Tech University, 2005 26 27 Years of Relevant Experience: 7 28 29 Noreen Raza; Contributor, Environmental Justice 30 BS, English, Towson University, 2003 31 Years of Relevant Experience: 5 32 33 Jay Rose; Analyst, Cumulative Impact Assessment, Health and Safety, Accidents, and 34 Executive Summary BS, Ocean Engineering, U.S. Naval Academy, 1983 35 36 JD, Catholic University, Columbus School of Law, 1996 37 Years of Relevant Experience: 27 38 Kenneth R. Scarlatelli; Technical Reviewer, Ecology 39 BS, Wildlife Biology, University of Massachusetts at Amherst, 1983 40 MA, Environmental Studies, Environmental Management Concentration, 1994 41 42 Years of Relevant Experience: 27 43 44 Alan Toblin; Analyst, Accidents 45 BE, Cooper Union, 1968
  - 46 MS, University of Maryland, 1970
  - 47 Years of Relevant Experience: 39

## 10.0 GLOSSARY

2 **Abatement:** Diminution in amount, degree, or intensity.

1

Activity: A measure of the rate at which a material emits nuclear radiation, usually given in
 terms of the number of nuclear disintegrations occurring in a given length of time. The common
 unit of activity is the curie (Ci), which amounts to 37 billion disintegrations per second. The
 international unit of activity is the becquerel (Bq) and is equal to one disintegration per second.

Air pollutant: Any substance in air which could, if present in high enough concentration, harm
 humans, animals, vegetation, or material. Pollutants may include almost any natural or artificial
 substance capable of being airborne.

Air quality: A measure of the concentrations of pollutants, measured individually, in the air.
 These concentrations are often compared to regulatory standards.

Air quality standards: The concentration of a pollutant in air prescribed by regulations that
 may not be exceeded during a specified time in a defined area. Air quality standards are used
 to provide a measure of the health-related and visual characteristics of the air.

ALARA: Acronym for "as low as (is) reasonably achievable." An approach to keep radiation exposures (both to the workforce and the public) and releases of radioactive material to the environment at levels that are as low as social, technical, economic, practical, and public policy considerations allow. ALARA is not a dose limit; it is a practice in which the objective is the attainment of dose levels as far below applicable limits as possible.

Alluvium: Clay, silt, sand, and/or gravel deposits found in a stream channel or in low parts of a stream valley that is subject to flooding. Ancient alluvium deposits frequently occur above the elevation of present-day streams.

Alternative site: A ranked site, other than the proposed site, that was evaluated in the finescreening step.

Ambient air: The surrounding atmosphere, usually the outside air, as it exists around people, plants, and structures. It is not the air in immediate proximity to emission sources.

Ambient Air Quality Standards: Standards established on a State or Federal level, that define
the limits for airborne concentrations of designated "criteria" pollutants (nitrogen dioxide, sulfur
dioxide, carbon monoxide, total suspended particulates, ozone, and lead), to protect public
health with an adequate margin of safety (primary standards) and to protect public welfare,
including plant and animal life, visibility, and materials (secondary standards).

Ambient Noise Level: A sound level that represents the background noise from community or
 environmental sound sources.

- 34 **Anhydrous:** Without water (H<sub>2</sub>O).
- 35 **Anthropogenic:** Caused or influenced by humans.
- 36 **Aqueous:** Related to water.

1 **Aquifer:** Geologic unit sufficiently permeable to conduct groundwater.

Area of potential effect (APE): The geographic area or areas within which an undertaking may directly or indirectly cause alterations in the character or use of historic properties, if any such properties exist. The area of potential effects is influenced by the scale and nature of an

5 undertaking and may be different for different kinds of effects caused by the undertaking.

6 **Assay:** The qualitative or quantitative analysis of a substance; often used to determine the 7 proportion of isotopes in radioactive materials.

- 8 Asymptomatic: Without symptoms.
- 9 **Atmosphere:** The layer of air surrounding the earth.
- 10 Atomic Energy Act of 1954 as amended: A Federal law that created the Atomic Energy
- 11 Commission, which later split into the Nuclear Regulatory Commission and the Energy and
- 12 Research and Development Administration (ERDA). ERDA became part of the Department of
- 13 Energy in 1977. This act encouraged development and the use of nuclear energy for the
- 14 general welfare and the security of the United States. This act authorized the Nuclear

15 Regulatory Commission to regulate and license fuel fabrication facilities that seek to receive,

16 possess, use, or transfer special nuclear material.

Attainment area: A region that meets the U.S. EPA National Ambient Air Quality Standards
 (NAAQS) for a criteria pollutant under the Clean Air Act.

Autoclave: A strong, pressurized, steam-heated vessel, as for laboratory experiments,
 sterilization, or cooking.

**Background radiation:** Radiation from: (1) naturally occurring radioactive materials, as they exist in nature prior to removal, transport, or enhancement or processing by man; (2) cosmic and natural terrestrial radiation; (3) global fallout as it exists in the environment; (4) consumer products containing nominal amounts of radioactive material or emitting nominal levels of radiation; and (5) radon and its progeny in concentrations or levels existing in buildings or the environment that have not been elevated as a result of current or past human activities.

- 27 **Baghouse:** A large chamber or room for holding bag filters used to filter gas streams.
- **Berms:** A level space, shelf, or raised barrier separating two areas.

**Baseline:** A quantitative expression of conditions, costs, schedule, or technical progress to

30 serve as a base or standard for measurement during the performance of an effort; the

- 31 established plan against which the status of resources and the progress of a project can be
- 32 measured.

**Basin:** A topographic or structurally low area or the area drained by a stream system.

34 **Basalt:** A fine-grained dark igneous (volcanic) rock that is low in silica content and has 35 congealed from a molten (magma) state. 1 Best Management Practices (BMP): Structural, nonstructural, and managerial techniques

- 2 recognized to be the most effective and practical means to reduce surface water and
- 3 groundwater contamination while still allowing the productive use of resources.

4 **Beta particle:** A charged particle emitted from a nucleus during radioactive decay, with a mass

5 equal to 1/1837 that of a proton. A negatively charged beta particle is identical to an electron.

- 6 A positively charged beta particle is called a positron. Large amounts of beta radiation may
- 7 cause skin burns, and beta emitters are harmful if they enter the body. Beta particles may be
- 8 stopped by thin sheets of metal or plastic.

Bioassay analyses: A method for quantitatively determining the concentration of a substance
 by its effect on the growth of a suitable animal, plant, or microorganism under controlled

- 11 conditions.
- 12 **Biomass:** The dry mass of living matter, expressed in terms of a given area or volume.
- **Bollard:** A strong wooden or metal post mounted on a wharf, quay, etc. to protect the
- 14 stationary structure from, and stop, a moving craft or vehicle.
- **Boom:** As used in this EIS, a temporary floating barrier launched on water to contain material such as an oil spill.
- Boron: Semi-metallic chemical element, with atomic number 5, which has the chemicalsymbol B.
- 19 Bounding: That which represents the maximum reasonably foreseeable event or impact. All
- 20 other reasonably foreseeable events or impacts would have fewer and/or less severe
- 21 environmental consequences.
- Buffer area: A designated area of land that is designed to permanently remain vegetated in an undisturbed and natural condition in order to protect an adjacent aquatic or wetland site from
- 24 upland impacts and to provide habitat for wildlife.
- Byproduct: A product from a manufacturing process that is not considered the principal
   material.
- Candidate species: A species of plants or animals considered as a candidate for possible
   listing as endangered or threatened by a government agency.
- 29 **Carbonaceous:** Consisting of, containing, relating to, or yielding the element carbon (carbon is 30 element with atomic number 6, and has the chemical symbol C).
- **Carbon monoxide:** An odorless, colorless, poisonous gas produced by incomplete burning of carbon in fuels. Exposure to carbon monoxide reduces the delivery of oxygen to the body's organs and tissues. Elevated levels can cause impairment of visual perception, manual
- 34 dexterity, learning ability, and performance of complex tasks.

Caliche: Calcium carbonate (chemical symbol CaCO<sub>3</sub>) deposited in the soils of arid or semiarid
 regions.

- 1 **Clarifier:** A piece of equipment that removes suspended impurities or solid matter by settling, 2 heating gently, or filtering.
- 3 **Clean Air Act:** A Federal law that requires the EPA to set and enforce air pollutant emissions 4 standards for stationary sources and motor vehicles.
- 5 **Climatology:** The science devoted to the study, over time, of the conditions of the natural 6 environment (rainfall, daylight, temperature, humidity, air movement) prevailing in specific 7 regions of the earth.
- 8 **Code of Federal Regulations (CFR):** All Federal regulations in force are published in codified 9 form in the Code of Federal Regulations.
- 10 **Coke:** The solid residue of impure carbon obtained from bituminous coal and other
- 11 carbonaceous materials after removal of volatile material by destructive distillation.
- 12 **Cold traps:** A device that condenses all vapors except the permanent gases into a liquid or 13 solid.
- 14 **Committed dose equivalent:** The predicted dose equivalent to a tissue or organ over a 50-
- 15 year period after an intake of a radionuclide into the body. It does not include dose
- 16 contributions from radiation sources external to the body. Committed dose equivalent is
- 17 expressed in units of rem (or sievert) (1 rem = 0.01 sievert).
- Committed effective dose equivalent: The sum of the committed dose equivalents to various
   organs or tissues in the body from radioactive material taken into the body, each multiplied by
   the tissue-specific weighting factor. Committed effective dose equivalent is expressed in units
- 21 of rem (or sievert).
- 22 **Community:** A group of people (or animals) within a defined area that could be exposed to
- 23 health risks from industrial pollutants or disturbed by noise, dust, and traffic associated with
- 24 development of an industrial facility but that could also benefit from improved employment
- 25 opportunities, higher land values, and infrastructure improvements associated with the project.
- 26 **Concentration:** The amount of a substance contained in a unit quantity (mass or volume) of a sample.
- 28 Conservative: When used with predictions or estimates, leaning on the side of pessimism. A
- conservative estimate is one in which the uncertain inputs are used in the way that provides a
- 30 reasonable upper limit of the estimate of an impact.
- 31 **Containment:** Retention of a material or substance within prescribed boundaries.
- 32 **Contamination:** The presence of an unwanted chemical or radiological constituent in or on a 33 material, person, property, or structure.
- 34 **Cooling water:** Water circulated through a nuclear reactor or processing plant to remove heat.
- **Cost-benefit analysis:** A formal quantitative procedure comparing costs and benefits of a proposed project or act under a set of pre-established rules.

- 1 **Council on Environmental Quality:** The President's Council on Environmental Quality (CEQ) 2 was established by the enactment of National Environmental Policy Act (NEPA). The CEQ is
- responsible for developing regulations to be followed by all Federal agencies in developing and
- 4 implementing their own specific NEPA implementation policies and procedures.
- 5 **Criteria pollutants:** Six pollutants (ozone, carbon monoxide, total suspended particulates,
- 6 sulfur dioxide, lead, and nitrogen oxide) known to be hazardous to human health and for which
   7 the EPA sets National Ambient Air Quality Standards under the Clean Air Act.
- 8 **Critical habitat:** The specific areas within the geographical area occupied by a species at the
- 9 time it is listed as threatened or endangered on which are found those physical or biological
- 10 features that are essential to the conservation of the species and that may require special
- 11 management considerations or protection. It also includes specific areas outside the
- 12 geographical area occupied by the species at the time it is listed if these areas are determined
- 13 to be essential for the conservation of the species.
- 14 **Cryogenic:** Of, or relating to low temperatures; or requiring low temperatures for storage.
- Cultural resources: Archaeological sites, architectural features, traditional use areas, and
   Native American sacred sites or special use areas.
- 17 **Cumulative impacts:** Cumulative impacts are those impacts on the environment that result
- 18 from the incremental impact of the action when added to other past, present, and reasonably
- 19 foreseeable future actions regardless of what agency (Federal or non-Federal) or person
- 20 undertakes such other actions. Cumulative impacts can result from individually minor but
- 21 collectively significant actions taking place over a period of time.
- 22 **Curie:** A unit of radioactivity equal to 37 billion  $(3.7 \times 10^{10})$  disintegrations per second.
- 23 **Daughter products:** The remaining nuclide left over from radioactive decay.
- 24 **Decibel (dB):** A standard unit for measuring sound-pressure levels based on a reference
- sound pressure of 0.0002 dyne per square centimeter. This is the smallest sound a human can
- hear. In general, a sound doubles in loudness with every increase of slightly more than 3
   decibels.
- 28 **Deciduous:** Falling off at maturity or tending to fall off and is typically used in reference to trees 29 or shrubs that lose their leaves seasonally.
- 30 **Decommissioning:** The removal of a facility from active service.
- 31 **Decontamination:** The reduction or removal of an unwanted chemical or radiological
- 32 constituent from a structure, area, object, or person. Decontamination of radiological
- 33 contamination may be accomplished by (1) treating the surface to remove or decrease the
- 34 contamination, (2) letting the material stand so that the radioactivity is decreased as a result of
- natural radioactive decay, or (3) covering the contamination to shield or attenuate the radiation emitted.
- **Deconversion:** As used in this EIS, the process by which uranium hexafluoride  $(UF_6)$  is
- 38 chemically converted to uranium oxide (UO<sub>2</sub>) producing anhydrous hydrogen fluoride (HF) and
- 39 other marketable fluoride byproducts.

1 **Degradation:** The process by which organic substances are broken down by living organisms.

Delaware Basin: An area in southeastern New Mexico and the adjacent parts of Texas where
 the Permian sea deposited a large thickness of evaporites some 220 to 280 million years ago.
 It is partially surrounded by the Capitan Reef.

5 **Depleted uranium:** Uranium having a percentage of uranium-235 smaller than the 0.7 percent 6 found in natural uranium. In the context of this EIS, it is the residue or tails from the uranium 7 enrichment process.

- 8 **Depleted uranium hexafluoride (DUF<sub>6</sub>):** A compound of uranium and fluorine from which 9 most of the uranium-235 isotope has been removed.
- 10 **Diffusion:** Movement of atoms, ions, or molecules of one substance into or through another as 11 a result of thermal or concentration gradients.
- 12 **Dike:** A barrier (typically, an embankment for controlling or holding back water; or, in geology, a 13 type of sheet intrusion that cuts discordantly across the geologic body).
- 14 **Dispersion:** The occurrence in which particles are dispersed in air, water, soil, or other another 15 medium.
- Dose equivalent: The product of absorbed dose in rad (or gray) in tissue and a quality factor.
   Dose equivalent is expressed in units of rem (or sievert).
- **Dose rate:** The radiation dose delivered per unit time (e.g., rem per hour).
- 19 **Ecology:** The science dealing with the relationship of all living things with each other and with 20 the environment.
- **Ecoregion:** A classification of land based on similar climate, vegetation, and topography.
- 22 **Effective dose equivalent:** The sum of the products of the dose equivalent received by
- specified organs or tissues of the body and a tissue-specific weighting factor. The effective
   dose equivalent is expressed in units of rem (or sievert).
- Effluent: A gas or fluid discharged into the environment, treated or untreated. Most frequently,
   the term applies to wastes discharged to surface waters.
- EIS: Environmental impact statement; a document required by the National Environmental
   Policy Act for proposed major Federal actions involving potentially significant environmental
   impacts.
- 30 **Emissions:** Substances that are discharged into the air.
- 31 Endangered species: Plants and animals that are threatened with extinction, serious
- depletion, or destruction of critical habitat. Requirements for declaring a species endangered
   are contained in the Endangered Species Act.

Endangered Species Act of 1973: An act requiring Federal agencies, with the consultation
 and assistance of the Secretaries of the Interior and Commerce, to ensure that their actions will

- 1 not likely jeopardize the continued existence of any endangered or threatened species or
- 2 adversely affect the habitat of such species.
- Enrichment (process): Increasing the concentration of the uranium isotope U<sup>235</sup> to more than
   that which exists in natural uranium ore, for use in atomic energy.
- 5 **Environment:** The sum of all external conditions and influences affecting the life development 6 and, ultimately, the survival of an organism.
- Environmental justice: The fair treatment of people of all races, cultures, incomes, and
   educational levels with respect to the development, implementation, and enforcement of
- 9 environmental laws, regulations, and policies. Fair treatment implies that no population of
- 10 people should be forced to shoulder a disproportionate share of the negative environmental
- 11 impacts of pollution or environmental hazards due to a lack of political or economic strength.
- 12 **Environmental monitoring:** The act of measuring, either continuously or periodically, some 13 quantity of interest, such as radioactive material in the air.
- 14 **Ephemeral stream:** A stream channel that carries water only during part of the year,
- 15 immediately after periods of rainfall or snowmelt.
- 16 **Equilibrium:** A state of rest in a chemical or mechanical system.
- 17 **ER:** Environmental Report required as part of an environmental assessment, which identifies,
- describes and evaluates the likely significant effects on the environment of implementing a planor program.
- 20 **Erosion:** Removal and transport of materials by wind, ice, or water on the earth's surface.
- **Escarpment:** A long, nearly continuous cliff or relatively steep slope facing in one general
- direction, breaking the continuity of the land by separating two level or gently sloping surfaces,
   and produced by erosion or faulting.
- **Exposure limit:** The level of exposure to a hazardous chemical (set by law or a standard) at which or below which adverse human health effects are not expected to occur.
- **Exposure pathways:** A route or sequence of processes by which a radioactive or hazardous material may move through the environment to humans or other organisms. Each exposure
- pathway includes a source or release from a source, an exposure point, and an exposure route.
- Fault: A fracture or a zone of fractures along which there has been displacement parallel to the fracture.
- 31 **Fauna:** The animal life of any particular region or time.
- Floodplain: Low-lying areas adjacent to rivers and streams that are subject to natural inundations typically associated with precipitation.
- Flora: The plant life occurring in a particular region, generally the naturally occurring or indigenous plant life.
- 36 **Fluorocarbon:** A halocarbon in which some hydrogen atoms have been replaced with fluorine.

- 1 **Fluorine:** The chemical element with atomic number 9, represented by the chemical symbol F.
- Formation: A mapable geologic body of rock identified by lithic characteristics and stratigraphic
   position. Formations may be combined into groups or subdivided into members.
- 4 **Fuel cycle:** The series of steps involved in supplying fuel for nuclear power reactors. It can
- 5 include mining, milling, isotopic enrichment, fabrication of fuel elements, use in a reactor,
- 6 chemical reprocessing to recover the fissionable material remaining in the spent fuel,
- 7 re-enrichment of the fuel material, re-fabrication into new fuel elements, and waste disposal.
- 8 Fugitive dust: Any solid particulate matter (PM) that becomes airborne, other than that emitted
- 9 from an exhaust stack, directly or indirectly as a result of the activities of man. Fugitive dust
- 10 may include emission from haul roads, wind erosion of exposed soil surfaces, and other
- 11 activities in which soil is either removed or distorted.
- Gamma: Short-wavelength electromagnetic radiation (high-energy photons) emitted In the
   radioactive decay of certain nuclides. Gammas are the same as gamma rays or gamma waves.
- 14 **Gaussian plume:** The distribution of material (a plume) in the atmosphere resulting from the
- release of pollutants from a stack or other source. The distribution of concentrations about the
- 16 centerline of the plume, which is assumed to decrease as a function of its distance from the
- 17 source and centerline (Gaussian distribution), depends on the mean wind speed and
- 18 atmospheric stability.
- 19 **Geology:** The science that deals with the earth; the materials, processes, environments, and
- history of the planet, especially the lithosphere, including the rocks, their formation, andstructure.
- Geology and Soils: Those Earth resources that may be described in terms of landforms,
   geology, and soil conditions.
- **Greenhouse gas**: A gas in an atmosphere that absorbs and emits radiation within the thermal infrared range.
- **Gross beta:** The total rate of emission of beta particles from a sample, without regard to energy distributions or source nuclides.
- **Groundwater:** All subsurface water, especially that contained in the saturated zone below the water table.
- 30 **Habitat:** The part of the physical environment in which a plant or animal lives.
- 31 Hazardous chemical: Under 29 CFR 1910, Subpart Z, "hazardous chemicals" are defined as 32 "any chemical, which is a physical hazard or a health hazard." Physical hazards include combustible liquids, compressed gases, explosives, flammables, organic peroxides, oxidizers, 33 pyrophorics, and reactives. A chemical is a health hazard when there is good evidence that 34 35 acute or chronic health effects occur in exposed individuals. Hazardous chemicals include carcinogens, toxic or highly toxic agents, reproductive toxins, irritants, corrosives, sensitizers, 36 hepatotoxins, nephrotoxins, agents that act on the hematopoietic system, and agents that 37 damage the lungs, skin, eyes or mucous membranes. 38

1 Hazardous waste: According to the Resource Conservation and Recovery Act, a waste that,

2 because of its characteristics, may (1) cause or significantly contribute to an increase in

- 3 mortality or an increase in serious irreversible illness, or (2) pose a substantial hazard to human
- 4 health or the environment when improperly treated, stored, transported, disposed of, or
- 5 otherwise managed. Hazardous wastes possess at least one of the following characteristics:
- 6 ignitability, corrosivity, reactivity, or toxicity. Hazardous waste is nonradioactive.
- Historic Resources: The sites, districts, structures, and objects associated with historic
   events, persons, or social or historic movements.

9 Historic and Cultural Resources: Cultural resources include any prehistoric or historic district,

- 10 site, building, structure, or object resulting from, or modified by, human activity. Historic
- 11 properties are cultural resources listed in, or eligible for listing in, the National Register of
- 12 Historic Places.
- 13 **Homogenous:** Describing a substance or population with uniform composition.

Hopper: A (usually funnel-shaped) container in which materials, such as chemicals, are storedin readiness for dispensing.

- 16 Hydraulic conductivity: A quantity that describes the rate at which water flows through an
- aquifer. It has units of length/time and is equal to the hydraulic transmissivity divided by the thickness of the aquifer.
- Hydrofluorocarbons: An organic chemical containing hydrogen, fluorine, and carbon; emitted
   as a byproduct of industrial manufacturing.
- Hydroperiod: The number of days per year that an area of land is inundated with water; or the length of time that there is standing water at a location.
- Indirect jobs: Jobs generated or lost in related industries within a regional economic area as a result of a change in direct employment.
- 25 **Ingestion:** To take in by mouth. Material that is ingested enters the digestive system.
- 26 **Inhalation:** To take in by breathing. Material that is inhaled enters the lungs.
- Integrated Safety Analysis (ISA): A formalized and documented process that identifies potential accident sequences in a plant's operations, designates items relied on for safety to either prevent such accidents or mitigate their consequences to an acceptable level, and describes management measures to provide reasonable assurance of the availability and reliability of items relied on for safety.
- Intermittent: As used in this EIS, a drainage feature that contains water for only part of the year, typically during wet seasons. An intermittent stream often lacks the biological and hydrological characteristics commonly associated with the conveyance of water.

Ionizing radiation: Radiation capable of displacing electrons from atoms or molecules to
 produce ions.

- 1 **Isotope:** An atom of a chemical element with a specific atomic number and atomic weight.
- 2 Isotopes of the same element have the same number of protons but different numbers of
- 3 neutrons. Isotopes are identified by the name of the element and the total number of protons
- 4 and neutrons in the nucleus. For example, uranium-235 is an isotope of uranium with 92
- 5 protons and 143 neutrons and uranium-238 is an isotope of uranium with 92 protons and 146
- 6 neutrons.
- 7 **Kilovolt (kV):** A unit of electrical potential equal to a thousand volts.
- 8 **Kilovolt-ampere (kVA)**: A unit of electrical power equal to 1000 volt-amperes.
- 9 **Land use:** The way land is developed and used in terms of the kinds of anthropogenic 10 activities that occur (e.g., agriculture, residential areas, industrial areas).
- Latent cancer fatalities (LCFs): Deaths resulting from cancer that has become active after a latent period following radiation exposure. For radiation exposure, latent cancer fatalities can be calculated from collective dose using the risk conversion factor of  $6x10^{-4}$  LCFs per person rem.
- 14 **Lithic:** Made of stone.
- 15 **Load factor:** The ratio of the average electric load to the peak load over a period of time.
- Loam: A rich, friable soil containing a relatively equal mixture of sand and silt, clay, andhumus.
- **Low-level mixed waste:** Low-level radioactive waste that also contains hazardous chemical components regulated under the Resource Conservation and Recovery Act.
- 20 Low-level radioactive waste: Wastes containing source, special nuclear, or by-product
- 21 material are acceptable for disposal in a land disposal facility. For the purposes of this
- 22 definition, low-level waste has the same meaning as in the Low-Level Radioactive Waste Policy
- Act, that is, radioactive waste not classified as high-level radioactive waste, transuranic waste,
- spent nuclear fuel, or by-product material as defined in section 11e.(2) of the Atomic Energy Act
   (uranium or thorium tailings and waste).
- Low-income population: A population where 25 percent or more of the population is identified as living in poverty.
- Magnitude (earthquake): A measure of the total energy released by an earthquake. It is
   commonly measured in numerical units on the Richter scale. Each unit is different from an
   adjacent unit by a factor of 30.
- Maim: To injure, disable or disfigure, usually by depriving of the use of a limb or other part of the body.
- 33 **Maximally exposed individual (MEI):** A hypothetical person who—because of proximity,
- activities, or living habits—could receive the highest possible dose of radiation or of a hazardous
   chemical from a given event or process.
- 36 Meteorological tower: An individual data acquisition point for weather and air related
- information (e.g., wind speed, wind direction, precipitation, opacity, etc.)

1 **Meteorology:** The science dealing with the atmosphere and its phenomena, especially as 2 relating to weather.

- 3 **Migration:** The natural travel of a material through the air, soil, or groundwater.
- 4 **Millirem (mrem):** One thousandth of a rem (0.001 rem).
- 5 **Mitigation:** An action or actions implemented to lessen or alleviate impacts to a resource from
- a proposed action or activity. The purpose of mitigative actions is to avoid, minimize, rectify, or
   compensate for any adverse environmental impact.
- 8 **Mixed waste:** Waste that contains both "hazardous waste" and "radioactive waste" as defined 9 in this glossary.
- Modified Mercalli Intensity: A measurement of earthquake intensity based on the effects to people and structures. Ranges from I (low) to XII (total destruction), as opposed to the Richter scale, which measures the energy of the earthquake. Mercalli scale is often used to classify
- 13 earthquakes that were not recorded on modern seismographs.
- National Ambient Air Quality Standards (NAAQS): Air quality standards established by the Clean Air Act, as amended. The primary NAAQS are intended to protect the public health with an adequate margin of safety, and the secondary NAAQS are intended to protect the public
- 17 welfare from any known or anticipated adverse effects of a pollutant.
- National Emission Standards for Hazardous Air Pollutants (NESHAP): Emission standards
   for the control of releases of specified hazardous air pollutants, including radionuclides. These
   were implemented in the Clean Air Act Amendments of 1977.
- National Environmental Policy Act (NEPA) of 1969: A Federal law constituting the basic national charter for protection of the environment. The act calls for the preparation of an environmental impact statement (EIS) for every major Federal action that may significantly affect the quality of the human or natural environment. The main purpose is to ensure that environmental information is provided to decision makers so that their actions are based on an understanding of the potential environmental and socioeconomic consequences of a proposed action and the reasonable alternatives
- 27 action and the reasonable alternatives.
- National Historic Preservation Act (NHPA): A Federal law providing that property resources
   with significant national historic value be placed on the National Register of Historic Places. It
- does not require permits; rather, it mandates consultation with the proper agencies whenever it
- 31 is determined that a proposed action might impact a historic property.
- 32 National Pollutant Discharge Elimination System (NPDES): Federal permitting system
- 33 mandated by the Clean Water Act required for any discharges to waters of the United States.
- National Register of Historic Places: A list maintained by the National Park Service of
   architectural, historic, archaeological, and cultural sites of local, state, or national importance.
- 36 **Native vegetation:** Plants that have evolved in a particular region and environment.
- 37 **Nocturnal:** Of, relating to, or occurring in the night.

- **Nonattainment areas:** An area that has been designated by the EPA, or the appropriate State air quality agency, as exceeding one or more national or State Ambient Air Quality Standards.
- 3 **Nonferrous:** Not composed of or containing iron.
- NO<sub>x</sub>: Oxides of nitrogen, primarily nitrogen oxide and nitrogen dioxide. These are produced
   primarily by combustion of fossil fuels, and can constitute an air pollution problem.
- 6 **Offgas treatment:** An array of technologies to discharge, collect (filter), or destroy (catalyze, 7 react, or combust) the vapors removed from soils or other media.
- 8 **Order of magnitude:** A multiple of ten. When a measurement is made with a result such as 9  $3 \times 10^7$ , the exponent of 10 is the order of magnitude of that measurement. To say that this 10 result is known to within an order of magnitude is to say that the true value lies between  $3 \times 10^6$ 11 and  $3 \times 10^8$ .
- 12 **Organic compounds:** Of or designating carbon compounds. (Some simple compounds of carbon, such as carbon dioxide, are frequently classified as inorganic compounds.)
- 14 **Oxide:** A compound consisting of an element combined with oxygen.
- 15 **Ozone:** A molecule of oxygen in which three oxygen atoms are chemically attached to each other.
- 17 **Package:** In the regulations governing the transportation of radioactive materials, the
- 18 packaging together with its radioactive contents as presented for transport.
- 19 **Packaging:** A shipping container without its contents.
- Particulate matter: Materials such as dust, dirt, soot, smoke, and liquid droplets that are emitted into the air by sources such as factories, power plants, automobiles, construction activity, fires, and naturally by wind.
- Peak ground acceleration: The maximum acceleration experienced by the particle on the ground during the course of the earthquake motion.
- 25 **Permeability:** The capability of a soil or rock to transmit a fluid.
- Perennial: A drainage feature that contains water year-round during a year of normal rainfall.
   A perennial stream exhibits the typical biological, hydrological, and physical characteristics
   commonly associated with the continuous conveyance of water.
- Personnel monitoring: The use of portable survey meters to determine the amount of radioactive contamination on individuals; or, the use of dosimetry to determine an individual's
- 31 occupational radiation dose.
- 32 **Person-rem:** A measure of the radiation dose to a given population; the sum of the individual 33 radiation doses received by that population.
- pH: A measure of the hydrogen ion concentration in aqueous solution. Pure water has a pH of
   7, acidic solutions have a pH less than 7, and alkaline solutions have a pH greater than 7.

- 1 **Photosynthesis:** The process in green plants and certain other organisms by which
- carbohydrates are synthesized from carbon dioxide and water using light as an energy source. 2
- 3 **Physiographic:** Geographic regions based on geologic setting.
- 4 **Playa lake:** A temporary lake, or its dry often salty bed, in a desert basin.
- 5 **Plume:** The elongated pattern of contaminated air or water originating at a point source, such as a smokestack or a hazardous waste disposal site. 6
- 7 **PM**<sub>10</sub>: Particulate matter with a 10-micron (mircrometer, µm) or less aerodynamic diameter. 8 PM<sub>10</sub> includes PM<sub>2.5</sub>.
- PM<sub>2.5</sub>: Particulate matter with aerodynamic diameter of 2.5 micron or less. Since it is very 9 10 small, PM<sub>2.5</sub> is important because it can be inhaled deep into the lungs.
- **Point source:** A source of effluents that is readily identifiable and can be treated as if it were a 11
- point. This includes stacks, pipes, conduits, and tanks. A point source can be either a 12 continuous source or a source that emits effluents only intermittently.
- 13
- 14 **Pollutant:** Any material entering the environment that has undesired effects.
- 15 **Pollution:** The addition of an undesirable agent to the environment in excess of the rate at which natural processes can degrade, assimilate, or disperse it. 16
- Population dose: The sum of the radiation doses received by the individual members of a 17 18 population.
- **Porosity:** Percentage of void space in a material. 19
- 20 Potable water: Water that is safe for human consumption.
- 21 **Potash:** A potassium compound often used in agriculture and industry.
- 22 **Prehistoric:** Predating written history, in North America, also predating contact with 23 Europeans.
- 24 **Production well:** A well used to retrieve water, petroleum, or gas from underground.
- 25 **Purge gas:** Inert gases used in chemical processes to flush a system of other gases.
- 26 **Quaternary:** Noting or pertaining to the present period of Earth's history, forming the latter part
- of the Cenozoic era, originating about 2 million years ago and including the Recent and 27
- Pleistocene epochs. 28
- 29 **Radiation:** Ionizing radiation; e.g., alpha particles, beta particles, gamma rays, X-rays,
- neutrons, protons, and other particles capable of producing ion pairs in matter. As used in this 30 document, radiation does not include nonionizing radiation. 31
- 32 **Radiation standards:** Exposure standards, permissible concentrations, rules for safe handling,
- regulations for transportation, regulations for industrial control of radiation, and control of 33
- radioactive material by legislative means. 34

1 Radioactive waste: Materials from nuclear operations that are radioactive or are contaminated

- with radioactive materials and for which there is no practical use or for which recovery isimpractical.
- 4 **Radioactivity:** The property or characteristic of radioactive material to undergo spontaneous
- 5 transformations ("disintegrations" or "decay") with the emission of energy in the form of
- 6 radiation. It means the rate of spontaneous transformations of a radionuclide. The unit of
- 7 radioactivity is the curie (or becquerel).  $(1 \text{ curie} = 3.7 \times 10^{10} \text{ becquerel}).$
- 8 **Radionuclide:** A nuclide that emits radiation by spontaneous transformation.
- 9 **Radon:** A colorless, radioactive, inert gaseous element formed by the radioactive decay of 10 radium.
- **Reactant:** A substance participating in a chemical reaction, especially a directly reacting substance present at the initiation of the reaction.
- 13 **Recharge:** The downward vertical flow of groundwater to an aquifer. Recharge may be from
- 14 seepage through the unsaturated zone (for unconfined aquifers) or downward flow from
- 15 overlying layers (for confined aquifers).
- 16 **Region of influence (ROI):** The physical area that bounds the environmental, sociological,
- 17 economic, or cultural features of interest for the purpose of impact analysis. A site-specific
- 18 geographic area that includes the counties where approximately 90 percent of the site's current
- 19 employees reside.
- Rem: A common (or special) unit of dose equivalent, effective dose equivalent, or committed
   dose equivalent.
- Resource Conservation and Recovery Act (RCRA): This Act was designed to provide
   "cradle to grave" control of hazardous chemical wastes.
- Restricted area: Any area to which access is controlled for the protection of individuals from
   exposure to radiation and radioactive materials.
- 26 **Riparian:** Associated with stream banks or margins.
- 27 **Risk:** The likelihood of suffering a detrimental effect as a result of exposure to a hazard. In
- accident analysis, the probability weighted consequence of an accident, defined as the accident frequency per year multiplied by the consequence.
- 30 **Risk assessment (chemical or radiological):** The qualitative and quantitative evaluation
- performed in an effort to define the risk posed to human health and/or the environment by the
- 32 presence or potential presence and/or use of specific chemical or radiological materials.
- Rotary calciner: An industrial processing kiln or oven and a drum using indirect heating and
   mixing.
- **Runoff:** The portion of rainfall that is not absorbed by soil, evaporated, or transpired by plants,
- 36 but finds its way into streams directly or as overland surface flows.

- 1 **Sanitary/industrial waste:** Nonhazardous, nonradioactive liquid and solid waste generated by normal housekeeping activities.
- 3 **Scrubber:** An apparatus for purifying a gas.
- 4 **Sediment:** Eroded soil particles that are deposited downhill or downstream by surface runoff.
- 5 **Seismic:** Pertaining to any earth vibration, especially an earthquake.
- 6 **Seismicity:** All of the earthquakes that may occur in a region, regardless of magnitude.
- Semi-conductor: Any of various solid crystalline substances having electrical conductivity
   greater than insulators but less than good conductors.
- 9 Shielding: Any material or obstruction that absorbs radiation and thus tends to protect
   10 personnel or materials from the effects of ionizing radiation.
- 11 **Sievert (Sv):** A unit of radiation dose used to express a quantity called equivalent dose. This 12 relates the absorbed dose in human tissue to the effective biological damage of the radiation by

13 taking into account the kind of radiation received, the total amount absorbed by the body, and

14 the tissues involved. Not all radiation has the same biological effect, even for the same amount

15 of absorbed dose. One sievert is equivalent to 100 rem.

- 16 **Silicon:** A nonmetallic element occurring extensively in the earth's crust in silica and silicates.
- Silt: A sedimentary material consisting of fine mineral particles intermediate in size betweensand and clay.
- 19 Sink: A natural or artificial means of absorbing or removing a substance or a form of energy20 from a system.
- **Slurry pump:** A machine composed of an impeller, casing, shaft/bearing assembly, shaft seal and sleeve, and drive; to increase the pressure of a liquid and solids mixture (slurry) through rotational/centrifugal force and convert electrical energy into kinetic energy; which drives the mixture from one location to another.
- 25 **Soil association unit:** A landscape or soil grouping that has a distinctive proportional pattern 26 of soils; it normally consists of one or more major soils and at least one minor soil, and is named 27 for the major soil(s).
- 28 **Solidification:** To make solid, compact, or hard.
- 29 **Source material:** Uranium or thorium ores containing 0.05 percent uranium or thorium
- 30 regulated under the Atomic Energy Act. In general, this includes all materials containing
- 31 radioactive isotopes in concentrations greater than natural and the by-product (tailings) from the
- 32 formation of these concentrated materials
- Source term: The kinds and amounts of radionuclides in an assumed release of radioactive
   material.

- 1 State Historic Preservation Officer (SHPO): The State officer charged with the identification
- and protection of prehistoric and historic resources in accordance with the National Historic
   Preservation Act.
- 3 Preservation Act.
- 4 **Stormwater:** The flow of water that results from precipitation and that occurs immediately
- 5 following rainfall or as a result of snowmelt.
- 6 **Subcritical:** Incapable of sustaining a nuclear fission chain reaction.
- 7 **Succulents:** Having thick, fleshy, water-absorbing leaves or stems.
- 8 **Sumps:** A hole at the lowest point of a building or facility into which water is drained in order to 9 be pumped out.
- 10 **Surface water:** A creek, stream, river, pond, lake, bay, sea, or other waterway that is directly 11 exposed to the atmosphere.
- 12 **Surge tank:** A tank used to absorb surges in flow.
- **Tails:** In the uranium enrichment process, tails refers to uranium hexafluoride with a reduced concentration of the uranium-235 isotope.
- 15 **Tectonic activity:** Movement of the earth's crust, produced by internal forces, such as uplift, 16 subsidence, folding, faulting, and seismic activity.
- 17 **Teragram:**  $10^{12}$  grams or a million metric tons ("tera" represents a factor of  $10^{12}$ ).
- 18 **Terrestrial:** Living or growing on land; not aquatic.
- 19 **Tertiary:** The first period of the Cenozoic era (after the Cretaceous period of the Mesozoic era
- 20 and before the Quaternary period), thought to have covered the span of time between 65 million
- 21 years and 3 to 2 million years ago. The Tertiary period is divided into five epochs: the
- 22 Paleocene, Eocene, Oligocene, Miocene, and Pliocene.
- Threatened Species: Any species likely to become an endangered species within the
   foreseeable future throughout all or a significant portion of its range. Requirements for declaring
- a species threatened are contained in the Endangered Species Act.
- **Title V:** Title V of the 1990 Clean Air Act Amendments requires all major sources and some minor sources of air pollution to obtain an operating permit. A title V permit grants a source
- permission to operate. The permit includes all air pollution requirements that apply to the
- source, including emission limits and monitoring, record keeping, and reporting requirements. It
- also requires that the source report its compliance status with respect to permit conditions to the
- 31 permitting authority.
- **Topography:** The shape of Earth's surface or the geometry of landforms in a geographic area.
- **Top soil:** The fertile, surface portion of a soil; usually dark colored and rich in organic material.
- 34 **Total effective dose equivalent (TEDE):** The sum of the effective dose equivalent from
- radiation sources external to the body during the year plus the committed effective dose

- 1 equivalent from radionuclides taken into the body. A 50-year time interval is assumed for
- 2 determining committed dose.
- **Toxic Substances Control Act (TSCA):** A Federal law authorizing the U.S. Environmental Protection Agency to secure information on all new and existing chemical substances and to control any of these substances determined to cause unreasonable risk to public health or the environment. This law requires that the health and environmental effects of all new chemicals be reviewed by the EPA before such chemicals are manufactured for commercial purposes.
- 8 **Transient species**: Traveling nonresident, individuals of distinct animal species; migrating 9 between seasonal breeding habitat, and overwintering or feeding habitat.
- 10 **Transuranic waste**: Waste containing more than 100 nanocuries of alpha-emitting transuranic
- (atomic number greater than 92) isotopes per gram of waste with half-lives greater than20 years.
- 13 Unconfined aquifer: An aquifer that is not confined by a less-permeable confining unit. An 14 aquifer where the water table elevation represents the hydraulic potential.
- Unincorporated area: An area that is not located within the jurisdiction of any local
   government. Such unincorporated areas are governed and taxed by county-level government.
- 17 **Uranium:** A radioactive element with the atomic number 92 and, as found in natural ores, an
- 18 atomic weight of approximately 238. The two principal natural isotopes are uranium-235
- 19 (0.7 percent of natural uranium), and uranium-238 (99.3 percent of natural uranium). Natural
- 20 uranium also includes a minute amount of uranium-234.
- Viewscape: Those features which provide a range of sight that can be identified as providing a community asset such as, but not limited to, pleasing vistas, scenes and views that provide a sense of place and character.
- 24 **Viewshed:** The area on the ground that is visible from a specific location.
- Venturi scrubber: A "wet" scrubber, using gas atomizing spray ejection technology to control
   fine (under 10 micrometers diameter) particulate matter.
- Volatile organic compound: Any compound containing carbon and hydrogen in combination with any other element that has a vapor pressure of 77.6 millimeters of mercury (1.5 pounds
- 29 per square inch) absolute or greater under actual storage conditions.
- 30 Waste management: The planning, coordination, and direction of functions related to
- 31 generation, handling, treatment, storage, transportation, and disposal of waste. It also includes
- 32 associated pollution prevention and surveillance and maintenance activities.
- 33 Water deluge system: A sprinkler system employing open sprinklers that are attached to a
- 34 piping system that is connected to a water supply through a valve that is opened by the
- operation of a detection system installed in the same areas as the sprinklers; when this valve
- 36 opens, water flows into the piping system and discharges from all sprinklers attached thereto;
- deluge systems are used where large quantities of water are needed quickly to control a fast-
- 38 developing fire; deluge valves can be electrically, pneumatically or hydraulically operated.

- 1 Water resources: This term includes both freshwater and marine systems, wetlands,
- 2 floodplains, and ground water.
- Wetlands: Land or areas exhibiting the following characteristics: hydric soil conditions; saturated or inundated soil during some part of the year and plant species tolerant of such conditions; also, areas that are inundated or saturated by surface or groundwater at a frequency and duration sufficient to support, under normal circumstances, a prevalence of vegetation typically adapted for life in saturated soil conditions. Wetlands generally include swamps.
- 8 marshes, bogs, and similar areas.
- Wildlife corridor: An area of habitat connecting wildlife populations otherwise separated by
   human activities.
- Wind rose: A plot of wind direction and speed showing the distribution of directions that the wind blows from at a measurement site. The proportion of the time that a wind blows from any given direction is indicated by the length of the "petal" on the wind rose.
- 14 **Wind speed:** The speed of air movement measured for a set height above ground level (agl) at
- 15 a meteorological observing site. This height may vary depending on the location. Typically,
- 16 anemometers at National Weather Service stations are placed at 32 ft 10 inches (10 m) agl;
- 17 however, some are still found at 20 ft (6 m) agl.

1	APPENDIX A
2	
3	SCOPING SUMMARY

NG
ESS
-

#### 1 A.1 INTRODUCTION

11

12

13

14 15

16

On December 30, 2009, International Isotopes Fluorine Products, Inc. (IIFP) submitted an 2 application to the U.S. Nuclear Regulatory Commission (NRC) for a license to construct and 3 operate a proposed Fluorine Extraction Process (FEP) and Depleted Uranium De-conversion 4 Plant (FEP/DUP) to be located at a site 22.5 kilometers (km) (14 miles [mi]) west of the City of 5 6 Hobbs in Lea County, New Mexico. An Environmental Report was also submitted by IIFP at that time. If licensed, the FEP/DUP facility would be used for the deconversion of commercially-7 generated depleted uranium hexafluoride (DUF<sub>6</sub>) inventories into depleted uranium oxide and 8 9 other deconversion products. 10

In accordance with NRC regulations in Title 10 of the Code of Federal Regulations (10 CFR) Part 51 (10 CFR 51), which implement the National Environmental Policy Act of 1969, as amended (NEPA), the NRC staff is preparing an Environmental Impact Statement (EIS) for the proposed FEP/DUP facility as part of its decision-making process. The EIS will examine the potential environmental impacts associated with the proposed facility. The NRC staff has not identified any cooperating agencies for the preparation of this EIS. In addition to the EIS, the NRC staff will prepare a Safety Evaluation Report (SER) which will document the staff's review

17 of safety and security issues associated with the proposed facility.

On July 15, 2010, NRC published in the *Federal Register* (FR) a Notice of Intent to prepare an EIS and to conduct the public scoping process (75 FR 41242). The public scoping comment period ended on August 30, 2010. Scoping is an early part of the NEPA process designed to help determine the range of actions, alternatives, and potential impacts to be considered in the EIS, and to identify significant issues related to the proposed action. In addition to the public scoping process, the NRC staff solicits input from State, local and other Federal agencies, and

24 potentially affected Native American Tribes in order to focus on issues of genuine concern.

On July 29, 2010, the NRC staff held a public scoping meeting in Hobbs, New Mexico, to receive oral and written comments from interested parties. The public scoping meeting began with NRC staff providing a description of the NRC's roles, responsibilities, and mission. A brief overview of the licensing process was followed by a description of the environmental review process and a discussion of how the public can participate. The majority of the meeting was reserved for the public to ask questions and make comments on the scope of the environmental review.

As part of the environmental review process, the NRC staff has requested information regarding 32 the scope of its environmental review from several sources. The NRC staff initiated consultation 33 34 with the New Mexico State Historic Preservation Officer (SHPO), in accordance with the procedures in 36 CFR 800 to meet the requirements of Section 106 of the National Historic 35 36 Preservation Act. In accordance with 36 CFR 800.3(f), the NRC staff has requested information from Native American Tribal members identified by the SHPO and the NRC staff. The NRC 37 staff has also consulted with representatives of the U.S. Fish and Wildlife Service (USFWS) as 38 39 required by Section 7 of the Endangered Species Act. The National Park Service was 40 contacted and indicated that no parks would be affected by the project.

This scoping summary report addresses only comments received through the public scoping

42 process and will be included as an Appendix of the EIS. Input from consulting agencies and

43 potentially affected Native American Tribes will also be used as a basis for the impact 44 assessments performed for each resource area. Correspondence with the SHPO and

44 potentially-affected Native American Tribes are included in Appendix B of this draft EIS.

- 1 Correspondence with the USFWS, the National Park Service, and New Mexico Environment
- 2 Department (NMED) are also included in Appendix B of this draft EIS.
- 3 This report has been prepared to summarize the comments received during the scoping
- 4 process as required in 10 CFR 51.29(b). After publication of the draft EIS, the public will be
- 5 invited to submit comments on the draft EIS. Availability of the draft EIS, the dates of the public
- 6 comment period, and information about a public meeting to discuss the draft EIS will be
- 7 announced in the Federal Register, on the NRC's website (http://www.nrc.gov/public-
- 8 involve.html), and in the local news media. After evaluating comments on the draft EIS, the
- 9 NRC staff will issue a final EIS that will serve as the basis for the NRC's consideration of
- 10 potential environmental impacts in its decision on whether to license the proposed facility.
- 11 This report is organized into four main sections. Section 1 provides an introduction and
- 12 background information on the environmental review process. Section 2 summarizes the
- 13 comments and concerns expressed by government officials, agencies, and the public. Section
- 14 3 identifies the issues that the draft EIS will address and Section 4 describes those issues that
- are not within the scope of the draft EIS. Where appropriate, Section 4 also identifies other
- places in the decision-making process where issues that are outside the scope of the draft EIS
- 17 may be considered.

#### 18 A.2 ISSUES RAISED DURING THE SCOPING PROCESS

#### 19 **A.2.1 Overview**

The public scoping process is an important component in determining the major issues that the NRC staff should address in the draft EIS. The comments provided by the public addressed several subject areas related to the IIFP proposed facility and the development of the draft EIS. Members of the public were able to submit comments on the scope of the IIFP proposed facility draft EIS by e-mail, postal mail, and by speaking and/or submitting written comments at the

- 25 public scoping meeting held in Hobbs, New Mexico, on July 29, 2010. The scoping period
- 26 ended on August 30, 2010.
- Approximately 60 individuals not affiliated with the NRC staff attended the July 29, 2010, public scoping meeting in Hobbs, New Mexico. During the meeting, one individual asked a specific question about the licensing process. Ten individuals offered specific oral comments related to the proposed FEP/DUP facility. Including the comments received in the scoping meeting, a total of 28 oral and written comments were received from various individuals during the public scoping period, which ended on August 30, 2010. The scoping meeting transcript and the
- 33 scoping comment letters received by the NRC are available on the NRC website, electronic
- reading room, at http://www.nrc.gov/reading-rm/adams/web-based.html. The ADAMS
- accession number for the scoping meeting transcript is ML102210424.
- 36 In addition to private citizens, the commenters included:
- A representative of Senator Tom Udall
- A Lea County Commissioner
- A Hobbs City Commissioner
- The Mayors of the Cities of Hobbs and Eunice
- The City Manager of Eunice
- State Senator Carroll Leavell (Letter read on his behalf)

- 1 Individuals providing oral and written comments addressed several subject areas related to the
- 2 environmental review process of the proposed FEP/DUP facility. The following general topics
- 3 categorize the comments received during the public scoping period:
- 4 General support or opposition
- 5 Socioeconomics
- 6 Waste Management
- 7 Water Resources
- 8 Geology and Seismicity
- 9 Transportation
- Public and Occupational Health
- Out of Scope
- 12 In addition to raising issues about the potential environmental impacts of the proposed facility,
- 13 some commenters offered opinions and concerns that typically would not be included in an EIS.
- 14 Although noted by the NRC in this summary document, comments of this type are not within the
- 15 scope of environmental issues to be analyzed.
- 16 Other statements may be relevant to the proposed action, but have no direct bearing on the
- evaluation of alternatives or on the decision-making process regarding the proposed action. For
- instance, general statements of support for or opposition to the proposed action fall into this
- 19 category. Comments of this type have been noted but are not used in defining the scope and
- 20 content of the EIS.

#### 21 A.2.2 Summary of Issues Raised

- 22 Several individuals provided comments regarding the beneficial potential socioeconomic
- 23 impacts of the proposed facility on the local community. Other comments addressed potential
- impacts or risks posed by the facility due to seismic concerns, availability of water sources,
- transportation and disposal of waste, and possible health impacts associated with nuclear
- facilities. The following summary groups the comments received during the scoping period by technical area and issue.
- 28 A.2.2.1 General Support or Opposition
- 29 Several commenters expressed general support for the FEP/DUP facility. One commenter
- expressed opposition to locating the FEP/DUP facility, or any facility that deals with nuclear byproducts, in an area with a history of earthquakes and over an aquifer.

#### 32 A.2.2.2 Socioeconomics

Three commenters expressed support for the project, specifically for the jobs that will be created by construction and operation of the facility and the positive economic impact it will have on the region.

#### 36 A.2.2.3 Waste Management

- Two commenters supported the project as a way to use uranium 'tails' that will be generated at the nearby URENCO USA uranium enrichment plant. One commenter stated that a disposal
  - A-7

- path for waste from the FEP/DUP facility to the Andrews County, Texas, nuclear waste disposal
   facility is an unsafe disposal path. This commenter also requested that the EIS include disposal
- 3 site suitability requirements, as described in 10 CFR 61.50.

#### 4 A.2.2.4 Water Resources

5 One commenter stated that the EIS should include the aquifer map that has been prepared by 6 Mesa Water Company. The same commenter also stated that Lea County lacks an adequate 7 water supply for a nuclear project. This commenter expressed concern about a site that may 8 potentially be used for disposal of waste from the FEP/DUP facility being located over the 9 Ogallala Aquifer. The commenter also stated that the water supply of Hobbs, Eunice, and Jal 10 risks being polluted by allowing a nuclear project in the area.

#### 11 A.2.2.5 Geology and Seismicity

- 12 One commenter stated that the EIS should include the seismic hazards that have been
- 13 indicated for Lea County by the U.S. Geological Survey. This commenter also stated that the
- 14 Lea County site should not have been selected due to its seismic history. The commenter also
- 15 expressed concerns about possible contamination of the Ogallala Aquifer by nuclear waste
- 16 released during an earthquake.

#### 17 A.2.2.6 Transportation

- 18 One commenter expressed concerns about the transportation of waste from the facility in Lea
- 18 County (New Mexico) to the Andrews County, Texas, nuclear waste disposal facility just across 20 the state line.

#### 21 A.2.2.7 Public and Occupational Health

- 22 One commenter submitted a New Mexico Department of Health report showing elevated cancer
- rates in Lea County compared to other parts of the state and stated concern that allowing
- 24 nuclear industry in the area will raise cancer rates.

## 25 A.2.2.8 Out of Scope

One commenter stated that the New Mexico Environment Department's denial of his request to set up offsite radiation monitors should be included in the EIS. One commenter stated that employees of various federal agencies should waive their liability immunity through the Federal Tort Claims Act and be fully liable for any damages, pollution to the water table, and loss of livelihood and health of Lea County citizens caused by any future earthquakes.

## 31 A.3 SCOPE OF THE ENVIRONMENTAL IMPACT STATEMENT

The NEPA (42 U.S.C. 4321, et seq., as amended), and the NRC's implementing regulations for NEPA (10 CFR 51), specify in general terms what should be included in an EIS prepared by the NRC staff. Regulations established by the Council on Environmental Quality (40 CFR 1500-1508), while not binding on the NRC, provide useful guidance. Additional guidance for meeting NEPA requirements associated with licensing actions can be found in NUREG-1748,

37 "Environmental Review Guidance for Licensing Actions Associated with NMSS Programs."

Pursuant to 10 CFR 51.71(a), in addition to public comments received during the scoping

process, the EIS will also consider matters discussed in the IIFP Environmental Report. In
 accordance with 10 CFR 51.71(b), the EIS will consider major points of view and objections

accordance with 10 CFR 51.71(b), the EIS will consider major points of view and objections
 concerning the environmental impacts of the proposed action raised by other Federal, State,

and local agencies, by any affected Indian Tribes/Pueblos, and by other interested persons.

6 Pursuant to 10 CFR 51.71(c), the EIS will list all Federal permits, licenses, approvals, and other

7 entitlements that must be obtained in implementing the proposed action, and will describe the

status of compliance with these requirements. Any uncertainty as to the applicability of these

9 requirements will be addressed in the EIS.

10 In accordance with 10 CFR 51.71(d), the draft EIS will include a preliminary analysis that

11 considers and weighs the environmental effects of the proposed action, the environmental

12 impacts of the alternatives to the proposed action, and alternatives available for reducing or

13 avoiding adverse environmental effects. In the analysis, due consideration will be given to

compliance with environmental quality standards and regulations that have been imposed by

15 Federal, State, regional, and local agencies having responsibilities for environmental

16 protections. The environmental impact of the proposed action will be evaluated in the EIS with

17 respect to matters covered by such standards and requirements, regardless of whether a

18 certification or license from the appropriate authority has been obtained. Compliance with

applicable environmental quality standards and requirements does not negate the requirement
 for the NRC to weigh all environmental effects of the proposed action, including the degradation,

if any, of water quality, and to consider alternatives to the proposed action, including the degradation, if any of water quality, and to consider alternatives to the proposed action that are available for

22 reducing adverse effects.

23 While satisfaction of the NRC standards and criteria pertaining to radiological effects is

necessary to meet the licensing requirements of the Atomic Energy Act, the EIS will also, for the

25 purposes of NEPA, consider the radiological and nonradiological effects of the proposed action

and alternatives. The development of the EIS is closely coordinated with the SER prepared by

the NRC staff to evaluate the potential health and safety impacts of the proposed action. The

EIS will also contain a discussion of the potential cumulative impacts of the proposed action.

29 Pursuant to 10 CFR 51.71(f), the draft EIS will include a preliminary recommendation by the

30 NRC staff with respect to the proposed action. Any such recommendation will be reached after

considering the environmental effects of the proposed action and reasonable alternatives, and

32 after weighing the costs and benefits of the proposed action.

One goal in writing the EIS is to present the impact analyses in a manner that makes it easy for the public to understand. This EIS will provide the basis for the NRC decision with regard to potential environmental impacts. Those resources with potential significant impacts will be discussed in greater detail in the EIS than resources with potential minor or no impacts. This should allow readers of the EIS to focus on issues that were determined to be important in reaching the conclusions supported by the EIS. The following topical areas and issues will be addressed in the EIS.

40 <u>Alternatives.</u> The EIS will describe and assess the no-action alternative and other reasonable 41 alternatives to the proposed action. Other alternatives may include alternative sites or

42 alternative processes to the proposed chemical process.

As <u>Need for the Facility.</u> The EIS will provide a discussion of the need for the proposed FEP/DUP
 facility.

Compliance with Applicable Regulations. The EIS will list relevant permits and regulations that 1

apply to the proposed FEP/DUP facility. These include air, water, and solid waste disposal 2 3 permits.

Land Use. The EIS will discuss the potential land use impacts associated with the proposed 4 site preparation, construction, and operating activities. As appropriate, the assessment will 5 6 include an analysis of mitigation measures to address potential adverse impacts.

7 Transportation. The EIS will discuss the potential impacts associated with the transportation of 8 the construction materials, feed material, product, and waste during both normal transportation and under credible accident scenarios. The potential impacts on local transportation routes due 9 to workers, delivery vehicles, and waste removal vehicles will be evaluated. As appropriate, the 10 assessment will include an analysis of mitigation measures to address potential adverse 11 12 impacts.

- 13 Geology and Soils. The EIS will assess the potential impacts to the geology and soils of the
- proposed FEP/DUP facility. The potential for earthquakes or any other major ground motion 14
- considerations will be addressed in the SER and potential environmental impacts of those 15 phenomena will be evaluated in the EIS. As appropriate, the assessment will include an 16
- analysis of mitigation measures to address potential adverse impacts. 17
- 18 Water Resources. The EIS will assess the potential impacts on surface water and groundwater
- quality and water use due to the proposed action. As appropriate, the assessment will include 19
- an analysis of mitigation measures to address potential adverse impacts. 20

21 Ecological Resources. The EIS will assess the potential environmental impacts on ecological resources, including plant and animal species. Threatened and endangered species and critical 22 habitats that may occur in the area will be discussed. The outcomes of consultations with 23 resource protection agencies, as required by Section 7 of the Endangered Species Act of 1973 24 (16 U.S.C. Section 1536(a)(2)), will be discussed. As appropriate, the assessment will include 25 an analysis of mitigation measures to address potential adverse impacts. 26

27 Air Quality. The EIS will make determinations concerning the meteorological conditions of the site location, the ambient air quality, the contributions of other sources to air quality, and the 28 potential impacts of site preparation, construction, and operation of the proposed FEP/DUP 29 facility on local air quality. In addition, the EIS will consider the impact of the proposed facility 30 31 on climate change. As appropriate, the assessment will include an analysis of mitigation 32 measures to address potential adverse impacts.

- *Noise.* The EIS will discuss the potential impacts associated with noise from site preparation, 33
- construction, operation, and decommissioning of the proposed FEP/DUP facility. As 34
- 35 appropriate, the assessment will include an analysis of mitigation measures to address potential
- adverse impacts. 36
- 37 Historic and Cultural Resources. The EIS will address the potential impacts of the proposed
- 38 FEP/DUP facility on the historic and archaeological resources of the area. The outcomes of
- consultations with historic and cultural resource protection agencies, consistent with Section 39
- 106 of the National Historic Preservation Act of 1966 (36 CFR 800) will be discussed. As 40

appropriate, the assessment will include an analysis of mitigation measures to address potential 41

adverse impacts. 42

- 1 <u>Visual and Scenic Resources.</u> Potential impacts to the overall visual and scenic character of
- 2 the area will be addressed. As appropriate, the assessment will include an analysis of
- 3 mitigation measures to address potential adverse impacts.
- 4 <u>Socioeconomics.</u> The EIS will address demography, economic base, labor pool, housing,
- 5 utilities, public services, education, and recreation potentially affected by the proposed action
- and alternatives. The hiring of new workers from outside the area could lead to potential
- 7 impacts on regional housing, public infrastructure, and economic resources. Potential
- population changes leading to changes in the housing market and demands on the public
   infrastructure will be assessed. As appropriate, the assessment will include an analysis of
- 9 Intrastructure will be assessed. As appropriate, the assessment will include an 10 mitigation measures to address potential adverse impacts.
- 10 mitigation measures to address potential adverse impacts.
- 11 <u>Costs and Benefits.</u> The EIS will compile in one place the costs and benefits of the proposed
- project so that a determination can be made of any net positive benefit to Lea County, the region, and the Nation. The EIS will compare the potential environmental and monetary costs
- and benefits of constructing and operating the proposed FEP/DUP facility.
- 15 <u>Resource Commitments.</u> The EIS will identify the potential for any unavoidable adverse
- 16 impacts and irreversible and irretrievable commitments of resources. It will also address the
- 17 relationship between local, short-term uses of the environment and the maintenance and
- 18 enhancement of long-term productivity. Associated mitigative measures and environmental
- 19 monitoring requirements will be presented, as applicable.
- 20 <u>Public and Occupational Health.</u> The EIS will include a determination of potentially adverse
- effects on human health that result from chronic and acute exposures to ionizing radiation and
- hazardous chemicals, and from physical safety hazards. Potentially adverse effects on human
   health might occur during site preparation, construction, operation, or decommissioning.
- Potential impacts associated with the implementation of the proposed action will be assessed
- under normal operation and credible accident scenarios. As appropriate, the assessment will
- 26 include an analysis of mitigation measures to address potential adverse impacts.
- 27 <u>*Waste Management.*</u> The EIS will discuss the management of wastes, including by-product 28 materials, generated from the site preparation, construction, and operation of the proposed
- FEP/DUP facility to assess the potential impacts of generation, storage, and disposal.
- 30 <u>Decommissioning</u>. The EIS will provide a discussion of facility decommissioning and associated 31 potential impacts.
- 32 <u>Cumulative Impacts.</u> The EIS will address the potential cumulative impacts from past, present,
- and reasonably foreseeable future activities at and near the site, including preconstruction
- 34 activities and a proposed facility expansion.
- *Environmental Justice.* The EIS will address any potential disproportionately high and adverse
   environmental impacts of the proposed FEP/DUP facility on low-income and minority
   populations.

# 38A.4ISSUES CONSIDERED TO BE OUTSIDE THE SCOPE OF THE ENVIRONMENTAL39IMPACT STATEMENT

- 40 The purpose of an EIS is to assess the potential environmental impacts of a proposed action in
- order to assist in an agency's decision-making process in this case, NRC's licensing process.

1 As noted in Section 2.1, some issues and concerns raised during the scoping process are not

2 relevant to the EIS because they are not directly related to the assessment of potential

3 environmental impacts or the decision-making process. The lack of in-depth discussion in the

- 4 EIS, however, does not mean that an issue or concern lacks value. Issues beyond the scope of
- the EIS either may not yet be at the point where they can be resolved or are more appropriately
- 6 discussed and decided in other venues.

7 Some of the issues raised during the public scoping process for the proposed facility are outside

8 the scope of the EIS, but are analyzed in the SER. For example, health and safety issues are 9 considered in detail in the SER prepared by the NRC staff for the proposed action and are

summarized in the EIS. The EIS and the SER are related in that they may cover some of the

11 same topics and may contain similar information, but the analysis in the EIS is focused on the

12 assessment of potential environmental impacts. In contrast, the SER deals primarily with safety

evaluations and procedural requirements or license conditions to ensure the health and safety

of workers and the general public. The SER also covers other aspects of the proposed action

15 such as demonstrating that the applicant will provide adequate funding for the proposed facility

16 in compliance with the NRC's financial assurance regulations.

17 Some of the issues raised during the public scoping process are not addressed in the EIS as they are not appropriate for resolution in the EIS. Other issues, including support of or 18 19 opposition to nuclear facilities and the liability of federal workers under the Federal Tort Claims Act, are also beyond the scope of the EIS. The mission of the NRC is to license and regulate 20 the Nation's civilian use of byproduct, source, and special nuclear materials in order to protect 21 22 public health and safety, promote the common defense and security, and protect the 23 environment. The NRC's regulations are designed to protect both the public and workers 24 against radiation hazards from industries that use radioactive materials. The NRC's scope of 25 responsibility includes regulation of commercial nuclear power plants; research, test, and training reactors; nuclear fuel cycle facilities; medical, academic, and industrial uses of 26 27 radioactive materials; and the transport, storage, and disposal of radioactive materials and wastes. Activities not within the jurisdiction of the NRC are not subject to NRC regulations nor 28 appropriate for consideration in the NRC's decision making process. 29

30

1	APPENDIX B
2	
3	CONSULTATION/CORRESPONDENCE

June 29, 2010

The Honorable Louis Maynahonah Sr. Chairman Apache Tribe of Oklahoma P.O. Box 1220 Anadarko, OK 73005

#### SUBJECT: INITIATION OF THE NATIONAL HISTORIC PRESERVATION ACT SECTION 106 PROCESS FOR INTERNATIONAL ISOTOPES FLUORINE PRODUCTS, INC. PROPOSED FLUORINE EXTRACTION PROCESS & DEPLETED URANIUM DE-CONVERSION PLANT

Dear Chairman Maynahonah:

1

International Isotopes Fluorine Products, Inc. (IIFP), a wholly owned subsidiary of International Isotopes, Inc. (INIS), has submitted a license application to the U.S. Nuclear Regulatory Commission (NRC) to construct, operate, and decommission a proposed uranium processing facility. The facility is proposed to be located within a 640-acre section near Hobbs, New Mexico in Lea County (see enclosed map), of which approximately 40 acres would be developed. The 40-acre site would be fenced in and contain process-related buildings and an administrative office building. The proposed facility would provide services to the uranium enrichment industry for de-conversion of depleted uranium hexafluoride (DUF<sub>6</sub>) into uranium oxides for long-term stable disposal. The proposed facility would also produce high-purity inorganic fluorides for applications in the electronic, solar panel, and semiconductor markets and anhydrous hydrofluoric acid for various industrial applications.

As established in Title 10 Code of Federal Regulations Part 51 (10 CFR Part 51), the NRC regulation that implements the National Environmental Policy Act of 1969, as amended, the NRC is preparing an Environmental Impact Statement (EIS) for the proposed action. The NRC process includes an opportunity for public and intergovernmental participation in the environmental review. We want to ensure that you are aware of our efforts and pursuant to 10 CFR 51.28(b), the NRC invites you to provide input to the scoping process for this EIS. In addition, as outlined in 36 CFR 800.8(c), the NRC plans to coordinate compliance with Section 106 of the National Historic Preservation Act of 1966 through the requirements of the National Environmental Policy Act of 1969. In accordance with Section 106 of the National Historic Preservation Act, the EIS will include an analysis of potential impacts to historic and cultural properties. To support the environmental review, the NRC is requesting information to facilitate the identification of tribal historic sites or cultural resources that may be affected by the proposed facility. Any input you provide will be used to enhance the scope and quality of our review in accordance with 10 CFR 51 and 36 CFR 800. After assessing the information you provide, the NRC will determine what additional actions are necessary to comply with Section 106 of the National Historic Preservation Act.

We would also like to invite you to attend a public meeting that we will be holding on Thursday, July 29, 2010, at the Lea County Event Center, 5101 Lovington Highway in Hobbs, New Mexico, from 5:30 p.m. until 8:30 p.m. The purpose of this meeting is to solicit comments from stakeholders and members of the public on the scope of the EIS review. L. Maynahonah

The IIFP license application is publicly available in the NRC Public Document Room (PDR) located at One White Flint North, 11555 Rockville Pike, Rockville, Maryland, 20852, or from the NRC's Agencywide Documents Access and Management System (ADAMS). The ADAMS Public Electronic Reading Room is accessible at <a href="http://www.nrc.gov/reading-rm/adams.html">http://www.nrc.gov/reading-rm/adams.html</a>. The ADAMS Public Electronic Reading Room is accessible at <a href="http://www.nrc.gov/reading-rm/adams.html">http://www.nrc.gov/reading-rm/adams.html</a>. The accession number for the license application is ML100630503. Persons who do not have access to ADAMS or encounter problems, should contact the NRC's PDR reference staff by telephone at 1-800-397-4209, or 301-415-3747, or by e-mail at <a href="http://gdnrc.gov">pdr@gnrc.gov</a>.

2

Please submit any comments you may have to offer on the environmental review within 30 days of receipt of this letter. If you have any questions, please contact Asimios Malliakos of my staff by telephone at 301-415-6458 or by email at <u>Asimios.Malliakos@nrc.gov</u>. Thank you for your assistance.

Sincerely,

#### /RA/

Diana Diaz-Toro, Branch Chief Environmental Review Branch A Environmental Protection and Performance Assessment Directorate Division of Waste Management and Environmental Protection Office of Federal and State Materials and Environmental Management Programs

Docket No.: 40-9086

Enclosure: Figure 1, Proposed IIFP Site Location

Mr. Michael Burgess Chairman Comanche Indian Tribe P.O. Box 908 Lawton, OK 73502

Mr. Donald G. Tofpi Tribal Chairman Kiowa Tribe of Oklahoma P.O. Box 369 Carnegie, OK 73015

Ms. Holly B. E. Houghten Tribal Historic Preservation Officer Mescalero Apache Tribe P.O. Box 227 Mescalero, NM 88340

Mr. Frank Paiz Governor Ysleta del Sur Pueblo 119 South Old Pueblo Road El Paso, TX 79907

Mr. Samuel Cata Tribal Liaison New Mexico Historic Preservation Division Bataan Memorial Building 407 Galisteo St., Suite 236 Santa Fe, NM 87501

Ms. Jodie Hayes Tribal Administrator Shawnee Tribe 29 South Highway, 69A Miami, OK 74354

July 2, 2010

Ms. Jan V. Biella Interim New Mexico State Historic Preservation Officer Historic Preservation Division Bataan Memorial Building 407 Galisteo St., Suite 236 Santa Fe, New Mexico 87501

SUBJECT: INITIATION OF THE NATIONAL HISTORIC PRESERVATION ACT SECTION 106 PROCESS FOR INTERNATIONAL ISOTOPES FLUORINE PRODUCTS, INC. PROPOSED FLUORINE EXTRACTION PROCESS & DEPLETED URANIUM DE-CONVERSION PLANT

Dear Ms. Biella:

International Isotopes Fluorine Products, Inc. (IIFP), a wholly owned subsidiary of International Isotopes, Inc. (INIS), has submitted a license application to the U.S. Nuclear Regulatory Commission (NRC) to construct, operate, and decommission a proposed uranium processing facility. The facility is proposed to be located within a 640-acre section near Hobbs, New Mexico in Lea County (see enclosed map), of which approximately 40 acres would be developed. The 40-acre site would be fenced in and contain process-related buildings and an administrative office building. The proposed facility would provide services to the uranium enrichment industry for de-conversion of depleted uranium hexafluoride (DUF<sub>6</sub>) into uranium oxides for long-term stable disposal. The proposed facility would also produce high-purity inorganic fluorides for applications in the electronic, solar panel, and semiconductor markets and anhydrous hydrofluoric acid for various industrial applications.

As established in Title 10 Code of Federal Regulations Part 51 (10 CFR Part 51), the NRC regulation that implements the National Environmental Policy Act of 1969, as amended, the NRC is preparing an Environmental Impact Statement (EIS) for the proposed action. In accordance with 36 CFR 800.8(c), the NRC plans to coordinate compliance with Section 106 of the National Historic Preservation Act of 1966 through the requirements of the National Environmental Policy Act of 1969. In accordance with Section 106 of the National Historic Preservation Act of 1966 through the requirements of the National Historic Preservation Act of 1969. In accordance with Section 106 of the National Historic Preservation Act, the EIS will include an analysis of potential impacts to historic and cultural properties. To support the environmental review, the NRC is requesting information to facilitate the identification of State historic sites or cultural resources that may be affected by the proposed facility. Any input you provide will be used to enhance the scope and quality of our review in accordance with 10 CFR 51 and 36 CFR 800. After assessing the information you provide, the NRC will determine what additional actions are necessary to comply with Section 106 of the National Historic Preservation Act.

We would also like to invite you to attend a public meeting that we will be holding on Thursday, July 29, 2010, at the Lea County Event Center, 5101 Lovington Highway in Hobbs, New Mexico, from 5:30 p.m. until 8:30 p.m. The purpose of this meeting is to solicit comments from stakeholders and members of the public on the scope of the EIS review. J. Biella

2

The IIFP license application is publicly available in the NRC Public Document Room (PDR) located at One White Flint North, 11555 Rockville Pike, Rockville, Maryland, 20852, or from the NRC's Agencywide Documents Access and Management System (ADAMS). The ADAMS Public Electronic Reading Room is accessible at http://www.nrc.gov/reading-rm/adams.html The accession number for the license application is ML100630503. Persons who do not have access to ADAMS or encounter problems, should contact the NRC's PDR reference staff by telephone at 1-800-397-4209, or 301-415-3747, or by e-mail at pdr@nrc.gov .

Please subm it any comments you may have t o offer on the environmental review within 30 days of receipt of this letter. If you have any questions, please contact Asimios Malliakos of my staff by telephone at 301-415-6458 or by email at <u>Asimios.Malliakos@nrc.gov</u>. Thank you for your assistance.

Sincerely,

/RA/

Diana Diaz-Toro, Branch Chief Environmental Review Branch A Environmental Protection and Performance Assessment Directorate Division of Waste Management and Environmental Protection Office of Federal and State Materials and Environmental Management Programs

Enclosure: Figure 1, Proposed IIFP Site Location

Docket No.: 40-9086

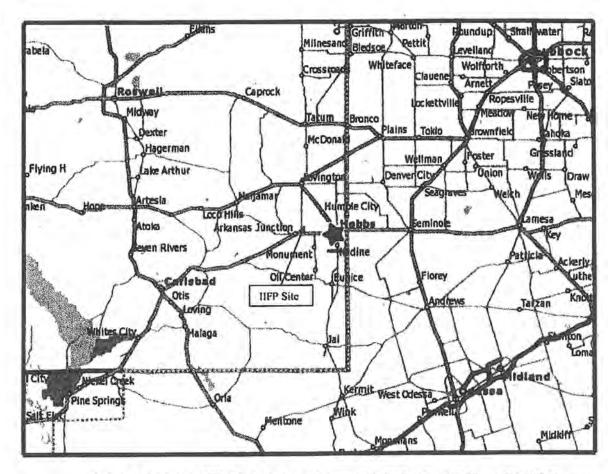


Figure 1. Proposed IIFP Site Location - The proposed site location is in Township 18S, Range 37E, Sections 26, 27, 34, and 35. The approximate center of the site is at latitude 32 degrees and 43 min North and 103 degrees and 20 min West longitude.

1

Enclosure



117 South Old Pueblo Road \* P.O. Box 17579 \* El Paso, Texas 79917 \* (915) 859-8053 \* Fax: (915) 859-4252

July 13, 2010

Diana Diaz-Toro Branch Chief Environmental Protection Office United States Nuclear Regulatory Commission Washington, D.C. 20555-0001

Dear Diana Diaz-Toro:

This letter is in response to the correspondence received in our office in which you provide the Ysleta del Sur Pueblo the opportunity to comment on International Isotopes Fluorine Products, Inc. (IIFP) initiation of the National Historic Preservation Act Section 106 Process, and submittal for a license application to the U.S. Nuclear Regulatory Commission (NRC) to construct, operate, and decommission a proposed uranium processing facility near Hobbs, (Lea County) New Mexico.

While we do not have any comments on the preparation of an Environmental Impact Statement (EIS) and believe that this proposed project will not adversely affect traditional, religious or culturally significant sites of our Pueblo and have no opposition to it; we would like to request consultation should any human remains or artifacts unearthed during this project be determined to fall under Native American Graves Protection and Repatriation Act (NAGPRA) guidelines. Copies of our Pueblo's Cultural Affiliation Position Paper and Consultation Policy are available upon request.

Thank you for allowing us the opportunity to comment on the proposed project.

Sincerely,

James Laera

Javier Loera War Captain/Tribal Historic and Preservation Officer Ysleta del Sur Pueblo E-mail: <u>jloera@ydsp-nsn.gov</u>



STATE OF NEW MEXICO DEPARTMENT OF CULTURAL AFFAIRS HISTORIC PRESERVATION DIVISION

> BATAAN MEMORIAL BUILDING 407 GALISTEO STREET, SUITE 236 SANTA FE, NEW MEXICO 87501 PHONE (505) 827-6320 FAX (505) 827-6338

BILL RICHARDSON Governor

1

July 15, 10

Diana Diaz-Toro, Branch Chief Environmental Review Branch A Environmental Protection and Performance Assessment Directorate Division of Waste Management and Environmental Protection Office of Federal and State Materials and Environmental Management Programs U.S. Nuclear Regulatory Commission Washington D.C. 20555-0001

Re: Proposed Flourine Extraction Process and Depleted Uranuim De-Conversion Plant

Dear Ms. Diaz-Toro:

Thank you for providing the maps, photos, and scope of work for the above referenced project. We will need additional information in order to continue consultation on this project under Section 106 of the National Historic Preservation Act (NHPA).

Our archaeological records show that a no cultural resource surveys to identify historic properties have been conducted for the project area. In order to identify historic properties within the project area, or area of potential effect (APE), as required for compliance with Section 106, this office recommends that you engage the services of a professional archaeologist to conduct a pedestrian archaeological survey of the property. For federal undertakings on state lands, archaeological surveys require a contractor to hold a state archaeological survey permit and meet the Secretary of the Interior's standards. It is not necessary for the archaeologist to have a state permit if the property is privately owned; however consultants with a state permit are familiar with New Mexico state standards for survey and reporting. A list of archaeologists and archaeological firms with permits for state lands in New Mexico may be found at <a href="http://www.nnhistoricpreservation.org/documents/99.DOCMENT.pdf">http://www.nnhistoricpreservation.org/documents/99.DOCMENT.pdf</a>. The archaeologist

will write a report detailing the results of his/her work, including recommendations about eligibility and effect of all sites in/near the project area and submit it to your office.

Compliance with Section 106 also includes consultation with Native American tribes that may be culturally affiliated with historic properties, sacred sites and/or traditional cultural properties (TCPs) in the project area. A list of tribes who wish to be consulted concerning projects within Lea County is available at http://www.nmhistoricpreservation.org/documents/21.DOCUMENT.pdf. Please contact any

other tribes that you believe would be interested in commenting on this project.

The consultation letter should provide the tribes with information about the proposed project, funding sources, contact name and information for NRC, information on archaeological sites in the project area, their eligibility for listing to the National Register of Historic Places or State Register of Cultural Properties, and what may happen to the archaeological sites as a result of the project. You will be able to obtain the latter information from the conclusions of the archaeological survey report. The letters should invite the tribes to comment on all the information provided and request that they provide their concerns about any TCPs that may be affected by the project.

Any information tribes report to you will be considered during our 30-day review period. Once the archaeological survey report is complete, please send us the report for review and consultation regarding any effects the proposed project may have on historic properties in the area of potential effect. The report should be accompanied by a cover letter from your office requesting a formal determination of effect for the undertaking (i.e. no effect, no adverse effect, adverse effect). Any attachments to the report that the consultant provides must also be sent to our office (i.e. NMCRIS Investigation Abstract Form (NIAF), Laboratory of Anthropology (LA) site records, etc.). At this time, you should also send a sample tribal consultation letter, along with information on who was contacted, and copies of any responses received. If you conduct follow-up telephone calls, which is encouraged, please note in your letter, or in a separate document, the results of the phone calls so that we ensure that any concerns have been addressed.

If you have any questions concerning the additional information requested, or questions on how the tribal consultation should proceed, please do not hesitate to contact me. I can be reached by telephone at (505) 827-4225 or by email at Bob.Estes@state.nm.us.

Sincerely,

Bol Estis

Bob Estes Archaeologist

1

Log: 89794 cc. Asimios Malliakos



PATRICK H. LYONS COMMISSIONER

1

State of New Mexico Commissioner of Public Lands 310 OLD SANTA FE TRAIL

P.O. BOX 1148 SANTA FE, NEW MEXICO 87504-1148

14 October 2010

Jan Biella Historic Preservation Division 407 Galisteo Street, Suite 236 Santa Fe, New Mexico 87501

HISTORIC PRESERVATION DIVISION

COMMISSIONER'S OFFICE Phone (505) 827-5760 Fax (505) 827-5766 www.nmstatelands.org

09063

Re: Proposed Depleted Uranium Processing Facility, Active Land Sale / Exchange, International Isotopes, Inc; Nuclear Regulatory Commission; Lone Mountain Archaeological Services Report # 1224.; New Mexico State Land Office compliance file 10DE277

Dear Ms. Biella:

I have reviewed the captioned document prepared by Lone Mountain Archaeological Services, Inc. (LMAS) on behalf of Gordon Environmental, Inc. (GEI) under contract to International Isotopes, Inc. (III). Enclosed, please find one copy of the report as prepared by LMAS, together with a map I have prepared to supplement their report. Also enclosed herewith for your reference are copies of correspondence between III and the State Historic Preservation Officer (SHPO), and between III and tribal governments, all dating to 2009, and my recent email communications with GEI. I submit this suite of materials to you in support of the larger federal undertaking, but also in order to address the state undertaking consisting of the land exchange / sale itself.

I first became aware of this project on 14 May 2009, via notification from LMAS of impending survey in support of proposed construction of a depleted uranium deconversion and fluorine extraction processing facility on trust lands. The location surveyed (Section 27, T18S, R36E, N.M.P.M.) is on lands whose surface and subsurface estates are managed by the New Mexico State Land Office (SLO). You will note that there is no mention in LMAS' survey documentation of either an intended land exchange / sale, the role of III, or the involvement of the Nuclear Regulatory Commission (NRC).

Until queried briefly by New Mexico Historic Preservation Division (HPD) staff on 11 August, and contacted on 07 and 08 October 2010 by GEI, I was unaware of completion of the survey, NRC involvement, the apparently already accomplished exchange of the land with Lea County, or the impending sale of same to III. I have not been contacted by anyone previous to 07 / 08 October regarding the exchange / sale. Similarly, I have not been contacted by Lea County, the NRC, or III regarding the federal undertaking. I understand from correspondence with GEI (see email of 08 October, attached) that they believe you have not yet received copies of the tribal consultation letters, so I have provided the copies thereof as forwarded to me by GEI.

#### -State Land Office Beneficiaries -

The report itself indicates that the entire area (640 acres, more or less, within Section 27) was subjected to intensive pedestrian survey using appropriate methods. The results were largely negative, identifying only three isolated occurrences. These isolated occurrences are not thought to be cultural properties worthy of further consideration and protection. The map I prepared shows the location of the parcel, the adjacent pattern of state trust and private ownerships, the areas of previous archaeological surveys, and the locations of the known archaeological sites. The gray ring surrounding the subject parcel illustrates the limits of a five-mile (8000-meter) buffer area. The current survey nearly doubles the total acres of survey that have been conducted within the overall buffer area. Note also that only four sites have been discovered and documented in that area. This area of approximately 64,000 acres. It is not surprising that the current survey returned negative results, given the observed site density estimated from the findings of previous surveys.

The map also illustrates the location of all state trust lands (regardless of surface or subsurface estates) that are located within five miles of any registered cultural property. This presentation is based on a dataset derived from GIS analysis of data currently displayed by the New Mexico Cultural Resource Information System, Archaeological Records Management Section, in their on-line system. Note that the subject parcel is just outside five miles from a registered cultural property -- LA 43256 (SR #162), a site variously known as Monument Springs, Monument Springs Site, and the HAT Ranch Headquarters.

Given the situation outlined above, the SLO recommends a finding of no effect / no cultural properties / no historic properties for both undertakings. There are no documented cultural properties within the area of potential effect (APE) when considering direct effects. Similarly, there are no registered cultural properties within the assumed, five-mile APE when considering indirect effects.

As always, if any cultural materials are discovered when ground disturbance associated with construction begins, all work in the vicinity of the discovery should cease, and the SHPO should be notified. If you believe that the SLO can be of any assistance at any time, we would be happy to oblige.

If you have questions or require further information, please do not hesitate to contact me.

Sincerely,

1

David C. Eck Trust Land Archaeologist Xc: Compliance file 10DE277cd

(505) 827-5857 deck@slo.state.nm.us

Concustint recommendations as proposed. 10/25/10 or NM State Historic Preservation Officer

No.: 113862	2a. Lead (Sponsoring Agency:	) 2b. C	ABSTRACT F ther Permitting ccy(les):	3. Lead Agency Report No.:	
113862	NM State Land Office	12 C 11 A			
4. Title of Report: Cultural Resource Survey of 640 Acres for the Lea County, New Mexico			e Arkansas Junction	Site, 5. Type of Report	
Author(s) S. Daras 6. Investigation Type					
Research Design	Survey/Inventory	Test Excavation	Excavation	Collections/Non-Field Study	
Overview/Lit Review			ludy 🔲 Site specific v	visit Other	
The proposed project is	rtaking (what does the proje for the construction of the	International	8. Dates of Investi 2009	gation: (from: May 18, 2009 to May 25	
Isotopes Inc. depleted uranium de-conversion and fluorine extraction processing facility. The facility will be located within a limited footprint inside the 640 acres, with extensive buffer zones.			9. Report Date: May 26, 2009		
	one Mountain Archaeologic	cal Services, Inc.	11. Performing Ag	ency/Consultant Report No.: 1224	
Principal Investigator: Cathy Travis Field Supervisor: Thoras R. Dye Field Personnel Names: Richard Fransisco and Francisco Britton			12. Applicable Cultural Resource Permit No(s): NM State Permit: NM 09-073		
Address: 213 S. Ca Bernalillo Phone: (432) 688-6	o, NM 87004				
Contraction of the second second second	tatus ( <u>Must</u> be Indicated on	project map):	La chemik	and a second	
Land Owner	tatus ( <u>Must</u> be Indicated on	project map):	Acres Surveyed	Acres In APE	
	tatus ( <u>Must</u> be Indicated on	project map):	Acres Surveyed	Acres In APE 640	
Land Owner	tatus ( <u>Must</u> be Indicated on	project map): TOTAL	640		
Land Owner			640	640	
Land Owner State	:):	TOTAL	640 S 640	640	
Land Owner State 6 Records Search(es Date(s) of ARMS File F Date(s) of NR/SR File	): Review April 17, 2009 Review April 17, 2009	TOTAL Name of Revie Name of Revie	640 S 640 wwer(s) C. Travis ower(s) S. Daras	640	
Land Owner State 8 Records Search(es Date(s) of ARMS File F	): Review April 17, 2009 Review April 17, 2009	TOTAL Name of Revie	640 S 640 wwer(s) C. Travis ower(s) S. Daras	640	

e. Legal Descripti [ Projected legal des	Township (N/S) 18 S	Range (E/W) 36 E	Section	1/4 1/4		
Projected legal des	Township (N/S) 18 S			1/4 1/4		
A MARCE CORP. 111		36 E	07	14 14	1/4	
A MARCE CORP. 111	whether O Vest 1		27	Entire section	1	1
orthern and wester	n (e.g. well pad foo n areas of project ar	tages, mile marker nd NM State 483 ext	ends along the wes	t name, etc.): Barbe tern edge of the proj ist-to-west just outsid	ect area. The	e southern and
the project area. 18. Survey Field M Intensity: 🖾 1009	lethods: 6 coverage	00% coverage				
	block survey units		its (I x w):	other survey u	hits (specify):	
a state of the sta	ctive (all sites record				and a provide	
	A CONTRACT OF A					
	Systematic pede					
	: 15 Crew Size: 3 ars: 180 Recordin					
Survey Person Ho Additional Narrativ		ng reison nouis:	o rotal Hours: 10	0		
forbs and grasses, I m) amsI in the north a. Percent Grou	Mesquite, prickly pea west corner and 3,7 nd Visibility: 100%	ar, horse crippler ca 84 ft (1,153) amsl in in burned areas and	cti, and rainbow cac the southeast corn d 75-80% in grassy	s ringtall muhley, ha ti were also observe er of the project are areas b. Condition	d. Elevation a. of Survey A	ls 3,814 ft (1,163 rea (grazed,
bladed, undisturbe project area. Appro fires. The south ½ of	d, etc.): Numerous ximately 45 percent of the southeast ¼ ha	power lines, burled of the survey area ( as been utilized as a	pipelines, and asso eastern portion of the gravel plt, crusher	oclated two-track roa ne survey area) has and hot plant site. C oped in the 1980's o	ds are prese been burned ne dry hole (	nt throughout the by recent grass
Identified. A files ch The absence of cult (Indicating a lack of prehistoric peoples.	ural resources in the lithic raw materials)	evious NMCRIS acti a project area may b , and a lack of perm	vities, but no pravio e explained by the anent water source	Discuss Why: Three usly recorded sites of presence of shallow s. This may have ma	within 1 km o sediments w	f the project area ith exposed callo
USGS 7.5 Topo	hments (check all graphic Map with s S Mapserver Map ( new sites ( <u>with sks</u> (update) - previous al Property Invento	ites, isolates, and Check <u>tch map &amp; topograph</u> ly recorded & un-ro ry Forms applicable see pag	survey area clearl <u>nic map)</u> alocated sites ( <u>firsi</u>		Photos	Attachments: graphs and Log Attachments //be);
🛛 List and Descri	ption of Collection	s, if applicable				
List and Descri	ption of Collection		nd accurate and n	eets all applicable	agency star	ndards,

25. Reviewing Agency: Reviewer's Name/Date	26. SnPG Reviewer's Name/Date:
Accepted ( ) Rejected ( )	HPD Log #:
Tribal Consultation (if applicable): Yes No	SHPO File Location: Date sent to ARMS:

## CULTURAL RESOURCE FINDINGS [fill In appropriate section(s)]

1. NMCRI 113862	S Activity No.:	2. Lead (Sp NM State La	oonsoring) Agency: and Office	3. Lead Agency Report No.:
SURVEY	RESULTS:	1		1
Sites disc Previous Previous TOTAL S Total isol	y recorded site TES VISITED: ( ates recorded:	DT registered: as revisited (s/l as not relocate ) 3 Non-s	0 e updale form required): 0 od (site update form required): 0 selective isolate recording? 🛛 lously recorded, including acequies): 0	
been com proposed	pletely recorded	In a manner c have no effect	ated occurrences were encountered during this sur onsistent with current standards and do not require on cultural resources.	vey. The isolated occurrences have any additional work. Therefore, the
IO No.	Northing	Easting	Description	- Betarr
101	3621150	656161	A brown chert San Jose projectile fragment, distal end, reworked (35 mm x 23 mm x 7 mm)(see Figure 1)	
10 2	3621745	655564	One gray quartzite hammerstone, one end and edge battered (53 mm x 43 mm x 26 mm)	trialen
10 3	3621263	654810	Three manganese decolorized glass body fragments, 1/4 in thick	
		<u>IF F</u>	REPORT IS NEGATIVE YOU ARE DONE AT THIS POINT	T. Figure 1: IO 1, San Jose Projectile Point (actual size)
SURVEY S	LA NUMBER LO covered: LA No.		gency No. Eligible? (Y/N, applicable criteria)	(201021 3229)
Previousi	y recorded revi	sited sites;		
	LA No.	Fleid/A	gency No. Eligible? (Y/N, applicable criteria)	
		1		

From:	Malliakos, Asimios
Sent:	Wednesday, June 15, 2011 3:06 PM
To:	JimmyA@ComancheNation.com
Subject:	Historic Preservation Act Section 106 for International Isotopes Proposed De-
	Conversion Plant
Attachments:	Letter to the tribes.pdf; Site Location ML1011600270.pdf

Dear Mr. Jimmy Arterbery,

As we discussed in the phone attached please find the letter we sent to the tribes. Although the letter is addressed to the Honorable Louis Maynahonah Sr., in the last page of the letter shows the addresses that identical letters were sent. The list includes the name of Mr. Michael Burgess, Chairman, Comanche Indian Tribe. Attached also please find a map with the site location which is mentioned in the letter. I will appreciate any comments you may have before the end of this month, June 2011.

For your convenience the Environmental Report for the International Isotopes proposed De-Conversion plant is accessible at the web address: http://pbadupws.nrc.gov/docs/ML1001/ML100120758.pdf

Please be aware the NRC is preparing for the proposed facility a Draft Environmental Impact Statement (DEIS) which is expected to be published on November 2011. The DEIS will include discussion on Historic and Cultural Resources. A copy of the DEIS will be send to the Comanche Indian Tribe. As you requested, I will be sending the copy of the DEIS directly to you and I will be requesting your comments.

Thank you

Asimios Malliakos Environmental Project Manager U. S. Nuclear Regulatory Commission Office of Federal and State Materials and Environmental Management Programs Mail Stop: T-8F5 Washington, DC 20555-0001 Telephone: 301-415-6458 Fax: 301-415-5369 Email: <u>Asimios.Malliakost@nrc.gov</u>

From:	Jimmy Arterberry [jimmya@comanchenation.com]
Sent:	Wednesday, June 15, 2011 3:43 PM
To:	Malliakos, Asimios
Subject:	RE: Historic Preservation Act Section 106 for International Isotopes
	Proposed De-Conversion Plant

Asimios,

I've had a chance to look over the document sent and have no comment at this time. I will anticipate the Draft EIS. Thank you, jimmy

Jimmy W. Arterberry, THPO Comanche Nation P.O. Box 908 Lawton, Oklahoma 73502 (580) 595-9960 or 9618 (580) 595-9733 FAX

This message is intended only for the use of the individuals to which this e-mail is addressed, and may contain information that is privileged, confidential and exempt from disclosure under applicable laws. If you are not the intended recipient of this e-mail, you are hereby notified that any dissemination, distribution or copying of this communication is strictly prohibited. If you have received this e-mail in error, please notify the sender immediately and delete this e-mail from both your "mailbox" and your "trash." Thank you.

-----Original Message-----From: Malliakos, Asimios [mailto:Asimios.Malliakos@nrc.gov] Sent: Wed 6/15/2011 2:06 PM To: Jimmy Arterberry Subject: Historic Preservation Act Section 106 for International Isotopes Proposed De-Conversion Plant

Dear Mr. Jimmy Arterbery,

As we discussed in the phone attached please find the letter we sent to the tribes. Although the letter is addressed to the Honorable Louis Maynahonah Sr., in the last page of the letter shows the addresses that identical letters were sent. The list includes the name of Mr. Michael Burgess, Chairman, Comanche Indian Tribe. Attached also please find a map with the site location which is mentioned in the letter. I will appreciate any comments you may have before the end of this month, June 2011.

For your convenience the Environmental Report for the International Isotopes proposed De-Conversion plant is accessible at the web address: http://pbadupws.nrc.gov/docs/ML1001/ML100120758.pdf

Please be aware the NRC is preparing for the proposed facility a Draft Environmental Impact Statement (DEIS) which is expected to be published on November 2011. The DEIS will include discussion on Historic and Cultural Resources. A copy of the DEIS will be send to the Comanche Indian Tribe. As you requested, I will be sending the copy of the DEIS directly to you and I will be requesting your comments.

Thank you

Asimios Malliakos Environmental Project Manager

U. S. Nuclear Regulatory Commission Office of Federal and State Materials and Environmental Management Programs Mail Stop: T-8F5 Washington, DC 20555-0001 Telephone: 301-415-6458 Fax: 301-415-5369 Email: Asimios.Malliakost@nrc.gov<<u>mailto:Asimios.Malliakost@nrc.gov</u>>

From:	Malliakos, Asimios
Sent:	Wednesday, June 15, 2011 4:02 PM
To:	Samuel.Cata@state.nm.us
Subject:	Historic Preservation Act Section 106 for International Isotopes Proposed De-
	Conversion Plant
Attachments:	Letter to the tribes.pdf; Site Location ML1011600270.pdf; Cultural Resource
	Report.pdf

Dear Mr. Samuel Cata,

As we discussed in the phone attached please find the letter we sent to the tribes. Although the letter is addressed to the Honorable Louis Maynahonah Sr., in the last page of the letter shows the addresses that identical letters were sent including your name. Attached also please find a map with the site location which is mentioned in the letter. In addition attached find the cultural survey report, no findings were made but I am attaching the report for your review. I will appreciate any comments you may have before the end of this month, June 2011.

For your convenience the Environmental Report for the International Isotopes proposed De-Conversion plant is accessible at the web address: <u>http://pbadupws.nrc.gov/docs/ML1001/ML100120758.pdf</u>

Please be aware the NRC is preparing for the proposed facility a Draft Environmental Impact Statement (DEIS) which is expected to be published on November 2011. The DEIS will include discussion on Historic and Cultural Resources. A copy of the DEIS will be send to you and I will be requesting your comments.

Thank you

1

Asimios Malliakos Environmental Project Manager U. S. Nuclear Regulatory Commission Office of Federal and State Materials and Environmental Management Programs Mail Stop: T-8F5 Washington, DC 20555-0001 Telephone: 301-415-6458 Fax: 301-415-5369 Email: <u>Asimios.Malliakost@nrc.gov</u>

From:	Cata, Samuel, DCA [samuel.cata@state.nm.us]
Sent:	Wednesday, June 15, 2011 4:17 PM
To:	Malliakos, Asimios
Subject:	RE: Historic Preservation Act Section 106 for International Isotopes Proposed
1.000	De-Conversion Plant

Mr. Asimios Malliakos

I have received your E-mail correspondence and have submitted it to our staff for internal monitoring. We will reply as appropriate. Thank you very much for this information and I do appreciate that you will keep us advised on the status of this proposed activity. Thank You

Sam

From: Malliakos, Asimios [mailto:Asimios.Malliakos@nrc.gov] Sent: Wednesday, June 15, 2011 2:02 PM To: Cata, Samuel, DCA Subject: Historic Preservation Act Section 106 for International Isotopes Proposed De-Conversion Plant

Dear Mr. Samuel Cata,

As we discussed in the phone attached please find the letter we sent to the tribes. Although the letter is addressed to the Honorable Louis Maynahonah Sr., in the last page of the letter shows the addresses that identical letters were sent including your name. Attached also please find a map with the site location which is mentioned in the letter. In addition attached find the cultural survey report, no findings were made but I am attaching the report for your review. I will appreciate any comments you may have before the end of this month, June 2011.

For your convenience the Environmental Report for the International Isotopes proposed De-Conversion plant is accessible at the web address: <u>http://pbadupws.nrc.gov/docs/ML1001/ML100120758.pdf</u>

Please be aware the NRC is preparing for the proposed facility a Draft Environmental Impact Statement (DEIS) which is expected to be published on November 2011. The DEIS will include discussion on Historic and Cultural Resources. A copy of the DEIS will be send to you and I will be requesting your comments.

Thank you

1

Asimios Malliakos Environmental Project Manager U. S. Nuclear Regulatory Commission Office of Federal and State Materials and Environmental Management Programs Mail Stop: T-8F5 Washington, DC 20555-0001 Telephone: 301-415-6458 Fax: 301-415-5369 Email: <u>Asimios.Malliakost@nrc.gov</u> Historic Preservation Act Section 106 for International Isotopes Proposed De-Conversion Plant From: Malliakos, Asimios [Asimios.Malliakos@nrc.gov] Sent: Thursday, June 30, 2011 4:37 PM To: 'holly@mescaleroapache.org' Subject: Historic Preservation Act Section 106 for International Isotopes Proposed

De-Conversion Plant

Attachments: Letter to the tribes.pdf; Site Location ML1011600270.pdf; Cultural Resource Report.pdf

Dear Ms Houghten,

On June 29, 2010, Diana Diaz-Toro from the U.S. Nuclear Regulatory Commission (NRC) sent you a letter, for the International Isotopes proposed de-conversion plant, near Hobbs, in Lea County New Mexico, pursuant to the Historic Preservation Act Section 106. Attached please find the letter we sent to several tribes, Although the attached letter is addressed to the Honorable Louis Maynahonah Sr., in the last page the letter shows the addresses that identical letters were sent including you. Attached also please find a map with the site location which is mentioned in the letter. In addition attached find the cultural survey report, no findings were made but I am attaching the report for your review. I will appreciate any comments you may have on the attached letter before July 15, 2011.

For your convenience the Environmental Report for the International Isotopes proposed De-Conversion plant is accessible at the web address:

http://pbadupws.nrc.gov/docs/ML1001/ML100120758.pdf

Please be aware the NRC is preparing for the proposed facility a Draft Environmental Impact Statement (DEIS) which is expected to be published on November 2011. The DEIS will include discussion on Historic and Cultural Resources. A copy of the DEIS will be send to you and I will be requesting your comments on the DEIS at that time.

Thank you

Asimios Malliakos Environmental Project Manager U. S. Nuclear Regulatory Commission Office of Federal and State Materials and Environmental Management Programs Mail Stop: T-8F5 Washington, DC 20555-0001 Telephone: 301-415-6458

Fax: 301-415-5369

1 2 3

> From: Asimios.Malliakos@nrc.gov To: kjumper\_shawneetribe@hotmail.com Date: Fri, 1 Jul 2011 15:32:58 -0400 Subject: Historic Preservation Act Section 106 for International Isotopes Proposed De-Conversion Plant

Dear Kim Jumper,

As a follow-up to our conversation today, attached please find a letter we sent to the tribes, for the International Isotopes proposed de-conversion plant, near Hobbs, in Lea County New Mexico, pursuant to the Historic Preservation Act Section 106. Although the letter is addressed to the Honorable Louis Maynahonah Sr., in the last page of the letter shows the addresses that identical letters were sent including Ms. Jodie Hayes, of the Shawnee Tribe of Oklahoma. Attached also please find a map with the site location which is mentioned in the letter. In addition attached find the cultural survey report, no findings were made but I am attaching the report for your review. I will appreciate any comments you may have by July 15, 2011.

For your convenience the Environmental Report for the International Isotopes proposed De-Conversion plant is accessible at the web address: <u>http://pbadupws.nrc.gov/docs/ML1001/ML100120758.pdf</u>

Please be aware the NRC is preparing for the proposed facility a Draft Environmental Impact Statement (DEIS) which is expected to be published on November 2011. The DEIS will include discussion on Historic and Cultural Resources. A copy of the DEIS will be send to you and I will be requesting your comments.

Thank you

Asimios Malliakos Environmental Project Manager U. S. Nuclear Regulatory Commission Office of Federal and State Materials and

Environmental Management Programs Mail Stop: T-8F5 Washington, DC 20555-0001 Telephone: 301-415-6458 Fax: 301-415-5369 Email: <u>Asimios.Malliakost@nrc.gov</u>

July 2, 2010

Mr. Wally Murphy, Field Supervisor New Mexico Ecological Service Field Office U.S. Fish & Wildlife Service 2105 Osuna NE Albuquerque, NM 87113

#### SUBJECT: REQUEST FOR INFORMATION REGARDING ENDANGERED OR THREATENED SPECIES AND CRITICAL HABITAT FOR INTERNATIONAL ISOTOPES FLUORINE PRODUCTS, INC. PROPOSED FLUORINE EXTRACTION PROCESS & DEPLETED URANIUM DE-CONVERSION PLANT

Dear Mr. Murphy:

International Isotopes Fluorine Products, Inc. (IIFP), a wholly owned subsidiary of International Isotopes, Inc. (INIS), has submitted a license application to the U.S. Nuclear Regulatory Commission (NRC) to construct, operate, and decommission a proposed uranium processing facility. The facility is proposed to be located within a 640-acre section near Hobbs, New Mexico in Lea County (see enclosed map), of which approximately 40 acres would be developed. The 40-acre site would be fenced in and contain process-related buildings and an administrative office building. The proposed facility would provide services to the uranium enrichment industry for de-conversion of depleted uranium hexafluoride (DUF<sub>6</sub>) into uranium oxides for long-term stable disposal. The proposed facility would also produce high-purity inorganic fluorides for applications in the electronic, solar panel, and semiconductor markets and anhydrous hydrofluoric acid for various industrial applications.

As established in Title 10 Code of Federal Regulations Part 51 (10 CFR Part 51), the NRC regulation that implements the National Environmental Policy Act of 1969, as amended, the NRC is preparing an Environmental Impact Statement (EIS) for the proposed action. The EIS will include an analysis of potential impacts to endangered or threatened species and critical habitat in the action area. Please provide information that you may have regarding the presence of endangered or threatened species and critical habitat in the action area. After analyzing all the information collected, the NRC will follow up with your office regarding compliance with the Section 7 consultation process.

We would also like to invite you to attend a public meeting that we will be holding on Thursday, July 29, 2010, at the Lea County Event Center, 5101 Lovington Highway in Hobbs, New Mexico, from 5:30 p.m. until 8:30 p.m. The purpose of this meeting is to solicit comments from stakeholders and members of the public on the scope of the EIS review.

The IIFP license application is publicly available in the NRC Public Document Room (PDR) located at One White Flint North, 11555 Rockville Pike, Rockville, Maryland, 20852, or from the NRC's Agencywide Documents Access and Management System (ADAMS). The ADAMS Public Electronic Reading Room is accessible at <a href="http://www.nrc.gov/reading-rm/adams.html">http://www.nrc.gov/reading-rm/adams.html</a>. The ADAMS Public Electronic Reading Room is accessible at <a href="http://www.nrc.gov/reading-rm/adams.html">http://www.nrc.gov/reading-rm/adams.html</a>. The ADAMS Public Electronic Reading Room is accessible at <a href="http://www.nrc.gov/reading-rm/adams.html">http://www.nrc.gov/reading-rm/adams.html</a>. The accession number for the license application is ML100630502. Persons who do not have access to ADAMS or encounter problems should contact the NRC's PDR reference staff by telephone at 1-800-397-4209, or 301-415-3747, or by e-mail at <a href="mailto:pdr@nrc.gov">pdr@nrc.gov</a>.

Please submit any comments you may have to offer on the environmental review within 30 days of receipt of this letter. If you have any questions, please contact Asimios Malliakos of my staff by telephone at 301-415-6458 or by email at <u>Asimios.Malliakos@nrc.gov</u>. Thank you for your assistance.

Sincerely,

#### /RA/

Diana Diaz-Toro, Branch Chief Environmental Review Branch A Environmental Protection and Performance Assessment Directorate Division of Waste Management and Environmental Protection Office of Federal and State Materials and Environmental Management Programs

Enclosure: Figure 1, Proposed IIFP Site Location

Docket No.: 40-9086

1

B-26

Mr. Tod Stevenson, Director New Mexico Department of Game and Fish P.O. Box 25112 Santa Fe, NM 87504



1

## United States Department of the Interior

FISH AND WILDLIFE SERVICE New Mexico Ecological Services Field Office 2105 Osuna NE Albuquerque, New Mexico 87113 Phone: (505) 346-2525 Fax: (505) 346-2542

AUG 10 2010

Thank you for your recent request for information on threatened or endangered species or important wildlife habitats that may occur in your project area. The New Mexico Ecological Services Field Office has posted lists of the endangered, threatened, proposed, candidate and species of concern occurring in all New Mexico Counties on the Internet. Please refer to the following web page for species information in the county where your project occurs: http://www.fws.gov/southwest/es/NewMexico/SBC\_intro.cfm. If you do not have access to the Internet or have difficulty obtaining a list, please contact our office and we will mail or fax you a list as soon as possible.

After opening the web page, find New Mexico Listed and Sensitive Species Lists on the main page and click on the county of interest. Your project area may not necessarily include all or any of these species. This information should assist you in determining which species may or may not occur within your project area.

Under the Endangered Species Act of 1973, as amended (Act), it is the responsibility of the Federal action agency or its designated representative to determine if a proposed action "may affect" endangered, threatened, or proposed species, or designated critical habitat, and if so, to consult with us further. Similarly, it is their responsibility to determine if a proposed action has no effect to endangered, threatened, or proposed species, or designated critical habitat. On December 16, 2008, we published a final rule concerning clarifications to section 7 consultations under the Act (73 FR 76272). One of the clarifications is that section 7 consultation is not required in those instances when the direct and indirect effects of an action pose no effect to listed species or critical habitat. As a result, we do not provide concurrence with project proponent's "no effect" determinations.

If your action area has suitable habitat for any of these species, we recommend that speciesspecific surveys be conducted during the flowering season for plants and at the appropriate time for wildlife to evaluate any possible project-related impacts. Please keep in mind that the scope of federally listed species compliance also includes any interrelated or interdependent project activities (e.g., equipment staging areas, offsite borrow material areas, or utility relocations) and any indirect or cumulative effects. Candidates and species of concern have no legal protection under the Act and are included on the web site for planning purposes only. We monitor the status of these species. If significant declines are detected, these species could potentially be listed as endangered or threatened. Therefore, actions that may contribute to their decline should be avoided. We recommend that candidates and species of concern be included in your surveys.

Also on the web site, we have included additional wildlife-related information that should be considered if your project is a specific type. These include communication towers, power line safety for raptors, road and highway improvements and/or construction, spring developments and livestock watering facilities, wastewater facilities, and trenching operations.

Under Executive Orders 11988 and 11990, Federal agencies are required to minimize the destruction, loss, or degradation of wetlands and floodplains, and preserve and enhance their natural and beneficial values. We recommend you contact the U.S. Army Corps of Engineers for permitting requirements under section 404 of the Clean Water Act if your proposed action could impact floodplains or wetlands. These habitats should be conserved through avoidance, or mitigated to ensure no net loss of wetlands function and value.

The Migratory Bird Treaty Act (MBTA) prohibits the taking of migratory birds, nests, and eggs, except as permitted by the U.S. Fish and Wildlife Service. To minimize the likelihood of adverse impacts to all birds protected under the MBTA, we recommend construction activities occur outside the general migratory bird nesting season of March through August, or that areas proposed for construction during the nesting season be surveyed, and when occupied, avoided until nesting is complete.

We suggest you contact the New Mexico Department of Game and Fish, and the New Mexico Energy, Minerals, and Natural Resources Department, Forestry Division for information regarding fish, wildlife, and plants of State concern.

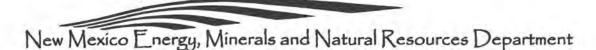
Thank you for your concern for endangered and threatened species and New Mexico's wildlife habitats. We appreciate your efforts to identify and avoid impacts to listed and sensitive species in your project area.

1

Sincerely,

Willing

Wally Murphy Field Supervisor



Susana Martinez

John H. Bemis Cabinet Secretary - Designate

Brett F. Woods, Ph.D. Deputy Cabinet Secretary

9 June 2011

Tony Dellin Acting Division Director Forestry Division

7/15/2010 5FR 41242



21.15

EH.

2

23

Chief, Rules and Directives Branch Mail Stop T6-D59 U.S. Nuclear Regulatory Commission Washington, DC 20555-0001

Dear Nuclear Regulatory Commission:

Energy, Minerals and Natural Resources Department – Forestry Division's Endangered Plant Program has no comments on the proposed Environmental Impact Statement for the Proposed International Isotopes Uranium Processing Facility near Hobbs, New Mexico. There are currently no known state endangered plant species or plant species of concern in Lea County.

Sincerely,

Robert Sivinski Botanist EMNRD-Forestry

SUDSE REVEN Complete Memplete = ADH-013

E-RIDS=ADH-03 COLL = A MALLIA KOS (ACMI) M. Barthett (mabin)

Forestry Division 1220 South St. Francis Drive - Santa Fe, New Mexico 87505 Phone (505) 476-3325 - Fax (505) 476-3330 - www.emnrd.state.nm.us/FD

GOVERNOR Susana Martinez



DIRECTOR AND SECRETARY TO THE COMMISSION Tod W. Stevenson

### STATE OF NEW MEXICO DEPARTMENT OF GAME & FISH

One Wildlife Way Post Office Box 25112 Santa Pe, NM 87504 Phone: (505) 476-8008 Fax: (505) 476-8124

Visii our website at www.wildlife.state.nua.us For information call: (305) 476-8000 To order free publications call: (800) 862-9310 STATE GAME COMMISSIONERS

JIM McCLINTIC Chairman Albuquerque, NM

THOMAS "DICK" SALOPEK Vice-Chairman Las Cruces, NM

DR. TOM ARVAS Commissioner Albuquerque, NM

SCOTT BIDEGAIN Commissioner Tucumcari, NM

ROBERT V. HOFFMAN Commissioner Las Cruces, NM

GERALD "JERRY"A. MARACCHINI Commissioner Rio Rancho, NM

BILL MONTOYA Commissioner Alto, NM

June 21, 2011

Asimios Malliakos, Environmental Project Manager US Nuclear Regulatory Commission Mail Stop T-8F5 Washington DC 20555-0001

Re: International Isotopes Uranium Processing Facility; NMGF Project No. 13058

Dear Mr. Malliakos:

In response to your request, the New Mexico Department of Game & Fish (NMGF) has reviewed information pertaining to the above referenced project. NRC is in the process of preparing an Environmental Impact Statement as required by the National Environmental Policy Act of 1969. Public scoping was conducted in 2010, however NMGF did not submit scoping comments at that time. We appreciate the additional opportunity to contribute to development of the EIS for this project. The comments below are based mostly on information presented in the project Environmental Report, Revision A, dated December 27, 2009.

The purpose and need for the facility is to provide services to the uranium enrichment industry for de-conversion of depleted uranium hexafluoride (DUF6) into uranium oxide for long-term stable disposal. The company will also include a commercial plant to produce specialty fluoride gas products for sale. High-purity silicon tetrafluoride (SiF4) and boron trifluoride (BF3) will be manufactured in the IIFP facility by utilizing the fluorine derived from the deconversion of DUF6. The fluoride gas products are highly valuable for applications in the electronic, solar panel, and semi-conductor markets. In addition, anhydrous hydrogen fluoride (AHF) is a by-product of the de-conversion process and is sold as an important chemical for various industrial applications. The project area is located in Lea County, approximately 14 miles west of Hobbs NM. General habitat type is transitional between Southern High Plains shortgrass prairie and Chihuahuan Desert scrub. Existing surface disturbance on the site is associated with oil and gas development and utility corridors.

#### Important Habitat

1

The ER is not entirely correct where it concludes a lack of important habitat on the project area (Sections 3.5.9 and 3.5.13). Despite an unpredictable hydroperiod, ephemeral playa lakes (internal drainage basins) are important breeding and nursery grounds for amphibians, and important stopovers areas for migratory waterfowl and

shorebirds. Project-related facilities should be aligned so as to avoid adverse impact to playa depressions, including excess siltation. Vegetated arroyos, such as the one running west to east across the project area, are used as wildlife movement corridors, and support a disproportionate density of nesting birds. Project-related facilities should be aligned so as to avoid adverse impact to the unnamed arroyo. In addition to black-tailed prairie dogs (a State sensitive and FWS Species of Concern), prairie dog colonies support a large number of associated species, including raptors and mammalian predators. It is unclear from the ER whether the project area includes prairie dog towns, however it is within a Natural Heritage Program of NM buffered location of an occurrence for black-tailed prairie dog, documented in 2005. Project-related facilities should be aligned so as to avoid any prairie dog colonies.

#### Wildlife Surveys

Presence of lesser prairie-chicken (State sensitive and FWS Candidate for listing) on the project area is possible although not likely. NMGF recommends that construction projects avoid lesser prairie-chicken leks (communal breeding grounds) by 1.5 miles. If construction will take place within 1.5 miles of a lek, no activity should be allowed between the hours of 3:00 to 9:00 am, from February 15 through June 30, to avoid interfering with auditory breeding activity. We recommend that the project area be surveyed in spring of 2012 to determine the presence or absence of this species. NMGF recommended survey protocol is available from our lesser prairie-chicken biologist Grant Beauprez, at (575) 478-2460, or grant.beauprez@state.nm.us.

To avoid violation of the federal Migratory Bird Treaty Act, clearance of vegetation should take place outside the general migratory bird nesting season (April through August). If vegetation will be cleared within the nesting season, nest surveys should be conducted, and active nests avoided until the nestlings have fledged. NMGF recommends pre-construction clearance surveys for swift fox and burrowing owl burrows. A burrowing owl survey and mitigation guideline is available on our website at

<u>http://wildlife.state.nm.us/conservation/habitat\_handbook/documents/2007burrowingowlfinalfinal.pdf</u>. If any swift fox burrows are likely to be impacted by construction, or included within the fenced area, please contact NMGF for appropriate mitigation measures.

Chapter 6 of the ER proposes an ecological monitoring program. This program does not respond to any particular regulatory requirement, but is intended "to characterize gross changes in the composition of the vegetative, avian, mammalian, and reptilian/amphibian communities of the site associated with operation of the plant." NMGF recommends the addition of a comparable nearby reference area to the study design, to control for climatic and other changes common to the surrounding area. The Wildlife Baseline Study guideline, available on our website at <a href="http://wildlife.state.nm.us/conservation/habitat\_handbook/documents/WildlifeBaselineStudyGuidelinesand%20Appe\_ndix.pdf">http://wildlife.state.nm.us/conservation/habitat\_handbook/documents/WildlifeBaselineStudyGuidelinesand%20Appe\_ndix.pdf</a>, includes information that may be useful in designing your monitoring study. NMGF requests that results of the ecological monitoring program be shared with this agency, for purposes of general information.

#### **Best Management Practices**

Consult the website of the NM Rare Plants Technical Council (<u>http://nmrareplants.unm.edu/</u>), or contact the NM Forestry Division, for information about plant species of concern. Conduct surveys of any suitable habitat that may be present on the project site, for rare plants which are known to occur in Lea County.

Prepare a noxious weed management plan, including a pre-construction survey, post-construction monitoring plan, steps to prevent new infestation or the spread of existing infestations, and assignment of responsibility for control of any plants on the NM Department of Agriculture Noxious Weed list.

It may not be necessary to exclude wildlife from stormwater retention ponds, unless they are expected to contain potentially harmful substances such as hydrocarbons, detergents, acids, salts, surfactants, dispersants, or heavy metals. Large wildlife will be excluded by site perimeter security fencing. If total exclusion is desired, ponds can be

#### Asimios Malliakos

covered or netted to exclude flying and terrestrial animals. Extruded, knit or woven material is preferred above monofilament netting material, as it is less likely to ensnare wildlife and cause injury or death. Light colors are better (more visible) than dark. Netting should be maintained taut around the frame. If the pits will contain only water and soil, and they are not covered or netted, they should be provided with ramps to allow the escape of wildlife which may become trapped. If space allows, ramps may consist of sloping back at least one side of the pit to a 3:1 or greater horizontal:vertical ratio. Constructed ramps are commonly made from sheets of expanded metal for steel tanks, or constructed of packed earth for earthen pits. Ramps made of material with surface texture can be used in the presence of smooth liners or other slippery substrate. To be effective, the escape mechanism must be intercepted by an animal swimming around the periphery of the tank or pit at any reasonably anticipated water level. NMGF is available for consultation regarding netting or escape ramp options for any specific size and type of pit. Open above-ground tanks should also be covered, netted or provided with means of escape.

Screen all open stacks and vents, to exclude birds or bats which may seek these locations to nest or roost.

#### NMGF Trenching guidelines

(http://wildlife.state.nm.us/conservation/habitat\_handbook/documents/TrenchingGuidelines.pdf) should be included as specifications for all underground utility installation. All new electric distribution lines should be constructed in accordance with the Avian Power Line Interaction Committee (APLIC) Suggested Practices for Avian Protection on Power Lines: The State of the Art in 2006. This report may be ordered from APLIC at http://www.aplic.org.

Thank you for the opportunity to comment on this project. We have enclosed a list of state and federal Wildlife of Concern known to occur in Lea County, for your information. If there are any questions, please contact Rachel Jankowitz at 505-476-8159, or <u>riankowitz@state.nm.us</u>.

Sincerely,

Matthew Wunder, Chief Conservation Services Division

CC:

1

Wally Murphy, Ecological Services Field Supervisor, USFWS George Farmer, SE Area Habitat Specialist, NMGF

# NEW MEXICO WILDLIFE OF CONCERN LEA COUNTY

For complete up-dated information on federal-listed species, including plants, see the US Fish & Wildlife Service NM Ecological Services Field Office website at http://www.fws.gov/southwest/es/NewMexico/SBC.cfm. For information on state-listed plants, contact the NM Energy, Minerals and Natural Resources Department, Division of Forestry, or go to http://nmrareplants.unm.edu/. If your project is on Bureau of Land Management, contact the local BLM Field Office for information on species of particular concern. If your project is on a National Forest, contact the Forest Supervisor's office for species information. E = Endangered; T = Threatened; s = sensitive; SOC = Species of Concern; C = Candidate; Exp = Experimental non-essential population; P = Proposed

Common Name	Scientific Name	NMGF	US FWS	critical habitat
Common Name	<u>ocientine Name</u>	NINGI	001000	nabitat
Sand Dune Lizard	Sceloporus arenicolus	E	P	
Bald Eagle	Haliaeetus leucocephalus	Т		
Aplomado Falcon	Falco femoralis	E	Exp	
Peregrine Falcon	Falco peregrinus	Т	SOC	
Lesser Prairie-Chicken	Tympanuchus pallidicinctus	S	С	
Mountain Plover	Charadrius montanus	S	SOC	
Least Tern	Sterna antillarum	E	E	
Yellow-billed Cuckoo	Coccyzus americanus	s	SOC	
Burrowing Owl	Athene cunicularia		SOC	
Broad-billed Hummingbird	Cynanthus latirostris	Т		
Loggerhead Shrike	Lanius Iudovicianus	S		
Bell's Vireo	Vireo bellii	Т	SOC	
Baird's Sparrow	Ammodramus bairdii	Т	SOC	
Sprague's Pipit	Anthus spragueii		С	
Cave Myotis Bat	Myotis velifer	S		
Black-tailed Prairie Dog	Cynomys ludovicianus ludovicianus	S	SOC	
Swift Fox	Vulpes velox velox	S	SOC	
Black-footed Ferret	Mustela nigripes		E	
Western Spotted Skunk	Spilogale gracilis	S		
Sandhill White-tailed Deer	Odocoileus virginianus texana	s		

1	APPENDIX C
2	
3	AIR EMISSIONS

# **AIR EMISSIONS**

# 2 C.1 Introduction

1

The construction and operation of the proposed IIFP facility would result in an increase in air emissions due to construction, operations, and decommissioning workforce commuter vehicles and delivery vehicles, and, during construction, construction equipment. This Appendix presents the inputs and methodology used to estimate emission rates from vehicles in order to compare the estimated pollutant concentrations with National Ambient Air Quality criteria (NAAQS). The impacts of emissions on air quality also considered the downwind dispersion rates, and the input and methodology for those calculations are included in this Appendix.

# 10 C.2 Air Pollutant Emissions from On-Road Vehicles

11 This section discusses on-road vehicle air pollutant emissions, during construction, operation, 12 and decommissioning of the proposed IIFP facility.

# 13 C.2.1 Model Input

14 The basic calculation to determine a pollutant emission rate is to multiply the number of vehicle 15 miles by the pollutant's emission factor (explained below for pollutants listed in Table C-2). The number of commuter vehicles was conservatively estimated based on the size of the 16 17 construction and operations workforces presented applicant's Environmental Report (IIFP, 18 2009). The daily mileage was estimated based on the likely residences of the workforces (see 19 this draft EIS Sections 4.1.1.8 for construction and 4.1.2.8 for the methodology to estimate commuter mileage). The estimated numbers of daily deliveries and mileage was also estimated 20 from information found in the Environmental Report. This information is summarized in Table 21

22 C-1.

23 Emission factors were determined using the computer code MOVES (EPA, 2010a), an EPA

24 emission inventory model. It provides an accurate estimate of emissions from mobile sources

under a wide range of user-defined conditions. MOVES was used to calculate emission factors for volatile organic compounds (VOCs), carbon monoxide (CO), nitrogen oxides ( $NO_x$ ), carbon

dioxide equivalents ( $CO_2$ ), sulfur dioxide ( $SO_2$ ), particulate matter less than 2.5 microns in

diameter ( $PM_{2.5}$ ), particulate matter less than 10 microns in diameter ( $PM_{10}$ ), benzene, methyl

tertiary butyl ether (MBTE), 1,3 butadiene, formaldehyde, acetaldehyde, and acrolein for the

30 years of interest. Phase 1 construction is expected to start in 2012 and be completed in 2013.

Phase 2 construction is expected to begin in year 2015 and be completed in 2016 Facility operations would begin in 2013, and extend for the 40-year license term. The year 2011 was

33 chosen as the model year.

34 Different emissions emanate from a vehicle depending on type of activity and time of the day.

The model accounts for all emissions during normal daily activity. The types of emission processes are:

- **Running exhaust** tailpipe emissions during highway travel.
- Starting exhaust tailpipe emissions that occur as a result of starting a vehicle. These emissions are independent of running exhaust emissions. The magnitude of these emissions is dependent on how long the vehicle has been sitting prior to starting.

# 1 Table C-1. Worker and Delivery Vehicle Rates Due to Construction, Operation, and

	(vehicles)	(miles/day)	(days/phase)*	(vehicle miles/phase)		
	1 1 2		tion (3 months)			
workers	70	40	62.5	175,000		
deliveries	10	40	62.5	25,000		
equipment	2	40	62.5	5,000		
		Phase 1 Const	truction (1 year**)			
workers	140	40	250	1,400,000		
deliveries	20	40	250	200,000		
equipment	4.25	40	250	42,500		
		Phase 1 Ope	erations (1 year)			
workers	140	40	250	1,400,000		
deliveries	10.6	1512	250	4,006,800		
Phase 2 Construction (1 year)						
workers	180	40	250	1,800,000		
deliveries	20	40	250	200,000		
equipment	2	40	250	20,000		
Phase 2 Operations* (per year)						
workers	40	40	250	400,000		
deliveries	17.2	1512	250	6,501,600		
		Decommissi	ioning (3 years)			
workers	40	40	750	1,200,000		
deliveries	0	-	750	0		

2 Decommissioning Activities of the IIFP Facility

\* After 2016, both phases of the facility will be operational. The "Phase 1 operations" entries apply only to the years 2013 to 2016, when only Phase 1 is operation. "Phase 2 operations" entries include both Phase 1 and Phase 2 operations, beginning in year 2016.

\*\* The work year was taken to be 250 days long.

Source: IIFP, 2011

- **Tirewear** particulate emissions as friction between tires and the highway wear away the tire.
- **Brakewear** particulate emissions from brake use.
- Evaporation loss fuel loss through rubber and plastic components while the vehicle is sitting .
  - **Crankcase exhaust** the exhaust gases that escape around the piston rings and enter the crankcase during normal operation.
- 11 Table C-2 presents the results of all the sources of emissions as grams per mile driven, as
- 12 calculated by the MOVES model using the input parameters from Table C-1.

13

9

10

3 4

Pollutant	En	nission Factor (gram	/mile)
	workers	deliveries	equipment
VOCs	7.37x10 <sup>-1</sup>	8.72x10 <sup>-1</sup>	1.02
СО	7.82	1.02 x10	1.20 x10
NO <sub>x</sub>	1.04	4.63	1.71
SO <sub>2</sub>	8.28 x10 <sup>-3</sup>	1.12 x10 <sup>-2</sup>	9.96 x10 <sup>-3</sup>
PM <sub>10</sub> *	3.53 x10 <sup>-2</sup>	2.38x10 <sup>-1</sup>	5.30 x10 <sup>-2</sup>
PM <sub>2.5</sub> *	1.90 x10 <sup>-2</sup>	1.97x10 <sup>-1</sup>	3.23 x10 <sup>-2</sup>
CO <sub>2</sub> - equivalent	4.28 x10 <sup>2</sup>	9.57 x10 <sup>2</sup>	5.30 x10 <sup>2</sup>
benzene	1.67 x10 <sup>-2</sup>	1.92 x10 <sup>-2</sup>	2.57 x10 <sup>-2</sup>
MBTE	0.00	0.00	0.00
1,3 butadiene	2.86 x10 <sup>-3</sup>	4.34 x10 <sup>-3</sup>	4.56 x10 <sup>-3</sup>
formaldehyde	6.41 x10 <sup>-3</sup>	2.46 x10 <sup>-2</sup>	1.15 x10 <sup>-2</sup>
acetaldehyde	5.93 x10 <sup>-3</sup>	1.27 x10 <sup>-2</sup>	9.72 x10 <sup>-3</sup>
acrolein	2.97 x10 <sup>-4</sup>	1.20 x10 <sup>-3</sup>	5.31 x10 <sup>-4</sup>

### 1 Table C-2. MOVES Emission Factor Outputs for 2011

2 3 \*PM totals are the sum of organic carbon, elemental carbon, and sulfate particulate emissions.

# 4 C.2.2 Analysis Methods

5 Emission rates of the six criteria pollutants (i.e., CO, NO<sub>X</sub>, SO<sub>2</sub>, PM<sub>10</sub>, PM<sub>2.5</sub> and VOCs, an

6 ozone precursor), CO<sub>2</sub> equivalent, and six hazardous air pollutants (HAPs) (i.e., benzene,

7 MBTE, 1,3 butadiene, formaldehyde, acetaldehyde, and acrolein) as calculated by MOVES for

8 Lea County in 2011 (Table C-2) were multiplied by the worker and delivery vehicles mileage

9 estimates (Table C-1) to arrive at total emissions.

10

# 11 C.2.3 Results

12 Pollutant emission amounts for the span of construction and operation phase are reported in

draft EIS Sections 4.1.1.4 for construction (Tables 4-4 and 4-5), 4.1.2.4 for operations (Tables

14 4-15 and 4-16), and 4.2.2.4 for the Phase 2 increment.

# 15 C.3 Air Pollutant Emissions from Construction Activities

16 This section discusses air pollutant emissions as a result of construction activities. This

17 includes emissions from construction equipment, fugitive dust emissions from land disturbance

18 from construction activities, and fugitive emissions from the onsite diesel refueling activities.

# 1 C.3.1 Analysis Methods

All emissions were calculated using the general equation for emissions estimation (EPA,1995a):

4 5 6 7 8 9 10 11 12	E = A x EF x (1-ER/100) where: E = emissions A = activity rate EF = emission factor ER = overall emission reduction efficiency, as % For construction equipment the activity rate is measured as horsepower-hours. The following equation (EPA, 2005a) was used to determine the horsepower-hours:
13 14 15 16 17 18 19 20 21 22 23 24	HP-hr = (Max HP) x (LF) x (#) x (hrs) where: HP-hr = horsepower-hours Max HP = maximum horsepower LF = load factor # = number of units used hrs = hours that equipment operates For fugitive dust emissions in the first equation, the activity rate is the number of acres that would be disturbed by construction activities. Because the applicant indicated that watering would be used to control fugitive dust emissions, an emission reduction efficiency of 50% was assumed.
25	For fugitive emissions from the onsite diesel refueling activities in the first equation, the activity
26 27	rate is the number of gallons of diesel fuel used. The amount of diesel fuel used was calculated using the following equation (EPA, 2010b):
26	rate is the number of gallons of diesel fuel used. The amount of diesel fuel used was calculated
26 27 28 29 30 31 32	rate is the number of gallons of diesel fuel used. The amount of diesel fuel used was calculated using the following equation (EPA, 2010b): DB = BSFC x TAF x A where: DB = diesel burned BSFC = brake specific fuel consumption TAF = transient adjustment factor
26 27 28 29 30 31 32 33	rate is the number of gallons of diesel fuel used. The amount of diesel fuel used was calculated using the following equation (EPA, 2010b): DB = BSFC x TAF x A where: DB = diesel burned BSFC = brake specific fuel consumption TAF = transient adjustment factor A = activity rate (HP-hr)

# 1 C.3.2 Emission Factors

Emission factors for CO<sub>2</sub>, VOCs, CO, NO<sub>2</sub>, SO<sub>2</sub>, PM<sub>2.5</sub>, and PM<sub>10</sub> were determined using the
computer code NONROAD (EPA, 2005b), an EPA emission inventory model. Default values
for Lea County, New Mexico (i.e., climate/meteorology, equipment age, deterioration factors,
fuel properties, and growth factors) were used as inputs for the model. The year 2011 was

- 6 chosen at the modeling year.
- 7 Emission factors for the greenhouse gases methane (CH<sub>4</sub>) and nitrous oxide (N<sub>2</sub>O) were
- 8 obtained from the EPA guidance document "Climate Leaders Greenhouse Gas Inventory
- 9 Protocol Core Module Guidance Direct Emissions from Mobile Combustion Sources" (EPA,
- 10 2008).
- 11 Emission Factors for fugitive dust emissions were obtained from Section 13.2.3 of EPA AP-42
- 12 "Compilation of Air Emission Factors" (EPA, 1995a). Emission factors for refueling activities
- 13 were provided by the applicant (IIFP, 2011).

### 14 **C.3.3 Results**

- 15 The input used in the calculations described in Section C.3.1, and the calculated monthly and
- annual emissions, and maximum emissions rates for each pollutant for each construction phase
- 17 (Table C-2) are reported in Draft EIS Sections 4.1.1.4 for Phase 1, and 4.2.2.4 for
- 18 preconstruction and Phase 2 construction.

# 19 C.4 Incremental Downwind Air Pollutant Concentration Increases

# 20 C.4.1 Model Input

Emissions from construction equipment would be dispersed downwind. Dispersion coefficients were determined using the computer code SCREEN3 (EPA, 1995b), an EPA single source

Gaussian plume model. Dispersion coefficients were determined for the maximum

concentration (at the construction site), the property border (at 900 meters from the construction

25 site), and 1 mile (1,600 meters) from the construction site for Phase 1 preconstruction and

26 construction, Phase 2 construction, and Phase 1 operations (Table C-3).

# 27 C.4.2 Analysis Methods

28 There is a direct correlation between the source emission rate and the dispersion coefficients 29 (disp coeff) calculated by SCREEN3. For example, a 5-fold increase in the emission rate input 30 to SCREEN3 results in a 5-fold increase in the resulting dispersion concentrations. Therefore, 31 setting the source emission rate to 1.0 gram/second/square meter allows scaling of the 32 emission rates by multiplying them by SCREEN3's dispersion coefficients. This was done using Eq. C.3-1 for the preconstruction, Phase 1 construction, and Phase 2 construction to determine 33 34 the peak 1-hour concentrations at the site border (900 meters) and at one mile (1,600 meters). 35 The peak 3-hour, 8-hour, 24-hour, and annual concentrations were derived by multiplying the peak 1-hour concentration by the conversion factors given in Table C-4 (EPA, 1992). The 36 37 resulting concentrations are provided in Section C.4.3. 38

39 [(A + B) x C] + [D x E] = F

Eq. C.3-1

		Preconstruction / Phase 1 Constructio	on
e	3 <sup>3</sup> )/	max (157 m )	935.9
Inn	g/m g/s/g	900 m	246.4
×	)) (h)	1600 m	144.5
	3)/ 1 <sup>2</sup> )	max (223 m)	1.648x10 <sup>8</sup>
Area	n/s/m	900 m	2.492x10 <sup>7</sup>
4	й) (п	1600 m	1.565 x10 <sup>7</sup>
		Phase 2 Construction	on
Je	3)/ )	max (30 m)	7352
/olume	g/n g/s)	900 m	593.4
×	n)	1600 m	274.7
	3)/ 1 <sup>2</sup> )	max (35 m)	9.386x10 <sup>7</sup>
Area	/m/s/	900 m	1.753x10 <sup>6</sup>
	n) j	1600 m	7.636x10 <sup>5</sup>
	Phase 1 Operations - L		tilities
<u>t</u> ))		max (107 m)	608.0
<u>oint</u> g/m <sup>3</sup> g/s)		900 m	145.5
<u>Б</u> ( )		1600 m	132.9
F	Phase	1 Operations - H <sub>2</sub> Ge	eneration
E E	) )	max (140 m)	666.5
Poir	g/s/g	900 m	210.0
	л) 1)	1600 m	166.5

### 1 Table C-3. SCREEN3 Outputs: Dispersion Coefficients

2

3 where A = Construction Equipment 1-hour Peak Emission Rate

- 4 B = Construction Vehicles 1=hour Peak Emission Rate
- 5 C = SCREEN3 Volume Dispersion Coefficient
- 6 D = Fugitive Dust 1-hour Peak Emission Rate
- 7 E = SCREEN3 Area Dispersion Coefficient
- 8 F = One-hour Peak Concentration at Site Boundary or 1.6 km (1 mi)

### 9 **Table C-4. EPA Peak Hour Conversion Factors**

3-Hour Conversion Factor	0.90
8-Hour Conversion Factor	0.70
24-Hour Conversion Factor	0.40
Annual Average Conversion Factor	0.10

Source: (EPA, 1992)

The 1-hour peak concentrations at site border for each construction phase and operations were determined according to Eq. C.3-2. All emission-generating units were conservatively assumed to operate continuously. The conversion factors given in Table C-4 were used to determine peak 3-hour, 8-hour, 24-hour, and annual concentrations. The resulting concentrations are provided in Section C.4.3.

- 6
- 7  $[(G + H + J) \times K] + [L \times M] = N$
- 8 where G = Boilers 1-hour Peak Emission Rate
- 9 H = Generators 1-hour Peak Emission Rate
- 10 J = Firewater Pump 1-hour Peak Emission Rate
- 11 K = SCREEN3 Utilities Point Dispersion Coefficient
- 12  $L = H_2$  Generator 1-hour Peak Emission Rate
- 13 M = SCREEN3 H<sub>2</sub> Generation Point Dispersion Coefficient
- 14 N = One-hour Peak Concentration at Site Boundary or 1.6 km (1 mi)

# 15 **C.4.3.** Results

- 16 Peak 1-hour, 3-hour, 8-hour, 24-hour, and annual concentrations at the site boundary for each
- 17 construction phase and operations and their percent of the NAAQS that were calculated are
- reported in draft EIS Sections 4.1.1.4 for construction (Table 4-6), 4.1.2.4 for operations (Table
- 19 4-17), and 4.2.2.4 for cumulative impacts.

# 20 C.5 References

- 21 (EPA, 1992) U.S. Environmental Protection Agency. 1992. Screening Procedures for Estimating
- the Air Quality Impact of Stationary Sources, Revised, EPA-454/R-92-019, October, 1992.
- 23 Available at http://www.epa.gov/oppt/exposure/presentations/efast/usepa\_1992b\_sp\_
- for\_estim\_aqi\_of\_ss.pdf. Accessed August 9, 2011.
- (EPA, 1995a) U.S. Environmental Protection Agency. 1995. Compilation of Air Pollutant
  Emissions Factors, Fifth Edition and Supplements, AP-42. Office of Air Quality Planning and
  Standards, Research Triangle Park, North Carolina. January 1995. Available at
  http://www.epa.gov/ttn/chief/ap42/index.html. Accessed May 18, 2011. Relevant sections are
  posted in ADAMS with ADAMS Accession Nos. ML 11194A234, ML11194A236, and ML
  11182C051.
- 31 (EPA, 1995b) U.S. Environmental Protection Agency. 1995. "SCREEN3 Model User's Guide,"
- 32 EPA-454/B-95-004, Office of Air Quality Planning and Standards, Research Triangle Park,
- 33 North Carolina. September 1995. Available at http://www.epa.gov/ttn/scram/userg/
- 34 screen/screen3d.pdf. Accessed May 18, 2011. ADAMS Accession No. ML071930125.
- 35 (EPA, 2005a) U.S. Environmental Protection Agency. 2005. "User's Guide for the Final
- 36 NONROAD2005 Model," EPA420-R-05-013, Office of Transportation and Air Quality. December
- 2005. Available at http://www.epa.gov/otaq/models/nonrdmdl/nonrdmdl2005/420r05013.pdf.

Eq. C.3-2

- 1 (EPA, 2005b) U.S. Environmental Protection Agency. 2005. Metrics for Expressing
- 2 Greenhouse Gas Emissions: Carbon Equivalents and Carbon Dioxide Equivalents. EPA420-F-
- 3 05-002, February 2005. . Available at http://www.epa.gov/oms/climate/420f05002.pdf.
- 4 Accessed October 14, 2011.
- 5 (EPA, 2008) U.S. Environmental Protection Agency. 2008. Climate Leaders Greenhouse Gas
- 6 Inventory Protocol Core Module Guidance Direct Emissions from Mobile Combustion Sources.
- 7 EPA430-K-08-004, May 2008. Available at http://www.epa.gov/climateleaders/documents/
- 8 resources/mobilesource\_guidance.pdf. Last Accessed on June 2, 2011.
- 9 (EPA, 2010a) U.S. Environmental Protection Agency. 2010. MOVES Motor Vehicle Emission
- 10 Simulator, August 26, 2010. Available at http://www.epa.gov/otag/models/moves/index.htm, last
- 11 accessed June 2, 2011.
- 12 (EPA, 2010b) U.S. Environmental Protection Agency. 2010. Exhaust and Crankcase emission
- 13 Factors for Nonroad Engine Modeling -- Compression-Ignition, NR-009d. EPA-420-R-10-018,
- 14 July 2010. Available at http://www.epa.gov/oms/models/nonrdmdl/nonrdmdl2010/
- 15 420r10018.pdf. Accessed October 14, 2011.
- 16 (IIFP, 2009) International Isotopes Fluorine Products. 2009. Fluorine Extraction Process and
- 17 Depleted Uranium De-conversion Plant (FEP/DUP) Environmental Report, Revision A. ER-IFP-
- 18 001, Revision A. December 27, 2009. ADAMS Accession No. ML 100120758.
- 19 (IIFP, 2011) International Isotopes Fluorine Products, 2011. Fluorine Extraction Process and
- 20 Depleted Uranium De-conversion Plant (FEP/DUP) Official Responses to Environmental Report
- 21 RAIs, Revision A , Talking Points Regarding the Environmental Report. May 24, 2011. ADAMS
- 22 Accession No. ML111530402.

1	APPENDIX D
2	
3	SOCIOECONOMIC INFORMATION
4	

# SOCIOECONOMIC INFORMATION

### 2 3 D.1 Introduction

4 This Appendix presents the bases to establish the region of influence (ROI) for socioeconomic 5 conditions, and calculations to assess impacts in the ROI. In addition, this Appendix contains 6 the input used for the Environmental Justice analysis.

### 7 8

1

# D.2 Socioeconomic Region of Influence (ROI)

9 The identification of a socioeconomic region of influence for a site is dependent on many 10 factors, which can include, but are not necessarily limited to:

11 12

13

14

15

16

17

18

- Population and population densities of the counties within 50 miles of the proposed site
- Population of those counties' largest population centers
- Geographic locations of the population centers in relation to the proposed site
- Estimated travel distance or travel time from the population centers to the proposed site
  - Mean travel time to work for each county
  - Employment data for each county
- Worker commuting patterns from the surrounding counties to the county containing the proposed site ("host county")
- 19 20

21 In identifying the socioeconomic ROI, the initial step was to identify counties that lie primarily 22 within the 50-mile radius or counties with only a small portion of their area within the 50-mile 23 radius but with a large population center within the 50-mile radius. Two counties in New 24 Mexico and three counties in Texas have these characteristics: Lea County and Eddy County. 25 New Mexico, and Andrews, Gaines, and Yoakum Counties, Texas. A review of the key 26 factors for each county, determined that the proposed action has the potential to impact 27 socioeconomic variables (employment, population, income, housing, infrastructure, and 28 community services) in the two New Mexico counties only (Lea and Eddy). Therefore, these 29 counties were identified as the socioeconomic ROI. For the reasons discussed below, the 30 proposed action is unlikely to impact socioeconomic variables in the Texas counties (Andrews, 31 Gaines, and Yoakumand these counties were not included in the socioeconomic ROI. Each 32 county's demographics are summarized in Tables D-1 through D-5 and briefly analyzed below. 33 34 Table D-1 provides information on population, income, distances and commuting time for 35 counties and population centers. Table D-2 provides employment characteristics by county.

- Table D-3 provides county-to-county worker flows. Table D-4 provides information on housing
- units and staffed hospital beds. Table D-5 provides hospital beds details per hospital/medical
- 38 center.
- 39

	•	•					•		
County	Population (2000) <sup>a</sup>	Population Density per Square mile of Land Area (2000) <sup>a</sup>	Population Estimate (2009) <sup>a</sup>	Mean Travel Time to Work, 2000 (Minutes) <sup>a</sup>	Median Household Income (2008 dollars) <sup>a</sup>	County's Largest Population Center <sup>b</sup>	Population Center Population (2000) <sup>b</sup>	Population Center Population (2009) <sup>b</sup>	Driving Miles from Population Center to proposed site
New Mexico									
Lea	55,508	12.6	60,232	18.7	\$45,813	sqqoH	28,657	30,838	10-15
Eddy	51,658	12.4	52,706	18.3	\$43,784	Carlsbad	25,625	26,259	60-65
Texas									
Andrews	13,004	8.7	14,057	20.6	\$49,043	Andrews	9,652	10,448	70-75
Gaines	14,467	9.6	15,382	17.4	\$40,489	Seminole	5,910	6,251	40-45
Yoakum	7,322	9.2	7,698	15.9	\$50,317	Denver City	3,985	4,140	45-50
Sources and Notes:	Notes:								

Table D-1. Population, Income, Distances and Commuting Time for Counties and Population Centers.

0 m

<sup>a</sup> USCB, 2010a <sup>b</sup> USCB, 2010b

County	Number of Jobs (2008) <sup>ª</sup>	Construction Jobs (2008) <sup>a</sup>	Construction Jobs as Percent of All Jobs (2008) <sup>a</sup>	Professional, Scientific, and Technical Services Jobs (2008) <sup>a</sup>	Professional, Scientific, and Technical Services Jobs as Percent of All Jobs (2008) <sup>a</sup>	Civilian Labor Force (2009) <sup>b</sup>	Annual Average Unemployment Rate (2009) <sup>b,c</sup> (%)	Unemployment Rate (June 2010) <sup>b,c</sup> (%)
New Mexico								
Lea	37,622	3,460	9.2%	1,019	2.7%	28,890	7.6	8.0
Eddy	30,692	2,597	8.5%	1,315	4.3%	28,700	5.5	6.1
Texas								
Andrews	7,337	860	11.7%	(D)	AN	7,008	7.1	6.6
Gaines	8,043	992	12.3%	150	1.9%	7,016	6.4	6.4
Yoakum	4,980	419	8.4%	67	1.3%	4,134	7.7	6.8
Sources:								

Table D-2. Employment Characteristics by County.

<sup>a</sup> BEA, 2010a

<sup>b</sup> BLS, 2010a

° BLS, 2010b

(D) - Not shown (by the BLS) to avoid disclosure of confidential information, but the amount is included in the BEA's totals. NA = Not available

0 m

Res State	Res County	Res (C)MSA	Res PMSA	Residence State- County Name	Work State	Work County	Workplace State-County Name	Count	Percent from Resident County
35	025	6666	9999	Lea Co. NM	035	015	Eddy Co. NM	303	1.5%
35	025	9999	9999	Lea Co. NM	035	025	Lea Co. NM	18,566	93.6%
35	015	6666	9999	Eddy Co. NM	035	015	Eddy Co. NM	19,236	95.3%
35	015	6666	9999	Eddy Co. NM	035	025	Lea Co. NM	195	1.0%
48	003	6666	9999	Andrews Co. TX	035	025	Lea Co. NM	49	1.0%
48	003	6666	9999	Andrews Co. TX	048	003	Andrews Co. TX	3,794	77.2%
48	165	9999	9999	Gaines Co. TX	035	025	Lea Co. NM	179	3.4%
48	165	6666	9999	Gaines Co. TX	048	165	Gaines Co. TX	4,285	80.6%
48	501	6666	9999	Yoakum Co. TX	035	025	Lea Co. NM	135	4.8%
48	501	9999	9999	Yoakum Co. TX	048	501	Yoakum Co. TX	2,383	84.4%
Source: USCB, 2003	2003								

Table D-3: County-to-County Worker Flows, 2000.

)

0 m

# 1 Table D-4. Housing Units and Staffed Hospital Beds.

County, State	Housing Units, 2009 <sup>a</sup>	Percent of Total Units	Staffed Hospital Beds <sup>b</sup>	Percent of Total Staffed Beds
Lea Co., NM	24,837	40.1%	226*	44.5%
Eddy Co., NM	22,645	36.5%	147*	28.9%
Andrews Co., TX	5,810	9.4%	88*	17.3%
Gaines Co., TX	5,645	9.1%	25*	4.9%
Yoakum Co., TX	3,062	4.9%	22*	4.3%
Total	61,999		508	

Sources:

<sup>a</sup> USCB, 2010a

<sup>b</sup> AHA, 2007

\* See Hospital Beds details per Hospital/Medical Center, in Table D.5 below.

### 2 3

### Table D-5. Hospital Beds Details per Hospital/Medical Center.

New Mexico Hospital Beds	Hospital Beds	County Total
Eddy County		147
Carlsbad Medical Center	127	
Artesia General Hospital	20	
Lea County		226
Lea Regional Medical Center	214	
NOR-Lea General Hospital	12	
Texas Hospital Beds		
Andrews County		88
Permian Regional Medical Center	88	
Yoakum County		22
Yoakum County Hospital	22	
Gaines County		25
Memorial Hospital	25	

Source: AHA, 2007

# 1 D.2.1 Lea County, New Mexico

Lea County is the host county for the proposed IIFP project. The proposed location is approximately 14 miles west of Hobbs, New Mexico. Lea County had a year 2000 population of 55,508 and an estimated 2009 population of 60,232, with 12.6 people per square land mile in 2000 (Table D-1). The county's largest population center is Hobbs, with a 2000 population of 28,657, and an estimated 2009 population of 30,838. Hobbs is the largest city within a 50-mile radius (Carlsbad, in Eddy County New Mexico, has about 26,300 residents and lies on the 50mile perimeter). Lea County's mean commute time is 18.7 minutes.

9

10 In 2009, Lea County's civilian labor force was 28,890 persons (Table D-2). In 2008,

11 employment in the construction industry accounted for 9.2 percent of total employment and

- 12 employment in the professional, scientific, and technical services industry (the industry
- 13 classification of the proposed project) accounted for approximately 2.7 percent of the jobs. In
- 2009, the annual average unemployment rate was 7.6 percent. The unemployment rate in June2010 was 8.0 percent.
- 16

17 In 2000, Lea County's 19,828 commuting residents traveled to a worksite (USCB, 2003). Of

18 those, 18,566 (93.6 percent) traveled to a worksite in Lea County. An additional 303 workers

19 (1.5 percent) commuted to a worksite in Eddy County. The remaining 4.8 percent traveled to a

20 worksite elsewhere. Of the 19,790 jobs in Lea County in 2000, 18,566 (93.8 percent) were held

- by residents of Lea County. Residents of Eddy County held 195 (1.0 percent) of those jobs. No other county had residents that filled at least 1 percent of the Lea County jobs (Table D-3).
- 23

Lea County, in the vicinity of the proposed site, in particular, is well served by state and county highways and roads. Sufficient community amenities and infrastructure to support additional population are in Lea County. In 2009, Lea County had 40.1 percent of the housing inventory in the five subject counties (Table D-4). Lea County had 44.5 percent of all the staffed hospital beds in the five-county area (Tables D-4 and D-5).

29

Based on the proximity to the proposed project site, availability of amenities including housing,
 and the historical county-to-county worker travel patterns, Lea County is the most likely county
 for project workers to reside. Also, Lea County would be the major recipient of facility generated property taxes. Therefore, Lea County , was included in the socioeconomic ROI of
 the proposed project.

35

# 36 D.2.2 Eddy County, New Mexico

A substantial portion of Eddy County, New Mexico is within the 50-mile radius of the proposed
site. Eddy County had a year 2000 population of 51,658 and an estimated 2009 population of
52,706 with 12.4 people per square land mile in 2000 (Table D-1). The county's largest
population center is Carlsbad, with a 2000 population of 25,625 and an estimated 2009
population of 26,259. Carlsbad is on the perimeter of the 50-mile radius of the proposed site.
Eddy County's mean commute time is 18.3 minutes. Carlsbad is approximately 60-65 driving
miles from the proposed site.

- 45 In 2009, Eddy County's civilian labor force was 28,700 persons (Table D-2). In 2008,
- 46 employment in the construction industry accounted for 8.5 percent of total employment and

employment in the professional, scientific, and technical services industry (the industry
 classification of the proposed project) accounted for approximately 4.3 percent of the jobs in the
 county. In 2009, the annual average unemployment rate was 5.5 percent. The unemployment
 rate in June 2010 was 6.1 percent.

4 5

In 2000, of Eddy County's total commuting population, 19,236 (95.3 percent) traveled to a
worksite in Eddy County and 195 (1.0 percent) commuted to a worksite in Lea County (Table D3).

9

Eddy county is served by several state and county highways and roads. U.S. Highway 62
travels NNE from Carlsbad to the proposed site. Eddy County has sufficient community
amenities and infrastructure to support its population. In 2000, Eddy County had 36.5 percent
of all housing inventory in the five subject counties and 28.9 percent of all the staffed hospital
beds in (Tables D-4 and D-5).

15

Eddy County, New Mexico, borders the host county of the proposed project. A substantial
 portion of the county and a portion of its largest population center is within the 50-mile radius.

17 portion of the county and a portion of its largest population center is within the 50-thile radius 18 The county population center is accessible to the proposed site via a major U. S. Highway.

18 The county population center is accessible to the proposed site via a major U. S. Highward Although historically few Eddy County residents have traveled to Lea County for work,

Although historically few Eddy County residents have traveled to Lea County for work,
 commuting patterns may change with newly available employment opportunities, particularly in
 the professional, scientific, and technical services industry. Based on the proximity to the
 proposed site, easy vehicle access, and availability of amenities including housing, this analysis
 concludes that some project workers would likely live in Eddy County. Therefore, Eddy County,

concludes that some project workers would likely live in Eddy County. Therefore, Eddy County,
 New Mexico, was included in the socioeconomic ROI of the proposed project.

25

# 26 D.2.3 Andrews County, Texas

A substantial portion of Andrews County, Texas, is within the 50-mile radius of the proposed site. In 2000, Andrews County had a population of 13,004 and an estimated 2009 population of 14,057 with 8.7 persons per square land mile in 2000 (Table D-1). The county's largest population center is Andrews, with a 2000 population of 9,652 and an estimated 2009 population of 10,448. Andrews is outside the 50-mile radius of the proposed site. Andrews County's mean commute time is 20.6 minutes. The proposed site is approximately 70-75 driving miles from the city of Andrews.

33 34

In 2009, Andrews County's civilian labor force was 7,008 persons. In 2008, employment in the
construction industry accounted for 11.7 percent of total employment (Employment in the
professional, scientific, and technical services industry was confidential and not disclosed by the
Bureau of Labor Statistics). In 2009, the annual average unemployment rate was 7.1 percent.
The unemployment rate in June 2010 was 6.6 percent (Table D-2).

40

In 2000, 3,794 (77.2 percent) of Andrews County commuting residents traveled to a workplace in
 Andrews County and 49 residents (1.0 percent) commuted to a worksite in neighboring Lea

- 43 County (Table D-3).
- 44

45 The rural county is served by state and county highways and roads. In 2000, Andrews County

43 The full county is served by state and county highways and roads. In 2000, Andrews County
 46 had less than 10 percent of all housing inventory in the five subject counties and 17.3 percent of
 47 all the staffed hospital beds (Tables D-4 and D-5).

1

7

2 Andrews County, Texas, borders the host county of the proposed project. A substantial portion 3 of the county is within the 50-mile radius. However, the county population center is not readily 4 accessible to the proposed site via a major transportation artery. Historically, few Andrews 5 County workers commute to Lea County., Therefore, few project workers would be expected to 6 live in Andrews County and it was not included in the socioeconomic ROI.

#### 8 D.2.4 Gaines County, Texas

9 A substantial portion of Gaines County, Texas, is within the 50-mile radius of the proposed site. 10 In 2000, Gaines County had a population of 14,467 and an estimated 2009 population of 11 15,382 with 9.6 persons per square land mile in 2000 (Table D-1). The county's largest 12 population center is Seminole, with a 2000 population of 5,910 and an estimated 2009 13 population of 6,251. Gaines County's mean commute time is 17.4 minutes. The proposed site 14 is approximately 40-45 driving miles from Seminole.

15

16 In 2009, Gaines County's civilian labor force was 7,016 persons. In 2008, employment in the 17 construction industry accounted for 12.3 percent of total employment and employment in the 18 professional, scientific, and technical services industry accounted for 1.9 percent of total

19 employment. In 2009, the annual average unemployment rate was 6.4 percent. The

20 unemployment rate in June 2010 was also 6.4 percent (Table D-2).

21

22 In 2000, 4.285 (80.6 percent) of Gaines County commuting residents traveled to a worksite in 23 Gaines County and 179 (3.4 percent) commuted to a worksite in neighboring Lea County. 24

25 The rural county is served by state and county highways and roads. In 2000, Gaines County

26 had less than 10 percent of all housing inventory in the five subject counties, and 25 staffed 27 hospital beds, less than 5 percent of all the staffed hospital beds (Tables D-4 and D-5).

28

29 Gaines County, Texas, borders the host county of the proposed project. A substantial portion of 30 the county and its largest population center are within the 50-mile radius. The county population 31 center is accessible to the proposed site via a major transportation artery. However, because 32 historically few Gaines County workers commute to work in Lea County and the professional, 33 scientific, and technical industry accounts for only 1.9 percent of the relatively small county 34 workforce. Therefore, few project workers would be expected to live in Gaines County and it 35 was not included in the socioeconomic ROI.

36

#### 37 D.2.5 Yoakum County, Texas

38 A substantial portion of Yoakum County Texas is within the 50-mile radius of the proposed site.

39 In 2000, Yoakum County had a population of 7,322 and an estimated 2009 population of

40 7,698 with 9.2 persons per square land mile in 2000 (Table D-1). The county's largest

41 population center is Denver City, with a 2000 population of 3,985 and an estimated 2009

42 population of 4,140. Yoakum County's mean commute time is 15.9 minutes. The proposed site

- 43 is approximately 45-50 driving miles from Denver City.
- 44

45 In 2009, Yoakum County's civilian labor force was 4,134 persons. In 2008, employment in the

46 construction industry accounted for 8.4 percent of total employment and employment in the

- 1 professional, scientific, and technical services industry accounted for 1.3 percent of total 2 employment. In 2009, the annual average unemployment rate was 7.7 percent. The
- 3 unemployment rate in June 2010 was 6.8 percent (Table D-2).
- 4

In 2000, 2,383 (84.4 percent) of Yoakum County commuting residents traveled to a workplace in
Yoakum County and 135 (4.8 percent) commuted to a worksite in neighboring Lea County
(Table D-3).

8

9 The rural county is served by state and county highways and roads. In 2000, Yoakum County 0 had approximately 4.9 percent of all housing inventory in the five subject counties and less than

had approximately 4.9 percent of all housing inventory in the five s5 percent of all the staffed hospital beds (Tables D-4 and D-5).

12

Yoakum County, Texas, borders the host county of the proposed project. A substantial portion of the county and its largest population center are within the 50-mile radius. The county population center is accessible to the proposed site via a major road. However, because historically few Yoakum County workers commute to work in Lea County and the professional, scientific, and technical industry accounts for only 1.3 percent of the relatively small county workforce, few project workers would be expected to live in Yoakum County. Therefore, Yoakum County, Texas, was not included in the socioeconomic ROI.

20

# 21 D.2.6 Workflow Patterns Summary

22 Historical patterns of commuting are the strongest proxy available to predict residential 23 settlement patterns for workers migrating to an area for new employment opportunities. County-24 to-county worker flow patterns are established by commuters based on their demonstrated 25 preferences for residential areas. These demonstrated preferences are thought to include 26 commuting times, housing, amenities, and other opportunities for employment. In this analysis, 27 workers in Lea County demonstrated a preference for working in Lea County and residents of 28 the surrounding counties demonstrated a reluctance to drive to a worksite in Lea County. 29 Despite the limited employment opportunities in Andrews, Gaines, and Yoakum County, few 30 residents of those counties have elected to drive to Lea County, with its larger employment 31 base. Eddy's County's relatively large employment in the professional, scientific, and technical 32 service sector reflects the presence of WIPP (Waste Isolation Pilot Plant) and related industries. 33 These variables, coupled with the availability of highway access between Carlsbad and Hobbs, 34 indicate a strong worker exchange between Lea and Eddy Counties.

35

# 36 D.3 Environmental Justice

37 This discussion supports the identification of minority and low-income populations within

50 miles of the proposed project location, as shown in draft EIS Chapter 3, Figures 3-20 through 3-25.

40 Procedures for the determination of minority and low-income populations are discussed in this

41 section. Appendix C of the Environmental Review Guidance for Licensing Actions Associated

42 with NMSS Programs (NRC, 2003), provides the current NRC guidance for identifying minority

43 and low-income populations. The guidance was used in identifying minority and low-income

44 populations in this draft EIS.

1 The area potentially impacted by environmental issues was determined to be within a 50-mile

- 2 radius of the site, which is the area that was evaluated for impacts of potential facility accidents.
- 3 Therefore, the minority populations and low-income populations were determined for all census
- 4 block groups that fell entirely or partially within 50 miles of the project location. Block groups
- 5 were used because census blocks (smaller than block groups) do not report income data and
- 6 census tracts (larger than block groups) might not delineate minority or low-income populations
- 7 within the larger general population (NRC, 2003). U.S. Census Bureau (USCB) Summary File 1
- 8 containing race data (USCB 2000a; USCB 2000b) and Summary File 3 containing household
- 9 poverty data (USCB 2000c; USCB 2000d) were obtained for all block groups in New Mexico 10 and Texas since the 50-mile radius encompasses parts of both states.
- 11

For each race/ethnicity minority category (Black or African American, American Indian and Alaska Native, Asian, Native Hawaiian and Other Pacific Islander, Other Race, Two or More Races [Multi-Racial], and Hispanic Ethnicity), and for each block group the percentage of the total population made up of the minority/ethnicity was calculated. The Aggregate category was also determined. The Aggregate is the sum of all the minorities within a block group. The percentage of low-income households was also calculated for each block group.

18

19 The Hispanic Ethnicity category is NOT included in the aggregate of minorities because the

- USCB considers race and Hispanic origin (ethnicity) as two separate and distinct concepts.
   People who are Hispanic may be of any race. People in any race group may be either Hispanic
   or Not Hispanic. Each person has two attributes, their race (or races) and whether or not they
- 22 consider themselves Hispanic. Because each person is counted in a race category and in
- either the Hispanic or not Hispanic category, including the Hispanic ethnicity in the "aggregate race" category would double count a number of individuals. As such, the race categories and
- 26 the Hispanic Ethnicity categories are considered separately.
- 27

The minority demographic data and low-income data were then attributed to block group spatial data in ArcGIS<sup>®</sup> 9.3 to develop a comprehensive shapefile dataset containing demographic and

30 low-income data for every block group in the state. ArcGIS<sup>®</sup> is a geographic information system

31 (GIS) modeling software which is used to access and query mapped demographic and low-

- 32 income data (ESRI, 2008).
- In order to identify whether a minority or low-income population exists, an area larger than the
- 34 proposed site and immediately surrounding environs, and that encompasses the entire area of
- 35 potential impact must be identified for comparative analysis (NRC, 2003). This area is called a
- 36 geographic area. Because the 50-mile radius used in this analysis includes parts of New
- 37 Mexico and Texas, the geographic area used as the basis for identifying individual block groups
- 38 with minority or low-income populations was the states of New Mexico and Texas. Block group
- 39 low-income and minority populations in New Mexico were compared to the total low-income and 40 minority populations in New Mexico, and block groups low-income and minority populations in
- 41 Texas were compared to the total Texas low-income and minority populations.
- 42 A significant minority population is considered to be present if: (1) the minority population in the
- 43 census block group exceeds 50 percent or (2) the minority population percentage of the block
- 44 group is significantly greater (typically at least 20 percentage points) than the minority
- 45 population percentage in the geographic area (NRC, 2003). A significant low-income population
- is considered to be present if: (1) the low-income household population in the census block

1 group exceeds 50 percent or (2) the percentage of households below the poverty level in an

- 2 environmental impact area is significantly greater (typically at least 20 percentage points) than
- 3 the low-income household percentage in the geographic area (NRC, 2003).

4 State and county percentages for minority and low-income populations were obtained using

5 summary statistics in ArcGIS<sup>®</sup> 9.3 and then compared to the USCB information (USCB, 2000e

6 USCB, 2000f). The low-income and minority populations of all block groups wholly or partially

within the 50-mile radius were identified if that block group contained a significant "minority
 population" or a "low-income population" as defined by NRC (2003). The results of the GIS

9 modeling are shown on Table D.7, which indicates state and county percentages of racial

- 10 composition and low income status for comparison.
- 11 Table D6 provides the number of block groups entirely or partially in the 50 mile radius with 12 minority or low-income populations.
- 13

14 Table D-7 contains the state and county percentages of low-income and minority populations.

15 These data were compared to the percentages of low income households and minority

- 16 populations in each block group in the 50-mile radius to arrive at the information in Table D-6.
- 17

Ninety-six block groups are within 50 miles of the project. Block groups within 50 miles of the proposed project location have Black, Some Other Race, Aggregate, Hispanic and low-income populations (Table D-6).

20 popula 21

# 22 D.4 Construction and Operation Workforce Characteristics Calculations

23 The tables below present the assumptions used for construction and operation workforce

24 assessments presented in Chapter 4 of the draft EIS. Table D-8 presents the construction

25 workforce characteristics during construction of the proposed facility (IIFP, 2011) and

- assumptions based on NRC studies of workforces in substantially similar situations (BMI, 1981).
- 27

Table D-9 presents the operations workforce estimated number of on-site employees during the

29 Phase I operation of the proposed IIFP facility (IIFP, 2011), and assumptions based on NRC

30 studies of workforces in substantially similar situations (BMI, 1981).

31

# 32 D.5 Socioeconomic Calculations Used in Chapter 4 – Environmental Consequences

- 33 Table D-10 presents the calculations used to support the conclusions presented in Chapter 4 of
- 34 the Draft EIS related to population, employment, income, housing, public utilities, and education.

	- olds												]
	Low- Income Households	0	0	10	0	0	0	0	0	0	0	10	
	Hispanic	٢	L	24	0	0	Е	0	0	0	8	32	B, 2000h
pulation Block Groups within 50 miles of the Proposed Project.	Aggregate	0	0	10	0	0	1	0	0	0	0	11	, 2000g; USC
Propos	Two or More Races	0	0	0	0	0	0	0	0	0	0	0	00f; USCB
es of the	Some Other Race	0	0	14	0	0	0	0	0	0	٢	15	USCB, 20
hin 50 mile	Native Hawaiian or Other Pacific Islander	0	0	0	0	0	0	0	0	0	0	0	SCB, 2000e;
ups witl	Asian	0	0	0	0	0	0	0	0	0	0	0	, 2000d; U
Block Gro	American Indian or Alaskan Native	0	0	0	0	0	0	0	0	0	0	0	2000c; USCB
oulation	Black	0	0	L	0	0	0	0	0	0	0	L	o; USCB, 2
ome Pop	Number of Block Groups	2	3	64	3	٦	13	1	٦	Ţ	7	96	SCB, 2000
Low-inc	County FIPS Number	5	15	25	3	79	165	301	445	495	501	Totals:	3, 2000a; U
Race and	County	Chaves	Eddy	Геа	Andrews	Cochran	Gaines	Loving	Terry	Winkler	Yoakum		2008; USCE
Table D-6. Race and Low-income Po	State	New Mexico	New Mexico	New Mexico	Texas	Texas	Texas	Texas	Texas	Texas	Texas		Source: ESRI, 2008; USCB, 2000a; USCB, 2000b; USCB, 2000c; USCB, 2000d; USCB, 2000e; USCB, 2000f; USCB, 2000g; USCB, 2000h

- 0

 $\mathfrak{S}$ 

		1				I				
State	County	Black(%)	American Indian or Alaskan Native (%)	Asian (%)	Native Hawaiian or Other Pacific Islander (%)	Some Other Race (%)	Multi- Racial (%)	Aggregate (%)	Hispanic (%)	Low- Income Households (%)
New Mexico (state only)	NA	1.89	9.54	1.06	0.08	17.04	3.65	33.25	42.08	16.78
New Mexico	Chaves	1.97	1.13	0.53	0.06	21.25	3.12	28.05	43.83	19.12
New Mexico	Eddy	1.56	1.25	0.45	0.09	17.67	2.64	23.66	38.76	16.72
New Mexico	Lea	4.37	0.99	0.39	0.04	23.81	3.27	32.87	39.65	19.90
Texas (state only)	NA	11.53	0.57	2.70	0.07	11.69	2.47	29.03	31.99	13.98
Texas	Andrews	1.65	0.88	0.71	0.02	16.79	2.87	22.92	40.00	16.74
Texas	Cochran	4.53	0.83	0.21	0.05	27.35	2.55	35.52	44.13	21.67
Texas	Gaines	2.28	0.76	0.15	0.01	14.17	2.35	19.72	35.77	19.08
Texas	Loving	00.0	00.00	00.00	00.0	96.8	1.49	10.45	10.45	0.00
Texas	Terry	5.00	0.53	0.22	0.02	14.28	3.40	23.45	44.09	20.53
Texas	Winkler	1.85	0.45	0.20	00.0	20.35	2.34	25.19	44.00	18.58
Texas	Yoakum	1.39	0.71	0.12	0.01	25.48	1.65	29.38	45.93	18.20
Source: USCB, 2000a; USCB, 2000b; US	SCB, 2000b; L	JSCB, 2000c	CB, 2000; USCB, 2000d; USBC, 2000g; USCB, 2000h	od; USBC,	2000g; USCI	B, 2000h				

Table D-7. State and County Percentages of Race and Low-Income Populations

WORKFORCE CHARACTERIZATION	
Peak number of workers on-site during construction (IIFP, 2011)	140
WORKFORCE MIGRATION	
Percent of construction workforce migrating into ROI	20%
Total of construction workers migrating into ROI during construction peak	28
FAMILIES	
Percent of construction workers who bring families (BMI, 1981)	70%
Percent of construction workers who do not bring families	30%
Average construction worker family size (worker, spouse, children) (BMI, 1981)	3.25
Number of construction workers who would move into ROI and bring families	20
Number of construction workers who would move into ROI and not bring families	8
TOTAL IN-MIGRATION - FAMILIES AND UNACCOMPANIED WORKERS	
Number of construction workers who would bring families into ROI (total new families in ROI)	20
Number of in-migrating workers' family members	44
Number of in-migrating workers accompanied by family, plus family members	64
Number of in-migrating workers who would not bring families into ROI	8
Number of in-migrating workers and family members (= new population in ROI)	72
SCHOOL-AGE CHILDREN	
Number of school-age children per construction family (BMI, 1981)	0.8
Number of in-migrating school-age children	16
POST-CONSTRUCTION WORKFORCE RETENTION	
Percent of in-migrating construction workers that would leave, post-construction (BMI, 1981)	50%
Number of in-migrating construction workers that would leave ROI, post-construction	14
Number of in-migrating construction workers and their families plus in-migrating workers without families that would leave ROI, post-construction	36
Number of school-age children of in-migrating construction workers that would migrate to ROI	16
Number of in-migrating school-age children that would leave ROI, post-construction	8
EMPLOYMENT	
Construction workforce peak	140
Number of construction workers who migrate into ROI (20% of construction workforce peak)	28
Employment multiplier for construction workers in ROI (indirect portion only) (BEA, 2010b)	0.4324
Indirect jobs resulting from in-migrating construction workers	12

# Table D 8. Workforce Characterization During IIFP Phase 1 Construction.

D-16

# Table D-9. Workforce Characterization During IIFP Phase 1 Operation.

WORKFORCE CHARACTERIZATION	1
Peak number of workers on-site during operation (IIFP, 2011)	140
WORKFORCE MIGRATION	
Percent of operation workforce migrating into ROI	20%
Number of operation workers migrating into ROI during operation peak	28
FAMILIES	
Percent of operation workers who bring families (BMI, 1981)	100%
Percent of workers who do not bring families	0%
Average New Mexico family size, 2009 (USCB, 2010c)	3.23
Number of operation workers who would move into ROI and bring families	28
Number of operation workers who would move into ROI and not bring families	0
TOTAL IN-MIGRATION - FAMILIES AND UNACCOMPANIED WORKERS	
Number of operation workers who would bring families into ROI (= total new families in ROI)	28
Number of in-migrating operation worker family members	62
Number of in-migrating operation workers accompanied by family, plus family members	90
Number of operation workers who would not bring families into ROI	0
Number of operation workers and family members migrating into ROI (= new population in ROI)	90
SCHOOL-AGE CHILDREN	
Number of school-age children per family (BMI, 1981)	0.8
Number of in-migrating school-age children	22
EMPLOYMENT	
Operation workforce peak	140
Number of operation workers who migrate into ROI (20% of workforce peak)	28
Employment multiplier for operation workers in ROI (indirect portion only) (BEA, 2010b)	1.8173
Indirect jobs resulting from in-migrating operation workers	51
Number of persons unemployed in ROI, June 2010 (BLS, 2010a)	3,993

2 Sources: BEA, 2010b; BLS, 2010a; BMI., 1981; IIFP, 2011; USCB, 2010c.

3

1

# Table D.10: Socioeconomic Calculations

	Phase 1 Construction	Phase 1 Operation
POPULATION		
2009 ROI Population (USCB, 2010e)	112,938	112,938
Total In-migration Associated with Phase 1 of the IIFP Project	72	90
Percent ROI Population Increase related to IIFP Project Phase 1	0.06%	0.08%
EMPLOYMENT AND IN	COME	
June 2010 ROI Labor Force (BLS, 2010a)	56,945	56,945
Estimated Number of people, who would become IIFP Phase 1 Employees, Currently Living within the ROI (80% of workforce)	112	112
Number of In-migrating IIFP Phase 1 Workers	28	28
June 2010 ROI Labor Force Plus In-migrating IIFP Phase 1 Workers	56,973	56,973
Percent Jobs Filled by In-migrants Represent of June 2010 ROI Labor Force	0.05%	0.05%
June 2010 ROI, Unemployment Rate (BLS, 2010a)	7.0%	7.0%
June 2010 ROI, Number of People Employed (BLS, 2010a)	52,952	52,959
June 2010 ROI, Number of People Unemployed (BLS, 2010a)	3,993	3,993
Number of Indirect Jobs Created (BEA, 2010b)	12	51
Percent Indirect Jobs Represent of the June 2010 ROI Labor Force	0.02%	0.09%
HOUSING		
Vacant Housing Units in the ROI (USCB, 2010d)	5,823	5,823
Housing Units Needed for In-migrating IIFP Workers	28	28
Percent of Needed Housing Units Represent of Vacant Housing Units	0.48%	0.48%

	Phase 1 Construction	Phase 1 Operation
PUBLIC UTILITIE	S	
People Served by Major Public Water Suppliers in 2007-2009 (NMED, 2010a)	88,643	88,643
Number of IIFP Phase 1 Workers and their Family Members Who Would Migrate into the ROI	72	90
Percent Increase of People to be Served by Major Public Water Suppliers	0.08%	0.10%
Number of People Served by Major Public Wastewater Systems, 2009 (NMED, 2010b; Artesia, 2010; Carlsbad, 2010; Appendix A; Lovington, 2010)	78,917	78,917
Percent Increase of People to be Served by Major Wastewater Systems	0.09%	0.11%
EDUCATION		
2008 Public School Enrollment (NCES, 2010)	22,847	22,847
Number of School-Aged children of IIFP In-migrants Eligible for Public School Enrollment	16	22
Percent Increase School-aged Children In-migrants Represent of 2008 ROI Public School Enrollment	0.07%	0.10%

### Table D.10: Socioeconomic Calculations (Continued)

2 3 Source: Artesia, 2010; BEA, 2010b; BLS, 2010a; Carlsbad, 2010; Appendix A, Lovington, 2010; NCES, 2010;

NMED, 2010a; NMED, 2010b; USCB, 2010d; USCB, 2010e

4

1

#### 5 D.6 References

- 6 (Artesia, 2010) City of Artesia Water and Wastewater Department. 2010. Personal
- 7 Communication between M. Stroud, (City of Artesia Water and Wastewater Department) and P.
- 8 Baxter (TtNUS). September 28, 2010. ADAMS Accession No. ML112840402.
- 9 (BEA, 2010a) U.S. Department of Commerce, Bureau of Economic Analysis. 2010. Table
- 10 CA25N-Total full-time and part-time employment in NAICS industry, Eddy County New Mexico,
- Lea County New Mexico, Andrews County Texas, Gaines County Texas, and Yoakum County 11
- 12 Texas. Update April. Available at http://bea.gov/, accessed August 20, 2010.ADAMS Accession
- 13 No. ML112920317.

1 (BEA, 2010b) U.S. Department of Commerce, Bureau of Economic Analysis. 2010. RIMS II

- 2 Multipliers for Eddy, NM and Lea, NM. Economic and Statistics Administration, Washington,
- 3 D.C. September, 2010. ADAMS Accession No. ML112720418.
- 4 (BLS, 2010a) U S Department of Labor, Bureau Labor Statistics. 2010.. Local Area
- 5 Unemployment Statistics (LAUS), 2010 to 2011, New Mexico, Lea County and Eddy County
- 6 New Mexico" Available at http://data.bls.gov/. Accessed August 23 and 31, 2010. ADAMS
- 7 Accession No. ML103430031.
- 8 (BLS, 2010b) U.S. Department of Labor, Bureau of Labor Statistics. 2010. Local Area
- 9 Unemployment StatisticsAndrews County Texas, Gaines County Texas, Yoakum County
- 10 Texas. Available at hhtp://data.bls.gov/. Accessed August 23 and 31, 2010. ADAMS Accession
- 11 No. 112710648.
- 12 (Carlsbad, 2010) City of Carlsbad Waste Water Treatment Plant. 2010. Personal
- 13 Communication between A. Sena (City of Carlsbad Waste Water Treatment Superintendent)
- and P. Baxter (TtNUS). November 17, 2010. ADAMS Accession No. ML112840422
- 15 (ESRI, 2006) Environmental Systems Research, Inc. 2006. U.S. Census Block Groups. Tele 16 Atlas North America, Inc. Redlands, CA.
- 17 (IIFP, 2011) International Isotopes Fluorine Products, Inc. 2011. Fluorine Extraction Process
- 18 and Depleted Uranium De-conversion Plant (FEP/DUP) Official Responses to Environmental
- 19 Report RAIs, Revision A. March 31, 2011. ADAMS Accession No. ML110970481.
- 20 (Lovington, 2010) City of Lovington Wastewater Treatment Plant. 2010. Personal
- 21 Communication between M. De La Cruz (City of Lovington Wastewater Treatment Plant) and P.
- 22 Baxter (TtNUS). September 30, 2010. ADAMS Accession No. ML112840439.
- 23 (NCES, 2010) National Center for Education Statistics. 2010. Search for Public School
- 24 Districts, Lea and Eddy Counties, New Mexico. Available at
- 25 http://nces.ed.gov/ccd/districtsearch/. Accessed August 30, 2010. ADAMS Accession No.
- 26 ML103430054.
- 27 (NMED, 2010a) New Mexico Environment Department. 2010. "RE: FOIA Request." Personal
- 28 Communication between M. Huber (New Mexico Environment Department) and N. Hill (TtNUS).
- 29 September 22, 2010. ADAMS Accession No. ML112850086.
- 30 (NMED, 2010b) New Mexico Environment Department, Ground Water Quality Bureau. 2010.
- 31 Ground Water Regulated Facilities, List of Current Discharge Permits, updated 07/29/2010.
- 32 Available at http://www.nmenv.state.nm.us/gwb/NMED-GWQB-Permits.htm. Accessed August
- 33 31, 2010. ADAMS Accession No. ML112710484.
- 34 (NRC, 2003). U.S. Nuclear Regulatory Commission. 2003. Environmental Review Guidance
- 35 for Licensing Actions Associated with NMSS Programs. Final Report. NUREG 1748. August
- 36 2003. Division of Waste Management, Washington, D.C. ADAMS Accession No. ML
- 37 ML032450279.

- 1 (USCB, 2000a) U. S. Census Bureau 2000. Summary File 1 for New Mexico: Census 2000.
- 2 Available at http://www2.census.gov/census\_2000/datasets/Summary\_File\_1/New\_Mexico/.
- 3 Accessed July 23, 2010. ADAMS Accession No. ML112710551.
- 4 (USCB, 2000b) U. S. Census Bureau 2000. *Summary File 1 for Texas: Census 2000.* Available
- at http://www2.census.gov/census\_2000/datasets/Summary\_File\_1/Texas/. Accessed July 23,
   2010. ADAMS Accession No. ML112710551.
- 7 (USCB, 2000c) U. S. Census Bureau 2000. Summary File 3 for New Mexico: Census 2000.
- Available at http://www2.census.gov/census\_2000/datasets/Summary\_File\_3/New\_Mexico/.
   Accessed July 23, 2010. ADAMS Accession No. ML112710554.
- 10 (USCB, 2000d) U. S. Census Bureau 2000. *Summary File 3 for Texas: Census 2000.* Available
- at http://www2.census.gov/census\_2000/datasets/Summary\_File\_1/Texas/. Accessed July 23,
   2010. ADAMS Accession No. ML112710554.
- (USCB, 2000e) U. S. Census Bureau 2000. Texas Fact Sheet. Census 2000 Demographic
   Profile Highlights. American Fact Finder. Available at http://factfinder.census.gov/. Accessed
   july 27, 2010.
- 16
- (USCB, 2000f). U. S. Census Bureau 2000. New Mexico Fact Sheet. Census 2000
   Demographic Profile Highlights. American Fact Finder. Available at
   http://factfinder.census.gov/. Accessed july 27, 2010.
- 20
- (USCB, 2000g) U. S. Census Bureau 2000. P92. Poverty Status in 1999 of Households by
  Household Type by Age of Householder. Detailed Tables. Census 2000 Summary File 3 (SF
  3) Sample Data. Available at http://factfinder.census.gov/. Accessed July 26, 2010.
- 24
- (USCB, 2000h) U. S. Census Bureau 2000. P3. Race and P4. Hispanic or Latino, and Not
  Hispanic or Latino by Race (Total Population). Detailed Tables. Census 2000 Summary File 1
  (SF 1) 100-Percent Data. Available at http://factfinder.census.gov/. Accessed September 7,
  2010.
- 29
- (USCB, 2010a) U. S. Census Bureau. 2010. State and County Quick Facts, "Lea County and
   Eddy County New Mexico." Revised August 16. Available at http://quickfacts.census.gov/.
   Accessed September 21, 2010. ADAMS Accession No. ML103430121.
- 33 (USCB, 2010b) U. S. Census Bureau 2010. Table 4. Annual Estimate of the Resident
- 34 Population for Incorporated Places, April 1 2000 to July 1 2009. New Mexico and Texas.
- 35 Release date June 2010. Available at http://www.census.gov/. Accessed August 23, 2010.
- 36 (USCB, 2010c) U S Census Bureau. 2010. American FactFinder. New Mexico Fact Sheet.
- 37 2005-2009 American Community Survey 5-Year Estimates. Data Profile Highlights. Available
- 38 online at http://factfinder.census.gov. Accessed April 11, 2011. ADAMS Accession No.
- 39 ML112720609.
- 40 (USCB, 2010d) U. S. Census Bureau. 2010. American FactFinder, Fact Sheet, American
- 41 Community Survey 2006 2008, Eddy County, New Mexico, Carlsbad City, New Mexico, Hobbs

- 1 City, New Mexico, and Lea County New Mexico. Revised August 16, 2010. Available at
- 2 http://quickfacts.census.gov/. Accessed September 21, 2010. ADAMS Accession No. ML
- 3 112920332.
- 4 (USCB,2010e) U. S. Census Bureau. 2010. U. S. Census Bureau. 2010. State and County
- 5 Quick Facts, New Mexico and Lea County, New Mexico, Revised August 16. Available at
- 6 http://quickfacts.census.gov/. Accessed September 21, 2010. ADAMS Accession No.
- 7 ML103430126.
- 8 (USCB, 2003) U. S. Census Bureau. 2003. Table 3: County-To-County Worker Flow, 2000,
- 9 Residence County to Workplace County Flows for New Mexico and Texas. New Mexico and
- 10 Texas. Available at http://www.census.gov/. Accessed August 23, 2010. ADAMS Accession No.
- 11 ML112920337.
- 12

1	APPENDIX E
2 3	TRANSPORTATION OF RADIOACTIVE MATERIALS
4	
5	

## TRANSPORTATION OF RADIOACTIVE MATERIALS

## 2 E.1 Introduction

1

3 This Appendix summarizes calculations that were used in making determinations within the draft 4 EIS, related to the transportation of radioactive materials. The proposed IIFP Depleted Uranium 5 Deconversion Plant/Fluorine Extraction Process Facility would be located in Hobbs, New 6 Mexico. The facility would receive depleted uranium (DU) in the chemical form of  $DUF_6$  and 7 convert it to a more stable and disposable chemical form of DUO<sub>2</sub>. The process would recover 8 fluorine which would be available for sale on the market. The deconversion process requires 9 transportation of the DU cylinders (full) from current storage locations at enrichment facilities, 10 disposal of low-level radioactive waste (LLW), and possible transportation of empty DU cvlinders. 11

## 12 E.2 Radioactive Materials Transportation Analysis

13 The  $DUF_6$  would be transported to the IIFP facility in 48Y cylinders designed for storage and transportation of DUF<sub>6</sub>. All current or proposed U.S. commercial enrichment facilities were 14 15 identified as representative origins for shipments of DUF<sub>6</sub>. These are (1) Urenco USA facility just east of Eunice, New Mexico, (2) the GE-Hitachi Global Laser Enrichment (GLE) Facility 16 north of Wilmington, North Carolina, and (3) the Areva Eagle Rock Enrichment Facility west of 17 18 Idaho Falls, Idaho. The cylinders would be shipped one per 18-wheel truck. The empty  $DUF_{6}$ 19 cylinders would be shipped back to the location of origin. In the event that cylinders are not returned, they could be disposed as LLW or filled with DUO<sub>2</sub> and disposed as LLW. The empty 20 21 cylinders are conservatively assumed to be shipped one per truck, consistent with IIFP data; 22 however, two per truck is also a likely scenario.

The  $DUO_2$  is assumed to be waste. It would be packaged into 55-gallon drums and loaded 40 per truck (subject to weight limitations). Shipment destinations selected for analysis are the Energy *Solutions* Clive, Utah facility and the Waste Control Specialists (WCS) facility on the Texas-New Mexico border west of Andrews, Texas (immediately east of the Urenco USA facility).

Process LLW (low-level waste resulting from the deconversion process) and miscellaneous
LLW (low-level waste incidental to the deconversion process) volumes would be small
compared to the DUO<sub>2</sub> waste. The radioactivity in most of this waste would likely be less
concentrated than the DUO<sub>2</sub> waste. The process and miscellaneous LLW also would be

packaged into 55-gallon drums, loaded 40 per truck, and shipped to the same disposal facilities as the  $DUO_2$  waste. Decommissioning waste would be similar to miscellaneous LLW and would be packaged into 55-gallon drums, loaded 40 per truck, and shipped to the same disposal

35 facilities as the LLW and DUO<sub>2</sub> waste.

- 36 Routing characteristics, including distances travelled, population density along the route, and
- 37 stop time for crew breaks and inspecting the cargo were generated by the TRAGIS Code,
- 38 Version 1.5.4 (Johnson and Michelhaugh, 2003). Radiological impacts from radioactive material
- 39 shipments were calculated using the RADTRAN Code, Version 5.6 (Wiener et. al, 2006).
- 40 Input parameters for the transportation analysis were obtained from IIFP (IIFP, 2011),
- 41 NUREG-0170 (NRC, 1977), and the Louisiana Energy Services (LES) Gas Centrifuge Facility
- 42 License Application (REF) and are provided in Tables E-1 and E-3. The numbers of shipments

- 1 and relative travel distances were provided by IIFP (IIFP, 2011a)) and accident frequency and
- 2 severity were provided by NUREG-0170 (NRC, 1977). Dimensions of packages and similar
- 3 information presented in Tables E-1 and E-2 were from the LES Environmental Impact
- 4 Statement (NRC, 2005). State-specific accident and fatality rates are from Table 4 of the study,
- 5 State-Level Accident Rates for Surface Freight Transportation: A Reexamination (Saricks and
- 6 Tompkins, 1999).
- 7 The RADTRAN results and the Microsoft Excel calculations are provided in E-4 through E-9.
- 8

Parameter Description	Input Param	neters	
Title of Project	Truck transp	ort of Empty/Full 48Y D	UF <sub>6</sub> Cylinder to Destination
Accident Options	Incident Free	e, Accident	
Output Level	1		
Health Effects	Rem/Person	-rem	
Package Parameters			Source
Package Name	48Y-Cylinde	r	Appendix D, Table D-4, LES EIS
Long Dimension (m)	3.73		Appendix D, Table D-4, LES EIS
Dose Rate (mrem/h)			
Full DUF <sub>6</sub> Cylinders	2.80 x 10-1	mrem/hr @ 1 meter	Appendix D, Table D-7, LES EIS
Empty DUF <sub>6</sub> Cylinders	1.00	mrem/hr @ 1 meter	Appendix D, Table D-7, LES EIS
Gamma Fraction	1	·	RADTRAN Default
Neutron Fraction	0		RADTRAN Default
Radionuclide Parameters			
Package Name	48Y-Cylinde	r	
Radionuclide	See Inventor	ŷ	
Physical/Chemical Group	Powder for s Radon	olids and Gas for	
Curies	See Inventor	Ту	
Vehicle Parameters			Source
Vehicle Name	Vehicle-1		
Number of Shipments	1		User Defined Value
Vehicle Size (m)	3.73		same as package size
Vehicle Dose Rate (mrem/h)			same as package dose rate
Gamma Fraction	1		RADTRAN Default
Neutron Fraction	0		RADTRAN Default
Crew Size	2		NUREG 0170
Crew Distance	3.1		NUREG 0170
Crew Shielding Factor	1		NUREG 0170
Crew View	1.22		Appendix D, Table D-4, LES EIS
Exclusive Use	Yes		RADTRAN Default
Package	48Y-Cylinde	r	User Defined Value
Number of Packages	1		User Defined Value

 Table E-1A.
 Input Parameters for 48Y Cylinders (Part 1 of 3)

Parameter Description	Input Para	nmeters		
Link Parameters				Source
Link Name				
Vehicle Name	Vehicle-1	Vehicle-1	Vehicle-1	
Length (km)	Route speci	fic, see TRAG	IS output	TRAGIS output
Speed (km/h)	88.49	40.25	24.16	NUREG 0170
Population Density (persons/km²)	Route speci	fic, see TRAG	IS output	TRAGIS output
Vehicle Density (Vehicles/h)	470	780	2800	NUREG 0170
Persons per Vehicle	2	2	2	NUREG 0170
Accident Rate (accidents/veh-km)	State spec	ific values		Saricks and Tompkins, 1999, Table 4
Fatalities Per Accident	State spec	ific values		Saricks and Tompkins, 1999, Table 4
Zone	Rural	Suburban	Urban	RADTRAN Default
Туре	Primary Hig Primary Hig	hway Primary hway	Highway	RADTRAN Default
Farm Fraction	0	0	0	RADTRAN Default
Stop Parameters				Source
Stop Name	Stop-1			
Vehicle Name	Vehicle-1			
Minimum Distance	20			NUREG 0170
Maximum Distance	20			NUREG 0170
People or People/km <sup>2</sup>	50			NUREG 0170
Shielding Factor	1			RADTRAN Default
Time (h)	4			TRAGIS output
Handling Parameters				
Handle Name	Handle-1			
Vehicle Name	Vehicle-1			
Number of Handlers	4			NUREG 0170 (2 handlers at the shipping and 2 handlers receiving end of the route)
Distance (m)	1			NUREG 0170
Time (h)	0.25			NUREG 0170 (15 minutes)

 Table E-1B.
 Input Parameters for 48Y Cylinders (Part 2 of 3)

I able E-IC. Input Parameters for 401	neters tor 4		UVIINGERS (FAIL 3 OF 3)	01 3)					
<b>Parameter Description</b>	Input Parameters	<u>ameters</u>							
Accident Parameters									
	Probability	Probability Parameters	6						
Probability Index	0	1	2	3	4	5	9	7	NUREG 0170
Probability Fraction	0.55	0.36	0.07	0.016	0.0028	0.0011	8.50 x 10 <sup>-5</sup>	1.50 x 10 <sup>-5</sup>	NUREG 0170
	Deposition	Deposition Velocity Parameters	rameters						
Physical/Chemical Group	Powder	Gas							
Deposition Velocity (m/s)	0.01	0							
	Release Para	arameters							
Physical/Chemical Group	Powder								
Probability Index	0	-	2	e	4	5	9	7	NUREG 0170
Release Fraction	0	0.01	0.1	1	1	1	1	1	NUREG 0170
	Gas								
Probability Index	0	1	2	3	4	5	9	7	NUREG 0170
Release Fraction	0	1	١	1	1	1	-	1	User defined
									value
	Aerosol Parai	arameters							
Physical/Chemical Group	Powder and (	nd Gas							
Probability Index	0	-	2	e	4	5	9	7	NUREG 0170
Aerosol Fraction	1	1	1	1	1	1	1	1	NUREG 0170
	Respirable	Respirable Parameters	S						
Physical/Chemical Group	Powder and	nd Gas							
Probability Index	0	1	2	3	4	5	6	7	NUREG 0170
Respirable Fraction	1	1	1	1	1	1	1	1	NUREG 0170
Balance of RADTRAN Inputs	RADTRAN Defaults	V Defaults							

Table E-1C. Input Parameters for 48Y Cylinders (Part 3 of 3)

Parameter Description	Input Parame	eters	
Title of Project	Truck transpo Destination	rt of 55-Gallon-Dr	ums of DUO <sub>2</sub> /Other Waste to
Accident Options	Incident Free,	Accident	
Output Level	1		
Health Effects	Rem/Person-	em	
Package Parameters			
Package Name	55-Gallon-Dru	ım	
Long Dimension (m)	0.88		
Dose Rate (mrem/h)			
DUO <sub>2</sub> Waste	1.93 x 10-1	mrem/hr @ 1 meter	Response to RAI 5, Table RAI 5-e-1
Other Waste	3.05 x 10 <sup>-2</sup>	mrem/hr @ 1 meter	Response to RAI 5, Table RAI 5-e-1 (weighted average of all except DUO <sub>2</sub> )
Other Waste	9.45 x 10 <sup>-4</sup>	mrem/hr @ 1 meter	Response to RAI 5, Table RAI 5-e-1 (Minimum dose rate)
Gamma Fraction	1		RADTRAN Default
Neutron Fraction	0		RADTRAN Default
Radionuclide Parameters			
Package Name	55_Gallon_Dr	um	
Radionuclide	See Inventory	,	
Physical/Chemical Group	Powder for so Radon	lids and Gas for	
Curies	See Inventory	,	
Vehicle Parameters	-		
Vehicle Name	Vehicle_1		
Number of Shipments	1		User Defined Value
Vehicle Size (m)	12.2		the length of 20 55-gallon drums (assuming the drums are arranged 20 x 2)
Vehicle Dose Rate (mrem/h)	6.00 x 10 <sup>-2</sup>		same as package dose rate
Gamma Fraction	1		RADTRAN Default
Neutron Fraction	0		RADTRAN Default
Crew Size	2		NUREG 0170
Crew Distance	3.1		NUREG 0170

 Table E-2A.
 Input Parameters for 55-Gallon Drums (Part 1 of 3)

 Table E-2A.
 Input Parameters for 55-Gallon Drums (con't.) (Part 1 of 3)

Parameter Description	Input Parameters	
Vehicle Parameters (con't.)		
Crew Shielding Factor	1	NUREG 0170
Crew View	1.22	the width of 2 55-gallon drums
Exclusive Use	Yes	RADTRAN Default
Package	55_Gallon_Drum	User Defined Value
Number of Packages	40	User Defined Value

2

 Table E-2B.
 Input Parameters for 55-Gallon Drums (Part 2 of 3)

Parameter Description	Input Para	ameters		-
Link Parameters				
Link Name				
Vehicle Name	Vehicle-1	Vehicle-1	Vehicle-1	
Length (km)	Route spec	ific, see TRA	GIS output	TRAGIS output
Speed (km/h)	88.49	40.25	24.16	NUREG 0170
Population Density (persons/km <sup>2</sup> )	Route spec	ific, see TRA	GIS output	TRAGIS output
Vehicle Density (Vehicles/h)	470	780	2800	NUREG 0170
Persons per Vehicle	2	2	2	NUREG 0170
Accident Rate (accidents/veh-km)	State spec	cific values		Saricks and Tompkins, 1999, Table 4
Fatalities Per Accident	State spec	cific values		Saricks and Tompkins, 1999, Table 4
Zone	Rural	Suburban	Urban	RADTRAN Default
Туре	Primary Highway	Primary Highway	Primary Highway	RADTRAN Default
Farm Fraction	0	0	0	RADTRAN Default
Stop Parameters				
Stop Name	Stop-1			
Vehicle Name	Vehicle-1			
Minimum Distance	20			NUREG 0170
Maximum Distance	20			NUREG 0170
People or People/km <sup>2</sup>	50			NUREG 0170
Shielding Factor	1			RADTRAN Default
Time (h)	4			TRAGIS output
Handling Parameters				
Handle Name	Handle-1			
Vehicle Name	Vehicle-1			
Number of Handlers	4			NUREG 0170 (2 handlers at the shipping and 2 handlers receiving end of the route)
Distance (m)	1			NUREĞ 0170
Time (h)	0.25			NUREG 0170 (15 minutes)

Table E-2C.         Input Parameters for 55-Gallon Drums (Part 3 of 3)	ters for 55-	Gallon Dru	ums (Part	3 of 3)					
Parameter Description	Input Parameters	Imeters							
Accident Parameters									
	Probability	Parameters	S						
Probability Index	0	1	2	3	4	2	6	2	NUREG 0170
Probability Fraction	0.55	0.36	0.07	0.016	0.0028	0.0011	8.50 x 10 <sup>-5</sup>	1.50 x 10 <sup>-5</sup>	NUREG 0170
	Deposition	Velocity Parameters	arameters						
Physical/Chemical Group	Powder	Gas							
Deposition Velocity (m/s)	0.01	0							
	Release Parameters	arameters							
Physical/Chemical Group	Powder								
Probability Index	0	1	2	3	4	2	9	7	NUREG 0170
Release Fraction	0	0.01	0.1	1	1	Ļ	1	1	NUREG 0170
	Gas								
Probability Index	0	<b>~</b>	2	3	4	5	6	7	NUREG 0170
Release Fraction	0	L	<b>-</b>	٦	<b>-</b>	L	٢	١	User defined
	Aerosol Parameters	arameters							0
Physical/Chemical Group	Powder and Gas	d Gas							
Probability Index	0	<b>~</b>	2	3	4	5	6	7	NUREG 0170
Aerosol Fraction	1	1	1	1	1	Ļ	1	1	NUREG 0170
	Respirable	Parameters	S.						
Physical/Chemical Group	Powder and Gas	d Gas							
Probability Index	0	1	2	3	4	5	9	7	NUREG 0170
Respirable Fraction	1	1	1	1	1	Ļ	1	1	NUREG 0170
Balance of RADTRAN Inputs	RADTRAN	l Defaults							

Number of Shipments	
able E-3.	
Ĥ	

—

	Phase 1	Phase 2	Cumulative
Full DUF $_{6}$ Cylinders each from Urenco USA, GLE Facility, and Areva Eagle Rock	293	635	928
Empty DUF <sub>6</sub> Cylinders each to Urenco USA, GLE Facility, and Areva Eagle			
Rock	293	496	789
DUO <sub>2</sub> each to Energy Solutions and WCS	155	295	476
Miscellaneous Waste each to Energy Solutions and WCS	31	20	51
Decommissioning Waste each to Energy Solutions and WCS			64

Values from Table 3-2 of IIFP, 2011

	-					
		Inciden	Incident Free Transportation Impacts (Person-Rem)	on Impacts (Perso	n-Rem)	
	Crew	Off Link	On Link	Totals	Handling	Stops
Full DUF <sub>6</sub> Cylinders from Urenco USA	1.03 x 10 -4	<i>⊾</i> -01 × 36.9	1.09 x 10 -5	1.15 x 10 -4	8.02 x 10 -4	а
Full DUF <sub>6</sub> Cylinders from GLE Facility	6.96 x 10 -3	2.88 x 10 -4	2.01 x 10 <sup>-3</sup>	9.26 x 10 <sup>-3</sup>	8.02 x 10 -4	1.01 x 10 -3
Full DUF <sub>6</sub> Cylinders from Areva Eagle Rock	6.13 x 10 - <sup>3</sup>	1.66 x 10 <sup>-4</sup>	1.63 x 10 <sup>-3</sup>	7.93 x 10 - <sup>3</sup>	8.02 x 10 -4	1.01 x 10 -3
Empty DUF <sub>6</sub> Cylinders to Urenco USA	3.68 x 10 -4	3.55 x 10 <sup>-6</sup>	3.88 x 10 - <sup>5</sup>	4.10 x 10 -4	2.86 x 10 <sup>-3</sup>	а
Empty DUF <sub>6</sub> Cylinders to GLE	2.49 x 10 <sup>-2</sup>	1.03 x 10 <sup>-3</sup>	7.18 x 10 - <sup>3</sup>	3.31 x 10 <sup>-2</sup>	2.86 x 10 <sup>-3</sup>	3.59 x 10 <sup>-3</sup>
Empty DUF <sub>6</sub> Cylinders to Areva Eagle Rock	2.19 x 10 - <sup>2</sup>	5.92 x 10 -4	5.84 x 10 <sup>-3</sup>	2.83 x 10 - <sup>2</sup>	2.86 x 10 <sup>-3</sup>	3.59 x 10 <sup>-3</sup>
DUO <sub>2</sub> to EnergySolutions	3.95 x 10 - <sup>3</sup>	3.32 x 10 -4	3.60 x 10 <sup>-3</sup>	7.88 x 10 <sup>-3</sup>	1.11 x 10 <sup>-2</sup>	1.86 x 10 <sup>-3</sup>
DUO <sub>2</sub> to WCS	7.09 x 10 -5	2.15 x 10 -6	2.35 x 10 <sup>-5</sup>	9.66 x 10 <sup>-5</sup>	1.11 x 10 <sup>-2</sup>	в
Miscellaneous Waste to Energy Solutions	1.93 x 10 -5	1.63 x 10 <sup>-6</sup>	1.76 x 10 <sup>-5</sup>	3.86 x 10 <sup>-5</sup>	5.44 x 10 <sup>-5</sup>	9.13 x 10 -6
Miscellaneous Waste to WCS	3.47 x 10 <sup>-7</sup>	1.05 x 10 <sup>-8</sup>	1.15 x 10 -7	4.73 x 10 -7	5.44 x 10 <sup>-5</sup>	
Miscellaneous Waste to Energy Solutions	6.24 x 10 -₄	5.25 x 10 <sup>-5</sup>	5.69 x 10 -4	1.25 x 10 <sup>-3</sup>	1.76 x 10 <sup>-3</sup>	2.95 x 10 -4
Miscellaneous Waste to WCS	1.12 x 10 <sup>-5</sup>	3.40 x 10 <sup>-7</sup>	3.71 x 10 -6	1.53 x 10 <sup>-5</sup>	1.76 x 10 <sup>-3</sup>	а
and a start and a section of the sec	t					

\_\_\_\_\_ E-13

a: A stop was not assumed since the route was short. Note: The Decommissioning Waste is the same as Miscellaneous Waste

		Accident Tra	Accident Transportation Impacts (Person-Rem)	<sup>D</sup> erson-Rem)	
	Ground	Inhaled	Resuspended	Cloudshine	Total
Full DUF <sub>6</sub> Cylinders from Urenco USA	2.89 x 10 <sup>-8</sup>	4.25 x 10 -6	5.37 x 10 <sup>-9</sup>	3.84 x 10 <sup>-12</sup>	4.29 x 10 <sup>-6</sup>
Full DUF <sub>6</sub> Cylinders from GLE Facility	9.84 x 10 <sup>-5</sup>	1.45 x 10 <sup>-2</sup>	1.83 x 10 <sup>-5</sup>	1.31 x 10 <sup>-8</sup>	1.46 x 10 <sup>-2</sup>
Full DUF <sub>6</sub> Cylinders from Areva Eagle Rock	7.30 x 10 <sup>-5</sup>	1.07 x 10 <sup>-2</sup>	1.35 х 10 <sup>-5</sup>	9.67 x 10 <sup>-9</sup>	1.08 x 10 <sup>-2</sup>
Empty DUF <sub>6</sub> Cylinders to Urenco USA	2.90 x 10 <sup>-10</sup>	1.54 x 10 <sup>-8</sup>	2.31 x 10 <sup>-11</sup>	3.32 x 10 <sup>-12</sup>	1.57 x 10 <sup>-8</sup>
Empty DUF <sub>6</sub> Cylinders to GLE	9.79 x 10 <sup>-7</sup>	5.19 x 10 <sup>-5</sup>	7.80 x 10 - <sup>8</sup>	1.12 x 10 <sup>-8</sup>	5.29 x 10 <sup>-5</sup>
Empty DUF <sub>6</sub> Cylinders to Areva Eagle Rock	7.31 x 10 -7	3.87 x 10 <sup>-5</sup>	5.83 x 10 - <sup>8</sup>	8.36 x 10 <sup>-9</sup>	3.95 x 10 <sup>-5</sup>
DUO <sub>2</sub> to EnergySolutions	1.39 x 10 -4	2.17 x 10 <sup>-2</sup>	2.61 x 10 <sup>-5</sup>	1.96 х 10 <sup>-8</sup>	2.19 x 10 <sup>-2</sup>
DUO <sub>2</sub> to WCS	5.18 x 10 <sup>-8</sup>	8.12 x 10 -6	9.74 x 10 <sup>-9</sup>	7.32 x 10 <sup>-12</sup>	8.18 x 10 - <sup>6</sup>
Miscellaneous Waste to EnergySolutions (Low TI)	1.32 x 10 <sup>-6</sup>	1.05 x 10 -4	8.73 x 10 <sup>-7</sup>	7.44 x 10 <sup>-11</sup>	1.07 x 10 -4
Miscellaneous Waste to WCS (Low TI)	4.95 x 10 <sup>-10</sup>	3.91 x 10 <sup>-8</sup>	3.27 x 10 <sup>-10</sup>	2.78 x 10 <sup>-14</sup>	3.99 x 10 - <sup>8</sup>
Miscellaneous Waste to EnergySolutions	1.32 x 10 <sup>-6</sup>	1.05 x 10 -4	8.73 x 10 <sup>-7</sup>	7.44 x 10 <sup>-11</sup>	1.07 x 10 <sup>-4</sup>
Miscellaneous Waste to WCS	4.95 x 10 <sup>-10</sup>	3.91 x 10 <sup>-8</sup>	3.27 x 10 <sup>-10</sup>	2.78 x 10 <sup>-14</sup>	3.99 x 10 <sup>-8</sup>

Table E-5. Accident RADTRAN Output

Note: The Decommissioning Waste is the same as Miscellaneous Waste

Table E-6. Phase 1 Collective Doses	e Doses to	Various	Receptor	to Various Receptors from Radiological Transportation	adiologica	ıl Transpo	ortation			
			Drivei	Drivers and						
	General Public	l Public	Passe	Passengers	Persons at Stops	at Stops	Truck Drivers	Drivers	Package Handlers	Handlers
	Person-	Person-	Person-	Person-	Person-	Person-	Person-	Person-	Person-	Person-
	Sv	rem	Sv	rem	Sv	rem	Sv	rem	Sv	rem
Full DUF $_{6}$ Cylinders from Urenco USA	2.9 x 10 <sup>-6</sup>	2.9 x 10 -4	3.2 x 10 -5	3.2 x 10 - <sup>3</sup>	а	а	3.0 x 10 -4	3.0 x 10 - <sup>2</sup>	2.3 x 10 <sup>-3</sup>	2.3 x 10 -1
Full DUF <sub>6</sub> Cylinders from GLE Facility	8.4 x 10 -4	8.4 x 10 <sup>-2</sup>	5.9 x 10 <sup>-3</sup>	5.9 x 10 -1	3.0 x 10 -3	3.0 x 10 <sup>-1</sup>	2.0 x 10 - <sup>2</sup>	2.0	2.3 x 10 - <sup>3</sup>	2.3 x 10 -1
Full DUF <sub>6</sub> Cylinders from Areva Eagle Rock	4.9 x 10 -4	4.9 x 10 -2	4.8 x 10 -3	4.8 x 10 -1	3.0 x 10 -3	3.0 x 10 -1	1.8 x 10 -2	1.8	2.3 x 10 <sup>-3</sup>	2.3 x 10 -1
Empty DUF <sub>6</sub> Cylinders to Urenco USA	1.0 x 10 <sup>-5</sup>	1.0 x 10 <sup>-3</sup>	1.1 x 10 <sup>-4</sup>	1.1 x 10 -2	а	а	1.1 x 10 - <sup>3</sup>	1.1 x 10 -1	8.4 x 10 <sup>-3</sup>	8.4 x 10 <sup>-1</sup>
Empty DUF <sub>6</sub> Cylinders to GLE	3.0 x 10 <sup>-3</sup>	3.0 x 10 <sup>-1</sup>	2.1 x 10 <sup>-2</sup>	2.1	1.1 x 10 - <sup>2</sup>	1.1	7.3 x 10 - <sup>2</sup>	7.3	8.4 x 10 <sup>-3</sup>	8.4 x 10 <sup>-1</sup>
Empty DUF <sub>6</sub> Cylinders to Areva Eagle Rock	1.7 x 10 -3	1.7 x 10 -1	1.7 x 10 -2	1.7	1.1 x 10 -2	1.1	6.4 x 10 <sup>-2</sup>	6.4	8.4 x 10 <sup>-3</sup>	8.4 x 10 <sup>-1</sup>
DUO <sub>2</sub> to EnergySolutions	5.1 x 10 <sup>-4</sup>	5.1 x 10 -2	5.6 x 10 <sup>-3</sup>	5.6 x 10 <sup>-1</sup>	2.9 x 10 -3	2.9 x 10 <sup>-1</sup>	6.1 x 10 <sup>-3</sup>	6.1 x 10 <sup>-1</sup>	1.7 x 10 -2	1.7
DUO <sub>2</sub> to WCS	3.3 x 10 <sup>-6</sup>	3.3 x 10 <sup>-4</sup>	3.6 x 10 <sup>-5</sup>	3.6 x 10 <sup>-3</sup>	а	а	1.1 x 10 -4	1.1 x 10 -2	1.7 x 10 -2	1.7
Miscellaneous Waste to Energy Solutions	1.6 x 10 <sup>-5</sup>	1.6 x 10 <sup>-3</sup>	1.8 x 10 <sup>-4</sup>	1.8 x 10 -2	9.1 x 10 <sup>-5</sup>	9.1 x 10 <sup>-3</sup>	1.9 x 10 -4	1.9 x 10 -2	5.5 x 10 -4	5.5 x 10 -2
Miscellaneous Waste to WCS	1.1 x 10 -7	1.1 x 10 <sup>-5</sup>	1.2 x 10 <sup>-6</sup>	1.2 x 10 <sup>-4</sup>	а	а	3.5 x 10 <sup>-6</sup>	3.5 x 10 -4	5.5 x 10 <sup>-4</sup>	5.5 x 10 -2
DUO <sub>2</sub> and Misc to Energy Solutions	5.3 x 10 -4	5.3 x 10 -2	5.8 x 10 <sup>-3</sup>	5.8 x 10 <sup>-1</sup>	3.0 x 10-3	3.0 x 10 <sup>-1</sup>	6.3 x 10 <sup>-3</sup>	6.3 x 10 -1	1.8 x 10 -2	1.8
DUO <sub>2</sub> and Misc to WCS	3.4 x 10 <sup>-6</sup>	3.4 x 10 <sup>-4</sup>	3.8 x 10 <sup>-5</sup>	3.8 x 10 <sup>-3</sup>	а	а	1.1 x 10 <sup>-4</sup>	1.1 x 10 -2	1.8 x 10 -2	1.8
Greatest risk scenario	4.4 x 10 <sup>-3</sup>	4.4 x 1 <sup>0-1</sup>	3.3 x 10 <sup>-2</sup>	3.3	1.6 x 10- <sup>2</sup>	1.6	1.0 x 1 <sup>0-1</sup>	1.0 x 10	2.8 x 10 <sup>-2</sup>	2.8

I Transportation
Radiologica
ceptors from
Various Red
lective Doses to
Phase 1 Coll
Table E-6.

Table E-7.         Phase 2 Incremental Collective Doses to Various Receptors from Radiological Transportation	nental Coll	ective Do	ses to Va	rious Rece	ptors fror	n Radiolo	ogical Tra	nsportatio	c	
	Genera	General Public	Drivers and	Drivers and Passengers	Persons at Stops	at Stops	Truck	Truck Drivers	Package Handlers	Handlers
		Person-				Person-				Person-
	Person-Sv	rem	Person-Sv	Person-Sv Person-rem	Person-Sv	rem	Person-Sv	Person-Sv Person-rem	Person-Sv	rem
Full DUF <sub>6</sub> Cylinders from Urenco USA	6.3 x 10 <sup>-6</sup>	6.3 x 10 <sup>-4</sup>	6.9 x 10 <sup>-5</sup>	6.9 x 10 <sup>-3</sup>	А	а	6.5 x 10 -4	6.5 x 10 <sup>-2</sup>	5.1 x 10 - <sup>3</sup>	5.1 x 10 -1
Full DUF <sub>6</sub> Cylinders from GLE Facility	1.8 x 10 <sup>-3</sup>	1.8 x 10 <sup>-1</sup>	1.3 x 10 - <sup>2</sup>	1.3	6.4 x 10 <sup>-3</sup>	6.4 x 10 <sup>-1</sup>	4.4 x 10 -2	4.4	5.1 x 10 - <sup>3</sup>	5.1 x 10 -1
Full DUF <sub>6</sub> Cylinders from Areva Eagle										
Rock	1.1 x 10 <sup>-3</sup>	1.1 x 10 <sup>-1</sup>	1.0 x 10 -2	1.0	6.4 x 10 <sup>-3</sup>	6.4 x 10 <sup>-1</sup>	3.9 x 10 -2	3.9	5.1 x 10 <sup>-3</sup>	5.1 x 10 - <sup>1</sup>
Empty DUF <sub>6</sub> Cylinders to Urenco USA	1.8 x 10 <sup>-5</sup>	1.8 x 10 <sup>-3</sup>	1.9 x 10 -4	1.9 x 10 <sup>-2</sup>	А	а	1.8 x 10 <sup>-3</sup>	1.8 x 10 <sup>-1</sup>	1.4 x 10 <sup>-2</sup>	1.4
Empty DUF <sub>6</sub> Cylinders to GLE	5.1 x 10 -3	5.1 x 10 <sup>-1</sup>	3.6 x 10 - <sup>2</sup>	3.6	1.8 x 10 - <sup>2</sup>	1.8	1.2 x 10 <sup>-1</sup>	1.2 x 10	1.4 x 10 <sup>-2</sup>	1.4
Empty DUF <sub>6</sub> Cylinders to Areva Eagle										
Rock	2.9 x 10 <sup>-3</sup>	2.9 x 10 <sup>-1</sup>	2.9 x 10 - <sup>2</sup>	2.9	1.8 x 10 <sup>-2</sup>	1.8	1.1 x 10 -1	1.1 x 10	1.4 x 10 <sup>-2</sup>	1.4
DUO <sub>2</sub> to EnergySolutions	9.8 x 10 -4	9.8 x 10 <sup>-2</sup>	1.1 x 10 - <sup>2</sup>	1.1	5.5 x 10 -3	5.5 x 10 <sup>-1</sup>	1.2 x 10 -2	1.2	3.3 x 10 - <sup>2</sup>	3.3
DUO <sub>2</sub> to WCS	6.3 x 10 <sup>-6</sup>	6.3 x 10 <sup>-4</sup>	6.9 x 10 <sup>-5</sup>	6.9 x 10 <sup>-3</sup>	А	в	2.1 x 10 -4	2.1 x 10 <sup>-2</sup>	3.3 x 10 <sup>-2</sup>	3.3
Miscellaneous Waste to										
Energy Solutions	1.1 x 10 <sup>-5</sup>	1.1 x 10 <sup>-3</sup>	1.1 x 10 -4	1.1 x 10 <sup>-2</sup>	5.9 x 10 <sup>-5</sup>	5.9 x 10 <sup>-3</sup>	1.2 x 10 -4	1.2 x 10 <sup>-2</sup>	3.5 x 10 -4	3.5 x 10 - <sup>2</sup>
Miscellaneous Waste to WCS	6.8 x 10 -8	6.8 x 10 <sup>-6</sup>	7.4 x 10 <sup>-7</sup>	7.4 x 10 <sup>-5</sup>	а	а	2.2 x 10 <sup>-6</sup>	2.2 x 10 -4	3.5 x 10 -4	3.5 x 10 <sup>-2</sup>

gical Transportation
from Radiolo
ious Receptors
<b>Joses to Vario</b>
<b>Collective Do</b>
Phase 2 Incremental
Table E-7. F

Table E-8.         Cumulative Collective Doses to Various Receptors from Radiological Transportation	ollective D	oses to Va	arious Rec	eptors fro	n Radiolo	gical Tra	insportati	on		
	General	Public	Drivers and	Drivers and Passengers	Persons at Stops	at Stops	Truck [	Truck Drivers	Package Handlers	Handlers
		Person-				Person-		Person-	Person-	Person-
	Person-Sv	rem	Person-Sv	Person-rem	Person-Sv	rem	Person-Sv	rem	Sv	rem
Full DUF <sub>6</sub> Cylinders from Urenco USA	9.2 x 10 <sup>-6</sup>	9.2 x 10 -4	1.0 x 10 -4	1.0 x 10 <sup>-2</sup>	а	а	9.6 x 10 -4	9.6 x 10 <sup>-2</sup>	7.4 x 10 <sup>-3</sup>	7.4 x 10 <sup>-1</sup>
Full DUF <sub>6</sub> Cylinders from GLE Facility	2.7 x 10 <sup>-3</sup>	2.7 x 10 <sup>-1</sup>	1.9 x 10 <sup>-2</sup>	1.9	9.4 x 10 <sup>-3</sup>	9.4 x 10 <sup>-1</sup>	6.5 x 10 <sup>-2</sup>	6.5	7.4 x 10 <sup>-3</sup>	7.4 x 10 <sup>-1</sup>
Full DUF <sub>6</sub> Cylinders from Areva Eagle										
Rock	1.5 х 10 <sup>-3</sup>	1.5 x 10 <sup>-1</sup>	1.5 x 10 <sup>-2</sup>	1.5	9.4 x 10 <sup>-3</sup>	9.4 x 10 <sup>-1</sup>	5.7 x 10 <sup>-2</sup>	5.7	7.4 x 10 <sup>-3</sup>	7.4 x 10 <sup>-1</sup>
Empty DUF <sub>6</sub> Cylinders to Urenco										
USA	2.8 x 10 <sup>-5</sup>	2.8 x 10 <sup>-3</sup>	3.1 x 10 -4	3.1 x 10 <sup>-2</sup>	а	а	2.9 x 10 <sup>-3</sup>	2.9 x 10 <sup>-1</sup>	2.3 x 10 <sup>-2</sup>	2.3
Empty DUF <sub>6</sub> Cylinders to GLE	8.1 x 10 <sup>-3</sup>	8.1 x 10 <sup>-1</sup>	5.7 x 10 <sup>-2</sup>	5.7	2.8 x 10 <sup>-2</sup>	2.8	2.0 x 10 <sup>-1</sup>	2.0 x 10	2.3 x 10 <sup>-2</sup>	2.3
Empty DUF <sub>6</sub> Cylinders to Areva Eagle										
Rock	4.7 x 10 <sup>-3</sup>	4.7 x 10 <sup>-1</sup>	4.6 x 10 <sup>-2</sup>	4.6	2.8 x 10 <sup>-2</sup>	2.8	1.7 x 10 <sup>-1</sup>	1.7 x 10	2.3 x 10 <sup>-2</sup>	2.3
DUO <sub>2</sub> to Energy Solutions	1.6 x 10 <sup>-3</sup>	1.6 x 10 <sup>-1</sup>	1.7 x 10 <sup>-2</sup>	1.7	8.9 x 10 <sup>-3</sup>	8.9 x 10 <sup>-1</sup>	1.9 x 10 <sup>-2</sup>	1.9	5.3 x 10 <sup>-2</sup>	5.3
DUO <sub>2</sub> to WCS	1.0 x 10 <sup>-5</sup>	1.0 x 10 <sup>-3</sup>	1.1 x 10 -4	1.1 x 10 <sup>-2</sup>	а	а	3.4 x 10 -4	3.4 x 10 <sup>-2</sup>	5.3 x 10 <sup>-2</sup>	5.3
Miscellaneous Waste to										
Energy Solutions	2.7 x 10 <sup>-5</sup>	2.7 x 10 <sup>-3</sup>	2.9 x 10 <sup>-4</sup>	2.9 x 10 <sup>-2</sup>	1.5 x 10 <sup>-4</sup>	1.5 x 10 <sup>-2</sup>	3.2 x 10 <sup>-4</sup>	3.2 x 10 <sup>-2</sup>	9.0 x 10 <sup>-4</sup>	9.0 x 10 <sup>-2</sup>
Miscellaneous Waste to WCS	1.7 x 10 <sup>-7</sup>	1.7 x 10 <sup>-5</sup>	1.9 x 10 <sup>-6</sup>	1.9 x 10 -4	а	а	5.7 x 10 <sup>-6</sup>	5.7 x 10 <sup>-4</sup>	9.0 x 10 <sup>-4</sup>	9.0 x 10 <sup>-2</sup>
Decommissioning Waste to										
Energy Solutions	3.4 x 10 <sup>-5</sup>	3.4 x 10 <sup>-3</sup>	3.6 x 10 -4	3.6 x 10 <sup>-2</sup>	1.9 x 10 -4	1.9 x 10 <sup>-2</sup>	4.0 x 10 <sup>-4</sup>	4.0 x 10 <sup>-2</sup>	1.1 x 10 <sup>-3</sup>	1.1 x 10 <sup>-1</sup>
Decommissioning Waste to WCS	2.2 x 0 <sup>-7</sup>	2.2 x 10 <sup>-5</sup>	2.4 x 10 <sup>-6</sup>	2.4 x 10 -4	а	а	7.2 x 10 -6	7.2 x 10 <sup>-4</sup>	1.1 x 10 <sup>-3</sup>	1.1 x 10 <sup>-1</sup>
DUO <sub>2</sub> and Misc to Energy Solutions	1.6 x 10 <sup>-3</sup>	1.6 x 10 <sup>-1</sup>	1.7 x 10 <sup>-2</sup>	1.7	9.0 x 10 <sup>-3</sup>	9.0 x 10 <sup>-1</sup>	1.9 x 10 <sup>-2</sup>	1.9	5.4 x 10 <sup>-2</sup>	5.4
DUO <sub>2</sub> and Misc to WCS	1.0 x 10 <sup>-5</sup>	1.0 x 10 <sup>-3</sup>	1.1 x 10 -4	1.1 x 10 <sup>-2</sup>	а	а	3.4 x 10 -4	3.4 x 10 <sup>-2</sup>	5.4 x 10 <sup>-2</sup>	5.4
Greatest risk scenario	1.2 x 10 <sup>-2</sup>	1.2	9.3 x 10 <sup>-2</sup>	9.3	4.7 x 10- <sup>-2</sup>	4.7	2.8 x 10 <sup>-1</sup>	2.8 x 10	8.4 x 10 <sup>-2</sup>	8.4

Ĥ ſ Ď Ć 2 C

	Dose	Dose-Risk	LCF Risk	
	Person-Sv	Person-rem		
Full DUF <sub>6</sub> Cylinders from Urenco USA	1.3 x 10 <sup>-5</sup>	1.3 x 10 <sup>-3</sup>	7.5 x 10 -7	
Full DUF <sub>6</sub> Cylinders from GLE Facility	4.3 x 10 <sup>-2</sup>	4.3	2.6 x 10 <sup>-3</sup>	
Full DUF <sub>6</sub> Cylinders from Areva Eagle Rock	3.2 x 10 <sup>-2</sup>	3.2	1.9 x 10 <sup>-3</sup>	
Empty DUF <sub>6</sub> Cylinders to Urenco USA	4.6 x 10 <sup>-8</sup>	4.6 x 10 <sup>-6</sup>	2.8 x 10 <sup>-9</sup>	
Empty DUF <sub>6</sub> Cylinders to GLE	1.5 x 10 -4	1.5 x 10 <sup>-2</sup>	9.3 x 10 <sup>-6</sup>	
Empty DUF <sub>6</sub> Cylinders to Areva Eagle Rock	1.2 x 10 -4	1.2 x 10 <sup>-2</sup>	6.9 x 10 <sup>-6</sup>	
DUO <sub>2</sub> to EnergySolutions	6.4 x 10 <sup>-2</sup>	6.4	3.9 x 10 <sup>-3</sup>	
DUO <sub>2</sub> to WCS	2.4 x 10 <sup>-5</sup>	2.4 x 10 <sup>-3</sup>	1.4 x 10 -6	
Miscellaneous Waste to Energy Solutions	3.1 x 10 -4	3.1 x 10 <sup>-2</sup>	1.9 x 10 <sup>-5</sup>	
Miscellaneous Waste to WCS	1.2 x 10 <sup>-7</sup>	1.2 x 10 <sup>-5</sup>	7.0 x 10 <sup>-9</sup>	
Decommissioning Waste to EnergySolutions <sup>a</sup>	3.1 x 10 -4	3.1 x 10 <sup>-2</sup>	1.9 x 10 <sup>-5</sup>	
Decommissioning Waste to WCS <sup>a</sup>	1.2 x 10 <sup>-7</sup>	1.2 x 10 -5	7.0 x 10 <sup>-9</sup>	
Greatest Risk Scenario	1.1 × 1 <sup>0-1</sup>	1.1 x 10	6.4 x 10 <sup>-3</sup>	
Noto: Intent concertatelities nor nerven row (ISCADS 2003) = 6.00 v 10-4				

Annual Accident Dose-Risk and LCF-Risk from Radiological Transportation Table E-9.

—

Note: latent cancer fatalities per person rem (ISCORS, 2002) = 6.00 x 10<sup>-4</sup> a. Represents total campaign – not annual

## 1 E.3 References

- 2 (IIFP, 2011) International Isotopes Fluorine Products. 2011. Fluorine Extraction Process and
- 3 Depleted Uranium De-conversion Plant (FEP/DUP) Official Responses to Environmental Report
- 4 RAIs, Revision A. March 31, 2011. ADAMS Accession No. ML110970481.

5 (ISCORS, 2002) Interagency Steering Committee on Radiation Standards. 2002. "A Method 6 for Estimating Radiation Risk from Total Effective Dose Equivalent (TEDE)," ISCORS Technical

- 7 Report 2002-02, Final Report, Washington, D. C. ADAMS Accession No. ML112720579.
- 8 (Johnson and Michelhaugh, 2003) Johnson, P. E. and R. D. Michelhaugh. 2003.
- 9 Transportation Routing Analysis Geographic Information System (TRAGIS) User's Manual. Oak Ridge National Laboratory, Oak Ridge, Tennessee. June, 2003. 10
- 11 (NRC, 1977) U.S. Nuclear Regulatory Commission. 1977. Final Environmental Statement on
- 12 the Transportation of Radioactive Material by Air and Other Modes, NUREG-0170, Office of
- 13 Standards Development, December 1977,
- 14 (NRC, 2005) U.S. Nuclear Regulatory Commission. 2005. Final Environmental Impact Statement for the Proposed National Enrichment Facility in Lea County, New Mexico / NUREG 15
- 1790, June 2005. ADAMS Accession No. ML051730238. 16
- 17 (Saricks and Tompkins, 1999) Saricks, C.L. and M.M. Tompkins. 1999 State-Level Accident
- 18 Rates for Surface Freight Transportation: A Reexamination, ANL/ESD/TM-150, Argonne
- National Laboratory, April, 1999. ADAMS Accession No. ML112720605. 19
- 20 (Wiener et. al, 2006) Wiener R. F., D. M. Osborn, G.S. Mills, D. Hinojosa, T. L. Heames, and
- D. J. Orcutt. 2006. "RadCat 2.3 User Guide." SAND2006-6315, Sandia National Laboratories, 21
- 22 Albuquerque, New Mexico.

NRC FORM 335 (12-2010) NRCMD 3.7	1. REPORT NUMBER (Assigned by NRC, A and Addendum Num	Add Vol., Supp., Rev.,		
BIBLIOGRAPHIC DATA SHEET (See instructions on the reverse)	NURE	G-2113		
2. TITLE AND SUBTITLE	3. DATE REPO	ORT PUBLISHED		
Environmental Impact Statement for the Proposed Fluorine Extraction Process and Depleted Uranium Deconversion Plant in Lea County, New Mexico	MONTH	YEAR		
Draft Report for Comment	December 4. FIN OR GRANT NU	JMBER		
5. AUTHOR(S)	6. TYPE OF REPORT	-		
See Chapter 10	Tech	nnical		
	7. PERIOD COVEREI	D (Inclusive Dates)		
<ol> <li>PERFORMING ORGANIZATION - NAME AND ADDRESS (If NRC, provide Division, Office or Region, U.S. Nuclear Regulatory Comm provide name and mailing address.)</li> </ol>	ission, and mailing addres	s; if contractor,		
Division of Waste Management and Environmental Protection Office of Federal and State Materials and Environmental Management Programs U.S. Nuclear Regulatory Commission Washington, DC 20555-0001				
<ol> <li>SPONSORING ORGANIZATION - NAME AND ADDRESS (If NRC, type "Same as above"; if contractor, provide NRC Division, Office or and mailing address.)</li> </ol>	Region, U.S. Nuclear Reg	ulatory Commission,		
Same as 8 above				
10. SUPPLEMENTARY NOTES				
11. ABSTRACT (200 words or less) International Isotopes Fluorine Products, Inc. (IIFP), a wholly-owned subsidiary of International Is license application to the U.S. Nuclear Regulatory Commission (NRC) to construct, operate, and fluorine extraction and depleted uranium deconversion facility in Lea County, New Mexico. The services to the uranium enrichment industry, which makes fuel for nuclear power reactors. The I depleted uranium hexafluoride into fluoride products for commercial resale, and depleted uranium license application for Phase 1 requests NRC to license the possession of up to 750,000 kilogral uranium under Title 10 "Energy" of the U.S. Code of Federal Regulations (10 CFR) Part 40, "Doi Material" in accordance with the Atomic Energy Act of 1954. This draft Environmental Impact Statement (EIS) was prepared in compliance with the National I and the NRC regulations for implementing NEPA (10 CFR 51). This draft EIS evaluates the pote the proposed action, which is to construct, operate, and decommission Phase 1 of the fluorine eigenversion facility, and its reasonable alternatives, and describes IIFP's monitoring program a measures.	I decommission Pl proposed facility v IIFP facility would m oxides for dispo ms (827 tons) of d mestic Licensing o Environmental Pol ential environment xtraction and depl	hase 1 of a vould provide deconvert sal. The lepleted of Source icy Act (NEPA) tal impacts of eted uranium		
measures.				
12. KEY WORDS/DESCRIPTORS (List words or phrases that will assist researchers in locating the report.)		ILITY STATEMENT		
EIS for the Proposed Fluorine Extraction Process and Depleted Uranium Deconversion Plant in County, New Mexico.	Lea	TY CLASSIFICATION		
NUREG-2113	(This Page)			
National Environmental Policy Act NEPA IIFP	(This Repor	·		
International Isotopes Depleted Uranium Hexafluoride		nclassified ER OF PAGES		
International Isotopes Fluorine Products, Inc.	16. PRICE			





UNITED STATES NUCLEAR REGULATORY COMMISSION WASHINGTON, DC 20555-0001

OFFICIAL BUSINESS

NUREG-2113 Draft

Environmental Impact Statement for the Proposed Fluorine Extraction Process and Depleted Uranium Deconversion Plant in Lea County, New Mexico

December 2011